

















# Local Development Scheme

2004 - 2007

### Forward Planning Rossendale Borough Council

June 2005



### Contents

**Diagrams & Tables** 

**Glossary of Terms** 

#### Section 1: Local Development Scheme

- 1.1 Introduction and Background
- 1.2 Definitions
- 1.3 **Programme of LDF Preparation**

#### Section 2: Local Development Document & Development Plan Document Profiles

- 2.1 Statement of Community Involvement
- 2.2 Core Strategy
- 2.3 Allocations DPD
- 2.4 Proposals Map
- 2.5 Bacup/Stacksteads Area Action Plan
- 2.6 Rawtenstall Town Centre Area Action Plan
- 2.7 Development Control Policies
- 2.8 Sustainability Appraisal (SA) Profile

#### **Section 3: Supporting Statement**

- 3.1 Structure of the LDF
- 3.2 Consultation
- 3.3 Evidence Base
- 3.4 Monitoring and Review
- 3.5 2008 and Beyond
- 3.6 Risk Assessment
- 3.7 Resources
- 3.8 Incorporation of Existing Policies
- 3.9 Conclusion



## **Diagrams and Tables**

| Diagram 1: | Local Development Scheme Timetable for Local Development Framework |
|------------|--|
|            | Preparation  |
| Diagram 2: | Local Development Scheme Relationships                             |
| Diagram 3: | Local Development Scheme   |
| Table 1:   | Schedule of proposed LDDs  |
| Table 2:   | The Evidence Base  |
| Table 3:   | Identification of Areas of Risk                                    |
| Table 4:   | Resources  |
| Table 5:   | Saved Policies   |

 Table 6:
 Deleted Policies



# **Glossary of Terms**

| PPS | Planning Policy Statements         |
|-----|------------------------------------|
| RSS | Regional Spatial Strategy          |
| LDF | Local Development Framework        |
| LDD | Local Development Documents        |
| DPD | Development Plan Documents         |
| AAP | Area Action Plans                  |
| SPD | Supplementary Planning Documents   |
| SCI | Statement of Community Involvement |
| LDS | Local Development Scheme           |
| SA  | Sustainability Appraisal           |
| SEA | Strategic Environmental Assessment |
|     |                                    |



### Section 1: Introduction & Background

#### 1.1 Introduction

1.1.1 This Local Development Scheme is intended to provide a three year project plan for the preparation of a Local Development Framework for Rossendale, setting out the documents that will be prepared over the next three years. The Local Development Scheme (LDS) includes a timetable to explain the key stages when the Local Development Documents (LDD) will be prepared and will then make up the Local Development Framework.

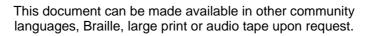
#### 1.2 Background

- 1.2.1 The Government, through the Planning and Compulsory Purchase Act, which came into force in September 2004, has introduced a major reform of the development plans system. This has involved the abolition of Structure Plans and Local Plans in shire areas, and Unitary Development Plans within metropolitan authorities. These plans will be replaced by a new Local Development Framework (LDF). Regional Planning Guidance has also been replaced with a statutory Regional Spatial Strategy which, together with the Rossendale Local Development Framework, will form the development plan for the Borough.
- 1.2.2 The new planning system aims to move towards preparing spatial plans, which will integrate strategies produced by local authorities and other agencies with land use planning. In particular, the Local Development Framework for Rossendale will form the spatial expression of the Local Strategic Partnership's Community Strategy. The LDF will include a wider range of policies than has been contained in previous development plans, helping to deliver the land-use elements of other strategies relevant to Rossendale, in particular, the Local Strategic Partnership's Community Strategy.
- 1.2.3 The new legislation requires every local planning authority to prepare a Local Development Scheme for approval by the relevant Government Office. This sets out the various documents that will be produced as part of the LDF and provides a time frame for the key stages of preparation, consultation, examination and adoption of these documents.



#### Local Development Scheme Diagram 1:

| ID         | Task Name   | Start                        | Finish                       | 2005 2006 2007 2008                                    |
|------------|---|------------------------------|------------------------------|--|
| 1          | Local Development Framework   | Tue 14/09/04                 | Mon 02/06/08                 | JUASONDJFMAMJUASONDJFMAMUUASONDJFMAMUUASONDJFMAMUUASON |
| 2          | Evidence Base & Strategic Policy  |                              | Mon 01/08/05                 |  |
| 36         | Sustainability Appraisals   |                              | Mon 02/07/07                 |  |
| 67<br>68   | Local Development Documents<br>Statement of Community Involvement                   |                              | Wed 03/05/06<br>Wed 03/05/06 |  |
| 79         | Development Plan Documents  |                              | Mon 02/06/08                 |  |
| 80         | Bacup/ Stacksteads Area Action Plan   |                              | Mon 02/10/06                 |  |
| 81         | Studies & Evidence Gathering  |                              | Mon 28/02/05                 |  |
| 82<br>83   | Preperation of Issues and alternative Options<br>Consultation on Issues and Options | Tue 01/03/05<br>Mon 06/06/05 |                              |  |
| 84         | Prepare preferred options   | Tue 12/07/05                 |                              |  |
| 85         | Public Consultation on preferred options  |                              | Wed 23/11/05                 |  |
| 86         | Preperation of AAP document   | Thu 24/11/05                 |                              |  |
| 87         | Submission of AAP document  | Thu 22/12/05                 |                              | 22/12  |
| 88<br>89   | Representation Period<br>Analysis of Representations                                | Fri 23/12/05<br>Wed 22/02/06 |                              |  |
| 90         | Pre-Examination meeting   |                              | Mon 03/04/06                 | 03/04  |
| 91         | Preperation for exam  | Mon 01/05/06                 | Wed 31/05/06                 |  |
| 92         | Commencement of Examination   | Thu 01/06/06                 |                              | ↓ 06   |
| 93<br>94   | Reciept of Inspectors Binding Report<br>Adoption of AAP (with Adoption Statement)   | Fri 01/09/06<br>Mon 02/10/06 |                              | 02/10  |
| 95         | Rawtenstall Town Centre Area Action Plan  | Mon 01/11/04                 |                              | · · · · · · · · · · · · · · · · · · ·                  |
| 96         | Studies & Evidence Gathering  | Mon 01/11/04                 | Mon 31/01/05                 |  |
| 97         | Preperation of Issues and alternative Options                                       |                              | Mon 28/02/05                 |  |
| 98         | Consultation on Issues and Options  | Tue 01/03/05                 |                              |  |
| 99<br>100  | Prepare preferred options<br>Public Consultation on preferred options               | Tue 05/04/05<br>Mon 13/06/05 |                              |  |
| 101        | Preperation of AAP document   |                              | Mon 03/10/05                 |  |
| 102        | Submission of AAP document  |                              | Mon 03/10/05                 | <b>↓</b> 03/10   |
| 103        | Representation Period   |                              | Wed 30/11/05                 |  |
| 104<br>105 | Analysis of Representations<br>Pre-Examination meeting                              | Thu 01/12/05<br>Mon 02/01/06 |                              | 02/01  |
| 105        | Preperation for exam  | Wed 01/02/06                 |                              |  |
| 107        | Commencement of Examination   | Wed 01/03/06                 | Fri 30/06/06                 |  |
| 108        | Reciept of Inspectors Binding Report  | Mon 03/07/06                 |                              |  |
| 109<br>110 | Adoption of AAP (with Adoption Statement)<br>Core Strategy                          | Fri 01/09/06<br>Fri 01/10/04 |                              | <b>↓</b> 01/09   |
| 111        | Studies & Evidence Gathering  | Fri 01/10/04                 |                              |  |
| 112        | Tenders   | Fri 06/05/05                 | Fri 10/06/05                 | ↓ •••  |
| 113        | Invitation to Tender  | Fri 06/05/05                 |                              |  |
| 114<br>115 | Tender Received<br>Tender assessed  | Tue 31/05/05<br>Mon 06/06/05 |                              |  |
| 116        | Preparation of Issues and alternative Options                                       | Mon 13/06/05                 |                              |  |
| 117        | Consultation on Issues and Options  | Fri 12/08/05                 |                              |  |
| 118        | Prepare preferred options   | Thu 13/10/05                 |                              |  |
| 119<br>120 | Public Consultation on preferred options<br>Preperation of Core Strategy document   | Wed 07/12/05<br>Wed 25/01/06 |                              |  |
| 120        | Submission of Core Strategy   | Thu 06/04/06                 |                              | ▲ 06/04  |
| 122        | Representation Period   | Fri 07/04/06                 |                              |  |
| 123        | Analysis of Representations   | Fri 19/05/06                 |                              | l <u>i</u>   |
| 124        | Pre-Examination meeting   | Fri 23/06/06                 |                              | <b>↓</b> 23/06   |
| 125<br>126 | Preperation for Examination<br>Commencement of Examination                          | Mon 03/07/06<br>Mon 02/10/06 |                              |  |
| 127        | Reciept of Inspectors Binding Report  |                              | Wed 31/01/07                 |  |
| 128        | Adoption of Core Strategy (with Adopted State)                                      | Thu 01/03/07                 |                              | <b>01/03</b>   |
| 129        | Allocations Document  |                              | Mon 31/03/08                 |  |
| 130<br>131 | Studies & Evidence Gathering<br>Preperation of Issues and alternative Options       | Tue 01/11/05<br>Wed 01/02/06 |                              |  |
| 132        | Consultation on Issues and alternative Options                                      | Mon 03/04/06                 |                              |  |
| 133        | Prepare preferred options   | Mon 01/05/06                 | Fri 30/06/06                 |  |
| 134        | Public Consultation on preferred options  |                              | Mon 14/08/06                 |  |
| 135<br>136 | Preperation of AAP document   | Tue 15/08/06<br>Tue 14/11/06 |                              | 11/14  |
| 136        | Submission of AAP document<br>Representation Period                                 | Fri 01/12/06                 |                              |  |
| 138        | Analysis of Representations   |                              | Tue 30/01/07                 |  |
| 139        | Pre-Examination meeting   | Mon 02/04/07                 | Mon 02/04/07                 | <b>↓</b> 02/04   |
| 140        | Preperation for examination   | Tue 03/04/07                 |                              |  |
| 141<br>142 | Commencement of Examination<br>Reciept of Inspectors Binding Report                 | Mon 02/07/07<br>Tue 01/01/08 | Fri 28/12/07<br>Mon 31/03/08 |  |
| 143        | Adoption of AAP (with Adoption Statement)   |                              | Mon 31/03/08                 |  |
| 144        | Proposals Map   | Tue 01/11/05                 | Thu 01/11/07                 | ↓ ↓ ↓ ↓ ↓ ↓ ↓ ↓ ↓ ↓ ↓ ↓ ↓ ↓ ↓ ↓ ↓ ↓ ↓                  |
| 145        | Studies & Evidence Gathering  | Tue 01/11/05                 |                              |  |
| 146        | Preperation of Issues and alternative Options                                       | Wed 01/02/06                 |                              |  |
| 147<br>148 | Consultation on Issues and Options<br>Prepare preferred options                     | Mon 03/04/06<br>Thu 04/05/06 | Fri 28/04/06<br>Wed 05/07/06 |  |
| 149        | Public Consultation on preferred options  | Thu 06/07/06                 |                              |  |
| 150        | Preperation of AAP document   | Fri 18/08/06                 | Fri 17/11/06                 |  |
| 151        | Submission of AAP document  | Fri 17/11/06                 |                              | · · · · · · · · · · · · · · · · · · ·                  |
| 152<br>153 | Representation Period<br>Analysis of Representations                                | Fri 01/12/06<br>Mon 01/01/07 |                              |  |
| 153        | Pre-Examination meeting   | Mon 01/01/07<br>Mon 02/04/07 |                              | 02/04  |
| 155        | Preperation for exam  | Tue 03/04/07                 | Fri 29/06/07                 |  |
| 156        | Commencement of Examination   | Mon 02/07/07                 | Mon 02/07/07                 | <b>↓</b> 02 <u>1</u> 07                                |
| 157        | Reciept of Inspectors Binding Report<br>Adoption of AAR (with Adoption Statement)   | Tue 02/10/07                 |                              | 01/11  |
| 158<br>159 | Adoption of AAP (with Adoption Statement)<br>Development Control Policies           | Thu 01/11/07<br>Mon 02/10/06 | Thu 01/11/07<br>Mon 02/06/08 | • 0//11  |
| 160        | Studies & Evidence Gathering  | Mon 02/10/06                 |                              |  |
| 161        | Preperation of Issues and alternative Options                                       | Fri 01/12/06                 | Fri 29/12/06                 |  |
| 162        | Consultation on Issues and Options  |                              | Wed 31/01/07                 |  |
| 163<br>164 | Prepare preferred options<br>Public Consultation on preferred options               | Thu 01/03/07<br>Thu 29/03/07 | Wed 28/03/07<br>Thu 26/04/07 |  |
| 164        | Public Consultation on preferred options<br>Preperation of Policies                 | Fri 27/04/07                 |                              |  |
| 166        | Submission of Policies  | Fri 27/07/07                 | Fri 27/07/07                 | 27/07  |
| 167        | Representation Period   | Wed 01/08/07                 | Fri 31/08/07                 |  |
| 168        | Analysis of Representations   | Mon 03/09/07                 |                              |  |
| 169<br>170 | Pre-Examination Meeting<br>Preperation for Examination                              | Thu 01/11/07<br>Mon 03/12/07 |                              |  |
| 171        | Commencement of Examination   | Mon 03/03/08                 |                              |  |
| 172        | Reciept of Inspectors Binding Report  | Thu 01/05/08                 |                              |  |
| 173        | Adoption of Development Control policies (wit                                       |                              | Mon 02/06/08                 | ▲ 02/06  |



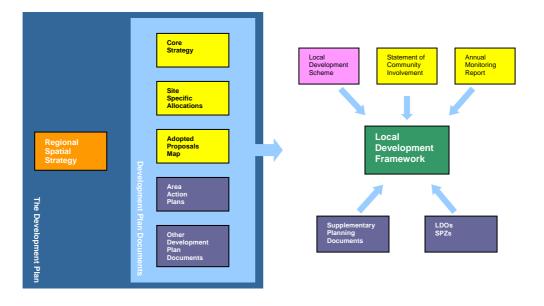


#### 1.2 Definitions

- 1.2.1 **Planning Policy Statements (PPS):** These policy documents are prepared at the national level, and provide guidance to assist in the preparation of the Regional Spatial Strategy and the various documents that will form the Local Development Framework. Over time they replace the current Planning Policy Guidance Notes (PPGs).
- 1.2.2 **Regional Spatial Strategy (RSS):** This has replaced Regional Planning Guidance and is now a statutory document. It will take account of guidance from the PPSs and PPGs. All documents prepared at the local level must take full account of the policies in the Regional Spatial Strategy. There is also scope to prepare sub-regional strategies.
- 1.2.3 **Local Development Framework (LDF):** Is a portfolio of planning documents prepared at the local level, which will replace the adopted Rossendale District Local Plan and the Joint Lancashire Structure Plan. The LDF will consist of both statutory and non-statutory planning documents, which are called Local Development Documents (LDD).
- 1.2.4 Local Development Documents (LDD): These are the planning policy documents, prepared at the local level, which will form the Local Development Framework for Rossendale. Types of LDD will include the Statement of Community Involvement, the Core Strategy (including Key Policies), a Proposals Map, an Allocations DPD and generic Development Control policies. Other types of LDDs that will be prepared include Area Action Plans and Supplementary Planning Documents. Local Planning Authorities may choose to work with adjoining authorities to prepare some LDDs.
- 1.2.5 **Development Plan Documents (DPD):** These are statutory Local Development Documents, which will be prepared at the local level. Examples of DPDs include the Core Strategy, a document setting out site specific allocations, the Proposals Map and Area Action Plans. Topic based DPDs can also be prepared to address specific issues.
- 1.2.6 Area Action Plans (AAP): Are specific types of DPD which will set out the planning framework for specific parts of the Borough where significant change or conservation is required, and will focus on implementation. AAPs will identify the distribution of uses, including specific site allocations, and will set out the timetable for implementing the proposals.
- 1.2.7 **Supplementary Planning Documents (SPD):** These are non-statutory Local Development Documents. They will be prepared to supplement statutory Development Plan Documents (DPD) and will be similar to the existing Supplementary Planning Guidance.
- 1.2.8 **Statement of Community Involvement (SCI):** This will be an LDD within the Local Development Framework. The SCI will set out how Rossendale Borough Council will involve the public and relevant stakeholders in the preparation of the LDF. It will specify the type and timing of participation expected for each Development Plan Document. The SCI will also set out how the Council will consult on planning applications and deal with pre-application discussions
- 1.2.9 Local Development Scheme (LDS): This document will explain how the local planning authority will develop its LDF and will include a timetable/ plan of key stages. The LDS will be updated each year.
- 1.2.10 **Sustainability Appraisal (SA):** This will be undertaken to assess environmental, social and economic sustainability of the policies (including alternatives) of the various DPDs and SPDs. The SA will take full account of the EU Directive on Strategic Environmental Assessment.
- 1.2.11 **Strategic Environmental Assessment (SEA):** This is a requirement under the European Directive and, combined with a full sustainability appraisal, will help improve policies to ensure they reflect sustainable development principles, in particular, environmental sustainability.



#### Diagram 2: Local Development Scheme Relationships



#### **1.3 Programme of LDF preparation**

- 1.3.1 The current Rossendale Local Plan was adopted in April 1995 and covered the period 1990 to 2001. It is, therefore, imperative that a complete spatial plan for Rossendale is developed quickly over the next few years to ensure that the Borough has up-to-date plan coverage. Work on the LDF for Rossendale is currently on-going in terms of preparing the evidence base for the Core Strategy and consultation on the issues and options for the identified Area Action Plans has commenced. This is in parallel with developing the earliest stages of the Sustainability Appraisal process.
- 1.3.2 The programme for the LDF, as set out in this document, proposes to ensure the early preparation of the Core Strategy, together with Area Action Plans for the Borough's key regeneration priorities, namely the Housing Market Re-structuring Pathfinder area in Bacup and Stacksteads, and also the redevelopment of Rawtenstall Town Centre. Other Development Plan Documents (DPDs) that will be prepared within the timeframe set out in this Local Development Scheme include an Allocations DPD and the Proposals Map, as well as a DPD to address Development Control Policies.
- 1.3.3 It is envisaged that SPDs will be identified for preparation within the first Annual Monitoring Report, which is intended to provide an update on DPD preparation and set out timescales for the following three rolling year period. Additional SPDs are likely to be prepared covering design issues and planning obligations. A DPD is also likely to be produced in the next rolling period which will consider conservation area issues.
- 1.3.4 Table 1 describes the LDDs that will be prepared as part of the Local Development Framework. It also indicates the timetable proposed for the preparation of the LDF for Rossendale.
- 1.3.5 This timetable is also illustrated on a Gantt Chart, shown at the beginning of this document. The chart includes key milestones for the production of each LDD. It also illustrates periods of community and stakeholder engagement.



#### Table 1: Schedule of proposed LDDs

| Document<br>Title                              | Status    | Brief description  | Chain of<br>Conformity   | Date for Issues<br>Consultation (Reg<br>25)                           | Date for preferred<br>options public<br>participation (Reg 26) | Date for<br>submission to<br>SoS (Reg 28) | Date for Pre-<br>Examination<br>meeting | Proposed<br>date for<br>adoption |
|--|-----------|--|--|---|--|---|---|----------------------------------|
| Statement of<br>Community<br>Involvement       | LDD       | Document sets out<br>the approach and<br>standards to be<br>applied to involving<br>the local community<br>and other<br>stakeholders in the<br>LDF preparation and<br>in planning<br>applications. | N/A  | N/A   | Sept - Oct 2005  | December 2005                             | January 2006                            | April 2006                       |
| Core Strategy                                  | DPD       | Sets out the strategic<br>vision, objectives,<br>aims and strategy for<br>the LDF.   | General conformity<br>with the RSS and<br>PPSs. Will conform<br>to all Council<br>strategies, including<br>the Community<br>Strategy and AAPs. | Aug - Oct 2005  | Dec 2005 – Jan 2006  | April 2006                                | June 2006                               | March 2007                       |
| Sustainability<br>Appraisal - Core<br>Strategy | Non – LDD | Identifies the social,<br>economic and<br>environmental<br>impacts of the Core<br>Strategy   | SEA EU Directive<br>and ODPM<br>guidelines.  | Appraisal of the<br>issues and alternative<br>options – Oct 2005      | Appraisal of the<br>preferred option –<br>Dec 2005             | SA Document -<br>March 2006               | N/A                                     | N/A                              |
| Allocations                                    | DPD       | Sets out the site<br>specific proposals for<br>the district.   | Conform to Core<br>Strategy, AAPs.   | April 2006  | July - August 2006   | November 2006                             | April 2007                              | March 2008                       |
| Sustainability<br>Appraisal –<br>Allocations   | Non – LDD | Identifies social,<br>economic and<br>environmental<br>impacts of the<br>Allocations DPD.  | SEA EU Directive<br>and ODPM<br>guidelines.  | Appraisal of the<br>Issues and alternative<br>Options –<br>March 2006 | Appraisal of the<br>preferred Option –<br>June 2006            | SA Document –<br>November 2006            | N/A                                     | N/A                              |



| Document<br>Title   | Status    | Brief description  | Chain of<br>Conformity   | Date for Issues<br>Consultation (Reg<br>25)                           | Date for preferred<br>options public<br>participation (Reg 26) | Date for<br>submission to<br>SoS (Reg 28) | Date for Pre-<br>Examination<br>meeting | Proposed<br>date for<br>adoption |
|---|-----------|--|--|---|--|---|---|----------------------------------|
| Proposals Map   | DPD       | Identifies the site<br>specific proposals for<br>the district.   | Conform to Core<br>Strategy and<br>Allocations DPD.  | April 2006  | July - August 2006   | November 2006                             | April 2007                              | November<br>2007                 |
| Sustainability<br>Appraisal –<br>Proposals Map                                  | Non – LDD | Identifies the social,<br>economic and<br>environmental<br>impacts of the<br>Proposals Map.  | SEA EU Directive<br>and ODPM<br>guidelines.  | Appraisal of the<br>Issues and alternative<br>Options –<br>April 2006 | Appraisal of the<br>preferred Option –<br>June 2006            | SA Document –<br>November 2006            | N/A                                     | N/A                              |
| Bacup /<br>Stacksteads<br>Area Action Plan<br>(Masterplan)                      | DPD       | Area Action Plan<br>detailing specific land<br>uses, areas for<br>change and detailed<br>policy for the Bacup /<br>Stacksteads HMR<br>Pathfinder area. | Conform to RSS,<br>Joint Lancashire<br>Structure Plan,<br>Core Strategy, and<br>Bacup / Stacksteads<br>ADF (ELEVATE) | June – July 2005  | October – November<br>2005                                     | December 2005                             | April 2006                              | October 2006                     |
| Sustainability<br>Appraisal –<br>Bacup /<br>Stacksteads<br>Area Action Plan     | Non – LDD | Identifies the social,<br>economic and<br>environmental effects<br>of the Area Action<br>Plan.   | SEA EU Directive<br>and ODPM<br>guidelines.  | Appraisal of Issues<br>and Options –<br>May 2005                      | Appraisal of Preferred<br>Options –<br>September 2005          | SA Document –<br>November 2005            | N/A                                     | N/A                              |
| Rawtenstall<br>Town Centre<br>Area Action Plan<br>(Masterplan)                  | DPD       | Area Action Plan<br>detailing specific land<br>uses, areas for<br>change and detailed<br>policy for Rawtenstall<br>Town Centre.                        | Conform to RSS,<br>Joint Lancashire<br>Structure Plan, Core<br>Strategy and<br>Proposals Map                         | March 2005  | June - July 2005   | October 2005                              | January 2006                            | September<br>2006                |
| Sustainability<br>Appraisal –<br>Rawtenstall<br>Town Centre<br>Area Action Plan | LDD       | Identifies the social,<br>economic and<br>environmental<br>impacts of the Area<br>Action Plan.   | SEA EU Directive<br>and ODPM<br>guidelines.  | Appraisal of Issues<br>and Options – March<br>2005                    | Appraisal of Preferred<br>Options –<br>May 2005                | SA Document –<br>September 2005           | N/A                                     | N/A                              |



| Document<br>Title   | Status  | Brief description  | Chain of<br>Conformity                                 | Date for Issues<br>Consultation (Reg<br>25)           | Date for preferred<br>options public<br>participation (Reg 26) | Date for<br>submission to<br>SoS (Reg 28) | Date for Pre-<br>Examination<br>meeting | Proposed<br>date for<br>adoption |
|---|---------|--|--|---|--|---|---|----------------------------------|
| Development<br>Control Policies   | DPD     | To provide specific<br>guidance on the<br>control of<br>development for<br>Rossendale. | Core Strategy,<br>Allocations DPD and<br>Proposals Map | January 2007  | March - April 2007   | July 2007                                 | November 2007                           | June 2008                        |
| Sustainability<br>Appraisal –<br>Guide for<br>Development<br>Control Policies | Non LDD | Identifies the social,<br>economic and<br>environmental<br>impacts of this<br>Guidance | SEA EU Directive<br>and ODPM<br>guidelines.            | Appraisal of Issues<br>and Options –<br>December 2006 | Appraisal of Preferred<br>Options –<br>February 2007           | SA Document –<br>July 2007                | N/A                                     | N/A                              |



### Section 2: Local Development Document & Development Plan Document Profiles

#### 2.1 Statement of Community Involvement

| Document Details | Statement of Community Involvement   |
|------------------|--|
|                  | Sets out the approach and standards to be applied when involving the community and     |
|                  | stakeholders in the preparation of the LDF   |
|                  | Borough wide   |
|                  | • LDD  |
|                  | All documents in the LDF must conform to this LDD                                      |
| Timetable        | Consultation – Sept/Oct 2005   |
|                  | <ul> <li>Submission to SoS – Dec 2005</li> </ul>                                       |
|                  | Pre-examination meeting – January 2006   |
|                  | Examination period – February 2006   |
|                  | Inspector's binding report – March 2006  |
|                  | Adoption and publication – April 2006  |
| Arrangements for | Forward Planning to lead, with significant input from Development Control, Community & |
| production       | Partnerships and involvement of the LSP.   |
|                  | Resources available within department - adequate                                       |

#### 2.2 Core Strategy

| Core |
|------|
|      |
|      |
|      |
| to   |
|      |
|      |
| )5   |
|      |
|      |
|      |
|      |
|      |
|      |
| vard |
| es   |
|      |
|      |
|      |

#### 2.3 Allocations DPD

| Document Details | Allocations  |
|------------------|--|
|                  | Site specific allocations, including justification.  |
|                  | Borough wide   |
|                  | • DPD  |
|                  | <ul> <li>Conform to Core Strategy, RSS, PPSs &amp; Community Strategy</li> </ul>                       |
| Timetable        | <ul> <li>Survey and pre-production complete February 2006</li> </ul>                                   |
|                  | <ul> <li>Key issues and consultation with specific and general bodies (Reg 25) – April 2006</li> </ul> |
|                  | Public participation on preferred options (Reg 26) – July/ August 2006                                 |
|                  | Submission to SoS – November 2006  |
|                  | Pre-examination meeting – April 2007   |
|                  | Examination period – July 2007   |
|                  | Inspector's binding report – January 2008  |
|                  | Adoption and publication – March 2008  |
| Arrangements for | Forward Planning to lead preparation, input from Community Strategy, LSP and local                     |
| production       | community.   |
|                  | Resources available within Council – adequate  |
|                  | <ul> <li>Stakeholder and community involvement as per SCI</li> </ul>                                   |

This document can be made available in other community languages, Braille, large print or audio tape upon request.



#### 2.4 Proposals Map

| Document Details | Proposals Map  |
|------------------|--|
|                  | • Site specific allocations, including justification, on OS mapbase at a recognised scale.             |
|                  | Borough wide   |
|                  | • DPD  |
|                  | <ul> <li>Conform to Core Strategy, RSS, PPSs, Community Strategy and Allocations DPD.</li> </ul>       |
| Timetable        | Survey and pre-production complete February 2006   |
|                  | • Key issues and consultation with specific and general bodies (Reg 25) – April 2006                   |
|                  | Public participation on preferred options (Reg 26) – July - August 2006                                |
|                  | Submission to SoS – November 2006  |
|                  | Pre-examination meeting – April 2007   |
|                  | Examination period – July 2007   |
|                  | Inspector's binding report – October 2007  |
|                  | Adoption and publication – November 2007   |
| Arrangements for | <ul> <li>Forward Planning to lead preparation, input from Community Strategy, LSP and local</li> </ul> |
| production       | community.   |
|                  | <ul> <li>Resources available within Council – adequate with consultancy assistance.</li> </ul>         |
|                  | Stakeholder and community involvement as per SCI   |

#### 2.5 Bacup / Stacksteads / Britannia Area Action Plan

| Document Details | Bacup/Stacksteads/Britannia Area Action Plan  |
|------------------|---|
|                  | <ul> <li>Masterplan for Bacup and Stacksteads (part of 'Elevate' project strategy)</li> </ul>   |
|                  | Bacup/Stacksteads HMR Intervention Area   |
|                  | • DPD   |
|                  | <ul> <li>Conform to RSS, Joint Lancashire Structure Plan, Community Strategy, Core Strategy,<br/>PPSs, and Backup/Stacksteads ADF.</li> </ul> |
| Timetable        | Survey and pre-production phase complete February 2005  |
|                  | Key issues and consultation with specific and general bodies (Reg 25) June – July 2005  |
|                  | Public participation on preferred options (Reg 26) – October - November 2005  |
|                  | Submission to SoS – December 2005   |
|                  | Pre-examination meeting – April 2006  |
|                  | Examination period – June 2006  |
|                  | Inspector's binding report – September 2006   |
|                  | <ul> <li>Adoption and publication – October 2006</li> </ul>   |
| Arrangements for | <ul> <li>Consultants to lead with input from Forward Planning and HMR Team.</li> </ul>  |
| production       | Resources available within Council adequate with consultancy assistance and input from  |
|                  | other sections.   |
|                  | Stakeholder and community involvement as per SCI and ELEVATE programme.   |

#### 2.6 Rawtenstall Town Centre Area Action Plan

| Document Details | Rawtenstall Town Centre Area Action Plan  |
|------------------|---|
|                  | Masterplan for Rawtenstall Town Centre  |
|                  | • DPD   |
|                  | <ul> <li>Conform to RSS, Joint Lancashire Structure Plan, Community Strategy, Core Strategy, and<br/>PPSs.</li> </ul> |
| Timetable        | <ul> <li>Survey and pre-production phase complete January 2005</li> </ul>   |
|                  | • Key issues and consultation with specific and general bodies (Reg 25) – March 2005                                  |
|                  | <ul> <li>Public participation on preferred options (Reg 26) June – July 2005</li> </ul>                               |
|                  | Submission to SoS – October 2005  |
|                  | Pre-examination meeting – January 2006  |
|                  | Examination period – March 2006   |
|                  | Inspector's binding report – July 2006  |
|                  | <ul> <li>Adoption and publication – September 2006</li> </ul>   |
| Arrangements for | Consultants to lead with input from Forward Planning.   |
| production       | Resources available within Council adequate with consultancy assistance   |
|                  | Stakeholder / community involvement as SCI.   |



#### 2.7 Development Control Policies

| Document Details | Set of policies and criteria to assess development proposals  |
|------------------|---|
|                  | Borough wide  |
|                  | • DPD   |
|                  | <ul> <li>Conform to Core Strategy, RSS, PPSs, Community Strategy, Allocations DPD and<br/>Proposals Map DPD.</li> </ul> |
|                  | Survey and pre-production complete May 2007   |
| Timetable        | • Key issues and consultation with specific and general bodies (Reg 25) – January 2007                                  |
|                  | Public participation on preferred options (Reg 26) March – April 2007   |
|                  | Submission to SoS – July 2007   |
|                  | Pre-examination meeting – November 2007   |
|                  | Examination period – February 2008  |
|                  | Inspector's binding report – May 2008   |
|                  | Adoption and publication – June 2008  |
| Arrangements for | <ul> <li>Forward Planning to lead, with significant input from Development Control.</li> </ul>                          |
| production       | <ul> <li>Resources available within Council – currently low</li> </ul>  |
|                  | Stakeholder and community involvement as per SCI  |

#### 2.8 Sustainability Appraisal (SA) Profile

| Format           | <ul> <li>Sustainability Appraisal will be based on the Toolkit to be prepared by consultants for<br/>Rossendale Borough Council using ODPM guidelines and the NWRA Toolkit.</li> </ul>         |
|------------------|--|
|                  | SA to take full account of the SEA EU Directive requirements   |
|                  | To be prepared for each DPD and SPD  |
|                  | Initial scoping report to be available at the Issues and Options Consultation stage  |
|                  | Final summary report to be submitted to SoS with submission DPD or draft SPD.  |
| Process          | Identify baseline information for SA, taking full account of SEA   |
|                  | <ul> <li>Identify key stakeholders and set up SA working group – to comprise equal input from<br/>people with social, economic and environmental backgrounds, to include members of</li> </ul> |
|                  | community and local businesses (ideally 6 people in total to make the work manageable)   |
|                  | Identify evaluation criteria   |
|                  | Initial evaluation of possible proposals, prior to Issues and Options consultation   |
|                  | Appraise alternative options and reasons for acceptance or rejection   |
|                  | Summary of SA to be submitted with DPD or SPDs.  |
| Arrangements for | Consultants appointed to identify objectives, prepare baseline information, and establish a  |
| production       | Toolkit, fully incorporating SEA requirements.   |
|                  | Consultants (or extra member of staff) to conduct SAs and lead the appraisal of proposals  |
|                  | and final policies.  |
|                  | <ul> <li>Small working group to evaluate policies and proposals. To include equal balance of<br/>representatives to provide economic environmental and social input.</li> </ul>                |



### **Section 3: Supporting Statement**

#### 3.1 Structure of the LDF

- 3.1.1 Work on the LDF for Rossendale is underway. The Community Strategy will inform a series of aims to lead the direction of the Core Strategy and the DPDs and SPDs. This will be cross-related to all other Council strategies and policies, as well as the Community Strategy.
- 3.1.2 The Core Strategy will combine the objectives of the Community Strategy, early community consultation, relevant planning policy, baseline information and the objectives of Council Strategies to relay a set of concise aims which will lead the LDF policy direction. The Core Strategy will set the strategic spatial framework for the DPDs and SPDs to follow. It will also include a Key Policy section, which will set a list of criteria against which all development should comply. The policies will identify the broad locations for development and will also set out a framework for Development Control decisions. Policies contained in the Core Strategy will reflect policy direction prepared at the national and regional levels. The Core Strategy will also contain a key diagram or spatial potrait which will illustrate the broad areas where development and regeneration are expected to take place.
- 3.1.3 An Allocations DPD will be prepared. This will take full account of the Core Strategy and will identify areas for development, including justification. A Proposals Map (on an Ordnance Survey map base) will also be prepared as a DPD. This will take full account of the Core Strategy and will reflect the areas for development as identified in the Allocations DPD. The Proposals Map will detail all site allocations.
- 3.1.4 Two Area Action Plans are being prepared for the Borough's key priority regeneration areas, where major change is intended. The Area Development Framework for the Bacup and Stacksteads Housing Market Pathfinder Area (which is part of the East Lancashire Elevate Programme) will be prepared to ensure that it can be used as AAP within the LDF. An AAP will also be prepared for Rawtenstall Town Centre, the Borough's administrative centre, in order to ensure that the current development proposals and potential projects within the Town Centre complement each other and can be considered within the context of the overall vision for the future of Rawtenstall Town Centre, and will address the lack of suitable facilities for a town within this hierarchy, as well as the currently poor environment in parts of the Town Centre These Area Action Plans will be produced slightly ahead of the Core Strategy, but will conform to saved policies in the emerging Joint Lancashire Structure Plan (to be adopted 31<sup>st</sup> March 2005).
- 3.1.5 A full Sustainability Appraisal will be produced for each DPD. Work on drafting the objectives and collecting the baseline information has begun, for the Area Action Plans and the Core Strategy. The Council has commissioned consultants to prepare a Toolkit, which will aid the assessment of policies contained in the DPDs and SPDs according to how they meet sustainability objectives.

#### 3.2 Consultation

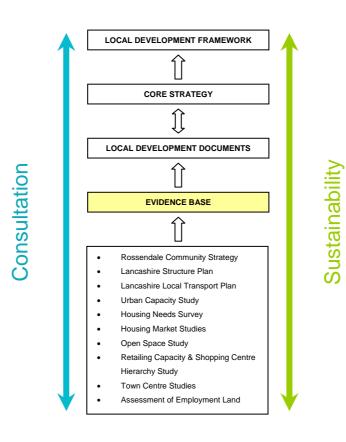
- 3.2.1 The LDF represents a new way of planning. The new system is more transparent and accountable. In particular there is to be a front loading approach towards community engagement.
- 3.2.2 The LDF for Rossendale will be prepared with the local community, including residents, local businesses and key stakeholders. A variety of methods will be used to engage local people including tried and tested methods, such as exhibitions and roadshows, but also introducing more modern techniques such as email and interactive electronic surveys. The SCI will detail the precise levels of consultation expected at key stages during the preparation process. A fundamental aim of Rossendale's LDF is to fully engage local people and provide clear links between the LDF and Community Strategy.



#### 3.3 Evidence Base

3.3.1 A comprehensive and accurate evidence base is essential to inform the preparation of the LDDs (see Diagram 3). The evidence base for Rossendale will be continuously developed. Further monitoring and technical studies will be prepared prior to the issues and options stage of the DPDs. See Table 3 for details and current status of the evidence base.

**Diagram 3: Local Development Scheme Inter-relationships** 





#### Table 2: The Evidence Base

| Evidence   | Date          | Proposed Action  | Proposed Date          |
|--|---------------|--|------------------------|
| Biological Heritage Sites register                             | 2003          | Annual monitoring collected from LCC   | 2004 and ongoing       |
| Indicative Floodplain Maps                                     | 2003          | Annual monitoring obtained from<br>Environment Agency                                      | 2004 and ongoing       |
| Historical Contamination                                       |               | Ongoing work within Environmental<br>Health Department – Rossendale BC                     | 2004 and ongoing       |
| Contaminated Land Strategy                                     | 2003          | Annual up-dates  | 2004 and ongoing       |
| Listed Buildings Register                                      | 2003          | Ongoing as new buildings are listed  | 2004 and ongoing       |
| Scheduled Ancient<br>Monuments – sites and<br>monuments record | 2003          | Updates obtained from LCC  | 2004 and ongoing       |
| Urban Potential Study  | 2000          | Based on revised Regional Methodology. Final Report due                                    | Spring 2005            |
| Housing Land Availability                                      | April<br>2004 | To be up-dated on a yearly basis (April<br>– March) with possible updates, as<br>required. | April 2005 and ongoing |
| Area Development<br>Frameworks (Confidential<br>Draft)         | 2003          | Expected date of endorsement   | 2005                   |
| Employment Land Availability                                   |               | To be prepared (to be up-dated on a yearly basis (April – March)                           | June 2004 and ongoing  |
| Retail Capacity Study  |               | Final Report due   | Spring 2005            |
| Retail land availability                                       |               | To be prepared. To be up-dated on a yearly basis (April –March)                            | June 2004 and ongoing  |
| Local Transport Plan   | 2001          | Up-dated by LCC  | 2005                   |
| Open Space / Playing Pitch<br>Strategy and Action Plan         |               | In preparation. Final Report   | Spring 2005            |
| Culture Strategy   | 2003          |  |                        |
| Rossendale District Local Plan                                 | 1995          | To be replaced by LDF  |                        |
| Local Agenda 21 (draft)  | 2001          | Now incorporated within Community Strategy   | N/A                    |
| Housing Strategy   |               | In preparation   | March 2005             |
| East Lancashire Economic<br>Development Strategy               | 2004          |  |                        |
| Community Strategy   | 2003          | Incorporating LA21. Action Plans<br>reviewed annually. Full review<br>timetabled.          | 2008                   |
| Consultation Strategy (Draft)                                  | 2003          |  |                        |
| Private sector Housing Strategy                                | 2003          |  |                        |
| Homelessness Review and Strategy                               | 2003          |  |                        |
| Housing Needs & Market<br>Assessment Survey                    | 1998          | Final Report due   | Spring 2005            |
| RBC Self Assessment  | 2003          |  |                        |
| Crime and Disorder Strategy 2002 – 2005                        | 2002          |  |                        |
| Woodland Strategy  | 1998          |  |                        |
| Southern Pennines Upland<br>Regeneration Project               | 2002          |  |                        |
| Strategy for redevelopment of Rossendale's Quarries            | 1998          |  |                        |
| Cycle and Bridleway Strategy                                   | 1997          |  |                        |
| National Land Use Database<br>(NLUD)                           | 2004          | Updated annually   |                        |
| State of Rossendale Report                                     | 2004          |  |                        |
| Rossendale Property Land Register                              |               | Updated monthly  |                        |



#### 3.4 Monitoring and Review

- 3.4.1 Review and monitoring are key aspects of the Government's Plan, Monitor and Manage approach to the planning system. Review and monitoring is essential to the successful implementation of the visions and objectives of the LDF.
- 3.4.2 Rossendale will produce an annual monitoring report by the 31<sup>st</sup> December each year. The Annual Monitoring Report will detail:
  - 1. The implementation of the LDS
  - 2. The extent to which policies in the LDDs are being achieved
  - 3. The extent to which the Core Strategy has been followed.
- 3.4.3 As part of the annual monitoring, this LDS will be reviewed annually to provide a rolling threeyear programme.

#### 3.5 **2008** and Beyond

- 3.5.1 The LDS shows the programme content for the following three years. Monitoring and Review will be an important aspect of the ongoing work, as referred to above. Resources must allow for further development and refinement of the constituent parts of the LDF. Rossendale intends to bring local planning into local neighbourhoods, and the programme from 2008 will introduce an opportunity for local people to undertake planning-for-real projects to develop spatial plans for the local areas.
- 3.5.2 Other DPDs likely to be added in the following Local Development Scheme include a Conservation Areas document. Planning obligations and Development in the Countryside, together with a design guide are intended to be produced as SPDs and are likely to be introduced when this Local Development Scheme is updated.

#### 3.6 Risk Assessment

#### Table 3: Identification of Areas of Risk

| Risk                                 | Problem   | Mitigation Measures  |
|--------------------------------------|---|--|
| Programme slippage                   | Key milestones within the LDF<br>will not be met. A spatial plan will<br>not be delivered | The Council has taken a realistic view to the<br>programme and has decided to address the key<br>documents of the Core Strategy and Area Action<br>Plans for key regeneration areas.         |
| Staff Turnover                       | Under-resourced to take forward the LDF preparation.                                      | Allocation of responsibility across the team will<br>ensure consistency in the absence of a member of<br>staff. The Council has adopted an approach to the<br>use of consultancy assistance. |
| Inability to recruit                 | Under-resourced to take forward the LDF preparation.                                      | The Council will endeavor to fill vacant posts. (e.g. Planning Officer position filled 01/04/2005)   |
| Capacity of Planning<br>Inspectorate | Inability to meet deadlines for<br>examination will result in<br>Adoption delays          | The Council has endeavored to spread the hearing dates to avoid congestion within the Rossendale programme.  |

#### 3.7 Resources

3.7.1 The Forward Planning Team at Rossendale Borough Council currently comprises the following posts: Senior Planning Officer (1), a Planning Officer (1) and a Planning Technician. Managerial support will be available from the Head Economic Regeneration and Spatial Development. In addition the post of Spatial Development Manager has been re-advertised, offering more favourable conditions, and this manager will be responsible on a day to day basis for the LDF, when appointed.



3.7.2 The Council has also commissioned consultants to undertake specific aspects of the LDF. Halsall Lloyd Partnership are progressing the Area Action Plan for the Bacup and Stacksteads Housing Pathfinder and Arups are producing the AAP for Rawtenstall Town Centre. The Council is also in the process of asking consultants to tender to undertake the earlier stages of the Core Strategy (i.e. up to participation on the preferred options, expected November 2005) in order to address the current shortfall in staffing within the section. The resources to be afforded to the preparation of an LDF will be as follows:

#### Table 4: Resources

| Officer  | Tasks   | Time spent on LDF<br>(%) |
|--|---|--------------------------|
| Head of Spatial<br>Development and<br>Economic<br>Regeneration | Overall responsibility for the Council's planning functions, including service business planning.                                 | 25%                      |
| Spatial<br>Development<br>Manager                              | Day to day management of the Forward Planning<br>Team i.e. Core Strategy preparation, LDD<br>preparation, consultation.           | 50%                      |
| Senior Planning<br>Officer                                     | Gathering baseline information, managing consultants, monitoring, Core Strategy preparation, LDD preparation, consultation.       | 100%                     |
| Planning Officer &<br>Assistant Planner                        | Gathering baseline information, managing<br>consultants, monitoring, Core Strategy preparation,<br>LDD preparation, consultation. | 100%                     |
| Planning Technician  | Gathering baseline information, monitoring and survey.  | 80%                      |

3.7.3 Rossendale Borough Council is committed to the early preparation of an LDF. Work has begun on the collection of baseline information and monitoring studies. Day to day management of the Team will be provided by the Spatial Development Manager, when appointed), responsible for both Development Control and Forward Planning sections. The Head of Service will be likely to devote 25% of time to the Local Development Framework process.

#### 3.8 Incorporating Existing Policies

3.8.1 Rossendale District Local Plan covers the period 1991 – 2001 and is now in many respects out-of-date, particularly in respect of policies that rely upon numeric references. However, the Local Plan contributes to decision making on planning applications and will continue to be of use until such time as appropriate LDDs are in place. This particularly relates to non-numeric, criteria-based policies. In line with the Transitional Arrangements detailed in PPS12 (Local Development Frameworks) the Rossendale Local Plan will be 'saved' for 3 years on commencement of the Act. The Rossendale Local Plan will therefore maintain development plan status until this is superseded by updated policy in the LDF. An extension to the three year period will be sought for the following policy which is intended to remain in force for the period covered by the proposed LDF:

#### Table 5: Saved Policies

| Current Status    | Title          | Proposed Action |
|-------------------|----------------|-----------------|
| Local Plan Policy | DS3 Green Belt | Save            |



3.8.2 The remaining policies of the Local Plan will continue for 3 years or until such time as they are replaced by emerging Local Development Documents, identified in this LDS. Some policies will be deleted at the end of the three year saved period (See Table 6)

Please note: Timings of replacement policies are shown in the Schedule of LDDs.

#### Table 6: Deleted Policies

| Current Status    | Title  | Proposed Action   |
|-------------------|--|---|
| Local Plan Policy | DS1 Urban Boundary                                   | Replace – Core Strategy                                   |
|                   |  | Allocations DPD, Proposals Map                            |
| Local Plan Policy | DS2 Settlements                                      | Replace – Core Strategy                                   |
| Local Plan Policy | DS4 Inset Villages                                   | delete  |
| Local Plan Policy | DS5 Development outside the Urban                    | Replace – Core Strategy                                   |
| -                 | Boundary and Green Belt                              |   |
| Local Plan Policy | DS6 Community Uses                                   | Replace – Core Strategy                                   |
| Local Plan Policy | E1 Greenland   | Replace – Core Strategy                                   |
| Local Plan Policy | E2 Recreation Areas                                  | Replace – Core Strategy                                   |
| Local Plan Policy | E3 Nature Conservation                               | Replace – Core Strategy                                   |
| Local Plan Policy | E4 Tree Preservation                                 | delete  |
| Local Plan Policy | E5 Environmental Improvement Areas                   | delete  |
| Local Plan Policy | E6 Ground Instability                                | delete  |
| Local Plan Policy | E7 Contaminated land                                 | Replace – Core Strategy                                   |
| Local Plan Policy | E8 Landfill Sites                                    | delete  |
| Local Plan Policy | E9 Pollution   | Replace – Core Strategy                                   |
| Local Plan Policy | E10 Groundwater Protection                           | Replace – Core Strategy                                   |
| Local Plan Policy | E11 Water Supplies                                   | delete  |
| Local Plan Policy | E12 Noise Attenuation                                | delete  |
| Local Plan Policy | E12 Noise Attenuation<br>E13 Noise Sources           | delete  |
|                   |  |   |
| Local Plan Policy | C1 Countryside Access                                | delete  |
| Local Plan Policy | C2 Moorlands   | delete  |
| Local Plan Policy | C3 Area of Special Landscape                         | delete  |
| Local Plan Policy | C4 Agricultural Land                                 | delete  |
| Local Plan Policy | C5 Alternative Farm Income                           | delete  |
| Local Plan Policy | C6 Re-use of rural buildings                         | delete  |
| Local Plan Policy | C7 Agricultural buildings                            | delete  |
| Local Plan Policy | C8 Countryside Recreation                            | delete  |
| Local Plan Policy | C9 Access to the countryside                         | delete  |
| Local Plan Policy | C10 Valley Ways                                      | delete  |
| Local Plan Policy | C11 Pennine Bridleways                               | delete  |
| Local Plan Policy | C12 Waterbased recreation                            | Replace - Core Strategy                                   |
| Local Plan Policy | C13 Woodland and Trees                               | delete  |
| Local Plan Policy | C14 Touring Caravans                                 | delete  |
| Local Plan Policy | HP1 Conservation Areas                               | Replace – Core Strategy<br>Development Control DPD        |
| Local Plan Policy | HP2 Listed Buildings                                 | Replace – Core Strategy<br>Development Control DPD        |
| Local Plan Policy | HP3 Satellite Dishes                                 | delete  |
| Local Plan Policy | HP4 New uses for Old Buildings                       | delete  |
| Local Plan Policy | HP5 Shop Fronts                                      | delete  |
| Local Plan Policy | HP6 Ancient Monuments                                | Replace – Core Strategy<br>Development Control DPD        |
| Local Plan Policy | DC1 Development Criteria                             | delete  |
| Local Plan Policy | DC2 Landscaping                                      | delete  |
| Local Plan Policy | DC3 Public Open Space                                | delete  |
| Local Plan Policy | DC4 Materials  | delete  |
| Local Plan Policy | DC5 Advertisements                                   | delete  |
| Local Plan Policy | DC6 Dormers  | delete  |
|                   | DC6 Dormers<br>DC7 Development in Large Gardens      |   |
| Local Plan Policy |  | delete  |
| Local Plan Policy | DC8 Overhead Lines                                   | delete  |
| Local Plan Policy | DC9 Wind Farms                                       | delete  |
| Local Plan Policy | DC10 Telecommunications Development                  | delete  |
| Local Plan Policy | DC11 Satellite Antenna                               | delete  |
| Local Plan Policy | DC12 Cat and Dog Boarding/Breeding<br>Establishments | delete  |
| Local Plan Policy | J1 Land for Employment                               | Replace – Core Strategy<br>Allocations DPD, Proposals Map |

This document can be made available in other community languages, Braille, large print or audio tape upon request.



#### **Table 6: Deleted Policies continued**

| Current Status                         | Title   | Proposed Action  |
|--|---|--|
|  | J2 Service Industries                             |  |
| Local Plan Policy                      | J2 Service industries                             | Replace – Core Strategy,<br>Allocations DPD, Proposals Map |
| Local Plan Policy                      | 12. Eviating Employment Areas                     | Replace – Core Strategy, Allocation                        |
| Local Plan Policy                      | J3 Existing Employment Areas                      | Proposals Map  |
| Least Dian Daliay                      | J4 Hazardous Industries                           | delete   |
| Local Plan Policy<br>Local Plan Policy | J5 Tourism  | Replace – Core Strategy                                    |
|  |   | delete   |
| Local Plan Policy                      | H1 Conversions of Upper Floors in Town<br>Centres | delete   |
| Local Plan Policy                      | H2 Protection of Garage Sites                     | delete   |
| Local Plan Policy                      | H3 Land for Residential Development               | Replace – Core Strategy,                                   |
|  |   | Allocations DPD, Proposals Map                             |
| Local Plan Policy                      | T1 Road Hierarchy                                 | delete   |
| Local Plan Policy                      | T2 Access Improvements                            | delete   |
| Local Plan Policy                      | T3 Commercial Traffic                             | delete   |
| Local Plan Policy                      | T4 Car parking                                    | Replace – Core Strategy,                                   |
|  |   | Development Control DPD                                    |
| Local Plan Policy                      | T5 Commercial Vehicle Parking                     | delete   |
| Local Plan Policy                      | T6 Pedestrians                                    | delete   |
| Local Plan Policy                      | T7 Cycling  | delete   |
| Local Plan Policy                      | T8 Access for Disabled People                     | delete   |
| Local Plan Policy                      | T9 Waterfoot By-pass                              | delete   |
| Local Plan Policy                      | T10 Bus Services                                  | delete   |
| Local Plan Policy                      | T11 Access to Principal Road Network              | delete   |
| Local Plan Policy                      | Traffic in Town Centres                           | delete   |
| Local Plan Policy                      | Off-Street Car Parking                            | delete   |
| Local Plan Policy                      | Roads in Major Residential Sites                  | delete   |
| Local Plan Policy                      | S1 Major Retail proposals in Town Centres         | delete   |
| Local Plan Policy                      | S2 Major Retail Proposals Outside Town            | delete   |
| -                                      | Centres   |  |
| Local Plan Policy                      | S3 Offices in Shopping Streets                    | delete   |
| Local Plan Policy                      | S4 Hot Food Shops                                 | delete   |
| Local Plan Policy                      | S5 Convenience Shops                              | delete   |
| Local Plan Policy                      | S6 Shop Fronts                                    | delete   |

3.8.3 In addition the emerging Joint Lancashire Structure Plan has been adopted March 2005. The policies in this Plan will be saved for at least 3 years, until replaced by the appropriate Local Development Framework policies, or policies in the Regional Spatial Strategy.

#### 3.9 Conclusion

3.9.1 This Local Development Scheme details the work which will be undertaken in Rossendale in order to produce a Local Development Framework for the area. This is in line with the Government's proposals to modernise the planning system. This LDS will be reviewed annually, but provides a valuable starting point to lead preparation. It also provides information to the local community and interested stakeholders about the process and when they can expect to become involved and participate.



For further information please contact:

Colin Walker Head of Economic Regeneration & Spatial Development Rossendale Borough Council Town Hall Rawtenstall BB4 7 LZ

01706 242345

colinwalker@rossendalebc.gov.uk

or

Stephen Pimlott Planning Officer Forward Planning Rossendale Borough Council Town Hall Rawtenstall BB4 7 LZ

01706 244794

stephenpimlott@rossendale.gov.uk