

All drawings remain the copyright of this practice.

All measurements to be checked on site.

All discrepancies to be made known to BWD.

Revision

Date	Rev	Description	Init
22/09/11	P1	Preliminary Issue	JRP
27/10/11	P2	Ownership Boundary Added	JRP
11/11/11	P3	Planning Issue	JRP

## beverley wood design bud

Sterling House +44 (0) 2 Back St Annes Road West +44 (0) 1253 732 864

Lytham St Annes Lancashire FY8 1RD England studia@bwd.uk.com

## CLIENT

Orthoplastics Ltd Unit A, Beech Industrial Estate, Bacup, Lancs

## **PROJECT**

Grove Mill Refurbishment Todmorden Road, Bacup

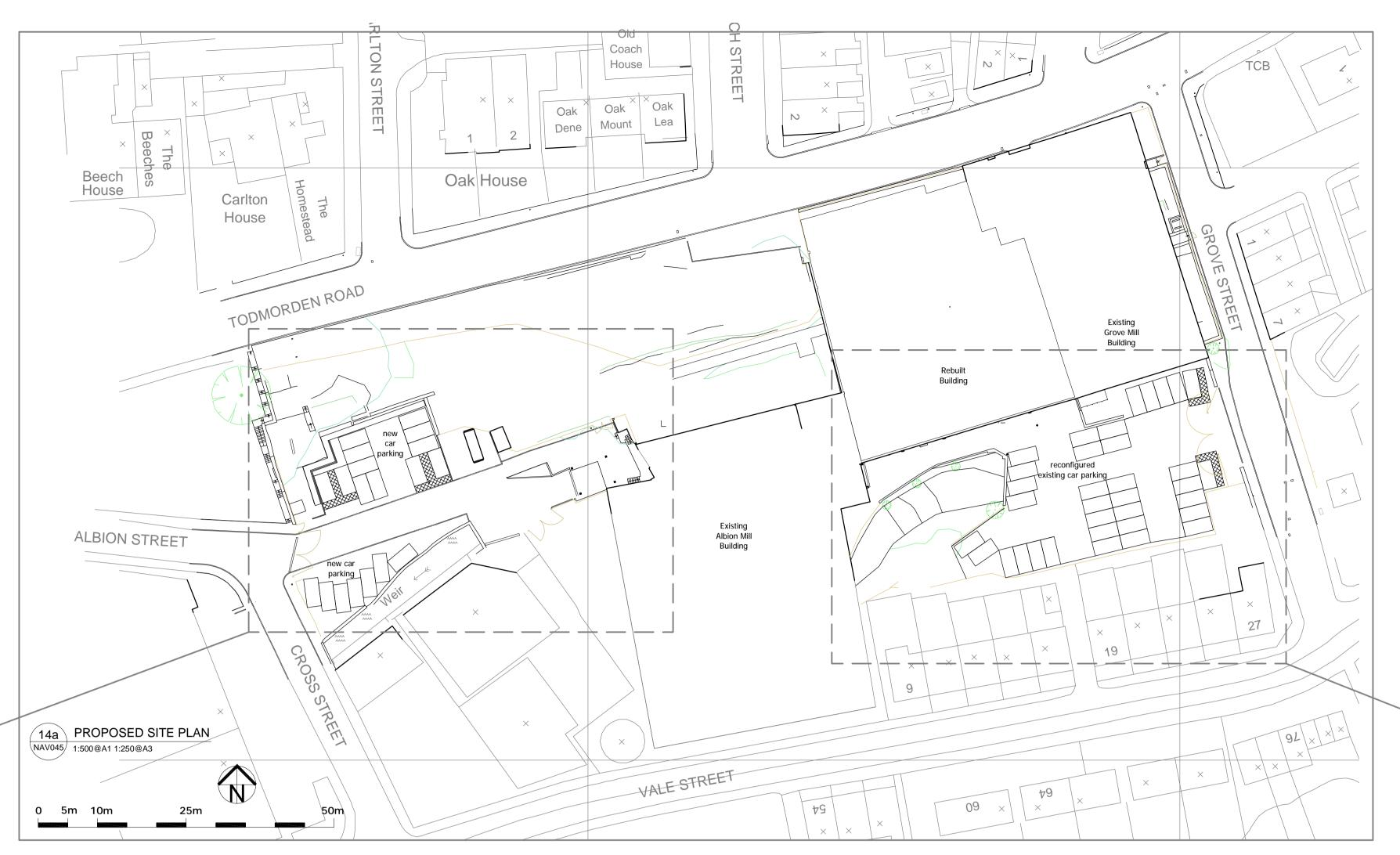
## DRAWING TITLE

Site Layout

Existing Site Location Plan

SCALE DRAWN DATE 1:1250 @ A4 Sept 2011 DRG NO. REVISION

NAV045-10 Р3





All discrepancies to be made known to BWD.

Revision

Date Rev Description Init
22/09/11 P1 Preliminary Issue JRP
11/11/11 P2 Planning Issue JRP

All drawings remain the copyright of this practice.

beverley wood design

Sterling House +44 (0) 1253 732 864

2 Back St Annes Road West
Lytham St Annes www.bwd.uk.com
Lancashire studio@bwd.uk.com
FY8 1RD England

Orthoplastics Ltd
Unit A, Beech Industrial Estate, Bacup, Lancs

PROJECT
Grove Mill Refurbishment
Todmorden Road, Bacup
DRAWING TITLE

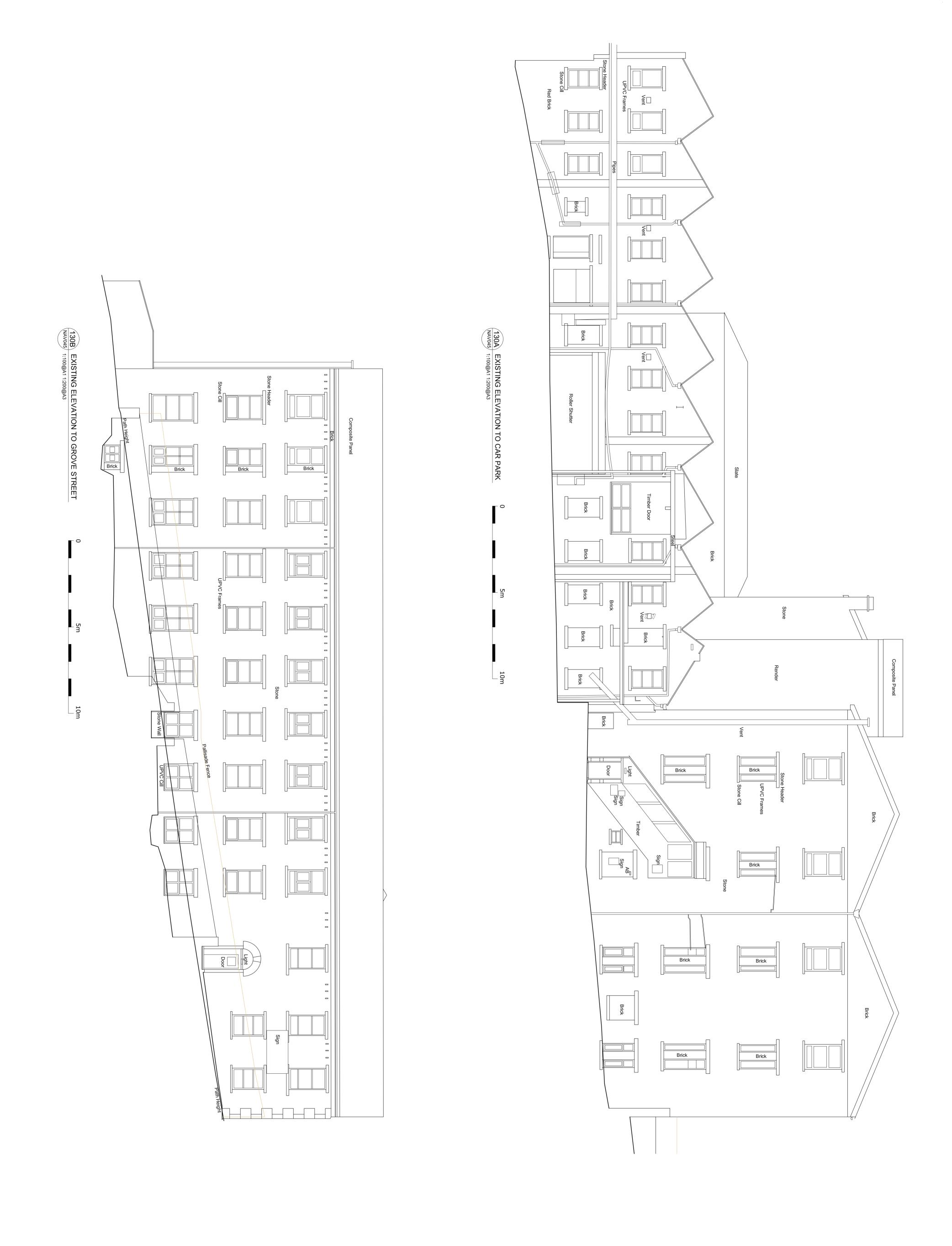
DRAWING TITLE
Grove Mill - Proposed Site
Proposed Site Plan Layouts
SCALE DRA'


 SCALE
 DRAWN
 DATE

 1:500@A1 1:200@A1 jrp
 Nov 2011

 DRG NO.
 REVISION

 NAV045 - 14
 P2





All drawings remain the copyright of this practice.

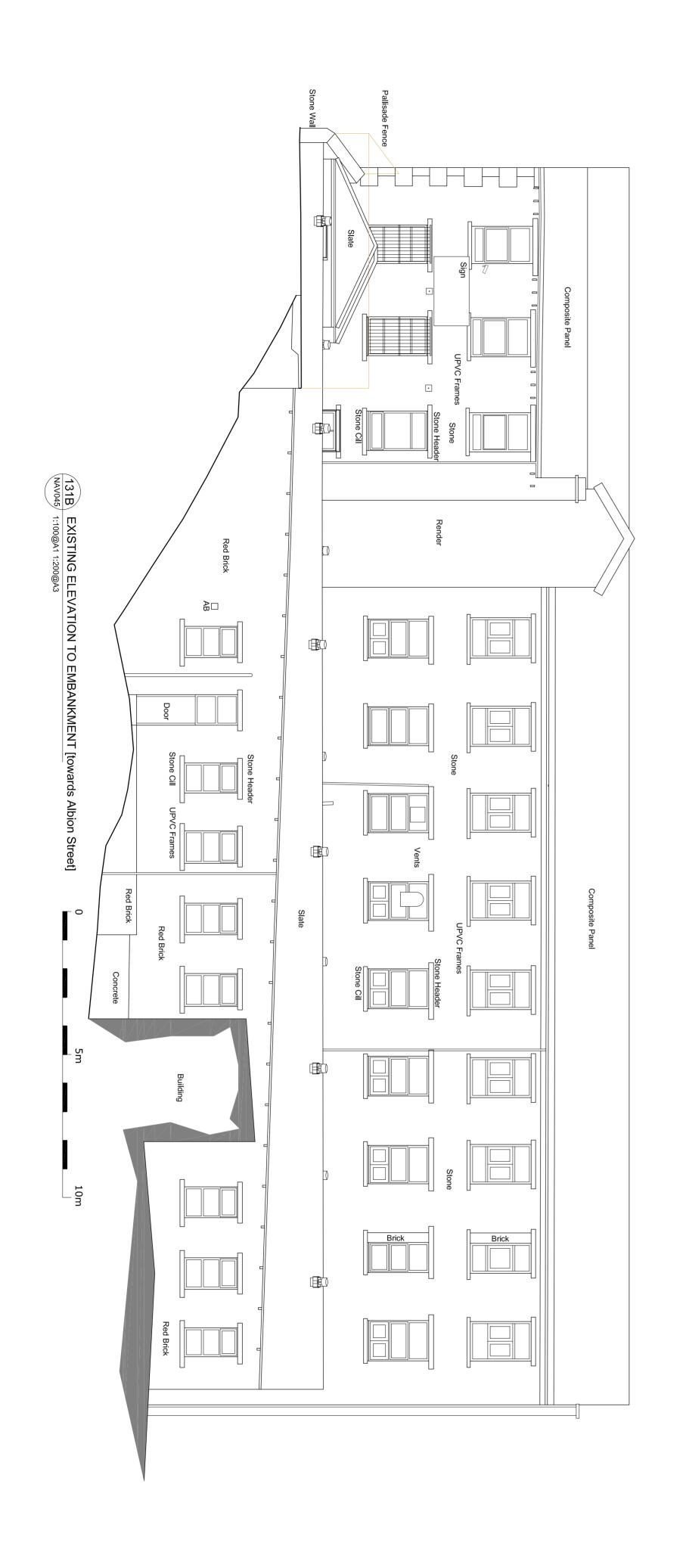
All measurements to be checked on site.

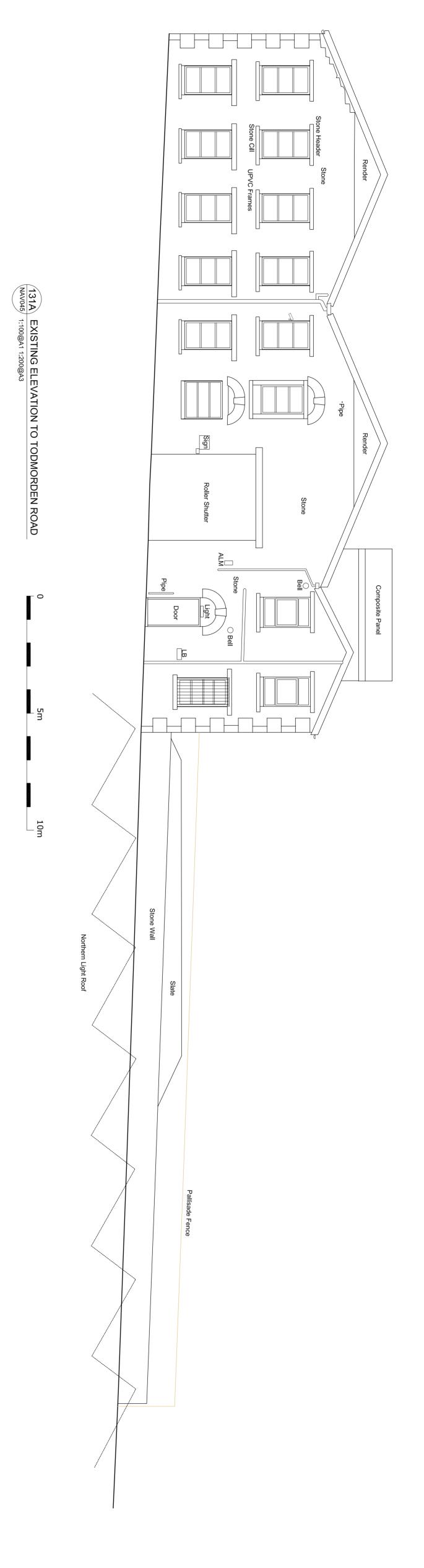
All discrepancies to be made known to BWD.

Revision

Date Rev Description

11/11/11 P1 Planning Issue





Sterling House +44 (0) 1253 732 864
2 Back St Annes Road West
Lytham St Annes studio@bwd.uk.com
Lancashire studio@bwd.uk.com
Lancashire studio@bwd.uk.com
P78 1RD England

CLIENT
Orthoplastics Ltd
Unit A, Beech Industrial Estate, Bacup, Lancs
PROJECT
Grove Mill Refurbishment
Todmorden Road, Bacup
DRAWING TITLE
Grove Mill - Existing
Existing Elevations to Todmorden Road & Embankment
SCALE DRAWN
1:100@A1 1:200@A3 jrp
DRG NO.

NAV045 - 131

DUG

REVISION

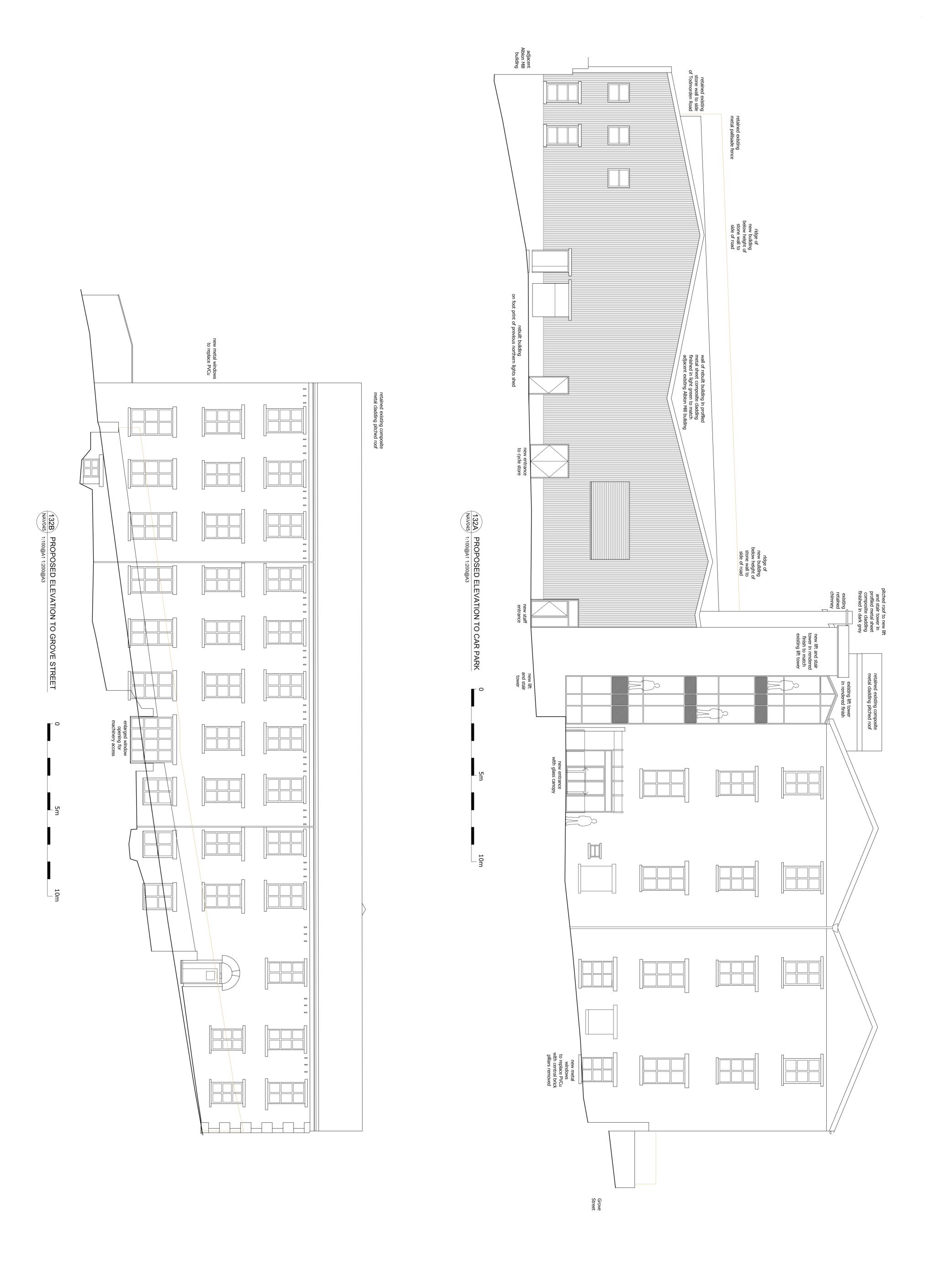
All drawings remain the copyright of this practice.


All measurements to be checked on site.

All discrepancies to be made known to BWD.

Revision

Date Rev Description In P1 Planning Issue





All drawings remain the copyright of this practice.

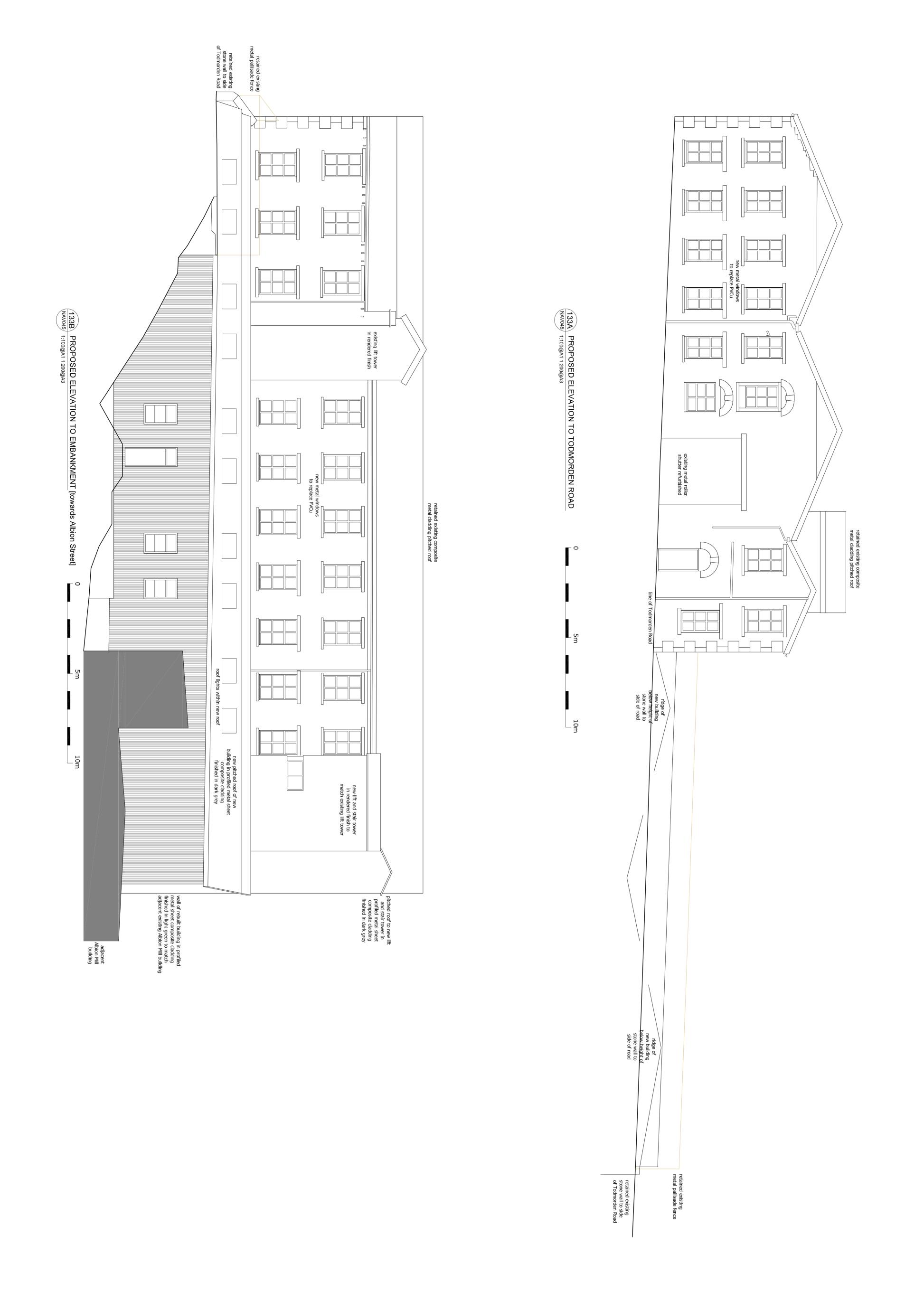
All measurements to be checked on site.


All discrepancies to be made known to BWD.

Revision

Date Rev Description

11/11/11 P1 Planning Issue





All drawings remain the copyright of this practice.

All measurements to be checked on site.

All discrepancies to be made known to BWD.

Revision

Date Rev Description Init

11/11/11 P1 Planning Issue JRP