





Reproduced from the Ordnance Survey map with the permission of the Controller of Her Majesty's Stationery Office (C) Crown Copyright 2004





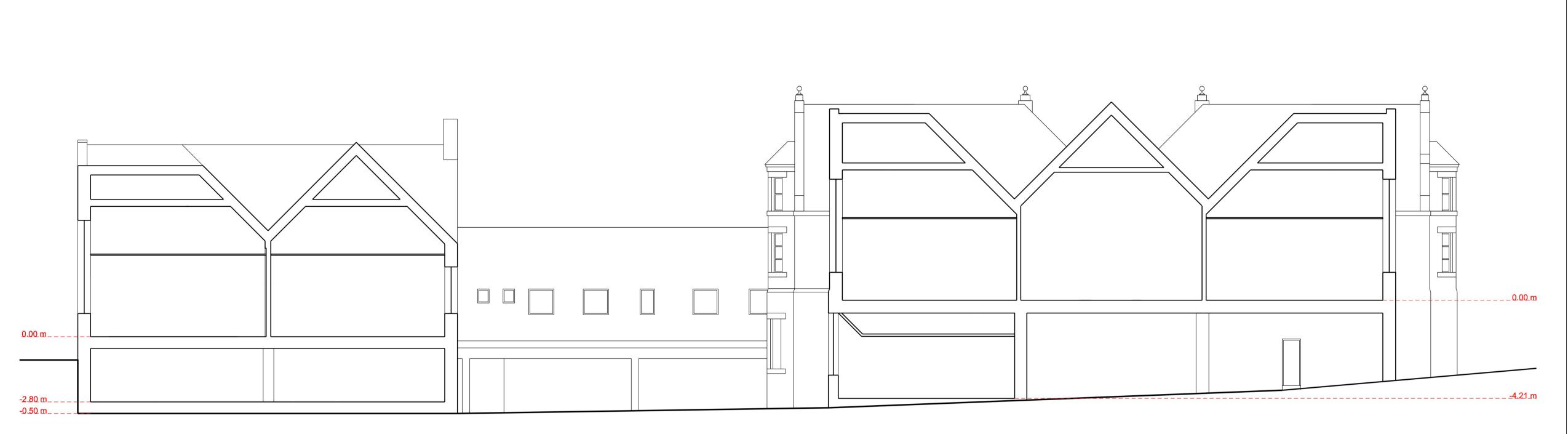












#### Notes:

All work is to be carried out to the latest current British standards Codes of Practice and recognised working practices.

All work and materials should comply with Health and Safety Legislation.

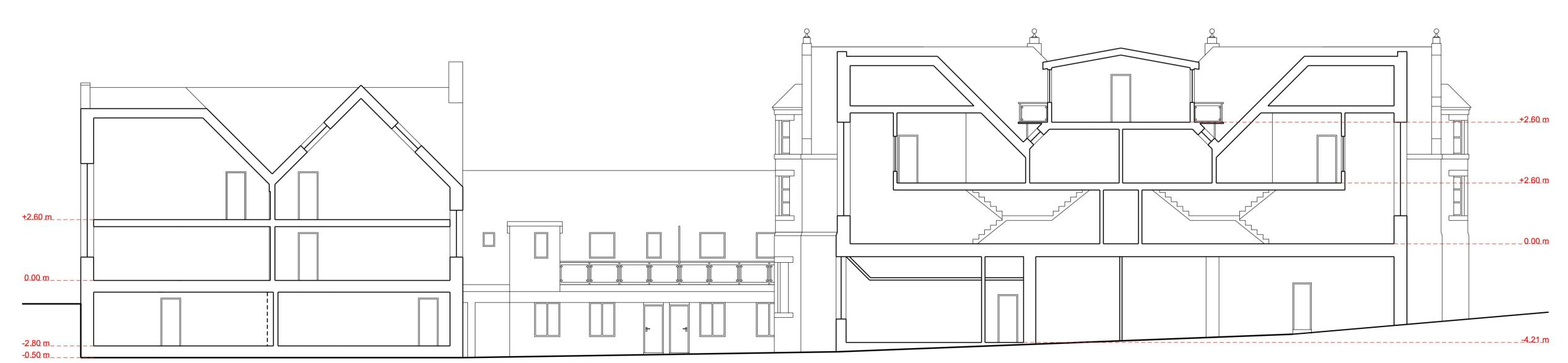
All dimensions are in milimetres unless where explicitly shown otherwise.

The contractor should check and certify all dimensions as work proceeds and notify the architect of any discrepancies.

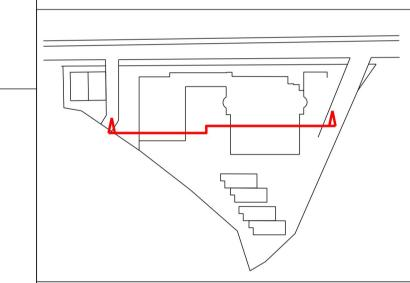
Do not scale off the drawings, if in doubt, please ask.

We are not liable for any work undertaken prior to Full Planning Consent and or Building Regulations Approval.

## Section Through Existing Building



Section Through Proposed Building





### Project:

Waterfoot Primary School, Thornfield Avenue, BB4 9AP

ritie:

Section

Scale:

1:100 @ A1

Drawing Number:

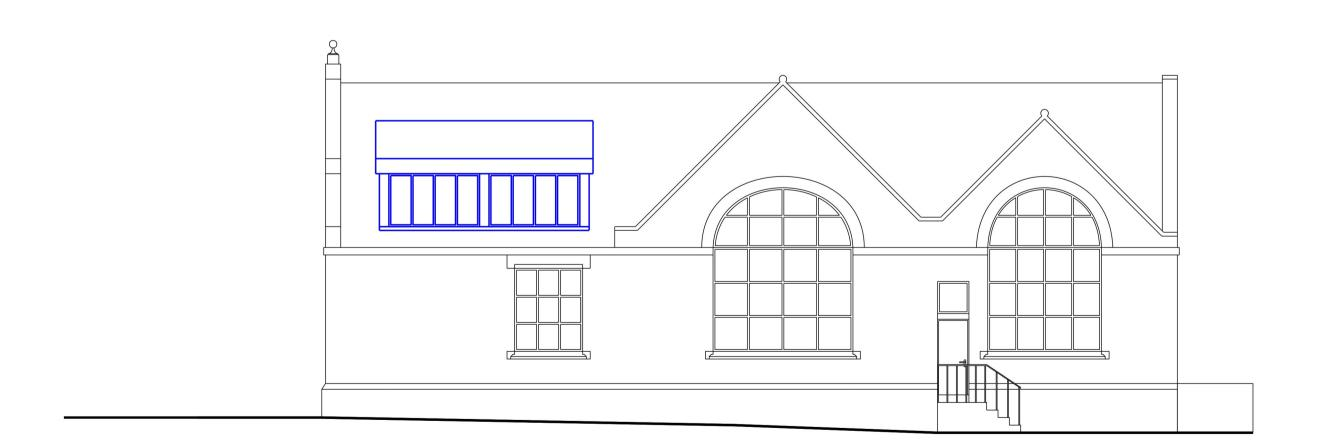
WPS-V7\_EB-301







# **Existing West Elevation**



## Proposed West Elevation

#### Notes:

All work is to be carried out to the latest current British standards Codes of Practice and recognised working practices.

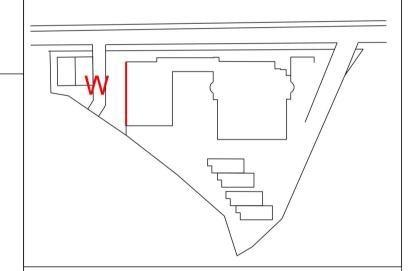
All work and materials should comply with Health and Safety Legislation.

All dimensions are in milimetres unless where explicitly shown otherwise.

The contractor should check and certify all dimensions as work proceeds and notify the architect of any discrepancies.

Do not scale off the drawings, if in doubt, please ask.

We are not liable for any work undertaken prior to Full Planning Consent and or Building Regulations Approval.





Project:

Waterfoot Primary School, Thornfield Avenue, BB4 9AP

Title

West Elevation

Scale:

1:100 @ A1

Drawing Number:

WPS-V7\_EB-204



## **Existing East Elevation**



## Proposed East Elevation

#### Notes:

All work is to be carried out to the latest current British standards Codes of Practice and recognised working practices.

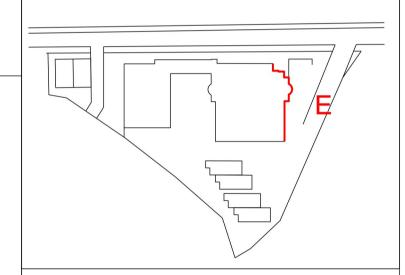
All work and materials should comply with Health and Safety Legislation.

All dimensions are in milimetres unless where explicitly shown otherwise.

The contractor should check and certify all dimensions as work proceeds and notify the architect of any discrepancies.

Do not scale off the drawings, if in doubt, please ask.

We are not liable for any work undertaken prior to Full Planning Consent and or Building Regulations Approval.





Project:

Waterfoot Primary School, Thornfield Avenue, BB4 9AP

Title:

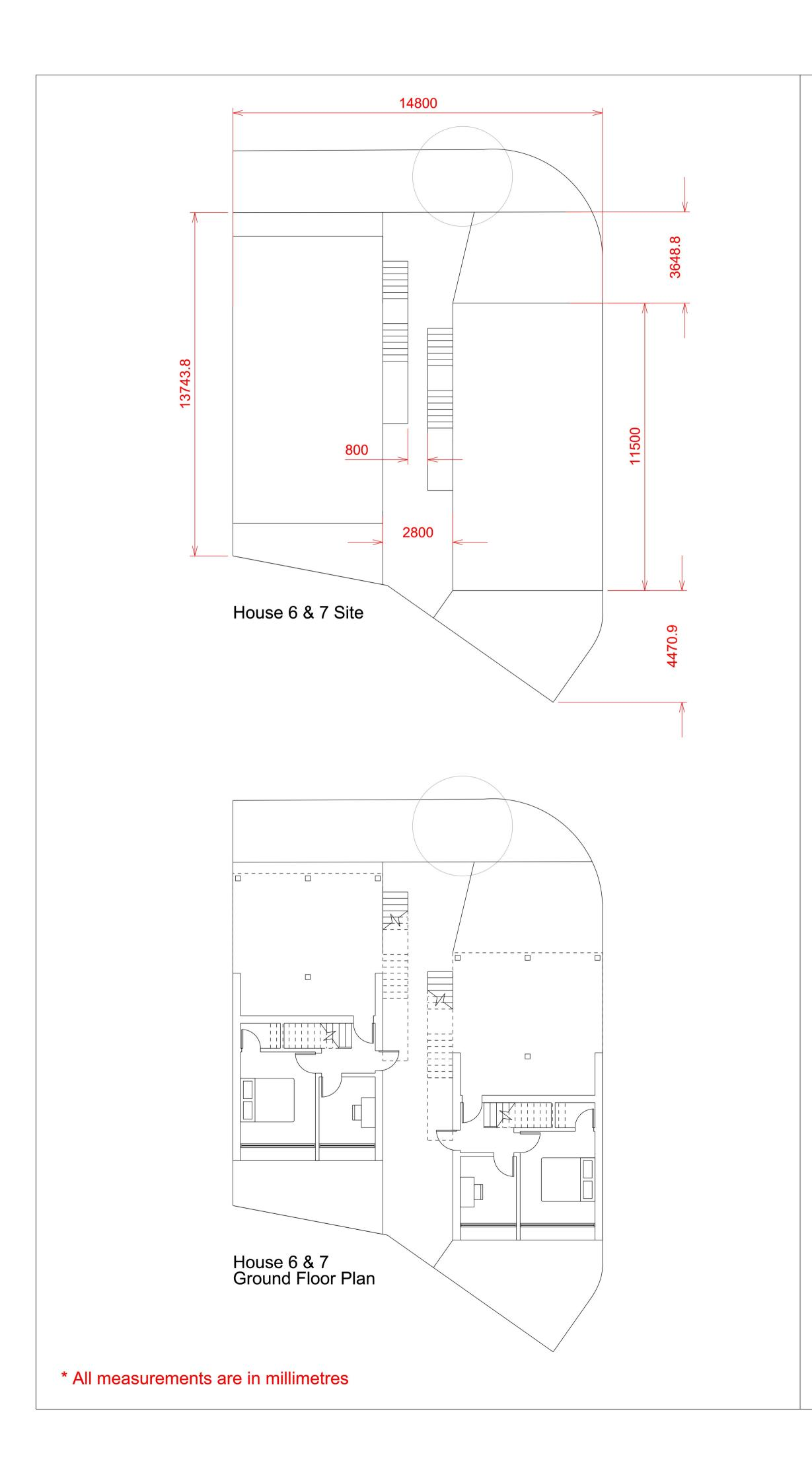
East Elevation

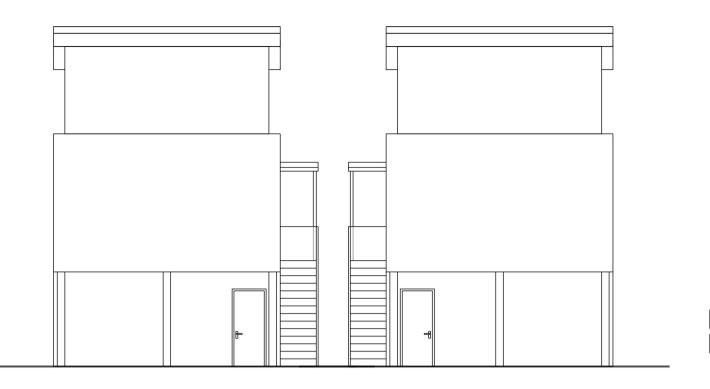
Scale:

1:100 @ A1

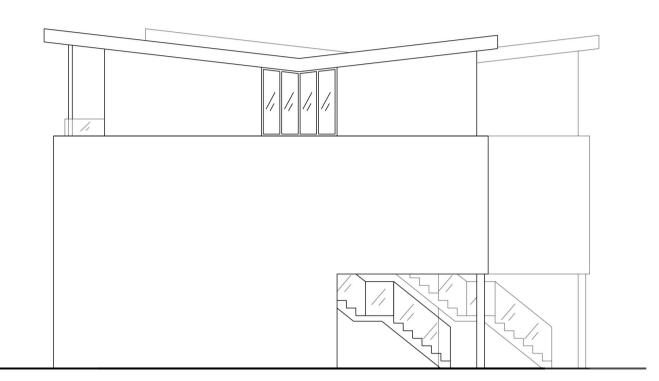
Drawing Number:

WPS-V7\_EB-202

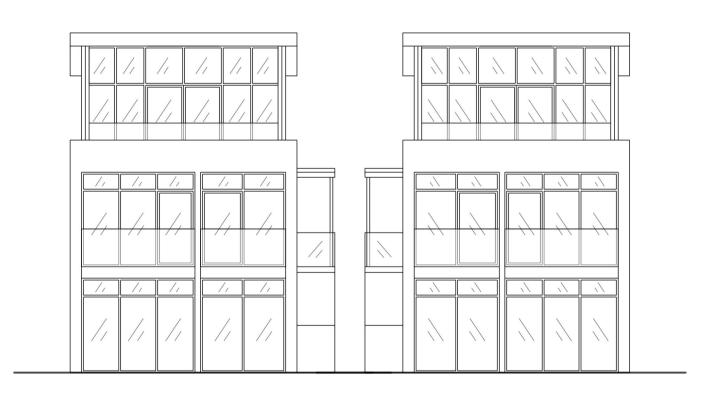




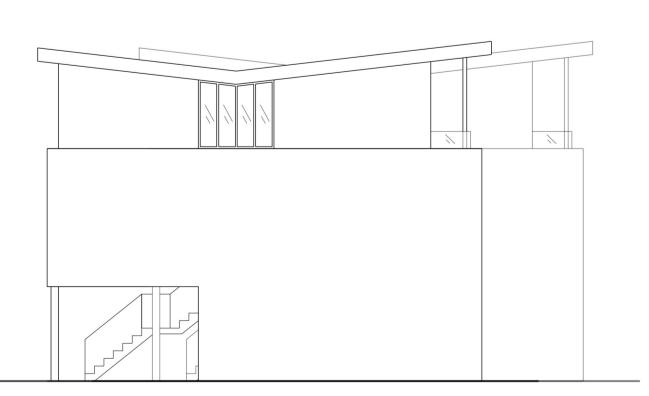
House 6 & 7 North Elevation



House 6 & 7
East Elevation



House 6 & 7 South Elevation



House 6 & 7 West Elevation

#### Notes:

All work is to be carried out to the latest current British standards Codes of Practice and recognised working practices.

All work and materials should comply with Health and Safety Legislation.

All dimensions are in milimetres unless where explicitly shown otherwise.

The contractor should check and certify all dimensions as work proceeds and notify the architect of any discrepancies.

Do not scale off the drawings, if in doubt, please ask.

We are not liable for any work undertaken prior to Full Planning Consent and or Building Regulations Approval.



Project:

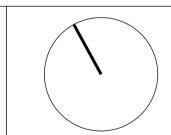
Waterfoot Primary School, Thornfield Avenue, BB4 9AP

Title:

House 1 & 2 - Site in Context & Elevations

Scale:

1:100 @ A1



Drawing Number:

WPS-V7\_NBW-201.401