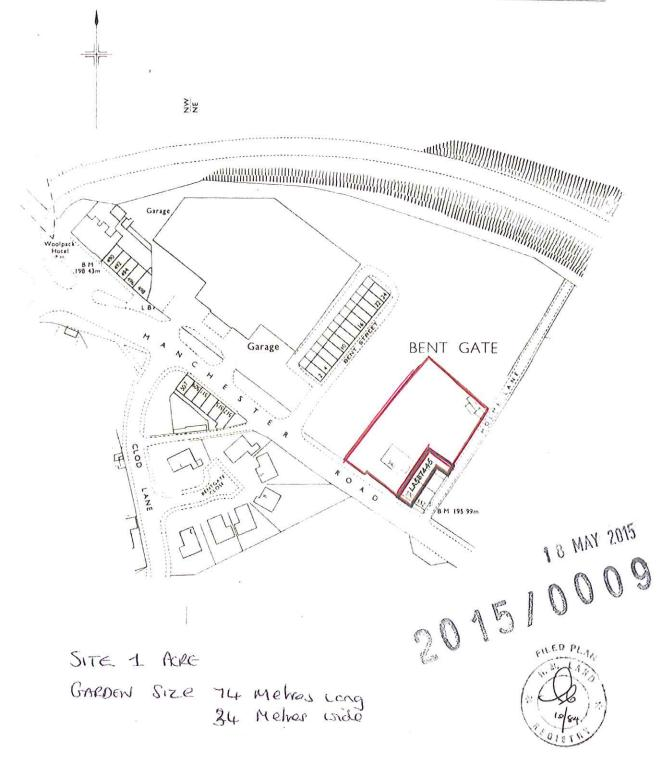
Planning Applications 2015/0009.

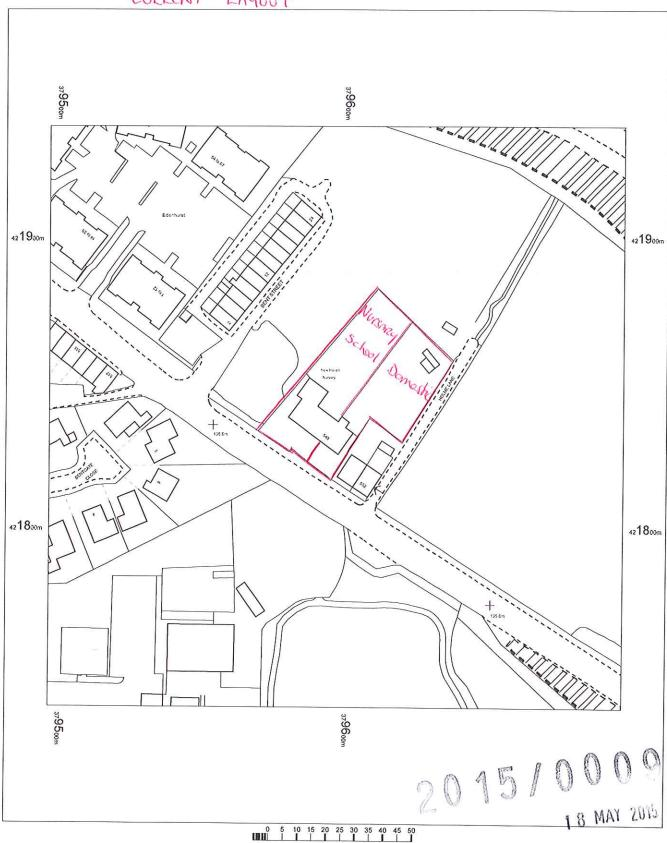
LOCATION PLAN

		TITL	TITLE NUMBER	
H.M. LAND REGISTRY		LA 5	LA 503996	
ORDNANCE SURVEY PLAN REFERENCE	SD 7921	section D	Scale 1/1250	
COUNTY LANCASHIRE DISTRICT ROSSENDALE		© Crown copyright 1977		



This is a print of the view of the title plan obtained from Land Registry showing the state of the title plan on 02 March 2015 at 12:03:16. This title plan shows the general position, not the exact line, of the boundaries. It may be subject to distortions in scale. Measurements scaled from this plan may not match measurements between the same points on the ground.

This title is dealt with by Land Registry, Fylde Office.



0 5 10 15 20 25 30 35 40 45 50

546-548 Manchester Road Haslingden Rossendale Lancashire BB4 6LN

OS MasterMap 1250/2500/10000 scale 28 April 2015, ID: MDP-00423668 www.malcolmhughes.co.uk

1:1250 scale print at A4, Centre: 379597 E, 421840 N

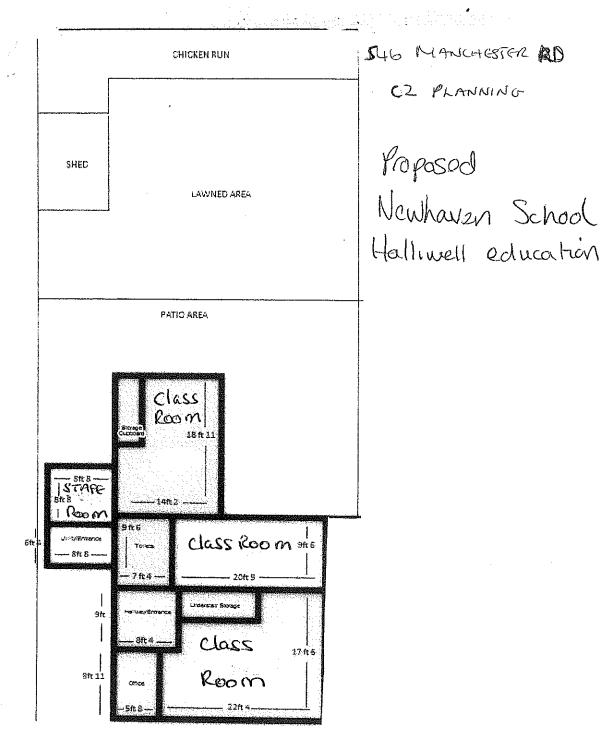
©Crown Copyright Ordnance Survey. Licence no. 100019980

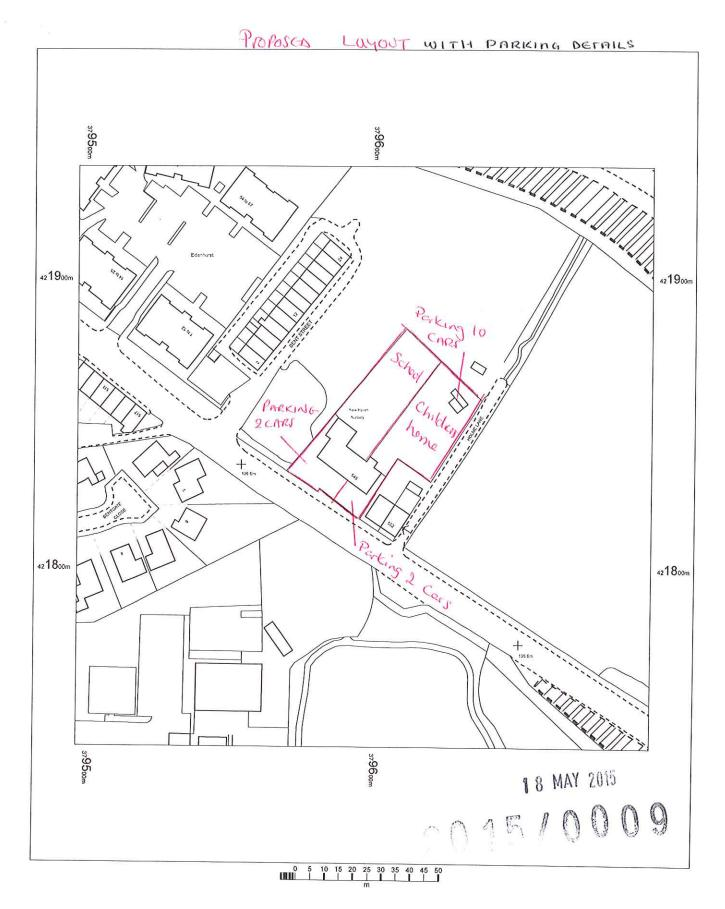


Ordnance Survey

MALCOLM HUGHES LAND SURVEYORS

Tel: 0161 926 0650





546-548 Manchester Road Haslingden Rossendale Lancashire BB4 6LN

OS MasterMap 1250/2500/10000 scale 28 April 2015, ID: MDP-00423668 www.malcolmhughes.co.uk

1:1250 scale print at A4, Centre: 379597 E, 421840 N

©Crown Copyright Ordnance Survey. Licence no. 100019980



MALCOLM HUGHES LAND SURVEYORS

Chartered Land Surveyors Ordnance Survey

Tel: 0161 926 0650