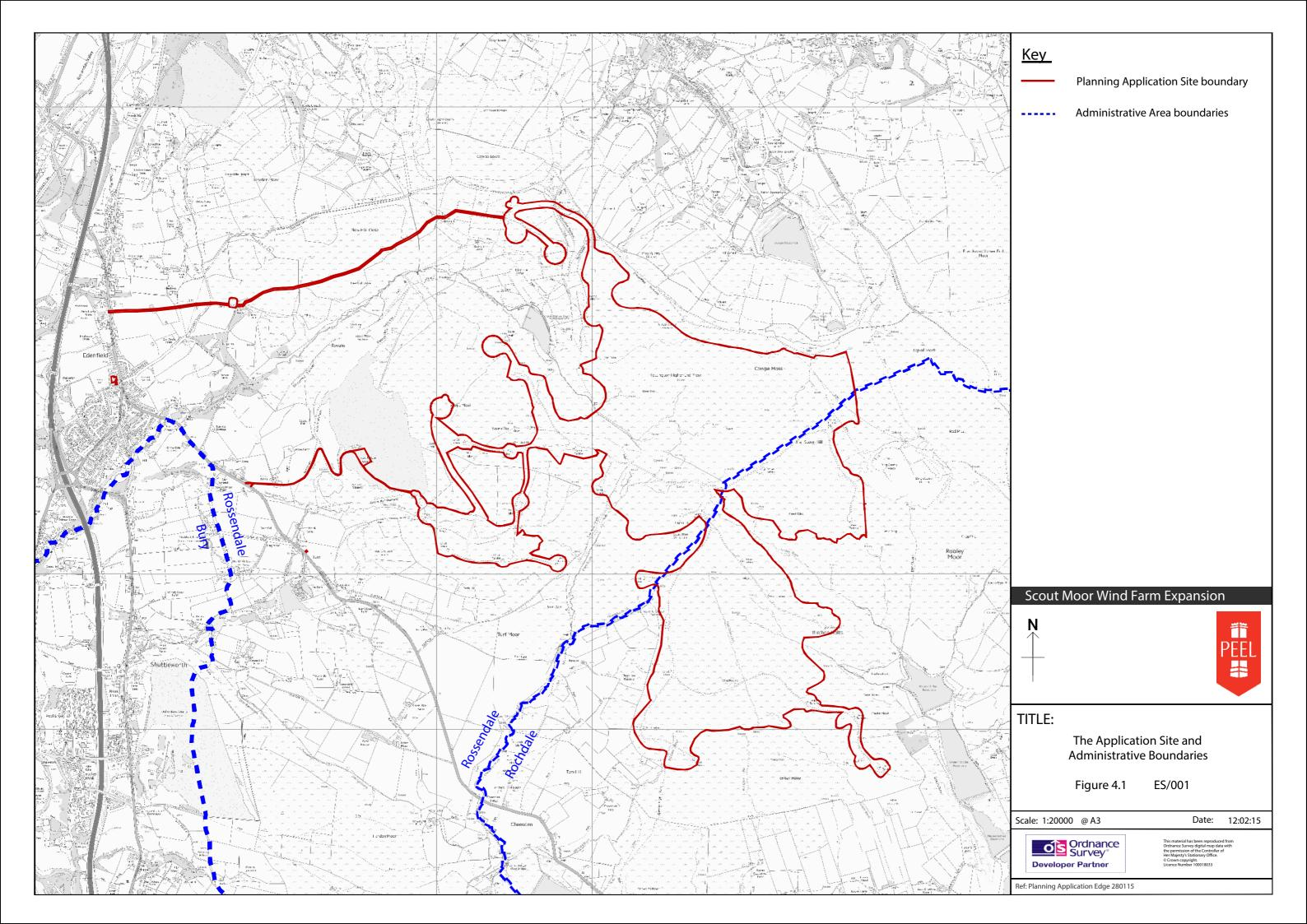
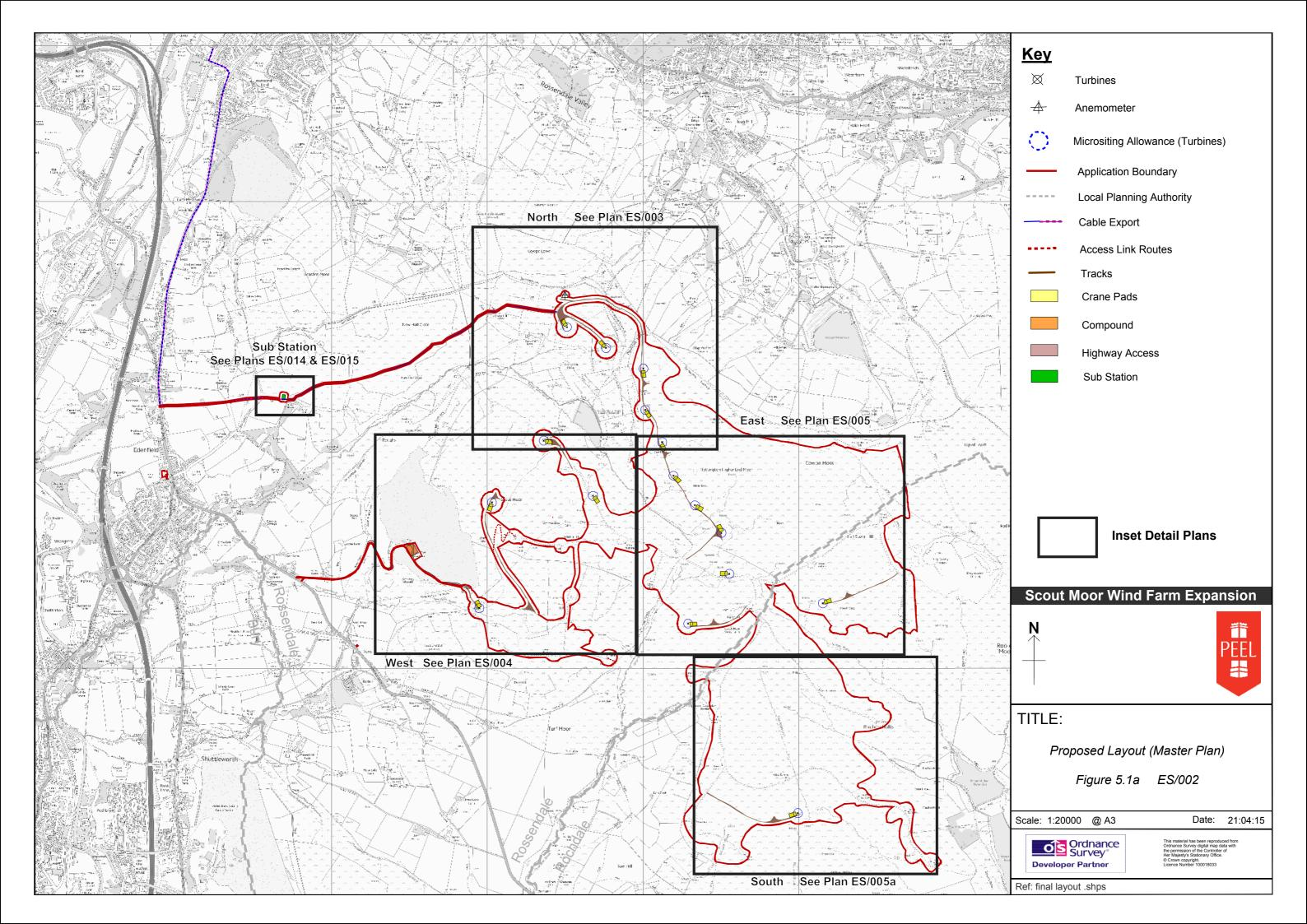


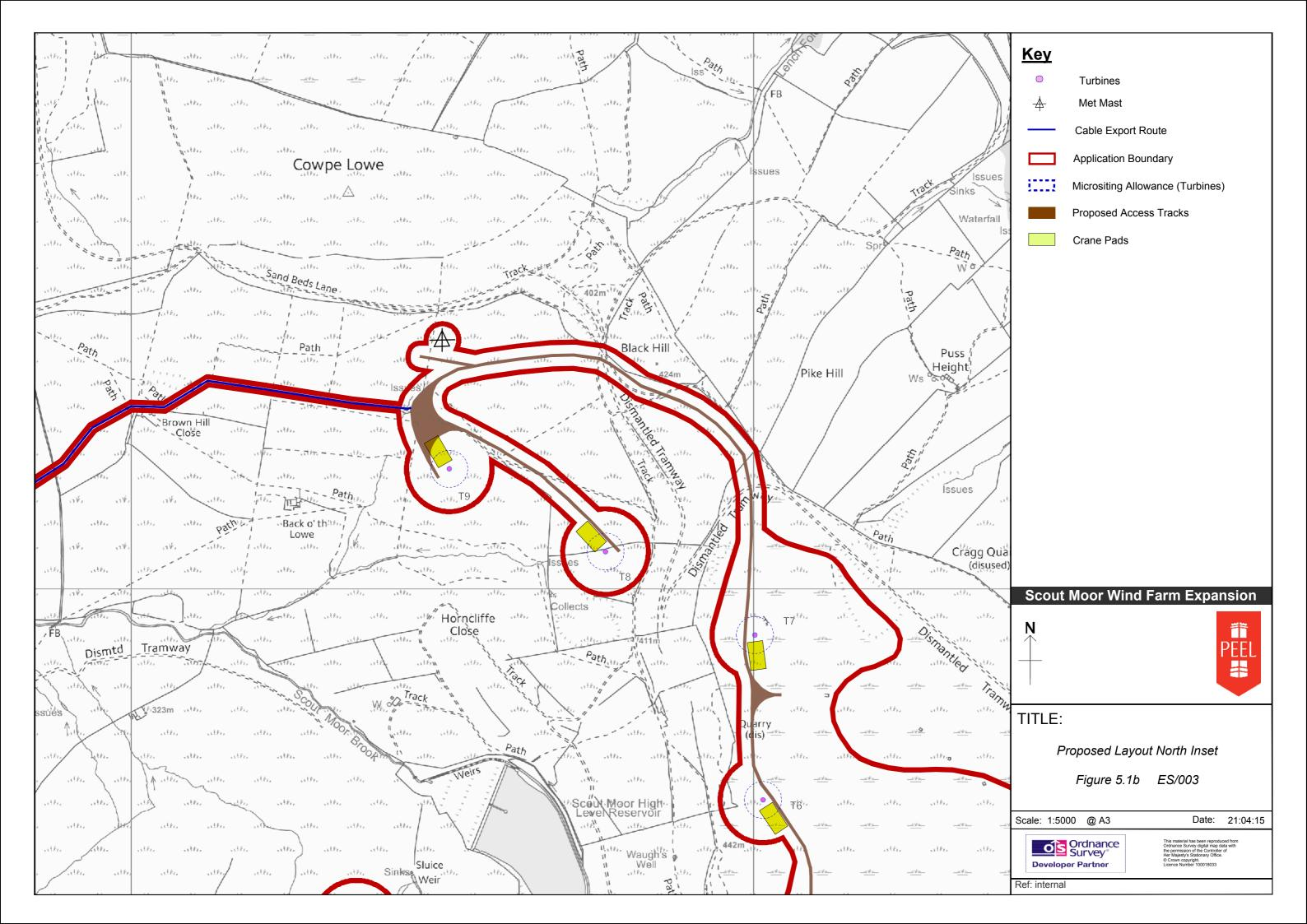


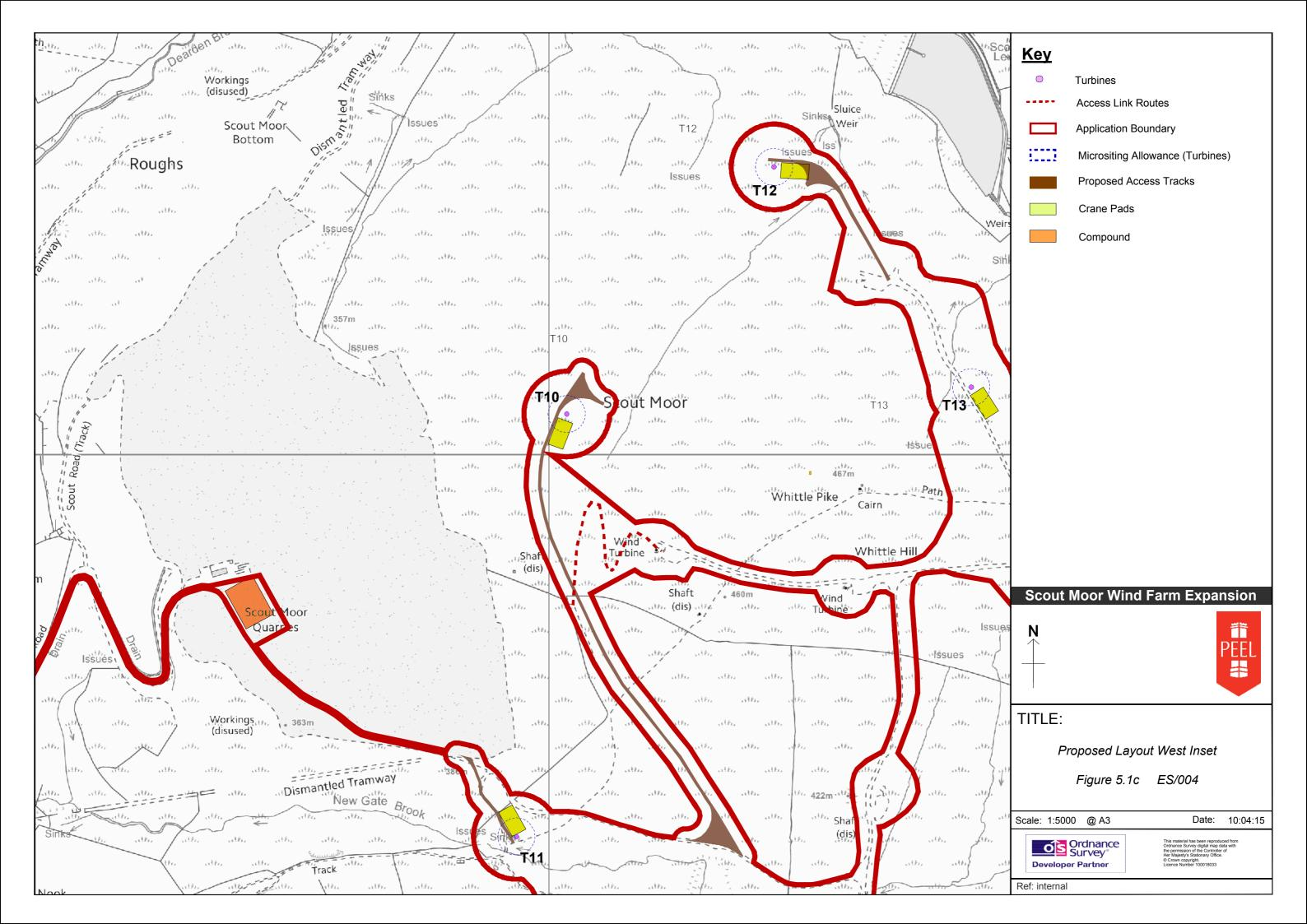
Planning Application Drawing Schedule

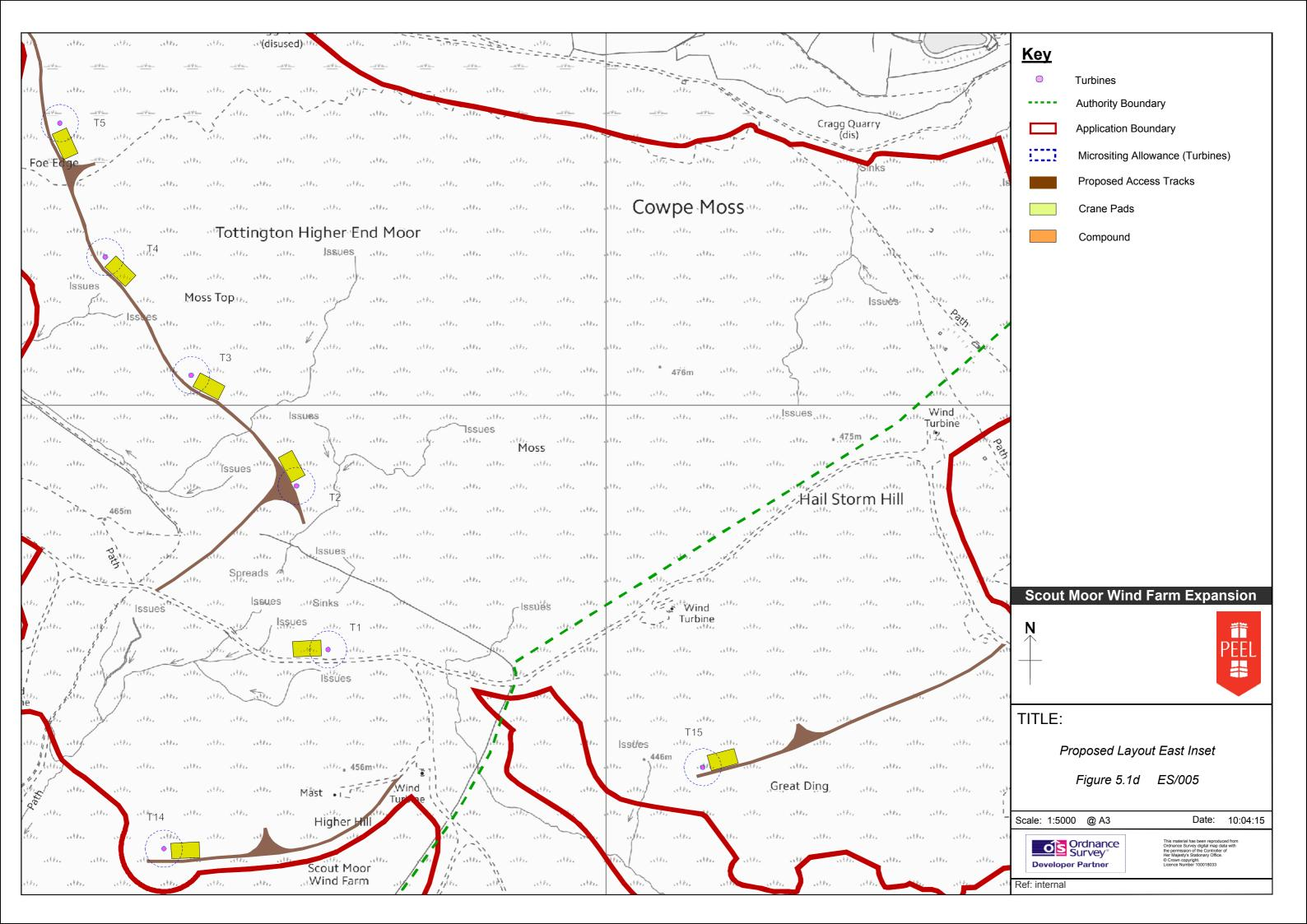
Drawing No.	Title	Scale	Size	Date
ES/001	Application Site and Administrative Boundaries	1:20000	А3	12:02:15
ES/002	The Proposed Layout: Master Plan	1:20000	А3	19:03:15
ES/003	The Proposed Layout: North Inset	1:5000	А3	27:02:15
ES/004	The Proposed Layout: West Inset	1:5000	А3	27:02:15
ES/005	The Proposed Layout: East Inset	1:5000	А3	27:02:15
ES/005a	The Proposed Layout: South Inset	1:5000	А3	21:04:15
ES/012	Retained Infrastructure Between 2034 and c.2042	1:10000	А3	12:02:15
ES/014	The Proposed Anemometer Mast	NTS	А3	12:02:15
ES/015	Indicative Substation Layout	NTS	А3	12:02:15
ES/016	The Proposed Substation Elevations	NTS	А3	12:02:15
ES/019	Proposed New Permissive Bridleway	1:1250	А3	27:02:15
ES/020	Proposed Connections between New and Existing Access Tracks	1:5000	А3	02:03:15

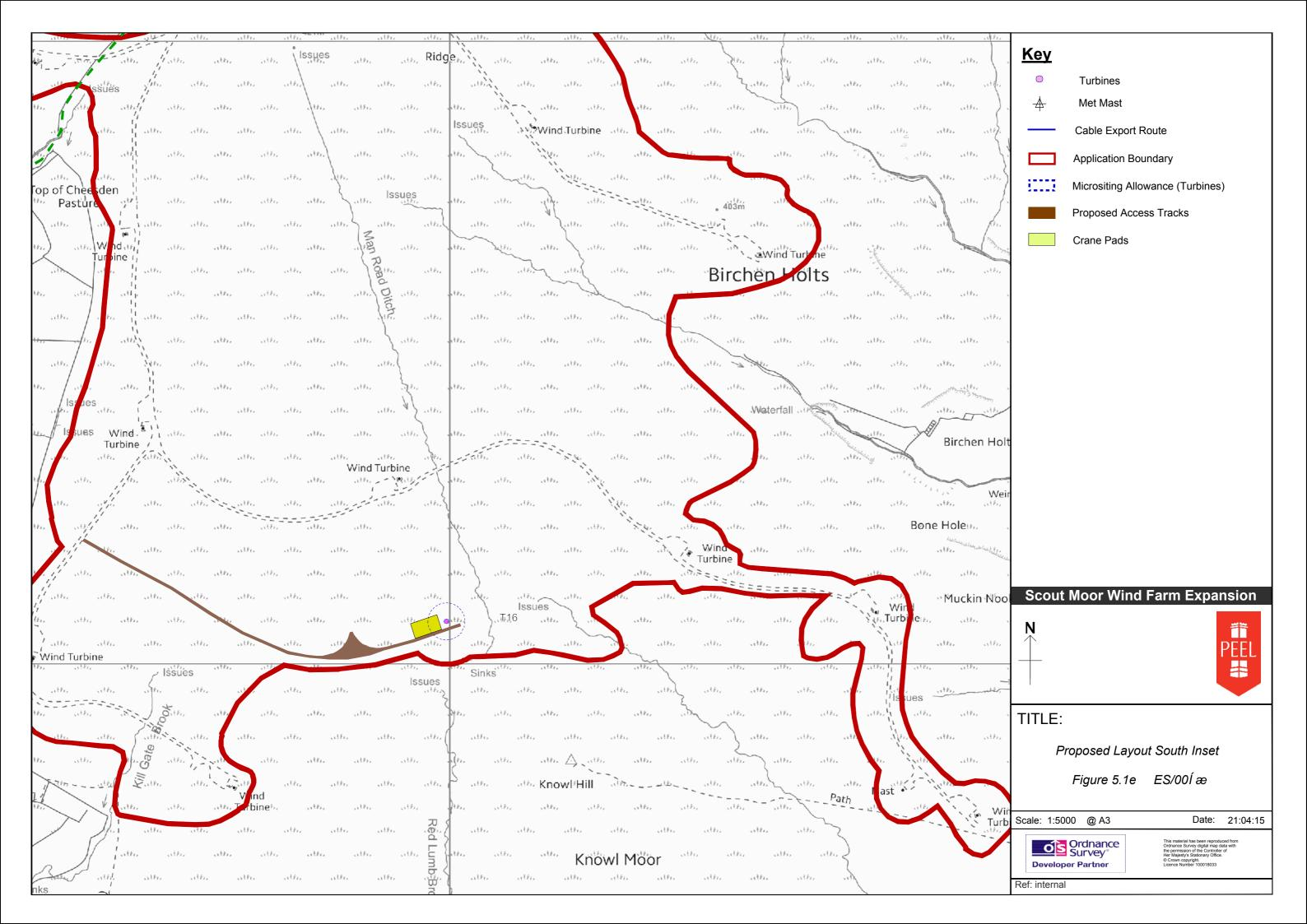


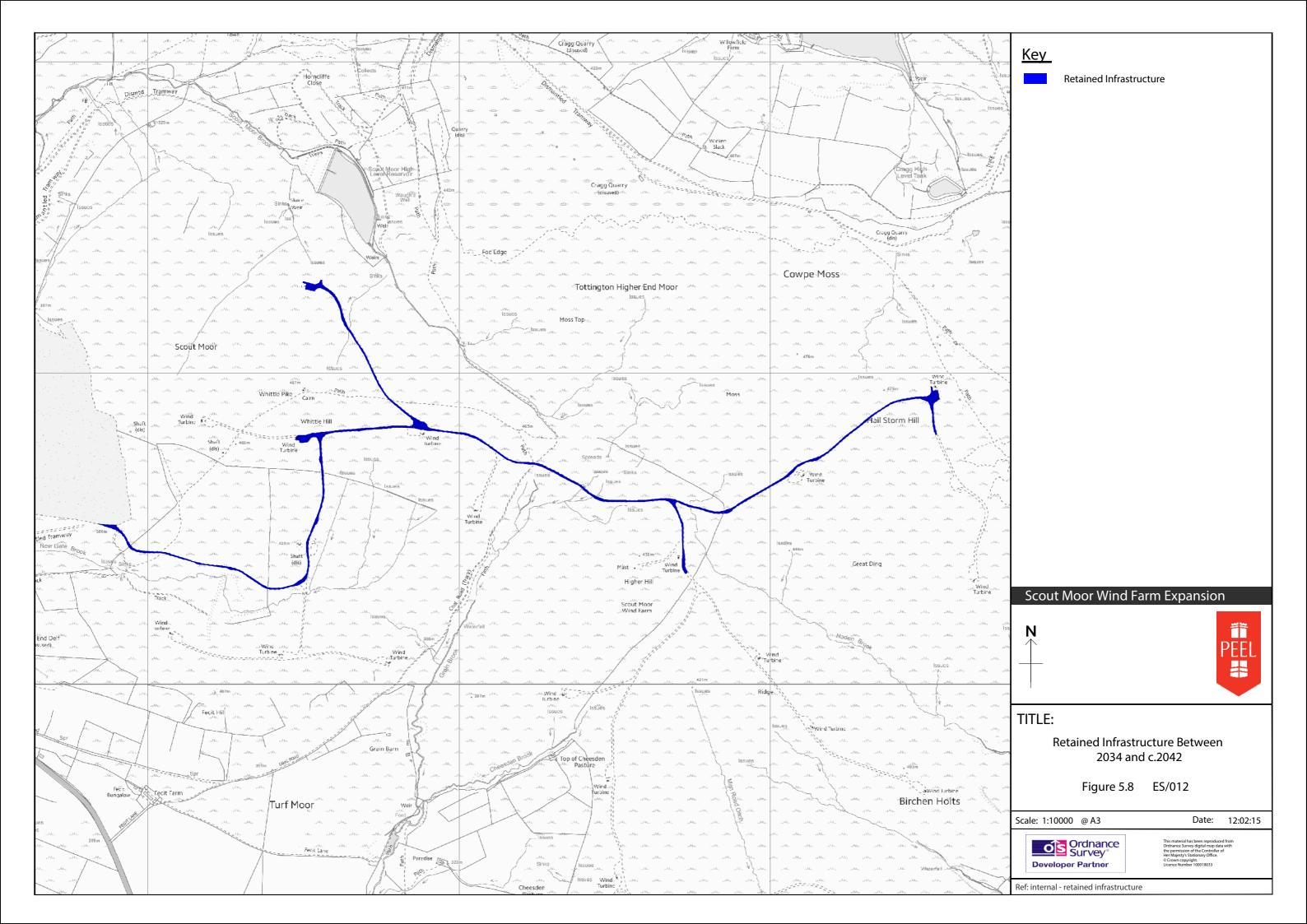


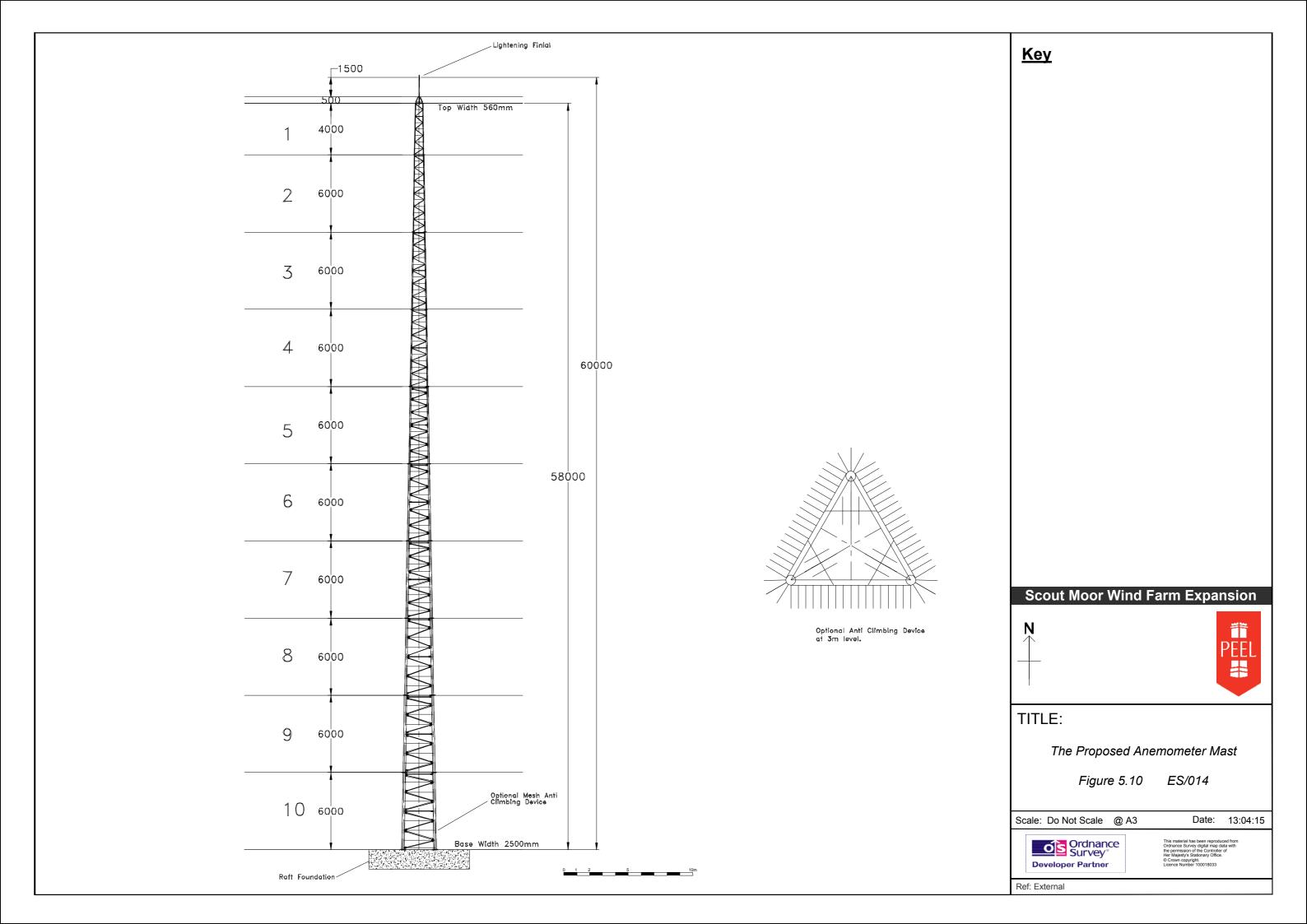


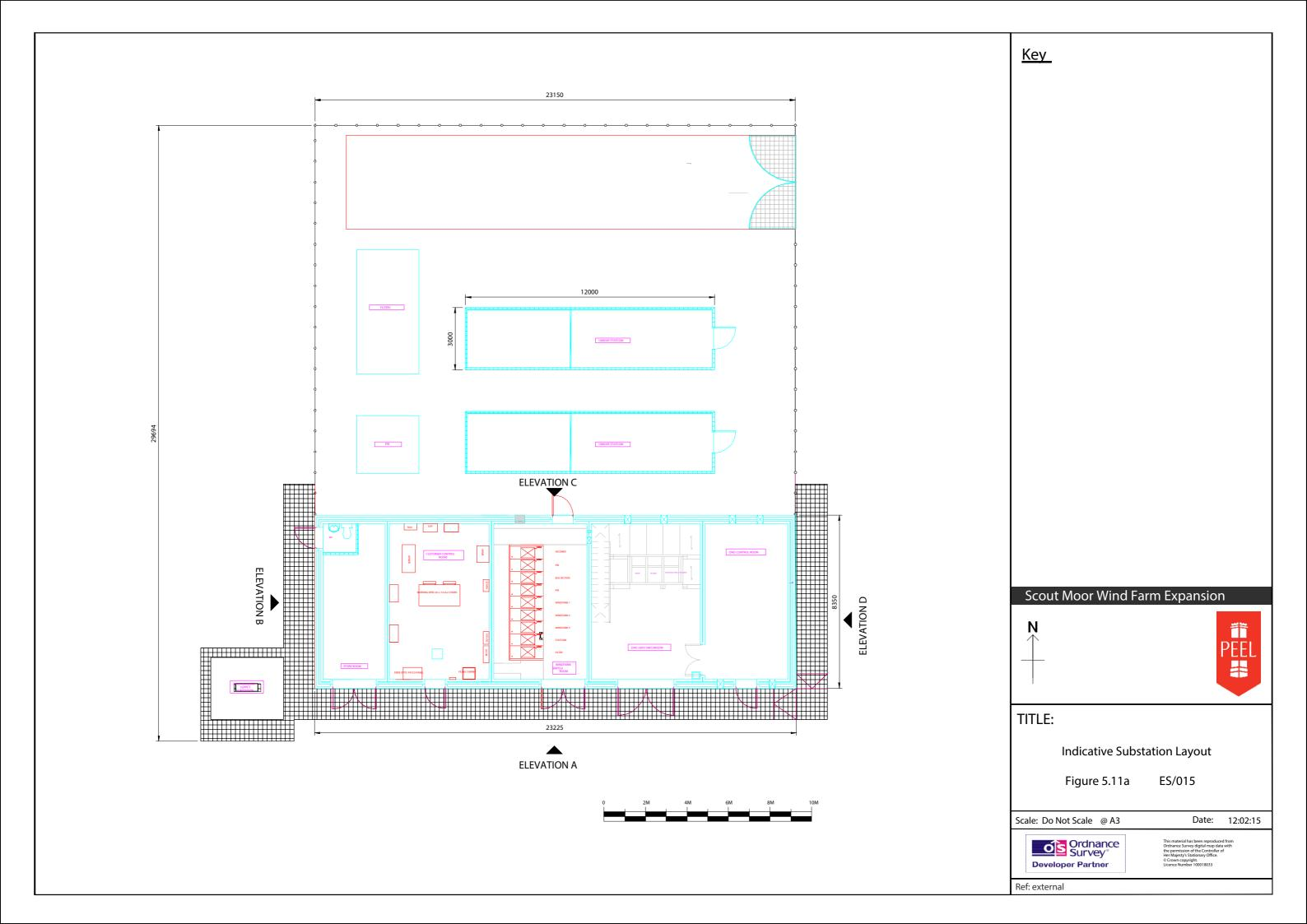












<u>Key</u> ELEVATION C ELEVATION B Scout Moor Wind Farm Expansion ELEVATION A ELEVATION D TITLE: The Proposed Substation Elevations Figure 5.11b ES/016 Scale: Do Not Scale @ A3 Date: 14:04:15 Ordnance Survey® Developer Partner Ref: External

