









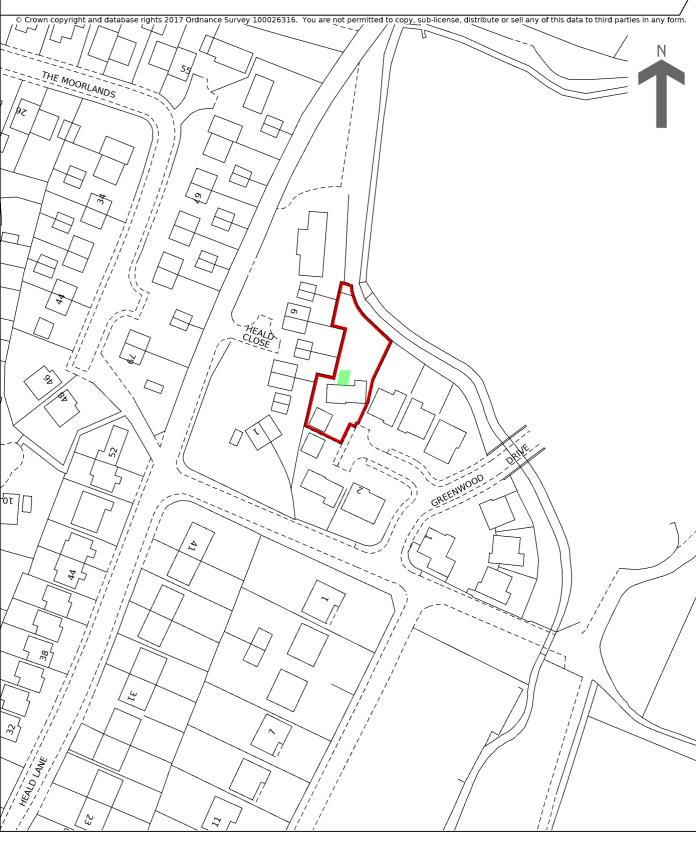




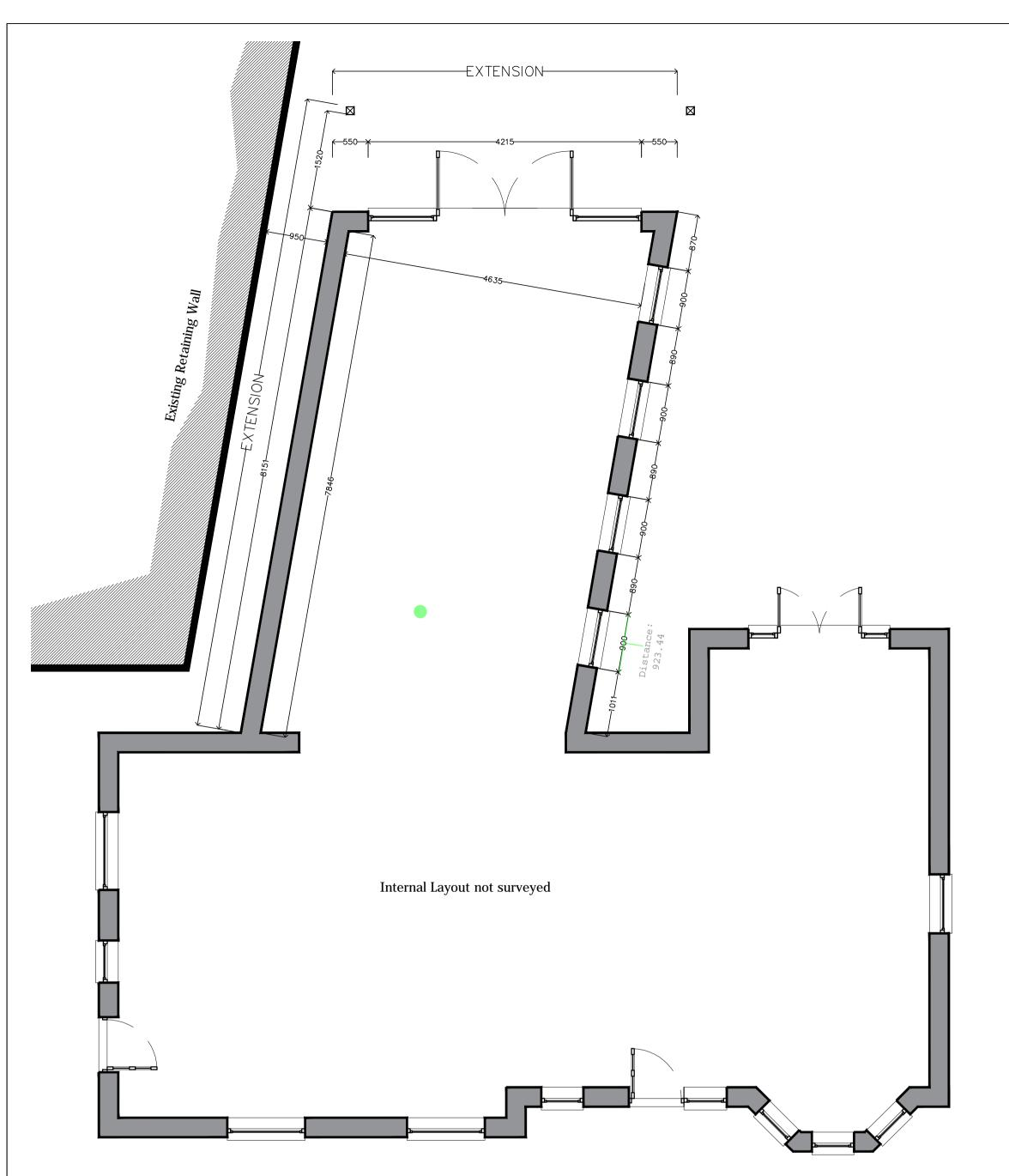
HM Land Registry Current title plan

Title number LAN183476
Ordnance Survey map reference SD8725NW
Scale 1:1250 enlarged from 1:2500
Administrative area Lancashire:
Rossendale





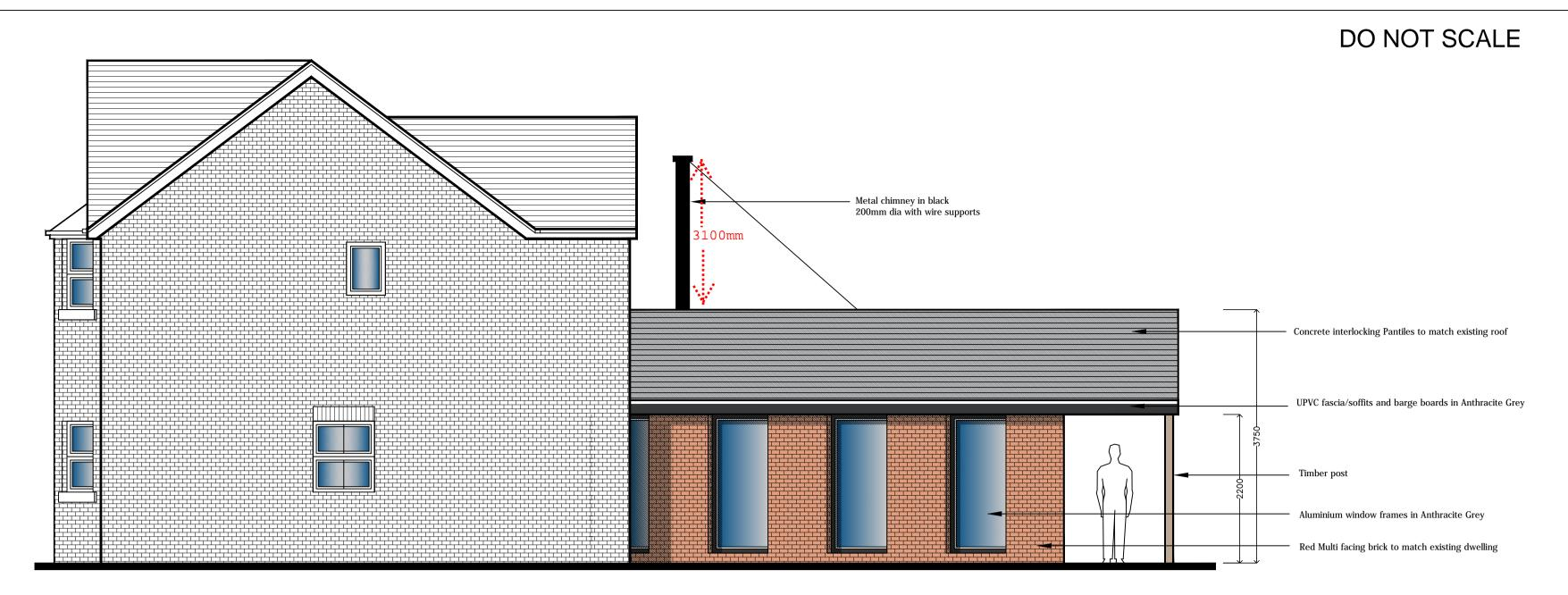
This is a print of the view of the title plan obtained from HM Land Registry showing the state of the title plan on 11 September 2019 at 13:50:55. This title plan shows the general position, not the exact line, of the boundaries. It may be subject to distortions in scale. Measurements scaled from this plan may not match measurements between the same points on the ground.



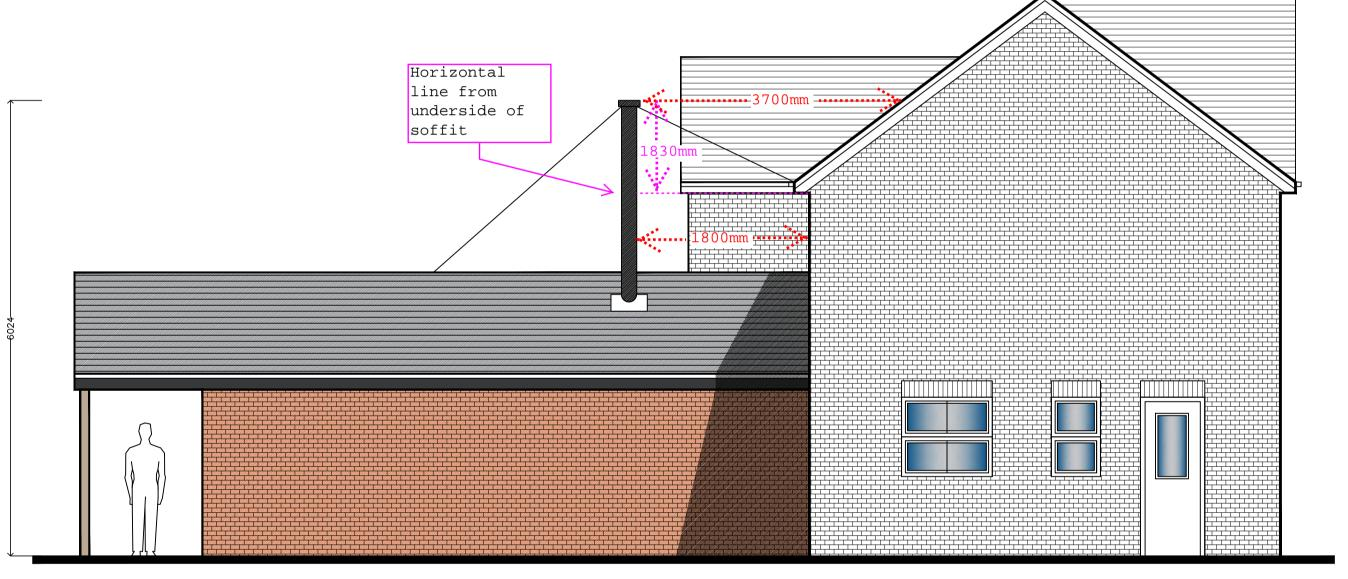
Proposed Ground Floor Plan (1:50)



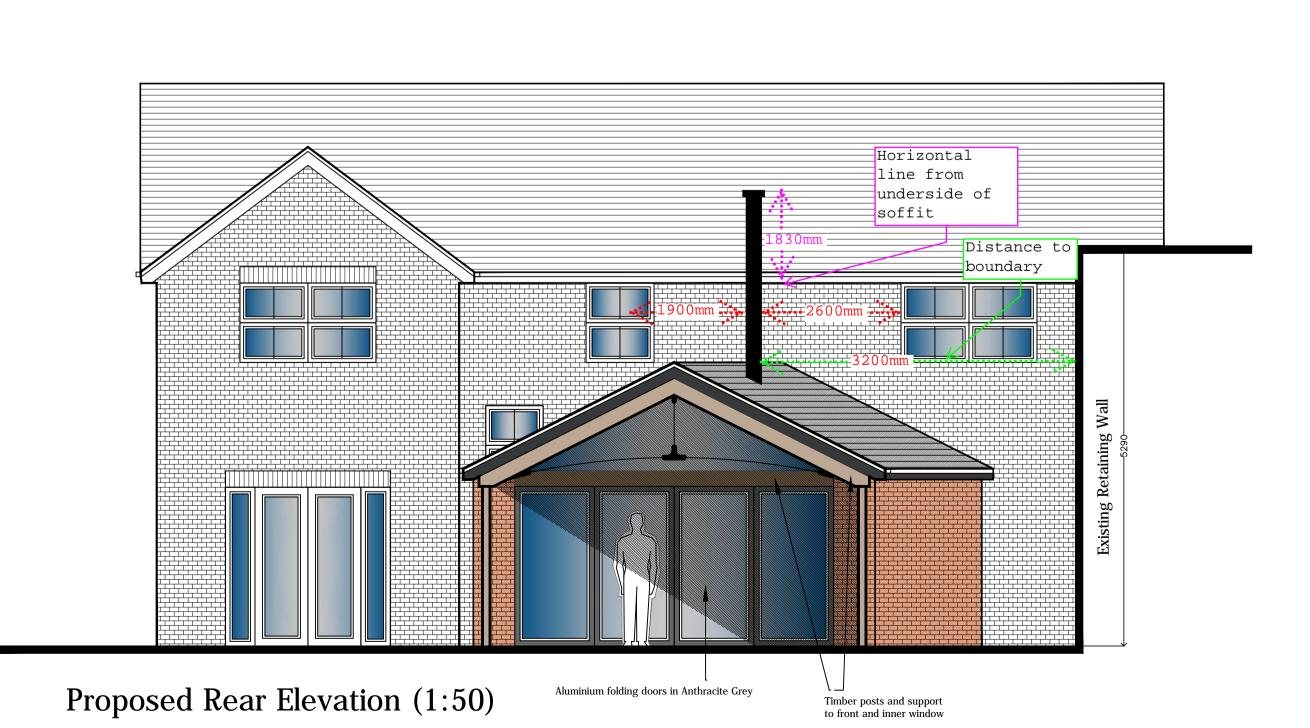
Proposed Front Elevation (1:50)



Proposed Gable Elevation (1:50)



Proposed Gable Elevation (1:50)



For Planning Purposes Only

