Sign Ref:

B1

Description:

Manufacture sign containing forward arrow to Healey Dell Nature Reserve and right hand arrow to Lee Quarry Mountain Bike Centre and Ski Rossendale.

Sign Type: NewInstallation: New

Location: Burnley Rd

Photos:







Sign Ref:

B2

Description:

Replace sign like for like with additional tourism logo signs for Healey Dell Nature Reserve (Rochdale) and Lee Quarry Mountain Bike Centre and Ski Rossendale. (Rawtenstall)

Sign Type: New

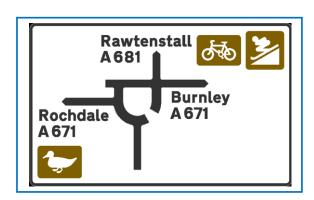
Installation: Fix to existing posts

Location: Yorkshire St / Todmorden Rd

Photos:







Sign Ref:

В3

Description:

Replace sign like for like with additional destination of Whitworth in the direction of Rochdale, plus tourism logo sign for Healey Dell Nature Reserve.

Sign Type: Replace

Installation: Fix to existing posts

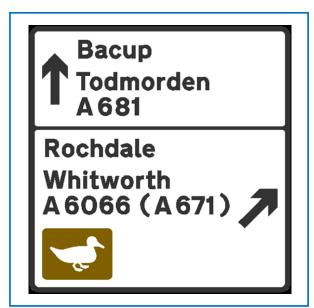
Location: Newchurch Rd

Photos:





Sign Details:



This will also have the distance to heally dell.

Sign Ref:

B5

Description:

Replace sign for Bacup Market and Parking

• Sign Type: Replace

Installation: Fix to existing posts

Location: Union St / Rochdale Rd.

Photos:







Sign Ref:

В6

Description:

Replace sign like for like with added logo for Lee Quarry Mountain Bike Centre at the direction of Rawtenstall.

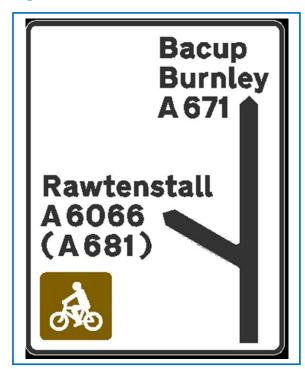
Sign Type: Replace

Installation: Fix to existing posts

Location: New Line / Rochdale Rd / Market St

Photos:





Sign Ref:

B7

Description:

Manufacture and install direction sign to turn right for Whitworth and Rochdale (A671) Plus logo for Healey Dell

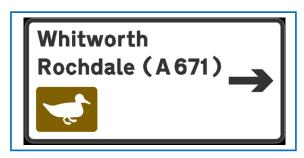
Sign Type: **New**Installation: **New**

Location: New Line / Rochdale Rd / Market St

Photos:



Sign Details:



TENDER RESPONSE METHODOLOGY

Sign Ref:

В8

Description:

Replace existing sign like for like at junction of New Line and Newchurch Rd

Sign Type: Replace

Installation: Fix to existing posts

Location: New Line / Newchurch Rd

Photos:

Sign Details:



Sign Ref:

B10

Description:

Manufacture brown tourism sign to turn right for Lee Quarry Mountain Bike Centre and Logo.

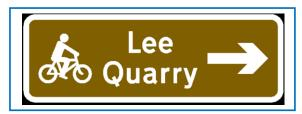
Sign Type: Replace

• Installation: Fix to lamp post

Location: New Line / Newchurch Rd

Photos:





Sign Ref:

B11

Description:

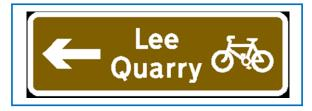
Manufacture and install brown tourism sign to turn left for Lee Quarry Mountain Bike Centre and logo.

Sign Type: NewInstallation: New

Location: Newchurch Rd

Photos:





C – TOURISM & DIRECTION SIGNS IN & AROUND WHITWORTH

Sign Ref:

C1

Description:

Manufacture brown tourism sign to turn next left for Healey Dell Nature Reserve and logo.

• Sign Type: New

• Installation: Fix to Lamp post

Location: Market St/Shawclough Rd

Photos:





C – TOURISM & DIRECTION SIGNS IN & AROUND WHITWORTH

Sign Ref:

СЗ

Description:

Replace existing nature reserve logo with like for like but two sided.

• Sign Type: Replace

Installation: Fix to existing Lamp post

Location: Market St

Photos:







C - TOURISM & DIRECTION SIGNS IN & AROUND WHITWORTH

Sign Ref:

C4

Description:

Replace existing nature reserve logo with directional arrow pointing right and Parking.

Sign Type: Replace

Installation: Fix to existing Lamp post

Location: Market St/Station Rd

Photos:





C – TOURISM & DIRECTION SIGNS IN & AROUND WHITWORTH

Sign Ref:

C5

Description:

Manufacture nature reserve logo with directional arrow pointing left and Parking.


Sign Type: New

Installation: Fix to existing Lamp post

Location: Market St/Station Rd

Photos:





C – TOURISM & DIRECTION SIGNS IN & AROUND WHITWORTH

Sign Ref:

C6

Description:

Replace existing nature reserve logo with directional arrow pointing right and Parking.

• Sign Type: Replace


Installation: Fix to existing Lamp post

Location: Market St

Photos:







D – TOURISM & DIRECTION SIGNS IN & AROUND WATERFOOT

Sign Ref:

D1

Description:

Manufacture new traffic direction sign at the junction at Waterfoot mini round about stating left for Bacup with Cycling logo and right for Rawtenstall and Haslingden with ski logo and viewpoint logo for the Halo.

Sign Type: NewInstallation: New

Location: Burnley Road East

Photos:







E - TOURISM & DIRECTION SIGNS IN & AROUND RAWTENSTALL

Sign Ref:

E1

Description:

Replace brown tourism signs with new sign containing

Whittaker Park +logo

Museum +logo

Ski Rossendale +logo

All directed Right Turn

Sign Type: Replace

Installation: Fix to existing posts

Location: Junction at Burnley Road/Newchurch Road

Photos:





Sign Details:



Halo not included

E - TOURISM & DIRECTION SIGNS IN & AROUND RAWTENSTALL

Sign Ref:

E2

Description:

Replace brown tourism sign with new sign indicating left hand to turn Marl pits sports centre and a straight ahead for Lee Quarry Mountain Bike Centre + logo and East Lancs Railway + logo

Sign Type: Replace

Installation: Fix to existing post

Location: Junction at Burnley Road/Newchurch Road

Photos:







E - TOURISM & DIRECTION SIGNS IN & AROUND RAWTENSTALL

Sign Ref:

E3

Description:

Manufacture and install new brown tourism sign containing

Whittaker Park +logo

Museum + logo

Ski Rossendale + logo

Directing left

Marl pits sports centre directing right.

• Sign Type: New

Installation: Fix to existing post

Location: Junction at Burnley Road/Haslingden Old Road





Photos:



Sign Ref:

F1

Description:

Replace existing direction with added tourism sign for Halo

Sign Type: Replace

Installation: Fix to existing posts

Location: Junction at Blackburn Rd / Clough End Rd

Photos:



Sign Details:



75mm X height to be used unless otherwise specified. This will meet current regulations, reduce the size of signs and stress on existing poles where possible, and reduce the size of new poles and bases where required

Sign Ref:

F2

Description:

Replace existing sign with new containing the destinations Rawtenstall with Ski Logo and Bacup with mountain bike logo

Sign Type: Replace

Installation: Fix to existing posts and double sided

Location: Junction at A56/Grane Rd

Photos:







Sign Ref:

F3

Description:

Replace existing sign with new containing additional tourism sign for the Halo + logo under Haslingden.

Sign Type: Replace

Installation: Fix to existing posts

Location: Junction at A56/Grane Rd

Photos:







Sign Ref:

F4

Description:

Renew existing sign at Whittaker Park, double sided.

Sign Type: Replace

Installation: Fix to existing posts

Location: Haslingden Old Road

Photos:





Sign Details:

• Existing sign size: 1950mm x 1000mm with two 89mm posts outside the sign.



Sign Ref:

F10

Description:

Replace sign to Haslingden Sports Centre

Sign Type: Replace

Installation: Fix to existing lamp post

Location: Manchester Road

Photos:





Sign Details:



Will have the name Haslingden Sports Centre on it / also a separate one for Haslingden Swimming pool

Sign Ref:

F11

Description:

Manufacture new sign to turn left to Helmshore with textile museum tourism and right turn to Haslingden and Halo tourism sign and Haslingden Sports Centre.

Sign Type: New

Installation: Fix to existing poles

• Location: Broadway, on approach to mini roundabout

Photos:





G - TOURISM & DIRECTION SIGNS IN & AROUND EDENFIELD

Sign Ref:

G2

Description:

Replace destination sign to Bolton (A676) et al.

Sign Type: Replace

Installation: Fix to existing poles

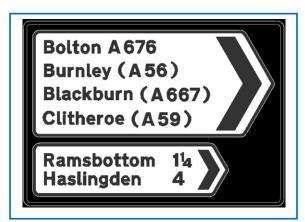
Location: Bury Road/Bolton Road

Photos:





Sign Details:



This sign is to be rationalised as it is too busy, suggested to omit Clitheroe

G - TOURISM & DIRECTION SIGNS IN & AROUND EDENFIELD

Sign Ref:

G4

Description:

Replace direction sign like for like to Bury /Manchester (A56).

Sign Type: Replace

Installation: Fix to existing poles

Location: Bury Road

Photos:





Sign Details:



to be rationalised

H - TOURISM & DIRECTION SIGNS IN & AROUND Crawshawbooth

Sign Ref:

H1

Description:

Manufacture and install brown tourism sign to Goodshaw Chapel and heritage Logo directing traffic to turn right.

Sign Type: New

Installation: Fix to existing lamp post

Location: Burnley Road

Photos:





H - TOURISM & DIRECTION SIGNS IN & AROUND Crawshawbooth

Sign Ref:

H2

Description:

Manufacture and install brown tourism sign to Goodshaw Chapel and heritage Logo directing traffic to turn right / left double sided.

Sign Type: New

Installation: Fix to existing lamp post

Location: Burnley Road/Goodshaw Lane

Photos:





