

と © Liberata Ltd - File Name: C:\Users\wordend\Documents\A1729-LIB-S1-A1 Rockliffe Road New Central_wordend.rvt This drawing is copyright and owned by Liberata Ltd, and is for use on this site only unless contractually stated otherwise. DO NOT SCALE this drawing (printed or electronic versions). Contractors must check all dimensions from site.

all dimensions from site. All other design team elements, where indicated, have been imported from the consultant's drawings and reference should be made to the individual consultant's drawings for exact setting out, size and type of component.

Discrepancies and / or ambiguities within this drawing, between it and information given elsewhere, must be reported immediately to the architect for clarification before proceeding.

All works are to be carried out in accordance with the latest British Standards and Codes of Practice unless specifically directed otherwise in the specification.

Responsibility for the reproduction of this drawing in paper form, or if issued in electronic format, lies with the recipient to check that all information has been replicated in full and is correct when compared to the original paper or electronic image. Graphical representations of equipment on this drawing have been co-ordinated, but are approximations only. Please refer to the Specifications and / or Details for actual sizes and / or specific contractor construction information.

This original document is issued for the purpose indicated below and contains information of confidential nature. Further copies and circulation will be strictly in accordance with the confidentiality agreement under the contract. This original must be destroyed or returned to the contractor.

SAFETY, HEALTH AND ENVIRONMENTAL INFORMATION Refer to the relevant Construction (Design and Management) documentation where applicable.

It is assumed that all works on this drawing will be carried out by a competent contractor, working where appropriate to an approved method statement.

- Levels shown are indicative, Civil Engineers to confirm level requirments
- Boundary line to be checked in relation to site
 ownership
- Topo survey required for previous phase buildings and junction with recently constructed road
- Indicative retaining wall shown, further survey information required



Purpose of Issue PLANNING Client Barnfield Homes

Project Rockliffe Road

Drawing Proposed Site 3D's





This drawing is copyright and owned by Liberata Ltd, and is for use on this site only unless contractually stated otherwise. DO NOT SCALE this drawing (printed or electronic versions). Contractors must check all dimensions from site.

All other design team elements, where indicated, have been imported from the consultant's drawings and reference should be made to the individual consultant's drawings for exact setting out, size and type of component.

Discrepancies and / or ambiguities within this drawing, between it and information given elsewhere, must be reported immediately to the architect for clarification before proceeding.

All works are to be carried out in accordance with the latest British Standards and Codes of Practice unless specifically directed otherwise in the specification.

Responsibility for the reproduction of this drawing in paper form, or if issued in electronic format, lies with the recipient to check that all information has been replicated in full and is correct when compared to the original paper or electronic image. Graphical representations of equipment on this drawing have been co-ordinated, but are approximations only. Please refer to the Specifications and / or Details for actual sizes and / or specific contractor construction information.

This original document is issued for the purpose indicated below and contains information of confidential nature. Further copies and circulation will be strictly in accordance with the confidentiality agreement under the contract. This original must be destroyed or returned to the contractor.

SAFETY, HEALTH AND ENVIRONMENTAL INFORMATION Refer to the relevant Construction (Design and Management) documentation where applicable.

It is assumed that all works on this drawing will be carried out by a competent contractor, working where appropriate to an approved method statement.

- Levels shown are indicative, Civil Engineers to • confirm level requirments
- Existing levels are based off previous scheme • construction drawings
- Topo survey required for previous phase buildings and junction with recently constructed road •
- Indicative retaining wall shown, further survey information required

Previous Developed Scheme
 Proposed Public Right of Way
Indicative Retaining Wall Location
 Site Boundary

	С	Doundary Line Amondod	31/01/2018
	C	Boundary Line Amended	31/01/2018
	В	Planning Submission	19/01/2018
	А	Issued for Discussion	08/01/2018
Rev	Descr	iption / By / Chk'd / App'd	Date

Rev Description / By / Chk'd / App'd

Purpose of Issue PLANNING

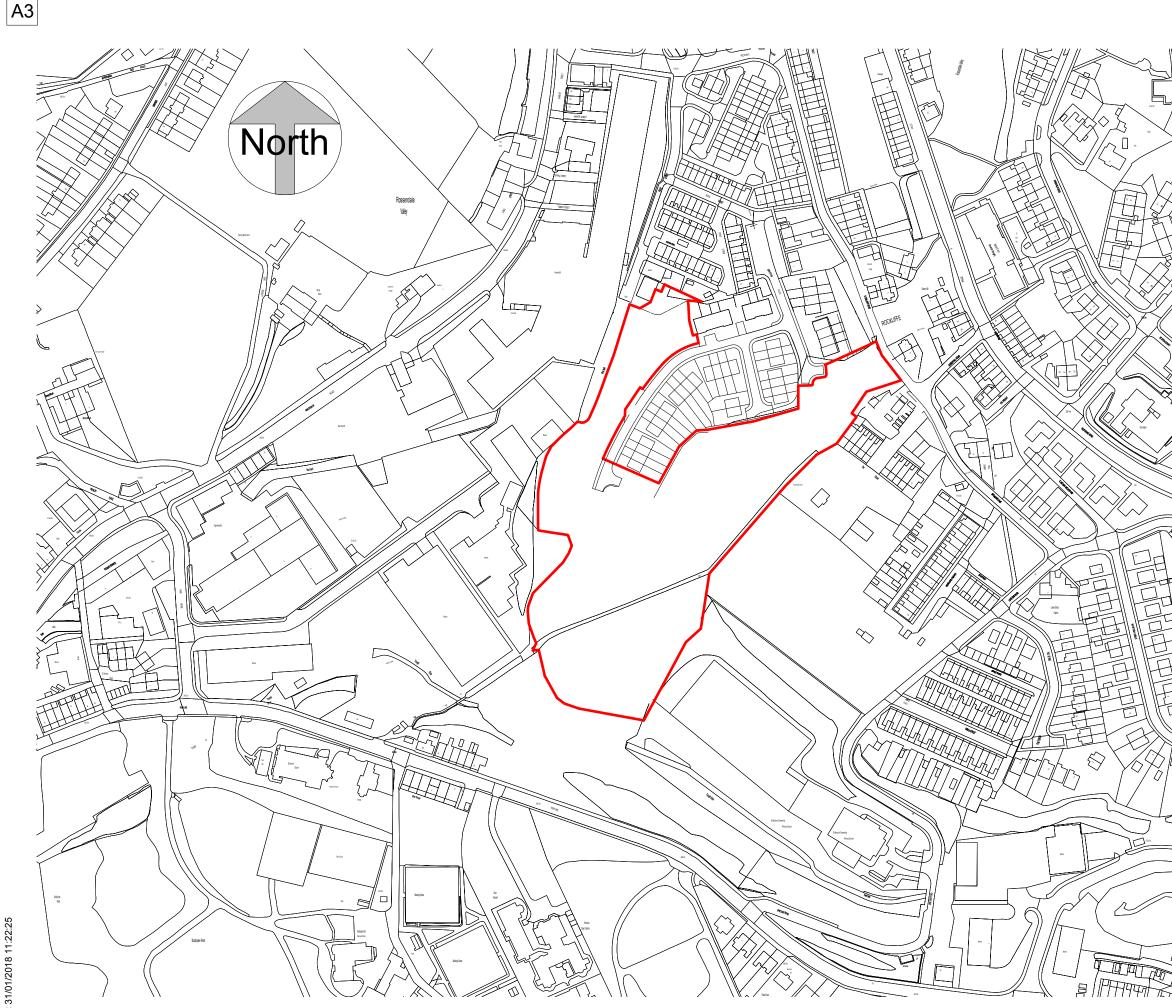
Client **Barnfield Homes**

Project Rockliffe Road

Drawing
Proposed Site Plan

Scale @ A1	Drawn	Checked	Approved
As indicated	d DW	AH	NSJ
Project No.		Date	
A1729 01/08/18		/08/18	
	odel class zone	51	
Drawing Identifier project origin building mc A1729-LIB-S1-		51	
A1729-LIB-S1-	A1 01-Z2	51	
	A1 01-Z2	51	

No. 1 Market Street, Nelson, BB97LJ T +44 (0) 1282 878787 F +44 (0) 1282 878993 www.liberata.com Registered office: Liberata UK Limited, 1st Floor, 100 Wood Street, London EC2V 7AN (Registered in England and Wales - No 1238274).



This drawing is copyright and owned by Liberata Ltd, and is for use on this site only unless contractually stated otherwise.

DO NOT SCALE this drawing (printed or electronic versions). Contractors must check all dimensions from site.

All other design team elements, where indicated, have been imported from the consultant's drawings and reference should be made to the individual consultant's drawings for exact setting out, size and type of component.

Discrepancies and / or ambiguities within this drawing, between it and information given elsewhere, must be reported immediately to the architect for clarification before proceeding.

All works are to be carried out in accordance with the latest British Standards and Codes of Practice unless specifically directed otherwise in the specification.

Responsibility for the reproduction of this drawing in paper form, or if issued in electronic format, lies with the recipient to check that all information has been replicated in full and is correct when compared to the original paper or electronic image. Graphical representations of equipment on this drawing have been co-ordinated, but are approximations only. Please refer to the Specifications and / or Details for actual sizes and / or specific contractor construction information.

This original document is issued for the purpose indicated below and contains information of confidential nature. Further copies and circulation will be strictly in accordance with the confidentiality agreement under the contract. This original must –be destroyed or returned to the contractor.

SAFETY, HEALTH AND ENVIRONMENTAL INFORMATION

Refer to the relevant Construction (Design and Management) documentation where applicable

It is assumed that all works on this drawing will be carried out by a competent contractor, working where appropriate to an approved method statement.

С	Boundary Line Amended	31/01/2018
В	Planning Submission	19/01/2018
Α	Issued for Discussion	08/01/2018

Rev Description / By / Chk'd / App'd

Date

Purpose of Issue

PLANNING

Client

Barnfield Homes

Project

Rockliffe Road

Drawing Location Plan

Scale @ A3	Drawn	Checked	Approved
1 : 2500	DW	AH	NSJ
Project No.	Date		
A1729		01/09/18	

Drawing Identifier

project origin building model class zone level type number revision A1729-LIB-S1-A1 01-ZZ-LL-P2-002 С

Liberata

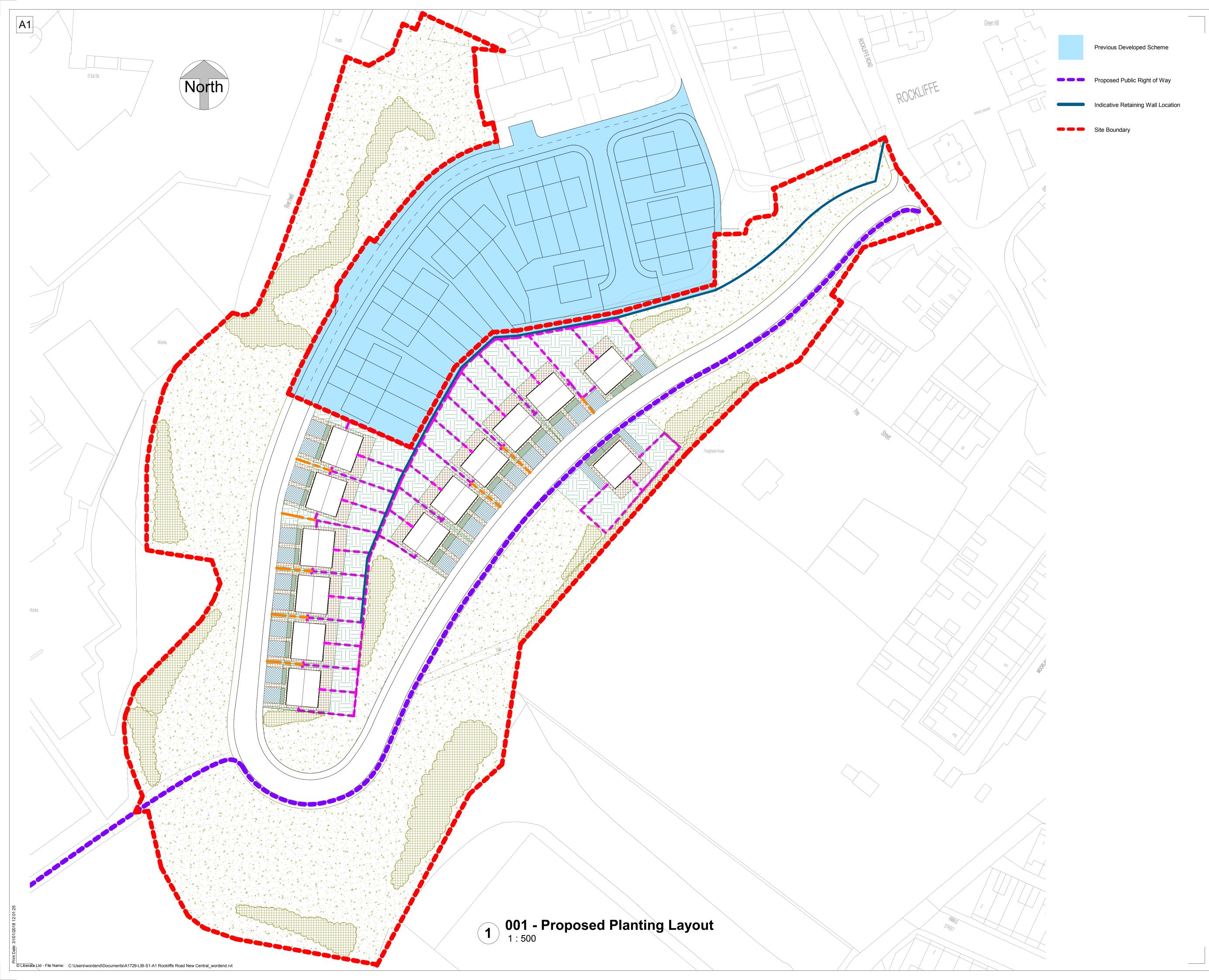
Property Services

No. 1 Market Street, Nelson, BB97LJ

T +44 (0) 1282 878787 F +44 (0) 1282 878993

www.liberata.com

Registered office: Liberata UK Limited, 1st Floor, 100 Wood Street, London EC2V 7AN (Registered in England and Wales - No 1238274).



This drawing is copyright and owned by Liberata Ltd, and is for use on this site only unless contractually stated otherwise. DO NOT SCALE this drawing (printed or electronic versions). Contractors must check all dimensions from site.

All other design team elements, where indicated, have been imported from the consultant's drawings and reference should be made to the individual consultant's drawings for exact setting out, size and type of component.

Discrepancies and / or ambiguities within this drawing, between it and information given elsewhere, must be reported immediately to the architect for clarification before proceeding.

All works are to be carried out in accordance with the latest British Standards and Codes of Practice unless specifically directed otherwise in the specification.

Responsibility for the reproduction of this drawing in paper form, or if issued in electronic format, lies with the recipient to check that all information has been replicated in full and is correct when compared to the original paper or electronic image. Graphical representations of equipment on this drawing have been co-ordinated, but are approximations only. Please refer to the Specifications and / or Details for actual sizes and / or specific contractor construction information.

This original document is issued for the purpose indicated below and contains information of confidential nature. Further copies and circulation will be strictly in accordance with the confidentiality agreement under the contract. This original must be destroyed or returned to the contractor.

SAFETY, HEALTH AND ENVIRONMENTAL INFORMATION Refer to the relevant Construction (Design and Management) documentation where applicable.

It is assumed that all works on this drawing will be carried out by a competent contractor, working where appropriate to an approved method statement.

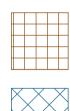


Woodland Planting

Wildflower Grass Heathland, acid or marshy grassland Seed to be proposed where appropriate

Grass Lawn

Shrub Planting



Concrete Flagstones

Bitumen Macadam

 1100mm high close board timber fence with retaining wall below as required
 1500mm high close board timber fence with additional 300mm trellis top section (1800mm overall)
 Boundary line, 1100mm high timber post and rail fench to required areas, existing boundary condition to be assessed (areas may vary)

Additional planting of fruit-bearing species, as per the species list below across the site (to supplement badger foraging resource)

Bramble (Rubus Fruticosus) / Elder (Sambucuc Nigra) / Oak (Quercus Petraea or Quercus Robur) / Bird Cherry (Prunus Padus) / Guelder Rose (Viburnum Opulus) / Hazel (Corylus Avellana) / Hawthorn (Crataegus Monogyna) / Dog Rose (Rosa Canina)

C	Boundary Line Amended	31/01/2018
В	Planning Submission	19/01/2018
A	Issued for Discussion	08/01/2018

Rev Description / By / Chk'd / App'd

Purpose of Issue

Client

Barnfield Homes

Project Rockliffe Road

Drawing Proposed Landscape & Planting Plan

Scale @ A1 Drawn
As indicated

Project No. A1729

Date 01/08/18

С

Checked Approved

Date

Drawing Identifier project origin building model class zone level type number re A1729-LIB-S1-A1 03-ZZ-LL-P2-001



Registered office: Liberata UK Limited, 1st Floor, 100 Wood Street, London EC2V 7AN (Registered in England and Wales - No 1238274).