APPENDIX E – SITE ASSESSMENTS 2018 UPDATE

Table of Contents

1

2

Bacup, Stacksteads, Britannia & Weir

SHLAA16083

SHLAA16396

SHLAA16403

SHLAA16405 SHLAA16409

SHLAA16414

SHLAA18067 SHLAA18076

SHLAA18419

SHLAA18428

Greensclough Bull Hall Barn, Todmorden Road, Bacup SHLAA16051 SHLAA16052 Greens Farm, Todmorden Old Road, Bacup Land off Earnshaw Road, Bacup SHLAA16064 Land at Higher Cross Row, Bacup SHLAA16065 SHLAA16068 Bacup Leisure Centre, Bacup SHLAA16069 Waterside Mill, Burnley Road, Bacup, OL13 8AW SHLAA16070 Land south of The Weir Public House Land west of Burnley Road. Weir SHLAA16071 Lower Old Clough Farm, Weir SHLAA16072 SHLAA16074 Land To The Rear Of Highfield, Bacup SHLAA16075 Land at Huttock Farm, Bacup Land south of Huttock Top Farm, Bacup SHLAA16077 Land off Moorlands Terrace, Bacup SHLAA16081 SHLAA16082 Anvil Street, Bacup

Land off Todmorden Road, Greave Clough, Bacup

Red Well, Bacup

Land at former Sharneyford Quarry, Bacup Land to south of Weir Bottom Farm, Weir Land to the south of Henrietta Street, Bacup

Land off Cowtoot Lane, Bacup

Off Fernhill Drive, Stacksteads

Huttock Top, Bacup Land off Todmorden Road Old Market Hall, Bacup

SHLAA16035	Land to the south east of Britannia School	
SHLAA16038	Lower Stack Farm, Bacup	
SHLAA16040	Sheephouse Reservoir, Britannia	
SHLAA16041	Land around Sheephouse Reservoir, Britannia	
SHLAA16042	Land north-east of Pennine Road, Bacup	
SHLAA16043	Land Behind Pennine Road, Bacup	
SHLAA16044	Land at Douglas Road Fieldfare Way, Bacup	
SHLAA16045	Tong Farm A, Bacup	
SHLAA16046	Tong farm B, Bacup	
SHLAA16047	To the west of Tong Farm, Bacup	
SHLAA16048	Land east of Warcock Lane, Bacup	
SHLAA16049	Tong Farm, Bacup	
SHLAA16050	Land off Coal Pit Lane, Bacup	
SHLAA16055	Land at Rossendale Crescent/Greave Clough Lane, Bacup	
SHLAA16058	Thorn Bank, Bacup	
SHLAA16059	Thorn Gardens, Bacup	
SHLAA16060	Reed Street, Bacup	
SHLAA16062	Land off Alma Street, Bacup	
SHLAA16066	Land East of Rochdale Road (East of Empire Theatre), Bacup	
SHLAA16375	Height Barn Lane, Bacup	
SHLAA16398	Land at Causeway House Farm, Tong Lane, Bacup	
SHLAA16399	Land at the corner of Fieldfare Way and Goldcrest Avenue, Bacup	
Stacksteads		153
SHLAA16079	Land off Newchurch Old Road, Bacup	
SHLAA16088	Land west of Sow Clough, Stacksteads	
SHLAA16090	Land at Acre Avenue, Stacksteads	
SHLAA16091	Brunswick Terrace, Stacksteads	
SHLAA16093	Toll Bar Business Park, Stacksteads	
SHLAA16096	Land At Moss Farm, Stacksteads	
SHLAA16097	Land adj Toll Bar Business Park, Stacksteads	
SHLAA16098	Booth Road/Woodland Mount, Stacksteads	
SHLAA16099	Heathbourne Road, Stacksteads	

SHLAA16100	Western Road, Stacksteads	
SHLAA16101	Heath Hill Drive, Stacksteads	
SHLAA16105	Waterbarn Chapel, Rakehead Lane and adjoining land, Stacksteads	
SHLAA16107	Land north of Blackwood Road, Stacksteads	
SHLAA16108	Land off Rakehead Lane, Stacksteads	
SHLAA16109	Land at Blackwood Road, Stacksteads	
SHLAA16110	Shadlock Skip, Stacksteads	
SHLAA16112	Glen Mill, 640 Newchurch Road, Stacksteads	
SHLAA18418	Land east of 119 Booth Road, Stacksteads	
SHLAA18420	Brearley Street Garage Site	
Haslingden & Rising Bridge		217
Greenfield		218
SHLAA16276	Land off Blackburn Road, Ewood Bridge	
SHLAA16280	Land at Holme Lane, Haslingden	
SHLAA16281	Land east of Tor View School, Haslingden	
SHLAA16282	Clod Lane, Haslingden	
SHLAA16283	Clod Lane South, Haslingden	
SHLAA16284	Land Rear Of Haslingden Cricket Club, Haslingden	
SHLAA16307	Land to rear of Helmshore Road, Helmcroft	
SHLAA16308	Land Adjacent Park Avenue/Cricceth Close, Haslingden	
SHLAA16310	Pike Law Quarry, Haslingden	
SHLAA16319	Land at Kirkhill Avenue, Haslingden	
SHLAA16320	Pike Law, Haslingden Old Road, Haslingden	
SHLAA16323	Land To Side And Rear Of Petrol Station, Manchester Road, Haslingden	
SHLAA16325	Land Off Highfield Street, Haslingden	
SHLAA16326	Land West Of B6232, Haslingden	
SHLAA16364	20 Grane Road, Haslingden	
SHLAA16395	Land at Moorland Rise, Haslingden	
SHLAA18415	Land between and behind 119 and 129 Manchester Road	

Worsley		274
SHLAA16321	Rakefoot, Haslingden	
SHLAA16322	Pitt Heads, Clegg Street, Haslingden	
SHLAA16331	Land west of Fern Terrace, Haslingden	
SHLAA16332	Hutch Bank Farm, Flip Road, Haslingden	
SHLAA16333	Hutch Bank Quarry, Haslingden	
SHLAA16336	Land At South Side of Hud Rake, Haslingden	
SHLAA16337	West View, Haslingden	
SHLAA16338	Land Off Station Road, Haslingden	
SHLAA16339	Land Off Blackburn Road/Hud Hey, Haslingden	
SHLAA16340	Bottom Field, Slate Farm, Haslingden	
SHLAA16341	Land to the north of Haslingden Tip and Under Brow farm, Haslingden	
SHLAA16342	Winfields, Acre	
SHLAA16343	Land south of 51 Rising Bridge Road, Rising Bridge	
SHLAA16344	Land North of Hud Hey, Haslingden	
SHLAA16345	No 6570, Roundhill Road, Haslingden	
SHLAA16346	No 8476, Roundhill Road, Haslingden	
SHLAA16347	Roundhill road/Rising Bridge Road, Rising Bridge	
SHLAA16348	Baxenden Chemicals Ltd, Roundhill Lane, Rising Bridge	
SHLAA16349	Hollin Gate Farm, Rising Bridge	
SHLAA16350	Northfield Road, Rising Bridge	
SHLAA16351	Hazel Street, Rising Bridge	
SHLAA16374	1 Laburnum Street, Haslingden	
SHLAA16388	Land adjacent 53 Grane Road, Haslingden	
SHLAA16391	Land / field adjacent to Blackburn Road, Haslingden	
SHLAA18430	Albert Mill and Britannia Mill, Haslingden	
Rawtenstall, Crawshawboo	th, Goodshaw & Loveclough	350
Cribden		351
SHLAA16183	Land to the east of Alder Grange School, Rawtenstall	
SHLAA16184	Land south of Hollin Lane, Rawtenstall	
SHLAA16187	Willow Avenue Off Lime Tree Grove, Rawtenstall	
SHLAA16188	Land North of Lime Tree Grove, Rawtenstall	

SHLAA16189 SHLAA16191 SHLAA16221 SHLAA16222 SHLAA16226 SHLAA16389	Land East of Acrefield Drive (Hollin Way), Reedsholme Land to West of Hollin Way, Reedsholme Laund Bank Barn 2, Rawtenstall Land off Lee Brook Road and Collinge Fold Lane, Rawtenstall Land To Rear Of Holland Avenue, Rawtenstall Oakenhead/Holland Avenue, Rawtenstall Land Bank adjacent Burnley Road, Rawtenstall
SHLAA16392	Land North of Hollin Lane, Rawtenstall
Goodshaw	
SHLAA16192	Land To Rear Of Lyndale Scout Hut, Crawshawbooth
SHLAA16194	Land north of Adelaide Street, Crawshawbooth
SHLAA16195	Site of former Hawthorn Mill, Folly Clough, Crawshawbooth
SHLAA16196	Land east of Goodshaw Lane, Crawshawbooth
SHLAA16197	Land Adjacent Laburnum Cottages, Crawshawbooth
SHLAA16198	Land Adj Ullswater Way, Loveclough
SHLAA16199	Thirlmere Way, Goodshaw Chapel
SHLAA16200	Middlegate Green, Goodshaw Chapel
SHLAA16201	Field Adjacent Goodshaw Lane/Gibhill Lane, Waterfoot
SHLAA16202	Land (A) Adjacent Swinshaw Cottages, Goodshaw
SHLAA16203	Land Adjacent Goodshaw Bowling Green, Loveclough
SHLAA16205	Cornfield, off Goodshaw Lane adj to Swinshaw Hall, Loveclough
SHLAA16206	Swinshaw Hall, Loveclough
SHLAA16207	Land to the north of Swinshaw Hall, Loveclough
SHLAA16208	Northern corner of Goodshaw Lane, Loveclough
SHLAA16209	Land south of 1293 Burnley Road, Loveclough
SHLAA16211	Land north of Commercial Street, Loveclough
SHLAA16215	Land opposite 1019 Burnley Road, Rawtenstall
SHLAA16216	Land off Burnley Road, Loveclough
SHLAA16217	Land north of Goodshaw Fold Road (rear of Silver Street), Loveclough
SHLAA16218	Land south of Goodshaw Fold Road, loveclough
SHLAA16219	Land north of The Jester, Burnley Road, Rawtenstall
SHLAA16220	Turton Hollow, Goodshaw
SHLAA16382	Land to rear of the former Glory public house, Burnley Road, Loveclough
SHLAA18213	Land south of Commercial Street, Loveclough

Hareholme		479
SHLAA16170	Land at Conway Road, Higher Cloughfold	
SHLAA16172	Land At Higher Cloughfold	
SHLAA16174	Land Between newchurch Road and Bacup Road, Higher Cloughfold	
SHLAA16179	Rear Of Union Street, Hurst Crescent, Rawtenstall	
SHLAA16180	Land to rear of Waingate, Springside, Rawtenstall	
SHLAA16181	Land off Waingate Lane, Rawtenstall	
SHLAA16393	Land off Newchurch Road, east of Johnny Barn, Rawtenstall	
SHLAA16400	Warth Goods Yard, Bacup Road, Rawtenstall	
Longholme		507
SHLAA16227	Land behind no. 173 to 187 Haslingden Old Road, Rawtenstall	
SHLAA16229	Land at Oakenhead Wood, Rawtenstall	
SHLAA16232	Land adjacent 130 Haslingden Road, Rawtenstall	
SHLAA16233	Land Off Fallbarn Crescent, Rawtenstall	
SHLAA16234	Land to the north side of Hall Carr Road, Rawtenstall	
SHLAA16236	Hall Carr Farm, Rawtenstall	
SHLAA16237	Hall Carr Road, Rawtenstall	
SHLAA16239	Land To the Rear of Hardman Avenue, Rawtenstall	
SHLAA16240	Carr Farm, Lomas Lane, Rawtenstall	
SHLAA16241	Balladen County Primary School, Lindea lea, Rawtenstall	
SHLAA16242	Land Off Cherry Tree Lane/Lower Clowes Road, Rawtenstall	
SHLAA16243	Land east of Lower Clowes Road (west of Lomas Lane), Rawtenstall	
SHLAA16245	Lomas Lane, Balladen, Rawtenstall	
SHLAA16247	Horncliffe Quarry, Rawtenstall	
SHLAA16248	Haslam Farm, north of Duckworth Lane, Rawtenstall	
SHLAA16249	Haslam farm, south of Duckworth Lane, Rawtenstall	
SHLAA16250	Woodtop Garage, Townsendfold, Rawtenstall	
SHLAA16251	Townsend Fold, North of Hill, Rawtenstall	
SHLAA16253	Townsend Fold, Rawtenstall	
SHLAA16254	Site behind K Steels, Rawtenstall	
SHLAA16311	Bentgate, Rawtenstall	
SHLAA16312	Lockgate Barn, Haslingden Road, Rawtenstall	

SHLAA16313	Langwood, Haslingden Road, Rawtenstall
SHLAA16314	Site between the Lodge, Haslingden Road and Tesco roundabout, Rawtenstall
SHLAA16315	Site to the north of All Saints Catholic Language College, Rawtenstall
SHLAA16316	Belmont Farm, Haslingden Old Road, Rawtenstall
SHLAA16317	Oak Mount Garden, Rawtenstall
SHLAA16318	Kirkhill Rise (C), Land behind Hospital site, Rawtenstall
SHLAA16383	Land at Carr Barn, Hardman Ave, Rawtenstall
SHLAA16394	Land between New Barn Lane and Lomas Lane, Rawtenstall
SHLAA16404	Land at Bury Road, Rawtenstall
SHLAA16411	Land to east of Bury Road and the rear of Horncliffe House, Rawtenstall
SHLAA18416	Land adjacent to 146 Fallbarn Crescent
SHLAA18417	Land adjacent 101 Fallbarn Crescent
SHLAA18422	Land at former Oakenhead Centre
SHLAA18426	The Heritage Arcade and no. 23 to 27 Bacup Road
SHLAA18427	New Hall Hey Cricket Ground

South West

Eden

629

SHLAA16255	Land to the west of Moorlands View, Edenfield
SHLAA16256	Land between Blackburn Road and A56, Edenfield
SHLAA16258	Burnley Road Site, Edenfield
SHLAA16259	Land East of Market Street, Edenfield
SHLAA16260	Area of search to the east of Edenfield
SHLAA16262	Land west of Market Street, Edenfield
SHLAA16263	Land off Exchange Street, Edenfield
SHLAA16264	Water Lane, Edenfield
SHLAA16265	Bolton Road North, Edenfield
SHLAA16266	Gincroft Farm, Edenfield
SHLAA16267	Plunge Farm, Edenfield
SHLAA16268	Land to the south east of Edenfield
SHLAA16269	Acre Meadow, Edenfield
SHLAA16270	Land off Wood Lane, Edenfield
SHLAA16271	Edenwood Mill, Ramsbottom
SHLAA16272	Land south of Chatterton Old Lane, Stubbins

SHLAA16274	Land at Alder Bottom / Great Hey Clough, Edenfield	
SHLAA16275	Land adjacent to Hardsough Lane, Edenfield	
SHLAA16277	Former Haslingden Football Club, Ewood Bridge	
SHLAA16278	Ogden River & Ogden Bridge (Mill), Irwell Vale	
SHLAA16279	To the rear of Irwell Vale Mill	
SHLAA18423	Land south of Lumb Village, Ramsbottom	
Helmshore		703
SHLAA16285	Rossendale Golf Club, Haslingden	
SHLAA16287	Garden at St Veronica Church, Helmshore	
SHLAA16288	Land Off Curven Edge, Helmshore	
SHLAA16289	Land At Alden Road, Helmshore	
SHLAA16290	Land south of Alden Road, Helmshore	
SHLAA16291	Land to the east of Helmshore Road (Expansion), Helmshore	
SHLAA16292	Land to the east of Helmshore Road, Helmshore	
SHLAA16293	Land off Helmshore Road, Helmshore	
SHLAA16294	Land north of Musbury Road, Helmshore	
SHLAA16295	Land west of Park Road, Helmshore	
SHLAA16299	End Of Haslingden Sports Centre Playing Fields, Helmshore	
SHLAA16300	Land at Former Cam Mill, Helmshore	
SHLAA16301	Land east of Holcombe Road, Helmshore	
SHLAA16302	Land To Rear Of Edinburgh Road, Helmshore	
SHLAA16304	Grane Village, Land south of Grane Road/ east of Holcombe Road, Helmshore	
SHLAA16306	The Orchard, Land off Helmshore Road, Helmshore	
SHLAA16380	Land at Hollin Bank, Helmshore	
SHLAA16402	Land off Holcombe Road, Helmshore	
SHLAA18305	Land south of Grane Road and west of Holcombe Road, Helmshore	
SHLAA18384	Land at Snig Hole, Helmshore	
SHLAA18421	Grane Road Mills	
SHLAA18431	Land west of Holcombe Road, Helmshore	

Waterfoot, Lumb, Cowpe & Water

775

Hareholme

SHLAA16134	Land off Queensway, Staghills, Waterfoot
SHLAA10134 SHLAA16135	Land Opposite Church Lane, Waterfoot
SHLAA16136	Garage Colony Off Turnpike, Waterfoot
SHLAA10150 SHLAA16155	Land by St Peter's School, Newchurch
	Land to rear of Boars Head pub, Newchurch
SHLAA16158	•
SHLAA16160	North Of Staghills Road, Newchurch
SHLAA16161	Hareholme, Newchurch
SHLAA16163	Crabtree Hurst, Waterfoot
SHLAA16164	Land behind Myrtle Grove Mill, Waterfoot
SHLAA16166	Land Off Lea Bank, Cloughfold
SHLAA16167	Land Off Hill End Lane, Rawtenstall
SHLAA16168	Land off Peel Street, Cloughfold
SHLAA16176	Greenbridge Mill (Hall Carr Mill) Lambert Haworth, Rawtenstall
SHLAA16235	Land Off Bocholt Way, Rawtenstall
SHLAA18381	Land to the west of Dobbin Lane, Lower Cloughfold
SHLAA18429	Waterfoot Police Station
Whitewell	
SHLAA16114	Hugh Mill, Cowpe
	riagii iviii, cowpc
SHLAA16115	Hugh Business Park, Stacksteads
SHLAA16115	Hugh Business Park, Stacksteads
SHLAA16115 SHLAA16116	Hugh Business Park, Stacksteads Bolton Mill, Cowpe
SHLAA16115 SHLAA16116 SHLAA16117	Hugh Business Park, Stacksteads Bolton Mill, Cowpe Carr Mill, Cowpe Road and 1 Carr Lane, Cowpe
SHLAA16115 SHLAA16116 SHLAA16117 SHLAA16122	Hugh Business Park, Stacksteads Bolton Mill, Cowpe Carr Mill, Cowpe Road and 1 Carr Lane, Cowpe Site 5B Kearns Mill, Cowpe Site 5A Kearns Mill, Cowpe
SHLAA16115 SHLAA16116 SHLAA16117 SHLAA16122 SHLAA16123	Hugh Business Park, Stacksteads Bolton Mill, Cowpe Carr Mill, Cowpe Road and 1 Carr Lane, Cowpe Site 5B Kearns Mill, Cowpe
SHLAA16115 SHLAA16116 SHLAA16117 SHLAA16122 SHLAA16123 SHLAA16127	Hugh Business Park, Stacksteads Bolton Mill, Cowpe Carr Mill, Cowpe Road and 1 Carr Lane, Cowpe Site 5B Kearns Mill, Cowpe Site 5A Kearns Mill, Cowpe Knott Mill Works, Pilling Street and Orchard Works, Miller Barn Lane, Waterfoot
SHLAA16115 SHLAA16116 SHLAA16117 SHLAA16122 SHLAA16123 SHLAA16127 SHLAA16129	Hugh Business Park, Stacksteads Bolton Mill, Cowpe Carr Mill, Cowpe Road and 1 Carr Lane, Cowpe Site 5B Kearns Mill, Cowpe Site 5A Kearns Mill, Cowpe Knott Mill Works, Pilling Street and Orchard Works, Miller Barn Lane, Waterfoot Gaghills Lane, Waterfoot Mill End Mill, Waterfoot
SHLAA16115 SHLAA16116 SHLAA16117 SHLAA16122 SHLAA16123 SHLAA16127 SHLAA16129 SHLAA16130	Hugh Business Park, Stacksteads Bolton Mill, Cowpe Carr Mill, Cowpe Road and 1 Carr Lane, Cowpe Site 5B Kearns Mill, Cowpe Site 5A Kearns Mill, Cowpe Knott Mill Works, Pilling Street and Orchard Works, Miller Barn Lane, Waterfoot Gaghills Lane, Waterfoot Mill End Mill, Waterfoot Land Adjacent Swiss Clough, Waterfoot
SHLAA16115 SHLAA16116 SHLAA16117 SHLAA16122 SHLAA16123 SHLAA16127 SHLAA16129 SHLAA16130 SHLAA16131 SHLAA16132	Hugh Business Park, Stacksteads Bolton Mill, Cowpe Carr Mill, Cowpe Road and 1 Carr Lane, Cowpe Site 5B Kearns Mill, Cowpe Site 5A Kearns Mill, Cowpe Knott Mill Works, Pilling Street and Orchard Works, Miller Barn Lane, Waterfoot Gaghills Lane, Waterfoot Mill End Mill, Waterfoot Land Adjacent Swiss Clough, Waterfoot Park Road Garage Site, Waterfoot
SHLAA16115 SHLAA16116 SHLAA16117 SHLAA16122 SHLAA16123 SHLAA16127 SHLAA16129 SHLAA16130 SHLAA16131	Hugh Business Park, Stacksteads Bolton Mill, Cowpe Carr Mill, Cowpe Road and 1 Carr Lane, Cowpe Site 5B Kearns Mill, Cowpe Site 5A Kearns Mill, Cowpe Knott Mill Works, Pilling Street and Orchard Works, Miller Barn Lane, Waterfoot Gaghills Lane, Waterfoot Mill End Mill, Waterfoot Land Adjacent Swiss Clough, Waterfoot Park Road Garage Site, Waterfoot Land At Hey Head, Waterfoot
SHLAA16115 SHLAA16116 SHLAA16117 SHLAA16122 SHLAA16123 SHLAA16127 SHLAA16129 SHLAA16130 SHLAA16131 SHLAA16131	Hugh Business Park, Stacksteads Bolton Mill, Cowpe Carr Mill, Cowpe Road and 1 Carr Lane, Cowpe Site 5B Kearns Mill, Cowpe Site 5A Kearns Mill, Cowpe Knott Mill Works, Pilling Street and Orchard Works, Miller Barn Lane, Waterfoot Gaghills Lane, Waterfoot Mill End Mill, Waterfoot Land Adjacent Swiss Clough, Waterfoot Park Road Garage Site, Waterfoot Land At Hey Head, Waterfoot Land off Wales Road, Waterfoot
SHLAA16115 SHLAA16116 SHLAA16117 SHLAA16122 SHLAA16123 SHLAA16127 SHLAA16129 SHLAA16130 SHLAA16131 SHLAA16131 SHLAA16132 SHLAA16133 SHLAA16137 SHLAA16140	Hugh Business Park, Stacksteads Bolton Mill, Cowpe Carr Mill, Cowpe Road and 1 Carr Lane, Cowpe Site 5B Kearns Mill, Cowpe Site 5A Kearns Mill, Cowpe Knott Mill Works, Pilling Street and Orchard Works, Miller Barn Lane, Waterfoot Gaghills Lane, Waterfoot Mill End Mill, Waterfoot Land Adjacent Swiss Clough, Waterfoot Park Road Garage Site, Waterfoot Land At Hey Head, Waterfoot Land off Wales Road, Waterfoot Land Off Taylor Avenue, Waterfoot
SHLAA16115 SHLAA16116 SHLAA16117 SHLAA16122 SHLAA16123 SHLAA16127 SHLAA16129 SHLAA16130 SHLAA16131 SHLAA16131 SHLAA16132 SHLAA16133 SHLAA16140 SHLAA16141	Hugh Business Park, Stacksteads Bolton Mill, Cowpe Carr Mill, Cowpe Road and 1 Carr Lane, Cowpe Site 5B Kearns Mill, Cowpe Site 5A Kearns Mill, Cowpe Knott Mill Works, Pilling Street and Orchard Works, Miller Barn Lane, Waterfoot Gaghills Lane, Waterfoot Mill End Mill, Waterfoot Land Adjacent Swiss Clough, Waterfoot Park Road Garage Site, Waterfoot Land At Hey Head, Waterfoot Land off Wales Road, Waterfoot Land Off Taylor Avenue, Waterfoot Land Adjacent To St. Anne's School, Piercy, Waterfoot
SHLAA16115 SHLAA16116 SHLAA16117 SHLAA16122 SHLAA16123 SHLAA16127 SHLAA16129 SHLAA16130 SHLAA16131 SHLAA16131 SHLAA16132 SHLAA16133 SHLAA16137 SHLAA16140	Hugh Business Park, Stacksteads Bolton Mill, Cowpe Carr Mill, Cowpe Road and 1 Carr Lane, Cowpe Site 5B Kearns Mill, Cowpe Site 5A Kearns Mill, Cowpe Knott Mill Works, Pilling Street and Orchard Works, Miller Barn Lane, Waterfoot Gaghills Lane, Waterfoot Mill End Mill, Waterfoot Land Adjacent Swiss Clough, Waterfoot Park Road Garage Site, Waterfoot Land At Hey Head, Waterfoot Land off Wales Road, Waterfoot Land Off Taylor Avenue, Waterfoot

SHLAA16144	Land/Garden at Delph House, Scout Bottom, Waterfoot
SHLAA16145	Shawclough Works, Waterfoot
SHLAA16146	Hollin Farm, Waterfoot
SHLAA16147	Foxhill Drive, Whitewell Bottom
SHLAA16148	Land Off Rock Bridge Fold, Whitewell Bottom
SHLAA16149	Land East of 6 Hargreaves Fold Lane, Chapel Bridge, Lumb
SHLAA16150	Land opposite Baptist Church, Water
SHLAA16152	Land north of Springside, Water
SHLAA16153	Land at East Bank, off Burnley Road East, Waterfoot
SHLAA16154	Vacant Haulage Yard, Burnley Road East, Water
SHLAA16352	Lowe Side Farm, Cowpe
SHLAA16377	Land south of Isle of Man Mill, Water
SHLAA16385	Waterfoot Business Centre, Burnley Road East, Waterfoot
SHLAA16386	Globe Mill, Burnley Road East, Waterfoot
SHLAA16387	Albion Mill, Burnley Road East, Waterfoot
SHLAA16397	Isle of Man Mill and Garage, Water
SHLAA16401	Warth Mill, Warth Lane, Waterfoot
SHLAA16407	Land south of Shawclough Road, Scout Bottom, Whitewell Bottom
SHLAA16408	Land to the east of Whitewell Brook, Whitewell Bottom
SHLAA18120	Waterhouse, Cowpe
SHLAA18424	Forest Mill, Water

Whitworth, Facit & Shawforth

Facit & Shawforth

SHLAA16017 Land to the east of Long Acres Drive, Whitworth

SHLAA16019 Land North Of King Street, Whitworth

SHLAA16020 Barlow Bottoms, Whitworth

SHLAA16022 Barlow Bottoms (west of the river), Whitworth

SHLAA16023 Site off Valley View, Shawforth

SHLAA16025 Land to rear of Oak Street, Shawforth
SHLAA16026 Land south of Quarry Street, Shawforth

SHLAA16027 Eagley Bank, Shawforth

SHLAA16028 Land north of Knott Hill (west of Winterbutt Lee), Shawforth

SHLAA16029 Knowsley Crescent (WH2), Shawforth

953

SHLAA16030	Playing field north of Knowsley Crescent, Shawforth
SHLAA16031	Britannia Shore Service Station
SHLAA16032	Land at Tough Gate, Britannia
SHLAA16033	Redundant Stable Yard to the rear of 580 Fair View, Britannia
SHLAA16034	Land to the back of Britannia School and to the north of Warren Drive
SHLAA16378	Broad location to the north east of Shawforth
SHLAA16379	Land south of Britannia Mill, Britannia
SHLAA16406	Land at former Landgate quarry, Shawforth
SHLAA16410	Land at entrance to Landgate, Shawforth

Healey & Whitworth

SHLAA16001 Site of Horsefield Avenue, Tonacliffe SHLAA16002 Land to the east of Tonacliffe School SHLAA16003 Land south of Bar Terrace, Whitworth SHLAA16005 Land off Eastgate, Whitworth SHLAA16008 Wallbank Drive, Whitworth Land to the rear of 303 to 321 Market Street, Whitworth SHLAA16009 SHLAA16011 Cockhall Lane, Whitworth SHLAA16012 Land to the north of Whitworth High School SHLAA16016 Cowm water treatment works, Whitworth SHLAA18425 Land to the south east of Tonacliffe Way

Bacup, Stacksteads, Britannia & Weir

16 August 2018 Page 1 of 1050

WARD Greensclough

16 August 2018 Page 2 of 1050

GENERAL INFORMATION

Site Ref SHLAA16051 Most Recent Source Call for Sites 2016 (CFDS23) Site Gross Area (ha) 1.08
Site Name Bull Hall Barn, Todmorden Road, Bacup
Greenfield versus Brownfield Greenfield Designations None
Site Location - Urban Area, Countryside or Green Belt Countryside NOT adjoining the urban area
Current Land Use Fields
Characteristics of the site reducing the development area None
Area available for development 1.08 Net Development Area (ha) 0.97 Density 30 dwellings per hectare Crown Copyright. Licence no.: 100023294
Yield calculated 29 Yield proposed by applicant Current planning permission
AVAILABILITY
Land ownership single ownership
Comments
Intentions of landowner developer/landowner willing to deliver residential units in the short term (next 5 years)
Comments The landowner expressed an interest to develop the site for residential use in the short term.
Legal constraints / ownership issues no legal or ownership constraints known
Comments
SUITABILITY
Topography flat site or very gentle slope
Comments
Vehicular access good access or adjacent to road
Comments Access of Todmorden Road via a lane leading to Bull Hall Barn.
Distance to strategic road network greater than 5.5km (approximately 3.5 miles)
Comments 10km to A56 / A682 junction
Access by public transport medium frequency bus service (hourly) or low frequency (less then hourly) bus service within 400m (0.24 miles)
Comments 115m to bus stop with 7 services a day to Todmorden (route 466)
Access to primary school access within 1.5km (approximately 1 mile)

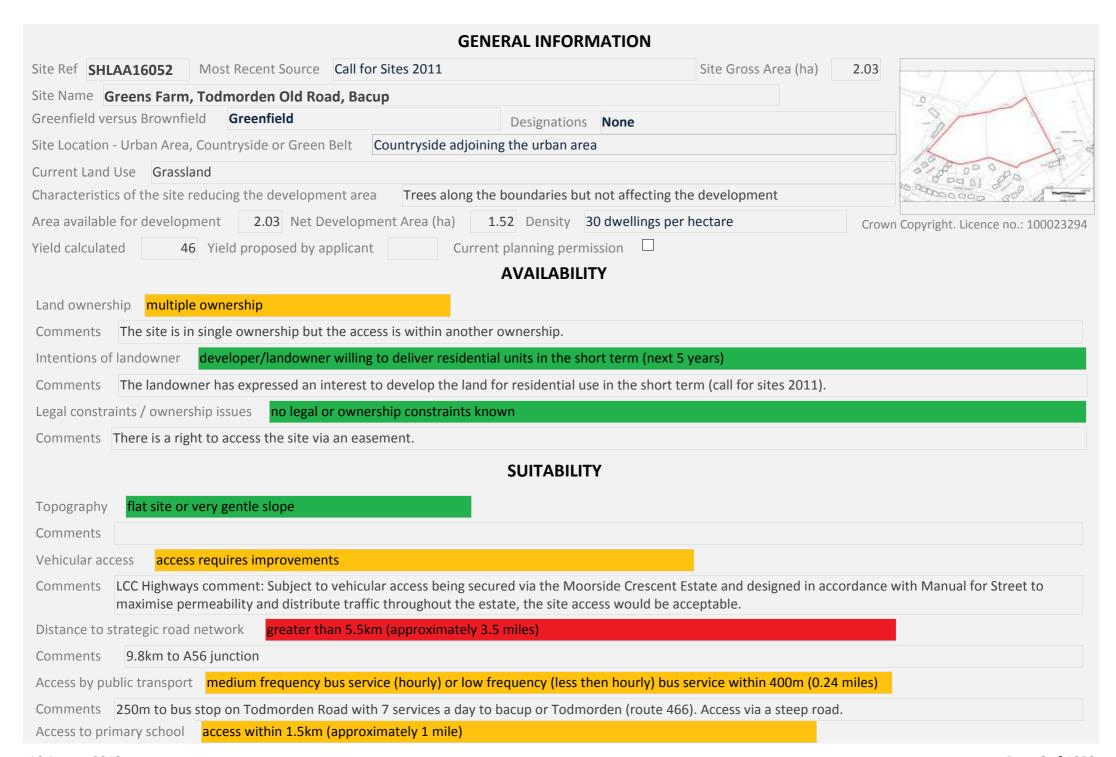
16 August 2018 Page 3 of 1050

Comments 750m to Sharneyford Primary School
Access to secondary school access within 5km (approximately 3 miles)
Comments 4.7km to Fearns College
Access to GP surgery access within 3km (1.8 miles)
Comments 1.3km to GP surgery
Access to a local centre or convenience shop access within 1.5km (approximately 1 mile)
Comments 950m to Bacup Town Centre
Access to a park or play area access within 300m (0.18 miles)
Comments Within 300m to Sharneyford playground
Flood risk flood zone 1 or low surface water flood risk
Comments Small area at low risk of surface water flooding
Ecological value not located in or adjacent to a Biological Heritage Site, Local Geodiversity Site or Core Area or Stepping Stone areas
Comments Grassland, wetland and heath corridor
Recreational value presence of Public Rights Of Way or informal use
Recreational value comme Footpath along the eastern boundary of the site.
Heritage assets site does not contain or adjoin a Listed Building and site is not within or adjoins a Conservation Area
Comments
Landscape value low landscape impact
Comments Site is within Settled valleys landscape character type
Land contamination no known issues
Comments
Mineral sterilisation if entirely within or partly within a Mineral Safeguarding Area or surface coal area
Comments May require further site investigation
Land instability if severe instability issues or entirely or partly within a high risk development area
Comments May require further site investigation or a coal mining risk assessment
Proximity to dangerous structures not within any HSE consultation zones
Comments

16 August 2018 Page 4 of 1050

Bad neighbour site in residential or retail area
Comments Surrounded by grassland with residential properties to the south
Constraints due to utilities no known utilities infrastructure on site
Comments
ACHIEVABILITY
Extra costs of development if some extra costs required
Comments A coal risk assessment will be required.
Market are low value market area (£150/sqm)
Comments
CONCLUSION
Availability summary Available now
Justification The site is available now, as the landowner expressed an interest to develop the site for residential use in the short term.
Suitability summary Suitable now
The site is situated further than 5.5km / 3.5 miles to the A56 / A682 junction, however there is a bus stop on Todmorden Road with 7 services a day within 5 mins walk. Three local services area accessible by walk (primary school, local centre and play area), while 2 services are accessible by public transport (secondary school and GP surgery). The public footpath along the boundary needs to be maintained. The site is within a high risk development area of the Coal Authority and therefore a coal risk assessment will be required. The site is considered suitable in the short term, provided that the constraints identified are adequately addressed.
Viability and achievability summary Achievable now
Justification Prior to the development, a coal risk assessment is required. The site is situated in a low market value area, however the site is considered viable since few constraints have been identified. The site is considered achievable in the short term.
Conclusion Deliverable in the next 5 years
Justification The site is deliverable in the short term.
Delivery (next 5 years) 29 Delivery (6 to 10 years) 0 Delivery (11 to 15 years) 0

16 August 2018 Page 5 of 1050



16 August 2018 Page 6 of 1050

Comments 1km to St Mary's and 1.2km to Thorn primary (via a steep street)
Access to secondary school access within 5km (approximately 3 miles)
Comments 4.4km to Fearns Community Sports College
Access to GP surgery access within 3km (1.8 miles)
Comments 1.2km to Irwell medical practice
Access to a local centre or convenience shop access within 1.5km (approximately 1 mile)
Comments 1.2km to the Co-operative supermarket
Access to a park or play area access within 1.5km (approximately 1 mile)
Comments 650m to open space off Greave Clough Drive and 700m to Sharneyford playground
Flood risk flood zone 1 or low surface water flood risk
Comments A small part of the site is at low risk of surface water flooding
Ecological value not located in or adjacent to a Biological Heritage Site, Local Geodiversity Site or Core Area or Stepping Stone areas
Comments
Recreational value no recreational value
Recreational value comme Footpaths along the north and east boundaries of the site
Heritage assets site does not contain or adjoin a Listed Building and site is not within or adjoins a Conservation Area Second at Conservation Area 100m
Comments Pound at Cow Toot Farm - 100m
Landscape value medium landscape impact Comments Within the Settled Valleys, however the landscape study (2015) concluded that the southern half of the site is suitable for development with mitigation while
Comments Within the Settled Valleys, however the landscape study (2015) concluded that the southern half of the site is suitable for development with mitigation while the northern part of the site is not suitable.
Land contamination no known issues
Comments
Mineral sterilisation if entirely within or partly within a Mineral Safeguarding Area or surface coal area
Comments May require further site investigation
Land instability if severe instability issues or entirely or partly within a high risk development area
Comments May require further site investigation or a coal mining risk assessment
Proximity to dangerous structures not within any HSE consultation zones

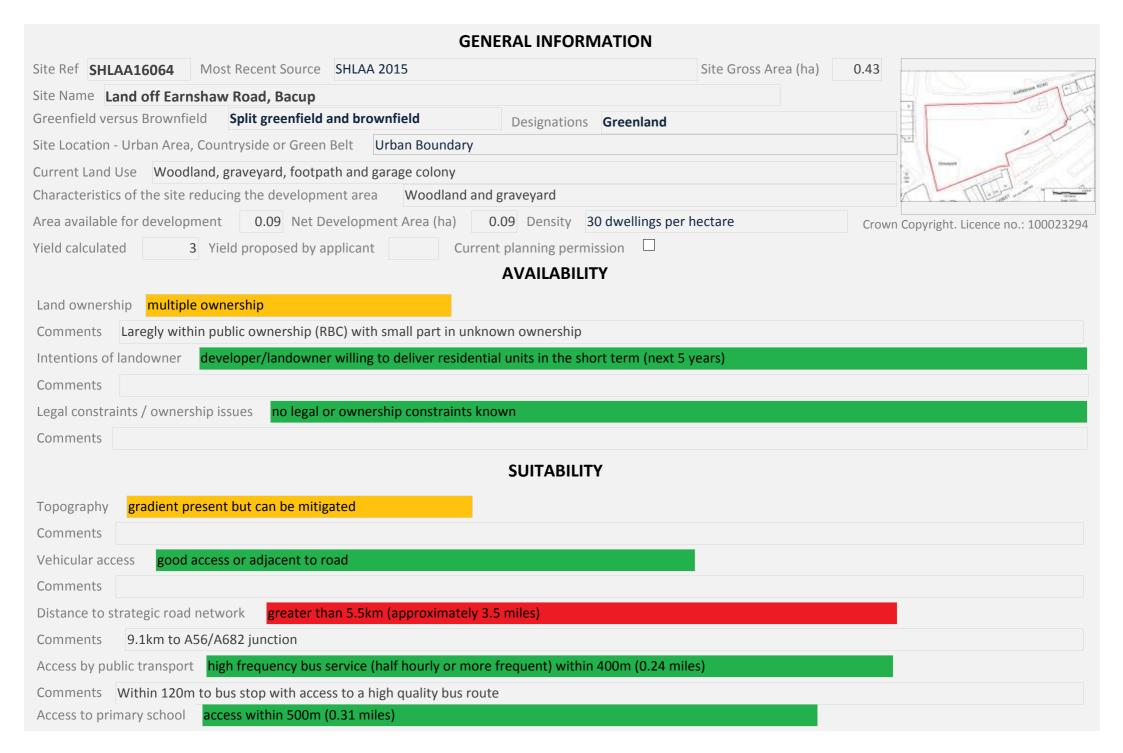
16 August 2018 Page 7 of 1050

Comments	
Bad neighbou	ır site in residential or retail area
Comments	Residential properties to the south and west, grassland to the north and east
Constraints d	ue to utilities no known utilities infrastructure on site
Comments	
	ACHIEVABILITY
Extra costs of	development if some extra costs required
Comments A	access improvement. Landscape mitigation. Coal mining risk and land stability assessment required.
Market are	ow value market area (£150/sqm)
Comments T	he site is however situated in an attractive part of Bacup.
	CONCLUSION
Availability su	mmary Available now
Justification	The landowner has expressed an interest to develop the site in the short term.
Suitability sur	nmary Suitable in medium to long term
	The access requires improvement. The site is situated further than 5.5km / 3.5 miles from a strategic road network, but there is a bus stop within 5 minutes walk, although via a steep road, with 7 services a day to Todmorden or Bacup and Rawtenstall. Most local services are accessible within 15 minutes walk, except the secondary school and GP surgery that can be accessed by public transport. The site is within the Settled Valleys landscape character type, however the landscape assessment study (2015) recommended to develop only the southern part of the site. The site is also situated in a Coal Authority high risk development area, thus a coal mining risk assessment will be required. Also, the site is within a mineal safeguarding area and therefore consultation with Lancashire County Council is required prior to development. A land stability study is recommended to ensure the mining history does not affect the stability of the land. The southern half of the site is considered suitable for housing development in the medium term, with a reduced yield of 23 dwellings (half the yield of the whole site) provided that the other constraints identified are appropriately addressed.
Viability and a	chievability summary Achievable in medium to long term
	There are some extra costs associated with the development of the site (e.g. access improvement and landscape mitigation) and the site is situated in a low market area. The area is an attractive part of Bacup and there are likely to be higher value properties, therefore the development is considered viable. The development is likely to be achievable in the medium term.
Conclusion	Developable in the medium to long term (within 6 to 10 years, or after 10 years)
	The site is available now and the southern half of the site is considered suitable in the medium term provided that the constraints identified are adequately addressed. The development is considered viable and achievable in the medium term. Overall, the site is developable in the medium term.

16 August 2018 Page 8 of 1050

Delivery (next 5 years) 0 Delivery (6 to 10 years) 23 Delivery (11 to 15 years) 0

16 August 2018 Page 9 of 1050



16 August 2018 Page 10 of 1050

Comments 460m to Thorn Primary School
Access to secondary school access within 5km (approximately 3 miles)
Comments 3.7km to Fearns College and 4.7km to Bacup and Rawtenstall Grammar School
Access to GP surgery access within 1km (0.6 miles)
Comments 400m to Irwell Medical Centre
Access to a local centre or convenience shop access within 500m (0.31 miles)
Comments 330m to Morrisons shop on Irwell Street
Access to a park or play area access within 300m (0.18 miles)
Open space on the other side of Earnshaw Road (but being assessed as a housing site SHLAA16065) and 160m to Cricket Ground
Flood risk flood zone 1 or low surface water flood risk
Comments N/A
Ecological value not located in or adjacent to a Biological Heritage Site, Local Geodiversity Site or Core Area or Stepping Stone areas
Comments Wooded area
Recreational value presence of Public Rights Of Way or informal use
Recreational value comme Footpath goes through the site but not deisganted as Public Right Of Way.
Heritage assets site contains or adjoins a Listed Building
Comments Adjoins Stocks Wall of History and no. 20 and 22 Yorkshire Street all listed buildings. Site is also within Bacup Town Centre Conservation Area
Landscape value low landscape impact
Comments Site within Historic Core
Land contamination potential contamination issues or known issues but capable of remediation
Comments
Mineral sterilisation if entirely within or partly within a Mineral Safeguarding Area or surface coal area
Comments May require further site investigation
Land instability if no known issues and situated in a low risk development area
Comments
Proximity to dangerous structures not within any HSE consultation zones
Comments

16 August 2018 Page 11 of 1050

Bad neighbour site in residential or retail area
Comments Residential properties and public house to the south, residential properties to the west and east, open space to the north
Constraints due to utilities presence of utilities infrastructure on site that can affect development
Comments Sewer present on site
ACHIEVABILITY
Extra costs of development if some extra costs required
Comments Land engineering works. High quality design and materials. Tree removal and replanting.
Market are low value market area (£150/sqm)
Comments
CONCLUSION
Availability summary Available now
Justification The majority of the site is in public ownership (RBC) and is available for development.
Suitability summary Not suitable
The site has a strong gradinet. The garveyard area together with the wooded area have been excluded from the area available for development. The remaining area of 0.09ha could host 3 dwellings considering a density of 30 dwellings per hectare. The yield is below the threshold for inclusion of the site in the SHLAA, but a smaller development can be considered via the planing application process.
Viability and achievability summary Achievable in medium to long term
Justification Extra costs have been identified with the development, and since the site is sitauted in a low value market area, the development is considered to be marginally viable. The development can be achieved in the medium to long term.
Conclusion Not developable or not to be included in the SHLAA
Justification The site is largely covered by a woodland area and there is also a graveyard. These areas have reduced the area available for development to 0.09ha. The yield is too small (3 dwellings) and the site should not be included in the SHLAA.
Delivery (next 5 years) 0 Delivery (6 to 10 years) 0 Delivery (11 to 15 years) 0

16 August 2018 Page 12 of 1050

GENERAL INFORMATION

Site Ref SHLAA16065 Most Recent Source SHLAA 2015 Site Gross Area (ha) 0.64	
Site Name Land at Higher Cross Row, Bacup	
Greenfield versus Brownfield Greenfield Designations Greenland	自用
Site Location - Urban Area, Countryside or Green Belt Urban Boundary	3
Current Land Use Open space	
Characteristics of the site reducing the development area Former burial grounds	5/1/8
Area available for development 0.31 Net Development Area (ha) 0.31 Density 30 dwellings per hectare Crown Copyright	t. Licence no.: 100023294
Yield calculated 9 Yield proposed by applicant Current planning permission	
AVAILABILITY	
Land ownership single ownership	
Comments Council ownership	
Intentions of landowner developer/landowner willing to deliver residential units in the short term (next 5 years)	
Comments	
Legal constraints / ownership issues ownership constraints or ransom strip issues that can be resolved in the medium to long term	
Comments Former burial grounds present within the site restraining the area available for development	
SUITABILITY	
Topography flat site or very gentle slope	
Comments	
Vehicular access good access or adjacent to road	
Comments	
Comments More than 6km / 3.5 miles to the A56 / A682 junction	
Access by public transport high frequency bus service (half hourly or more frequent) within 400m (0.24 miles)	
Comments 200m to St James Square with access to several bus services, including service no. 464 (every 15 mins).	
Access to primary school access within 500m (0.31 miles)	

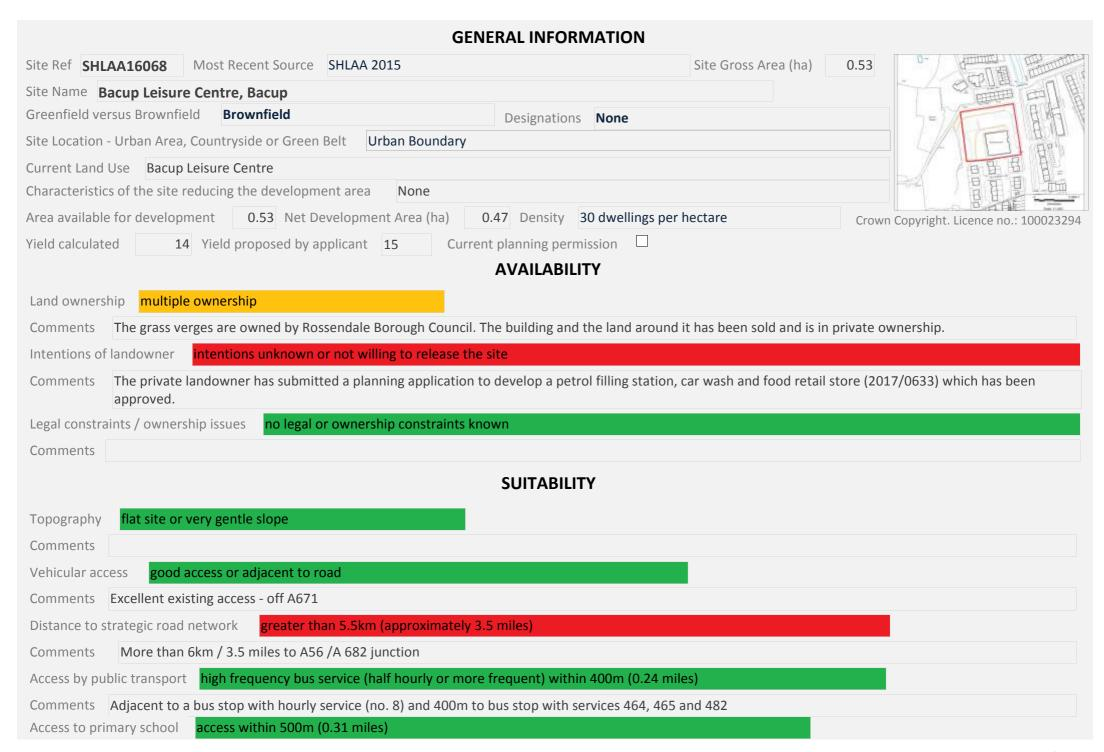
16 August 2018 Page 13 of 1050

Comments 200m to Bacup Thorn Primary School
Access to secondary school access within 5km (approximately 3 miles)
Comments 2.7km to Fearns College
Access to GP surgery access within 1km (0.6 miles)
Comments 700m to Irwell Medical Centre
Access to a local centre or convenience shop access within 500m (0.31 miles)
Comments 100m to Bacup Town Centre
Access to a park or play area access within 300m (0.18 miles)
Comments Within 200m to Cricket Ground
Flood risk flood zone 1 or low surface water flood risk
Comments N/A
Ecological value not located in or adjacent to a Biological Heritage Site, Local Geodiversity Site or Core Area or Stepping Stone areas
Comments N/A
Recreational value presence of Public Rights Of Way or informal use
Recreational value comme Informally used for recreation
Heritage assets site within or adjoins a Conservation Area
Comments Adjoins Bacup Town Centre Conservation Area. There is a former burial ground at the south west corner of the site.
Landscape value low landscape impact
Comments Site within Historic Core landscape character type
Land contamination no known issues
Comments
Mineral sterilisation if entirely within or partly within a Mineral Safeguarding Area or surface coal area
Comments May require further site investigation
Land instability if no known issues and situated in a low risk development area
Comments
Proximity to dangerous structures not within any HSE consultation zones
Comments

16 August 2018 Page 14 of 1050

Bad neighbour	site in residential or retail area
Comments Su	urrounded by residential properties and a wooded area to the south
Constraints du	ue to utilities presence of utilities infrastructure on site that can affect development
Comments Pi	resence of sewers on site
	ACHIEVABILITY
Extra costs of d	development no extra costs to what is normally required (e.g. planning conditions, affordable housing, planning obligations)
Comments Hi	igh design and use of local sandstone to match the character of the local area
Market are lo	ow value market area (£150/sqm)
Comments	
	CONCLUSION
Availability sun	mmary Available now
	The site is in public ownership and is considered avialable now. However, former burial grounds are present on the site within the centre and eastern sections, therefore the area available for development is reduced to the western and northern parts of the site.
Suitability sum	mary Suitable now
a s q	The site is situated further than 5.5km / 3.5 miles from a strategic road network, but it has good access to frequent bus services. Most local services are accessible by walk, except the secondary school that can be accessed by bus. The site is informally used for recreational purposes, but there is a woodland to the south and a cricket ground accessible by walk to the north of the site. The land adjoins Bacup Town Centre Conservation Area therefore high design and good quality materials are recommended. The site is suitable now for housing development.
Viability and ac	chievability summary Achievable now
	No significant costs are associated with the development. Although the site is within a low value market area, it is considered to be viable for development. The development is achievable in the short term.
Conclusion D	eliverable in the next 5 years
Justification	
Delivery (next 5	5 years) 9 Delivery (6 to 10 years) 0 Delivery (11 to 15 years) 0

16 August 2018 Page 15 of 1050



16 August 2018 Page 16 of 1050

Comments Bacup Thorn p	orimary School - 200m
Access to secondary school	access within 5km (approximately 3 miles)
Comments Ferans Commu	unity College - 2.7km
Access to GP surgery acce	ess within 1km (0.6 miles)
Comments Bacup Health	Centre - 900m
Access to a local centre or c	convenience shop access within 500m (0.31 miles)
Comments Within 100m	
Access to a park or play are	access within 300m (0.18 miles)
Comments 215m to playg	round on Gordon Street
Flood risk less than 50% i	n flood zone 2 or affected by medium surface water flood risk
Comments Parts of the sit	te are affected by flood risk zone 2 and low risk of surface water flooding. SFRA recommends a Flood Risk Assessment to be undertaken.
Ecological value adjacent	to a SSSI, LNR, Biological Heritage Site, Local Geodiversity Site or Core Area or Stepping Stone areas
Comments Adjacent to a	woodland stepping stone habitat
Recreational value presen	ce of Public Rights Of Way or informal use
Recreational value comme	The site is used as a leisure centre and can be accessed by paying fees.
Heritage assets site does	not contain or adjoin a Listed Building and site is not within or adjoins a Conservation Area
Comments Within 100m to	o Bacup Town Centre Conservation Area. Waterside Mill LB within 150m
Landscape value low land	dscape impact
Comments Within Industr	rial Age landscape character type.
Land contamination pote	ntial contamination issues or known issues but capable of remediation
Comments Known Issues	but Capable of Remediation
Mineral sterilisation if ent	tirely within or partly within a Mineral Safeguarding Area or surface coal area
Comments May require fu	rther site investigation
Land instability if no know	n issues and situated in a low risk development area
Comments	
Proximity to dangerous stru	not within any HSE consultation zones

16 August 2018 Page 17 of 1050

Comments
Bad neighbour site in residential or retail area
Comments Residential properties to the north, east and south. Wooded area and grassland to the west
Constraints due to utilities presence of utilities infrastructure on site that can affect development
Comments Sewers present on site
ACHIEVABILITY
Extra costs of development if some extra costs required
Comments Flood risk assessment and flood risk mitigation will be needed. Investigate possible land contamination.
Market are low value market area (£150/sqm)
Comments
CONCLUSION
Availability summary Not available
The owner has submitted an application to develop a petrol filling station, car wash and food retail store (2017/0338). The application has been refused, but a subsequent submission for the same use has been submitted and is under cosnideration (2017/0633). The site is therefore not considered available for residential development.
Suitability summary Suitable now
The site is more than 5.5km / 3.5 miles to a strategic road network, however the site is situated within walking distances to local services and has good access to public transport. The site is used as a leisure centre and fees are required for the use of the services. There are potential land contamination issues therefore a land contamination report will be required. Part of the site is affected by flood risk zone 2 thus a flood risk assessment will be needed. The land adjoins a Woodland Stepping Stone Habitat, thus the development should enhance or maintain the habitat. The site is considered suitable subject to the constraints identified being adequately addressed.
Viability and achievability summary Achievable now
Justification Some extra costs are associated with the development, especially the flood risk assessment and mitigation, and the site is situated in a low market area. However the site is still considered viable and achievable in the short term.
Conclusion Not developable or not to be included in the SHLAA
The landowner has submitted an application to develop a petrol filling station, car wash and food retail store (2017/0338). The application has been refused, but a subsequent submission for the same use has been submitted (2017/0633) and has been approved. The site is therefore not considered available for residential development.
Delivery (next 5 years) 0 Delivery (6 to 10 years) 0 Delivery (11 to 15 years) 0

16 August 2018 Page 18 of 1050

GENERAL INFORMATION

Site Ref SHLAA16069 Most Recent Source Officer suggestion Site Gross Area (ha	a) 0.08
Site Name Waterside Mill, Burnley Road, Bacup, OL13 8AW	
Greenfield versus Brownfield Brownfield Designations None	THE THE PARTY OF T
Site Location - Urban Area, Countryside or Green Belt	Exist surveyor As
Current Land Use Vacant derelict building	
Characteristics of the site reducing the development area None.	CH STREET
Area available for development 0.08 Net Development Area (ha) 0.08 Density 70 dwellings per hectare	Crown Copyright. Licence no.: 100023294
Yield calculated 6 Yield proposed by applicant 16 Current planning permission	
AVAILABILITY	
Land ownership single ownership	
Comments Private ownership	
Intentions of landowner intentions unknown or not willing to release the site	
Comments Landonwer unreachable. Intentions unknown	
Legal constraints / ownership issues no legal or ownership constraints known	
Comments	
SUITABILITY	
Topography gradient present but can be mitigated	
Comments	
Vehicular access good access or adjacent to road	
Comments	
Distance to strategic road network greater than 5.5km (approximately 3.5 miles)	
Comments More than 5.5 km / 3.5 miles to A56 /A682 junction	
Access by public transport high frequency bus service (half hourly or more frequent) within 400m (0.24 miles)	
Comments Adjacent to a bus stop with access to service 463 and within 300m to bus stop with service 464 (every 15 mins)	
Access to primary school access within 500m (0.31 miles)	

16 August 2018 Page 19 of 1050

Comments Within 500m to Bacup Thorn Primary School
Access to secondary school access within 5km (approximately 3 miles)
Comments 3.7km to Fearns College
Access to GP surgery access within 1km (0.6 miles)
Comments Within 600m to Irwell Medical Centre
Access to a local centre or convenience shop access within 500m (0.31 miles)
Comments 150m to Bacup Town Centre
Access to a park or play area access within 1.5km (approximately 1 mile)
Comments 600m to Bacup Cricket Ground
Flood risk flood zone 1 or low surface water flood risk
Comments Adjacent to a flood zone 2 area and a high risk surface water flooding area
Ecological value not located in or adjacent to a Biological Heritage Site, Local Geodiversity Site or Core Area or Stepping Stone areas
Comments N/A
Recreational value no recreational value
Recreational value comme
Heritage assets site contains or adjoins a Listed Building
Comments Waterside Mill is a Listed Building grade II and is within Bacup Town Centre Conservation Area
Landscape value low landscape impact
Comments Within Historic Core landscape character type.
Land contamination potential contamination issues or known issues but capable of remediation
Comments
Mineral sterilisation if entirely within or partly within a Mineral Safeguarding Area or surface coal area
Comments May require further site investigation
Land instability if no known issues and situated in a low risk development area
Comments
Proximity to dangerous structures not within any HSE consultation zones
Comments

16 August 2018 Page 20 of 1050

Bad neighbo	our site in mixed-use area (employment and residential area)
Comments	Garage to the north, businesses to the east, residential properties to the south and west
Constraints	due to utilities no known utilities infrastructure on site
Comments	
	ACHIEVABILITY
Extra costs o	f development if some extra costs required
	Conversion of the listed building into apartments will require Listed Building Consent. Enhancement or conservation of the heritage value of the building and of the character and appearance of the area. Land contamination survey.
Market are	low value market area (£150/sqm)
Comments	
	CONCLUSION
Availability s	ummary Available in medium to long term
lustification	The intentions of the landowner are unknown, therefore the site is not currently available but can become available in the long term.
Suitability su	mmary Suitable now
Justification	Planning permission was granted for 16 flats in 2000 but has now expired (ref 2000/299). There is a slope gradient on site, however it will not affect the conversion of the mill into apartments. The site is situated further than 5.5 km / 3.5 miles from a strategic road, but it has good access to public transport. Local services are accessible within walking distance except the secondary school which can be accessed by bus. The building is a grade II Listed Building and is within Bacup Town Conservation Area. Enhancement or conservation of the heritage value of the building is paramount together with the conservation of the character and appearance of the area. There is potential land contamination as fuel storage tanks are present below the ground, therefore a land contamination report is advised. The garage to the north is currently on sale, and there are businesses on the other side of Burnley Road. Those businesses are not considered to impact on the amenity of future residents. The mill is considered suitable for conversion into apartments provided that the heritage value of the building and the character and appearance of the area are preserved or enhanced.
Viability and	achievability summary Achievable now
lustification	Excellent design and high quality materials to be used for the conversion. Land contamination report needed. The site is in a low value market area and some extra costs are identified for the conversion, however the development is still considered viable. The development is therefore achievable in the short term.
Conclusion	Developable in the medium to long term (within 6 to 10 years, or after 10 years)
lustification	The site is suitable and the development is achievable in the short term, however the land is not available now, but can become available in the long term. Overall, the site is developable in the long term.
Delivery (nex	at 5 years) 0 Delivery (6 to 10 years) 0 Delivery (11 to 15 years) 16

16 August 2018 Page 21 of 1050

GENERAL INFORMATION
Site Ref SHLAA16070 Most Recent Source Officer suggestion Site Gross Area (ha) 1.97
Site Name Land south of The Weir Public House
Greenfield versus Brownfield Greenfield Designations None
Site Location - Urban Area, Countryside or Green Belt Countryside adjoining the urban area
Current Land Use Grazing land
Characteristics of the site reducing the development area None
Area available for development 1.97 Net Development Area (ha) 1.77 Density 30 dwellings per hectare Crown Copyright. Licence no.: 1000232
Yield calculated 52 Yield proposed by applicant Current planning permission
AVAILABILITY
Land ownership multiple ownership
Comments Private ownerships
Intentions of landowner intentions unknown or not willing to release the site
The landonwer owning 0.79 ha of the site is interested in developing the site (phone call received 27/03/2017). The intentions of the landowners owning the remaining part of the site are unknown.
Legal constraints / ownership issues no legal or ownership constraints known
Comments
SUITABILITY
Topography flat site or very gentle slope
Comments
Vehicular access good access or adjacent to road
Comments Good access off Burnley Road
Distance to strategic road network greater than 5.5km (approximately 3.5 miles)
Comments 11km to A56 /A682 junction
Access by public transport medium frequency bus service (hourly) or low frequency (less then hourly) bus service within 400m (0.24 miles)
Comments Adjacent to bus stop with an hourly service
Access to primary school access within 1.5km (approximately 1 mile)

16 August 2018 Page 22 of 1050

Comments 515m to Northern Primary School
Access to secondary school no access within 5km (approximately 3 miles)
Comments 5.6km to Fearns College
Access to GP surgery access within 3km (1.8 miles)
Comments 2.5km to Irwell Medical Practice
Access to a local centre or convenience shop no access within 1.5km (approximately 1 mile)
Comments 2.1km to local centre
Access to a park or play area access within 1.5km (approximately 1 mile)
Comments 310m to play area
Flood risk flood zone 1 or low surface water flood risk
Comments N/A
Ecological value not located in or adjacent to a Biological Heritage Site, Local Geodiversity Site or Core Area or Stepping Stone areas
Comments Grassland Corridor
Recreational value presence of Public Rights Of Way or informal use
Recreational value comme Public footpath along the northern boundary
Heritage assets site does not contain or adjoin a Listed Building and site is not within or adjoins a Conservation Area
Comments
Landscape value low landscape impact
Comments Within Settled Valleys landscape character type
Land contamination no known issues
Comments
Mineral sterilisation if entirely within or partly within a Mineral Safeguarding Area or surface coal area
Comments May require further site investigation
Land instability if severe instability issues or entirely or partly within a high risk development area
Comments May require further site investigation or a coal mining risk assessment
Proximity to dangerous structures not within any HSE consultation zones

16 August 2018 Page 23 of 1050

Comments	
Bad neighbour site in residential or retail area	
Comments Residential area, farm and grassland	
Constraints due to utilities no known utilities infrastructure on site	
Comments	
ACHIEVABILITY	
Extra costs of development if some extra costs required	
Comments Coal risk assessment.	
Market are medium value market area (£170/sqm)	
Comments	
CONCLUSION	
Availability summary Available in medium to long term	
Justification Part of the site is available now (0,79 ha). The remaining part of the site is not currenlty available but can become available in the long term.	
Suitability summary Suitable now	
The site is situated further than 5.5 km /3.5 miles from a strategic road, however it is adjacent to a bus stop with an hourly service. The primary school and park are within walking distance, while the GP surgery, secondary school and local centre are accessible by bus. However, the future residents are likely to rely on private car unless the frequency of the bus service is improved. The public footpath situated to the north of the site should be maintained. Also, the land is within the Coal Authority high risk development area therefore a coal risk assessment will be required. The site is considered suitable for housing development provided that the constraints are adequately addressed.	
Viability and achievability summary Achievable now	
Justification Some extra costs associated with the development and the site is situated within a medium value market area, therefore the site is considered viable. The development is considered achievable in the short term.	
Conclusion Developable in the medium to long term (within 6 to 10 years, or after 10 years)	
Justification The site is considered suitable and the development achievable, but only part of the site is currently available (0.79 ha with a potential for 21 dwellings). So part of the site is deliverable in the short term (21 dwellings), while the remaining part of the site is developable in the long term.	
Delivery (next 5 years) 21 Delivery (6 to 10 years) 0 Delivery (11 to 15 years) 31	

16 August 2018 Page 24 of 1050

GENERAL INFORMATION

Site Ref SHLAA16071 Most Recent Source Officer suggestion	Site Gross Area (ha) 1.23
Site Name Land west of Burnley Road, Weir	27 1 D 2000
Greenfield versus Brownfield Greenfield Designations	lone
Site Location - Urban Area, Countryside or Green Belt Countryside adjoining the urban area	
Current Land Use Grassland and ménage	
Characteristics of the site reducing the development area Intentions of landowner unknown	for 60% of the site
Area available for development 0.52 Net Development Area (ha) 0.46 Density 30 of	dwellings per hectare Crown Copyright. Licence no.: 10002329
Yield calculated 14 Yield proposed by applicant Current planning permissi	on \square
AVAILABILITY	
Land ownership multiple ownership	
Comments Multiple private ownerships	
Intentions of landowner developer/landowner willing to deliver residential units in the short	term (next 5 years)
Comments The landowner owning approximately 40% is willing to develop the site for resident	ential use. The intentions of the other landowners are unknown.
Legal constraints / ownership issues no legal or ownership constraints known	
Comments	
SUITABILITY	
Topography flat site or very gentle slope	
Comments	
Vehicular access access requires improvements	
Comments Poor access off Burnley Road via Deer Street that would need to be improved. Poor Hill Side Crescent subject to ransom strip.	or access via a narrow lane leading to no. 4 Doals House. Possible access from
Distance to strategic road network greater than 5.5km (approximately 3.5 miles)	
Comments 11km to A56 /A682 junction	
Access by public transport medium frequency bus service (hourly) or low frequency (less then	hourly) bus service within 400m (0.24 miles)
Comments Within 50m to bus stop with access to route no. 463 (less than hourly)	
Access to primary school access within 1.5km (approximately 1 mile)	

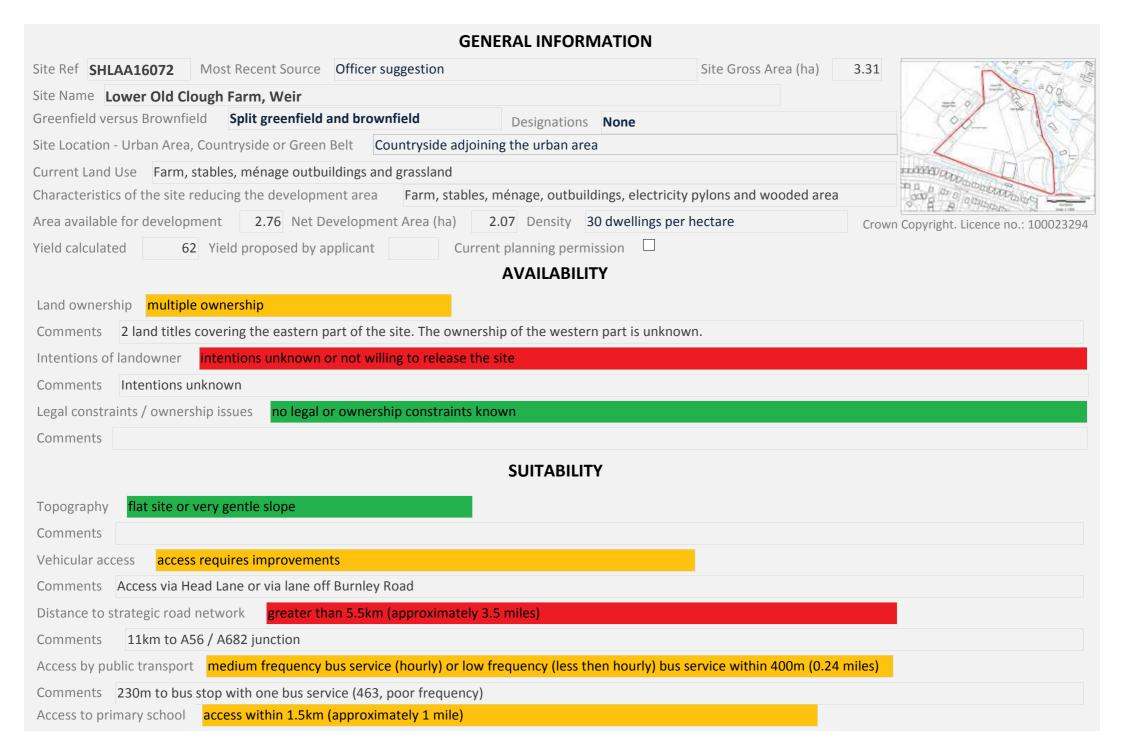
16 August 2018 Page 25 of 1050

Some state of the	Comments 750m to Northern Primary School
Somments Solkm to Farms College Solkm to Farms College College Solkm to Farms College Coll	
Access to GP surgery access within 3km (1.8 miles) Comments 2.8km to Inwell Medical practice Access to a local centre or convenience shop no access within 1.5km (approximately 1 mile) Comments 2.3km to Bacup Town centre Access to a park or play area access within 300m (0.18 miles) Comments Within 100m to play area Coordinate Within 100m to	
2.8km to Irwell Medical practice Access to a local centre or convenience shop Access to a local centre or convenience shop Access to a park or play area Acc	
Access to a park or play area a access within 300m (0.18 miles) Comments Within 100m to play area access within 300m (0.18 miles) Comments Within flood zone 1. No surface water flood risk. Comments Within flood zone 1. No surface water flood risk. Comments Within flood zone 1. No surface water flood risk. Comments Within flood zone 1. No surface water flood risk. Comments Within flood zone 1. No surface water flood risk. Comments Within flood zone 1. No surface water flood risk. Comments Within flood zone 1. No surface water flood risk. Comments Within flood zone 1. No surface water flood risk. Comments Within flood zone 1. No surface water flood risk. Comments Within flood zone 1. No surface water flood risk. Comments Within flood zone 1. No surface water flood risk. Comments Within flood zone 1. No surface water flood risk. Comments Within flood zone 1. No surface water flood risk. Comments Within flood zone 1. No surface water flood risk. Comments water flood risk water flood risk. Comments Within flood zone 1. No surface water flood risk. Comments water flood risk water flood risk. Comments water flood zone 1. No surface water flood risk. Comments water flood zone 1. No surface water flood risk. Comments water flood zone 1. No surface water flood risk. Comments water flood zone 1. No surface water flood risk. Comments water flood zone 1. No surface water flood risk. Comments water flood zone 1. No surface water flood risk. Comments water flood zone 1. No surface water flood risk. Comments water flood zone 1. No surface water flood risk. Comments water flood zone 1. No surface water flood risk. Comments water flood zone 1. No surface water flood risk. Comments water flood zone 1. No surface water flood risk. Comments water flood zone 1. No surface water flood risk. Comments water flood zone 1. No surface water flood risk. Comments water flood zone 1. No surface water flood risk. Comments water flood zone 1. No surface water flood risk. Comments water flood zone 1. No surface	Access to GP surgery access within 3km (1.8 miles)
2.3km to Bacup Town centre Access to a park or play area access within 300m (0.18 miles) Comments Within 100m to play area Clood risk flood zone 1 or low surface water flood risk. Comments Within flood zone 1. No surface water flood risk. Cological value not located in or adjacent to a Biological Heritage Site, Local Geodiversity Site or Core Area or Stepping Stone areas Comments N/A Recreational value comme Public rights of Way or informal use Recreational value comme Public rights of way going through the site Heritage assets site does not contain or adjoin a Listed Building and site is not within or adjoins a Conservation Area Comments Within Settled Valleys landscape impact Comments Within Settled Valleys landscape character type Land contamination no known issues Comments May require further site investigation Land instability feavere instability issues or entirely or partly within a high risk development area Comments May require further site investigation or a coal mining risk assessment	Comments 2.8km to Irwell Medical practice
Access to a park or play area Comments Within 100m to play area Comments Within flood zone 1. No surface water flood risk. Cological value Comments May require further site investigation Comments May require further site investigation or a coal mining risk assessment Comments May require further site investigation or a coal mining risk assessment	Access to a local centre or convenience shop no access within 1.5km (approximately 1 mile)
Flood risk Flood zone 1 or low surface water flood risk Flood risk Flood zone 1 no surface water flood risk Flood zone 1 no adjacent to a Biological Heritage Site, Local Geodiversity Site or Core Area or Stepping Stone areas N/A	Comments 2.3km to Bacup Town centre
Flood risk Comments Comm	Access to a park or play area access within 300m (0.18 miles)
Within flood zone 1. No surface water flood risk. Coological value	Comments Within 100m to play area
not located in or adjacent to a Biological Heritage Site, Local Geodiversity Site or Core Area or Stepping Stone areas N/A Recreational value presence of Public Rights Of Way or informal use Recreational value comme Public rights of way going through the site site does not contain or adjoin a Listed Building and site is not within or adjoins a Conservation Area Comments Within Settled Valleys landscape impact Within Settled Valleys landscape character type and contamination no known issues Comments Wineral sterilisation if entirely within or partly within a Mineral Safeguarding Area or surface coal area Comments May require further site investigation or a coal mining risk development area Comments May require further site investigation or a coal mining risk assessment	Flood risk flood zone 1 or low surface water flood risk
Recreational value presence of Public Rights Of Way or informal use Recreational value comme Public rights of way going through the site Heritage assets Site does not contain or adjoin a Listed Building and site is not within or adjoins a Conservation Area Comments Comments Within Settled Valleys landscape character type and contamination no known issues Comments Wineral sterilisation if entirely within or partly within a Mineral Safeguarding Area or surface coal area Comments May require further site investigation or a coal mining risk assessment May require further site investigation or a coal mining risk assessment	Comments Within flood zone 1. No surface water flood risk.
Recreational value presence of Public Rights Of Way or informal use Recreational value comme Public rights of way going through the site Heritage assets site does not contain or adjoin a Listed Building and site is not within or adjoins a Conservation Area Comments Landscape value ow landscape impact Comments within Settled Valleys landscape character type Land contamination no known issues Comments if entirely within or partly within a Mineral Safeguarding Area or surface coal area Comments May require further site investigation feeting further site investigation or a coal mining risk assessment	Ecological value not located in or adjacent to a Biological Heritage Site, Local Geodiversity Site or Core Area or Stepping Stone areas
Recreational value comme Public rights of way going through the site Heritage assets site does not contain or adjoin a Listed Building and site is not within or adjoins a Conservation Area Lomments within Settled Valleys landscape impact Lomments within Settled Valleys landscape character type Lomments on known issues Comments within or partly within a Mineral Safeguarding Area or surface coal area Comments way require further site investigation Land instability if severe instability issues or entirely or partly within a high risk development area Comments way require further site investigation or a coal mining risk assessment	Comments N/A
Aleritage assets site does not contain or adjoin a Listed Building and site is not within or adjoins a Conservation Area Comments and contamination within Settled Valleys landscape character type Land contamination on known issues Comments May require further site investigation Land instability if severe instability issues or entirely or partly within a high risk development area Comments May require further site investigation or a coal mining risk assessment	Recreational value presence of Public Rights Of Way or informal use
Comments Landscape value Low landscape impact Comments Within Settled Valleys landscape character type Land contamination Land contamination Low landscape impact Land contamination Land contamination Land contamination Land contamination Land instability Land i	Recreational value comme Public rights of way going through the site
Landscape value low landscape impact Comments Within Settled Valleys landscape character type Land contamination no known issues Comments Wineral sterilisation if entirely within or partly within a Mineral Safeguarding Area or surface coal area Comments Land instability if severe instability issues or entirely or partly within a high risk development area Comments Comments Comments May require further site investigation or a coal mining risk assessment Comments Commen	Heritage assets site does not contain or adjoin a Listed Building and site is not within or adjoins a Conservation Area
Within Settled Valleys landscape character type and contamination no known issues Comments Mineral sterilisation if entirely within or partly within a Mineral Safeguarding Area or surface coal area Comments May require further site investigation and instability if severe instability issues or entirely or partly within a high risk development area Comments May require further site investigation or a coal mining risk assessment	Comments
Comments Mineral sterilisation if entirely within or partly within a Mineral Safeguarding Area or surface coal area Comments May require further site investigation Land instability if severe instability issues or entirely or partly within a high risk development area Comments May require further site investigation or a coal mining risk assessment	Landscape value low landscape impact
Mineral sterilisation if entirely within or partly within a Mineral Safeguarding Area or surface coal area Comments May require further site investigation and instability if severe instability issues or entirely or partly within a high risk development area Comments May require further site investigation or a coal mining risk assessment	Comments Within Settled Valleys landscape character type
Mineral sterilisation if entirely within or partly within a Mineral Safeguarding Area or surface coal area Comments May require further site investigation Land instability if severe instability issues or entirely or partly within a high risk development area Comments May require further site investigation or a coal mining risk assessment	Land contamination no known issues
Comments May require further site investigation and instability if severe instability issues or entirely or partly within a high risk development area Comments May require further site investigation or a coal mining risk assessment	Comments
Land instability if severe instability issues or entirely or partly within a high risk development area Comments May require further site investigation or a coal mining risk assessment	Mineral sterilisation if entirely within or partly within a Mineral Safeguarding Area or surface coal area
Comments May require further site investigation or a coal mining risk assessment	Comments May require further site investigation
	Land instability if severe instability issues or entirely or partly within a high risk development area
Proximity to dangerous structures not within any HSE consultation zones	Comments May require further site investigation or a coal mining risk assessment
	Proximity to dangerous structures not within any HSE consultation zones

16 August 2018 Page 26 of 1050

Comments	
Bad neighbo	ur site in residential or retail area
Comments	Residential area, stables, grassland
Constraints	due to utilities no known utilities infrastructure on site
Comments	Presence of utilities structure along the boundary not constraining the development of the site
	ACHIEVABILITY
Extra costs of	f development if some extra costs required
Comments	Coal risk assessment. Access improvements.
Market are	medium value market area (£170/sqm)
Comments	
	CONCLUSION
Availability s	ummary Available now
Justification	The landowner owning 40% of the site (southern field) is willing to make the site available for development. The intentions of the other landowners are unknown, although there has been a planning application to a erect a dwelling house at the north of the site in 2002. 40% of the site is available now.
Suitability su	mmary Suitable in medium to long term
Justification	The access is via two narrow lanes off Burnley Road and will therefore require improvements. The site is situated further than 5.5 km / 3.5 miles from a strategic road. The access to public transport is poor as there is only one bus service with a low frequency, therefore the future residents are likely to rely heavily on private cars to commute and access services. The primary school and park are situated within walking distance, but the secondary school, GP surgery and local centre are only accessible by private car (or public transport). Several public footpaths are passing through the site or follow the site's boundaries, and they would need to be maintained. The southern part of the site is within a Coal Authority high risk development area and therefore a coal risk assessment is required prior to development. The site is not considered to be in a suitable location now and future residents have not a good access to local services or public transport. The site is suitable in the medium term provided that the vehicular access is improved and subject to the results of the coal mining risk assessment.
Viability and	achievability summary Achievable now
Justification	There are some extra costs associated with the development of the site (e.g. access improvements and coal risk assessment), however the site is located within a medium market value area, therefore the development is considered viable.
Conclusion	Developable in the medium to long term (within 6 to 10 years, or after 10 years)
Justification	40% of the site is available now. The site can become suitable in the medium term provided that the access from Hill Side Crescent is improved. A coal risk assessment would be needed prior to development. The development is considered viable. Overall, the site is considered developable in the medium term.
Delivery (nex	t 5 years) 0 Delivery (6 to 10 years) 14 Delivery (11 to 15 years) 0

16 August 2018 Page 27 of 1050



16 August 2018 Page 28 of 1050

Comments 1.3km to Northern Primary School
Access to secondary school no access within 5km (approximately 3 miles)
Comments 6.5km to Fearns College
Access to GP surgery no access within 3km (1.8 miles)
Comments 3.3km to Irwell Medical Centre
Access to a local centre or convenience shop no access within 1.5km (approximately 1 mile)
Comments 2.9km to Bacup Town Centre
Access to a park or play area access within 1.5km (approximately 1 mile)
Comments 430m to park area
Flood risk flood zone 1 or low surface water flood risk
Comments Parts of the site are affected by low risk of surface water flooding
Ecological value adjacent to a SSSI, LNR, Biological Heritage Site, Local Geodiversity Site or Core Area or Stepping Stone areas
Comments Adjacent to a Woodland stepping stone habitat
Recreational value presence of Public Rights Of Way or informal use
Recreational value comme Public footpath going through the site
Heritage assets site does not contain or adjoin a Listed Building and site is not within or adjoins a Conservation Area
Comments
Landscape value medium landscape impact
Comments Site within Enclosed Uplands landscape character type
Land contamination no known issues
Comments
Mineral sterilisation if entirely within or partly within a Mineral Safeguarding Area or surface coal area
Comments May require further site investigation
Land instability if no known issues and situated in a low risk development area
Comments
Proximity to dangerous structures not within any HSE consultation zones
Comments

16 August 2018 Page 29 of 1050

Bad neighbour site in residential or retail area
Comments Farmland, wooded area, reservoir and residential area
Constraints due to utilities presence of utilities infrastructure on site that can affect development
Comments National Grid Electricity Network present on site (tower and line). The electricity pylon has been excluded from the development area.
ACHIEVABILITY
Extra costs of development if some extra costs required
Comments Access improvements. Landscape assessment.
Market are medium value market area (£170/sqm)
Comments
CONCLUSION
Availability summary Available in medium to long term
Justification The intentions of the landowners are unknown therefore the site is not available now, but can become available in the long term.
Suitability summary Suitable in medium to long term
The vehicular access requires improvements. The site is situated further than 5.5km to a strategic road. The bus service is infrequent even if situated at proximity of the site. The future residents will rely heavily on private cars to commute and use local services such as the secondary school, GP surgery and Bacup Town centre. The primary school and play area are situated within the medium range in terms of accessibility. The trees should be maintained on site and the treed area has been excluded from the area available for development. There is a Woodland Stepping Stone Habitat adjacent to the site that should not be negatively affected by the development. The public footpaths present on site and along the site's boundaries should be maintained. The site is situated within the Enclosed Uplands landscape character type, therefore a landscape assessment will be recommended. The site is not currently suitable for development but can become suitable in the medium to long term provided that the constraints identified are adequately addressed.
Viability and achievability summary Achievable now
There are extra costs associated with the development (e.g. access improvements, landscape assessment), however the site is within a medium value market area, therefore the development is considered viable. The development is likely to be achievable in the medium term to long term, as no developer has expressed an interest.
Conclusion Developable in the medium to long term (within 6 to 10 years, or after 10 years)
Justification The site is developable in the long term.
Delivery (next 5 years) 0 Delivery (6 to 10 years) 0 Delivery (11 to 15 years) 62

16 August 2018 Page 30 of 1050

GENERAL INFORMATION

Site Ref SHLAA16074 Most Recent Source SHLAA 2015	Site Gross Area (ha)	1.79
Site Name Land To The Rear Of Highfield, Bacup		Danner D 7
Greenfield versus Brownfield Greenfield Designations None		- Sociate B
Site Location - Urban Area, Countryside or Green Belt Countryside adjoining the urban area		
Current Land Use Grassland and private storage/garden area		
Characteristics of the site reducing the development area None		
Area available for development 1.79 Net Development Area (ha) 1.61 Density 30 dwellings per he	ctare	Crown Copyright. Licence no.: 100023294
Yield calculated 48 Yield proposed by applicant Current planning permission		
AVAILABILITY		
Land ownership multiple ownership		
Comments Private ownership		
Intentions of landowner developer/landowner willing to deliver residential units in the short term (next 5 years)	ars)	
Comments The landowner owning three quarters of the site is willing to release the site for housing in the sh		meeting at Futures Park 01 12 2016)
The ownership of the field to the east is unknown.	iore term (race to race	meeting at ratares rank of 12.2010).
Legal constraints / ownership issues ownership constraints or ransom strip issues that can be resolved in the	medium to long term	
Comments There migh be a ransom strip issue if preferred access is via Meadow Way.		
SUITABILITY		
Topography gradient present but can be mitigated		
Comments		
Vehicular access access requires improvements		
Access off Maden Road poor and would reuaire the felling of mature trees. Access via Meadow W noted that Bankside Lane which is a mandatory access point is narrow and steep.	ay is better but situate	ed in a different ownership. It is to be
Distance to strategic road network greater than 5.5km (approximately 3.5 miles)		
Comments 9.3km to A56/A682 junction		
Access by public transport no bus services within 400m (0.24 miles)		
Comments 580m to bus stop with 5 services		

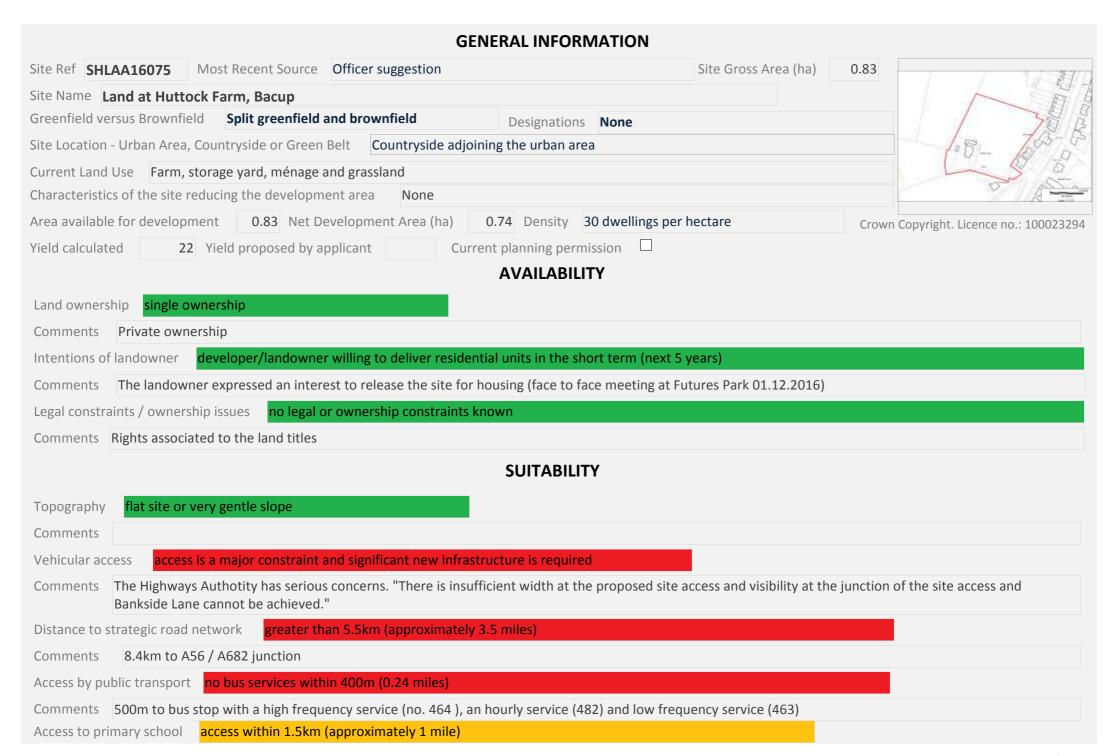
16 August 2018 Page 31 of 1050

Access to primary school access within 1.5km (approximately 1 mile)
Comments 1.3km to Thorn primary School
Access to secondary school access within 5km (approximately 3 miles)
Comments 3.9km to Fearns College
Access to GP surgery access within 1km (0.6 miles)
Comments 820m to Irwell Medical Practice
Access to a local centre or convenience shop access within 500m (0.31 miles)
Comments within 500m to Bacup Town Centre
Access to a park or play area access within 300m (0.18 miles)
Comments Maden Recreational Centre within 300m
Flood risk flood zone 1 or low surface water flood risk
Comments Flood zone 1, no surface water flood risk
Ecological value not located in or adjacent to a Biological Heritage Site, Local Geodiversity Site or Core Area or Stepping Stone areas
Comments N/A
Recreational value no recreational value
Recreational value comme
Heritage assets site does not contain or adjoin a Listed Building and site is not within or adjoins a Conservation Area
Comments
Landscape value low landscape impact
Comments Site within Settled Valleys landscape character type. The landscape assessment undertook in 2015 concludes that part of the site is suitable for development on landscape grounds
Land contamination no known issues
Comments
Mineral sterilisation if entirely within or partly within a Mineral Safeguarding Area or surface coal area
Comments May require further site investigation
Land instability if no known issues and situated in a low risk development area
Comments

16 August 2018 Page 32 of 1050

Proximity to	dangerous structures not within any HSE consultation zones
Comments	
Bad neighbo	ur site in residential or retail area
Comments	Residential properties to the east, grassland areas to the south and west. Golf club to the north and recreational ground further west
Constraints of	due to utilities presence of utilities infrastructure on site that can affect development
Comments	Sewers present on site
	ACHIEVABILITY
Extra costs of	development no extra costs to what is normally required (e.g. planning conditions, affordable housing, planning obligations)
Comments	
Market are	low value market area (£150/sqm)
Comments	
	CONCLUSION
Availability su	ummary Available now
Justification	The landowner is willing to release the site for housing development, therefore the site is currently available.
Suitability sui	mmary Suitable in medium to long term
Justification	There is a slope on the site that will need to be accounted for. The site is situated further than 5.5km / 3.5 miles away from a strategic road. There are no bus stop within 400m, however the closest bus stop is within 600m down a steep hill. The preferred vehicular access would be via Meadow Way but it leads to a field of unknown onwership. Access via Maden Road, would require the felling of mature trees and destruction of a boundary wall. Local services are accessible by walking except the secondary school which can be accessed by public transport. The site is considered suitable in the medium term for housing development.
Viability and	achievability summary Achievable in medium to long term
Justification	No extra costs to what is normally required are associated with the development. The site is in a low value market area but is still considered suitable for development. No developers have expressed an interest in the site, therefore the delivery is likely to be in the medium to long term.
Conclusion	Developable in the medium to long term (within 6 to 10 years, or after 10 years)
Justification	Three quarters of the site are available for development. The remaining quarter is in unknown ownership. The site can become suitable in the medium term provided that the vehicular access issues are appropriately addressed. The development is considered viable as no extra costs have been identified. However the delivery is likely to be in the medium to long term as no developers have come forward. Overall, the site is developable in the medium term.
Delivery (nex	t 5 years) 0 Delivery (6 to 10 years) 48 Delivery (11 to 15 years) 0

16 August 2018 Page 33 of 1050



16 August 2018 Page 34 of 1050

Comments 1.3km to Thorn Primary School
Access to secondary school access within 5km (approximately 3 miles)
Comments 4.1km to Fearns College
Access to GP surgery access within 1km (0.6 miles)
Comments 925m to Irwell Medical Practice
Access to a local centre or convenience shop access within 1.5km (approximately 1 mile)
Comments 600m to Bacup Town Centre
Access to a park or play area access within 1.5km (approximately 1 mile)
Comments within 700m to Maden Recreational Centre
Flood risk flood zone 1 or low surface water flood risk
Comments Flood zone 1, no surface water flood risk
Ecological value not located in or adjacent to a Biological Heritage Site, Local Geodiversity Site or Core Area or Stepping Stone areas
Comments No ecological network
Recreational value no recreational value
Recreational value comme
Heritage assets site does not contain or adjoin a Listed Building and site is not within or adjoins a Conservation Area
Comments
Landscape value low landscape impact
Comments Site within Settled Valleys landscape character type
Land contamination no known issues
Comments
Mineral sterilisation if entirely within or partly within a Mineral Safeguarding Area or surface coal area
Comments May require further site investigation
Land instability if no known issues and situated in a low risk development area
Comments
Proximity to dangerous structures not within any HSE consultation zones

16 August 2018 Page 35 of 1050

Comments
Bad neighbour site in residential or retail area
Comments Grazing land and residential area
Constraints due to utilities no known utilities infrastructure on site
Comments
ACHIEVABILITY
Extra costs of development if some extra costs required
Comments Access improvements.
Market are low value market area (£150/sqm)
Comments
CONCLUSION
Availability summary Available now
Justification The landowner has expressed an interest to release the site for housing, therefore the site is currently available.
Suitability summary Not suitable
The access via the lane off Bankside Lane is narrow and there is a lack of visibility at the entrance. The Highways Authority has serious concerns regarding the access at this site. The site is situated further than 5.5km / 3.5 miles from a strategic road. There are no bus stops within 400m, therefore future residents are likely to rely on private car to commute and reach services. Most local services are situated within the medium range, and the Irwell Medical centre is within the recommended accessibility distances. The site is not considered suitable for housing development due to highways issues.
Viability and achievability summary Achievable now
Justification Extra costs are identified for the development of the site (e.g. access improvement) and the site is within a low value market area, however the site is still considered viable for housing development as it is situated in an attractive area of Bacup. The site can be achieved in the short term.
Conclusion Not developable or not to be included in the SHLAA
Justification The site is not considered suitable for development due to highways issues.
Delivery (next 5 years) 0 Delivery (6 to 10 years) 0 Delivery (11 to 15 years) 0

16 August 2018 Page 36 of 1050

GENERAL INFORMATION

Site Ref SHLAA16077 Most Recent Source Officer suggestion	Site Gross Area (ha)	1.49
Site Name Land south of Huttock Top Farm, Bacup		12.0
Greenfield versus Brownfield Greenfield Designations None		
Site Location - Urban Area, Countryside or Green Belt Countryside adjoining the urban area		
Current Land Use Grassland and private garden, small area of storage for the farm		South Billion
Characteristics of the site reducing the development area None		Carlotte A. C.
Area available for development 1.49 Net Development Area (ha) 1.34 Density 30 dwellings (per hectare	Crown Copyright. Licence no.: 100023294
Yield calculated 40 Yield proposed by applicant Current planning permission		
AVAILABILITY		
Land ownership multiple ownership		
Comments Private ownership (1 land title with 2 owners)		
Intentions of landowner intentions unknown or not willing to release the site		
Comments The intentions of the landowners are unknown.		
Legal constraints / ownership issues no legal or ownership constraints known		
Comments		
SUITABILITY		
Topography gradient present but can be mitigated		
Comments		
Vehicular access a major constraint and significant new infrastructure is required		
The Highways Authority has serious concerns. "The existing layout on Bankside Lane is broad acceptable under the current standards. The land to the west of Bankside Lane is at a higher there are buildings on both sides of Bankside Lane at several points which abut the road wit widths are sub-standard along most sections. There is little opportunity for improvement whighway. () Therefore any development land allocated off Bankside Lane should provide a secondar The topography of the land presents difficulty in providing a suitable route and within the late The Highway Authority has serious concerns about these sites and the ability to provide a separate permeability for traffic distribution in accordance with Manual for Streets."	er level than the road which r th no footway provision. Wh vorks to the current road layout ry vehicle access point onto t and that is proposed for alloo	results in high retaining structures and lere there is footway provision, the out within the extents of the adopted the highway network. cation it appears unlikely.

16 August 2018 Page 37 of 1050



16 August 2018 Page 38 of 1050

Mineral sterilisation if entirely within or partly within a Mineral Safeguarding Area or surface coal area
Comments May require further site investigation
Land instability if no known issues and situated in a low risk development area
Comments
Proximity to dangerous structures not within any HSE consultation zones
Comments
Bad neighbour site in residential or retail area
Comments Farmland and residential area
Constraints due to utilities no known utilities infrastructure on site
Comments
ACHIEVABILITY
Extra costs of development if some extra costs required
Comments Land engineering due to the strong slope gradient. Access improvements.
Market are low value market area (£150/sqm)
Comments
CONCLUSION
Availability summary Available in medium to long term
Justification The intentions of the landowners are unknown.
Suitability summary Not suitable
There is a strong slope gradient but it does not preclude development. The access is via a narrow lane and the Highway Authorty has expressed serious concerns regarding the ability to provide safe and suitable access. The site is situated further than 5.5 km / 3.5 miles away from a strategic road. The nearer bus stop is situated 600m way via a steep lane. The residents are likely to rely on private cars to commute and access local services. Indeed, local services are situated in the medium range in terms of accessibility. The site is adjoining a Coal Authority high risk development area, but no coal risk assessment will be required. The site is not considered suitable for residnetial development due to highways issues.
Viability and achievability summary Achievable now
There are extra costs associated with the development of the site (e.g. land engineering and access improvements) and the site is within a low market value area, however, the development is still considered viable. The development can be achieved in the short term.

16 August 2018 Page 39 of 1050

The site can become available in the future subject to the intentions of the landowners, however the site is not considered suitable to development due to highways concerns raised by the Highways Authority.

Delivery (next 5 years)

O Delivery (6 to 10 years)

O Delivery (11 to 15 years)

16 August 2018 Page 40 of 1050

GENERAL INFORMATION

Site Ref SHLAA16081 Most Recent Source Call for Sites 2016 (CFDS05) Site Gross Area (ha)	1.45
Site Name Land off Moorlands Terrace, Bacup	1-2 - 10
Greenfield versus Brownfield Greenfield Designations Greenlands	
Site Location - Urban Area, Countryside or Green Belt Urban Boundary	
Current Land Use Field used for horse -related activities and stables	0000
Characteristics of the site reducing the development area	
Area available for development 1.36 Net Development Area (ha) 1.22 Density 30 dwellings per hectare	Crown Copyright. Licence no.: 100023294
Yield calculated 37 Yield proposed by applicant Current planning permission	
AVAILABILITY	
Land ownership single ownership	
Comments Private family ownership	
Intentions of landowner developer/landowner willing to deliver residential units in the short term (next 5 years)	
Comments The landowners expressed an interest to release the land for housing development.	
Legal constraints / ownership issues no legal or ownership constraints known	
Comments	
SUITABILITY	
Topography flat site or very gentle slope	
Comments	
Vehicular access good access or adjacent to road	
Comments Access from Pine Street or Lane End Road	
Distance to strategic road network greater than 5.5km (approximately 3.5 miles)	
Comments More than 5.5 km / 3.5 miles to A56 / A682 junction	
Access by public transport high frequency bus service (half hourly or more frequent) within 400m (0.24 miles)	
Comments 240m to bus stop on Rochdale Road with high quality bus service	
Access to primary school access within 500m (0.31 miles)	

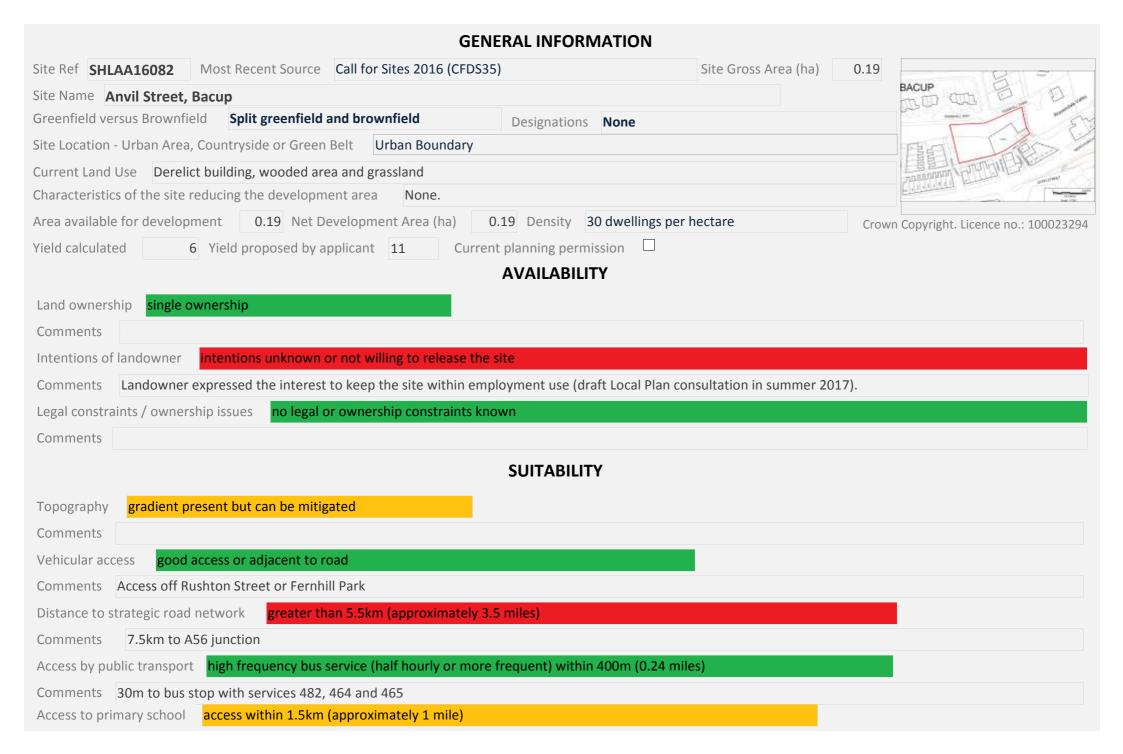
16 August 2018 Page 41 of 1050

Comments 150m to Bacup St Saviour's Community Primary School
Access to secondary school access within 5km (approximately 3 miles)
Comments 2.7km to Fearns College
Access to GP surgery access within 1km (0.6 miles)
Comments Irwell Medical Practice - 550m
Access to a local centre or convenience shop access within 1.5km (approximately 1 mile)
Comments 670m to Bacup Town Centre
Access to a park or play area access within 1.5km (approximately 1 mile)
Comments 600m to Stubbylee Park
Flood risk flood zone 1 or low surface water flood risk
Comments A small part to the east of the site is affected by low surface water flooding
Ecological value adjacent to a SSSI, LNR, Biological Heritage Site, Local Geodiversity Site or Core Area or Stepping Stone areas
Comments Adjacent to grassland and wetland and heath stepping stone area
Recreational value presence of Public Rights Of Way or informal use
Recreational value comme Public footpath along the western boundary of the site
Heritage assets site contains or adjoins a Listed Building
Comments Lane Ends Lane Farmhouse is a Listed Building grade II situated within 50m on the other side of the Lane End Road
Landscape value low landscape impact
Comments The site is within the Industrial Age landscape character type. The site specific landscape assessment concluded that the site is suitable for development with mitigation.
Land contamination no known issues
Comments
Mineral sterilisation not within a Mineral Safeguarding Area or surface coal area
Comments
Land instability if no known issues and situated in a low risk development area
Comments
Proximity to dangerous structures not within any HSE consultation zones

16 August 2018 Page 42 of 1050

Comments
Bad neighbour site in residential or retail area
Comments Residential properties to the north and east, primary school to the south and vacant land to the west
Constraints due to utilities presence of utilities infrastructure on site that can affect development
Comments Sewers present on site
ACHIEVABILITY
extra costs of development if some extra costs required
Comments Ecological and landscape mitigation. Heritage assessment.
Market are low value market area (£150/sqm)
Comments
CONCLUSION
Availability summary Available now
ustification The landowners have expressed their interest to develop the site for residential use.
Suitability summary Suitable now
The site is situated further than 5.5 km /3.5 miles from a strategic road. However, the site has reasonable access to a high quality bus route. Local services are accessible within walking distance, except the secondary school which can be accessed via public transport. The site adjoins a grassland and wetland and heath Stepping Stone area as defined on the Lancashire Ecological Network map, therefore appropriate mitigation is required so that this habitat is not disturbed or damaged. The public right of way along the western boundary should be retained. A heritage assessment is recommended as the Land End Lane Farm house which is a Listed Building grade II is situated within 50m from the site. The landscape assessment recommends appropriate landscape mitigation especially along the south and western boundaries. Some utilities are buried underground, which can constraints the layout of the development. The site is considered suitable for development in the short term if the issues identified have been adequately addressed.
/iability and achievability summary Achievable now
ustification There are some extra costs associated with the development (e.g. heritage assessment, ecological mitigation) and the site is within a low value market area, however it is considered that a housing development is viable on site. The site is considered achievable in the short term.
Conclusion Deliverable in the next 5 years
ustification The site is available now, and is considered suitable, viable and achievable in the short term for a housing development.
Delivery (next 5 years) 37 Delivery (6 to 10 years) 0 Delivery (11 to 15 years) 0

16 August 2018 Page 43 of 1050



16 August 2018 Page 44 of 1050

Comments 2 schools within 700m
Access to secondary school access within 5km (approximately 3 miles)
Comments 1.6km
Access to GP surgery access within 3km (1.8 miles)
Comments 1.1km
Access to a local centre or convenience shop access within 500m (0.31 miles)
Comments 415m to "Best" convenience store
Access to a park or play area access within 1.5km (approximately 1 mile)
Comments 370m to Stubbylee Park
Flood risk flood zone 1 or low surface water flood risk
Comments
Ecological value not located in or adjacent to a Biological Heritage Site, Local Geodiversity Site or Core Area or Stepping Stone areas
Comments
Recreational value no recreational value
Recreational value comme Footpath along the eastern boundary
Heritage assets site does not contain or adjoin a Listed Building and site is not within or adjoins a Conservation Area
Comments 45m to curtilage of Rockcliffe House LB
Landscape value low landscape impact
Comments Settled valleys landscape character type
Land contamination potential contamination issues or known issues but capable of remediation
Comments
Mineral sterilisation not within a Mineral Safeguarding Area or surface coal area
Comments
Land instability if no known issues and situated in a low risk development area
Comments
Proximity to dangerous structures not within any HSE consultation zones
Comments

16 August 2018 Page 45 of 1050

Bad neighbour site in residential or retail area	
Comments Surrounded by residential properties and a wooded area to the west	
Constraints due to utilities presence of utilities infrastructure on site that can affect development	
Comments Sewers on site	
ACHIEVABILITY	
Extra costs of development if some extra costs required	
Comments Demolition costs and land contamination assessment.	
Market are low value market area (£150/sqm)	
Comments	
CONCLUSION	
Availability summary Not available	
Justification Part of the site had planning permission for demolition of the building and erection of 11 dwellings (2006/0533; 2010/0557). Howver, the landowner expressed an interest to keep the site within employment use, therefore the site is not available for residential use.	
Suitability summary Suitable now	
Justification The site is situated more than 5.5km away from the strategic road network. There are potential contamination issues that will need to be adequately addressed. There are sewers on the site that can constrain the development on site. Despite those constraints, the site is considered suitable for a housing development.	
Viability and achievability summary Achievable in medium to long term	
The site has had an history of planning permissions that were not delivered (2006/0533; 2010/0557). Therefore the deliverability of the site is questioned. The latest planning permission has now expired and it is unlikely that the houses will be delievred in the short term despite renewed interest from the landowner/developer via a call for sites submission.	
Conclusion Not developable or not to be included in the SHLAA	
Justification The site is not available for residential use as the landowner expressed an interest to maintain employment use on site.	
Delivery (next 5 years) 0 Delivery (6 to 10 years) 0 Delivery (11 to 15 years) 0	

16 August 2018 Page 46 of 1050

GENERAL INFORMATION

Site Ref SHLAA16083 Most Recent Source SHLAA 2015	Site Gross Area (ha)	0.58
Site Name Off Fernhill Drive, Stacksteads		
Greenfield versus Brownfield Split greenfield and brownfield Designations None		BACUP
Site Location - Urban Area, Countryside or Green Belt		
Current Land Use Wooded area and garage colonies with an access road		
Characteristics of the site reducing the development area Wooded area		
Area available for development 0.15 Net Development Area (ha) 0.15 Density 30 dwellings pe	er hectare	Crown Copyright. Licence no.: 100023294
Yield calculated 5 Yield proposed by applicant Current planning permission		
AVAILABILITY		
Land ownership multiple ownership		
Comments Small part in private ownership (to the east), large part in public ownership.		
Intentions of landowner developer/landowner willing to deliver residential units in the short term (next	5 years)	
Comments The part of the site in public ownership is available for development. The private landowner	does not wish to release th	ne land for development.
Legal constraints / ownership issues no legal or ownership constraints known		
Comments Tree Planting Licence		
SUITABILITY		
Topography gradient present but can be mitigated		
Comments		
Vehicular access good access or adjacent to road		
Comments Access off Fernhill Drive. It is a steep 2 sides road but cars often park on one side of the road		
Distance to strategic road network greater than 5.5km (approximately 3.5 miles)		
Comments 7.1 km to A56 / A682 junction		
Access by public transport high frequency bus service (half hourly or more frequent) within 400m (0.24 m	niles)	
Comments 170m to bus stop for 5 services (244, 465, 464, 482 and 8)		
Access to primary school access within 1.5km (approximately 1 mile)		

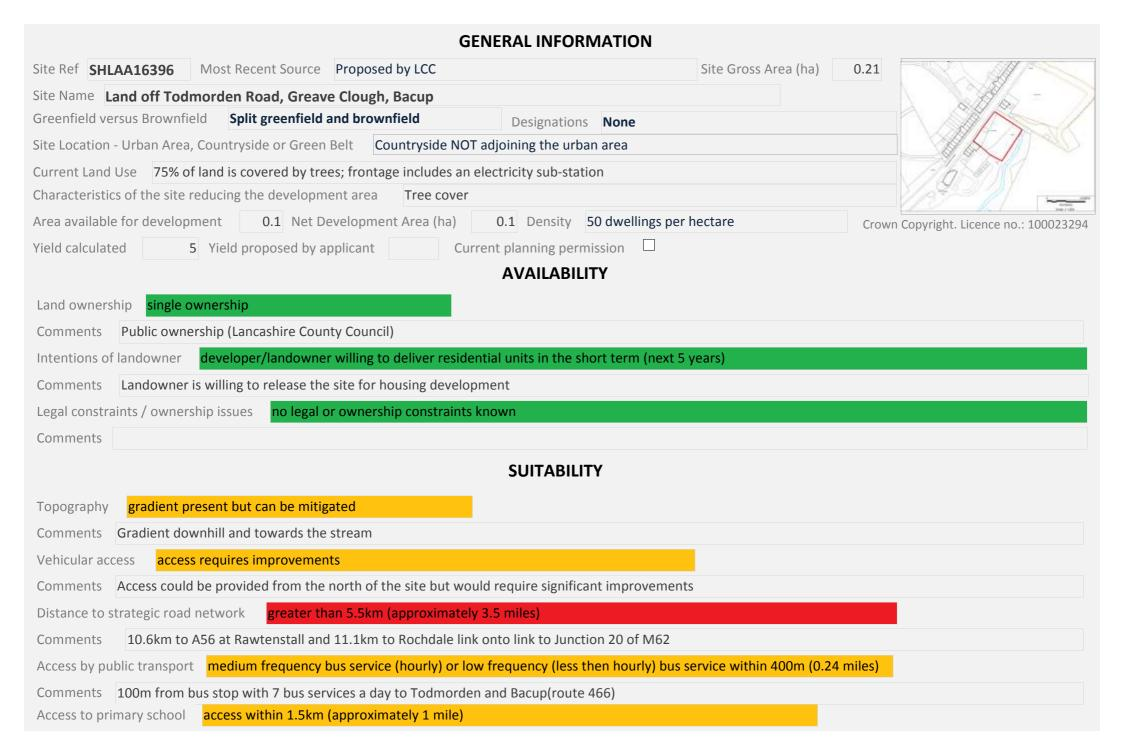
16 August 2018 Page 47 of 1050

Comments 800m to St Joseph's Primary School
Access to secondary school access within 5km (approximately 3 miles)
Comments 1.8km to Fearns College and 2.3km to Bacup and Rawtenstall Primary School
Access to GP surgery access within 3km (1.8 miles)
Comments 1.8km to Irwell Medical Practice and 2.7km to Waterfoot Health centre
Access to a local centre or convenience shop access within 500m (0.31 miles)
Comments 250m to "Best" convenience store on Newchurch Road
Access to a park or play area access within 1.5km (approximately 1 mile)
Comments 520m to amenity green space off Brunswick terrace and 800m to Stubbylee Park
Flood risk flood zone 1 or low surface water flood risk
Comments Flood zone 1 and no risk of surface water flood risk on site, however Fernhille Drive is at risk of low surface water flood risk as the properties along Newchurch Street further south outside the site boundary
Ecological value not located in or adjacent to a Biological Heritage Site, Local Geodiversity Site or Core Area or Stepping Stone areas
Comments Grassland corridor
Recreational value presence of Public Rights Of Way or informal use
Recreational value comme Informal recreational use
Heritage assets site does not contain or adjoin a Listed Building and site is not within or adjoins a Conservation Area
Comments Rockcliffe House and stables within 120m
Landscape value low landscape impact
Comments Suburban landscape character type
Land contamination no known issues
Comments
Mineral sterilisation not within a Mineral Safeguarding Area or surface coal area
Comments
Land instability if no known issues and situated in a low risk development area
Comments
Proximity to dangerous structures not within any HSE consultation zones

16 August 2018 Page 48 of 1050

Comments		
Bad neighbo	our site in resid	lential or retail area
Comments	Surrounded by	residential properties and wooded areas
Constraints	due to utilities	presence of utilities infrastructure on site that can affect development
Comments	Presence of sev	vers on site
		ACHIEVABILITY
Extra costs of	f development	no extra costs to what is normally required (e.g. planning conditions, affordable housing, planning obligations)
Comments	No extra costs id	dentified.
Market are	low value mark	et area (£150/sqm)
Comments		
		CONCLUSION
Availability sı	ummary Ava	ilable now
Justification	•	the site is within private ownership and the intentions of the landowner are unknown. However, a large part of the site is within public ownership for the development in the short term.
Suitability su	ımmary <mark>Suita</mark> b	ole now
Justification	miles away fro amenity green Medical Praction	e gradient on the site, however it is not considered to be a significant constraint for development. The site is situated further than 5.5 km /3.5 m a strategic road. However, it has good access to public transport and local services such as a convenience store, a primary school and an space. Other local services are not accessible within walking distances but can be accessed by public transport (e.g. secondary school, Irwell ce). The site is informally used for recreational use, however there are amenity green spaces accessible within walking distance. The site is table for housing development.
Viability and	achievability sur	mmary Achievable now
Justification		have been identified for the development of the site for residential use, so although the site is situated in a low market value area, it is ble. The development is considered achievable in the short term.
Conclusion	Deliverable in t	ne next 5 years
Justification	The site is cons short term.	idered available now (large portion of the site in public ownership), suitable (not significant constraints identified), viable and achievable in the
Delivery (nex	xt 5 years)	5 Delivery (6 to 10 years) 0 Delivery (11 to 15 years) 0

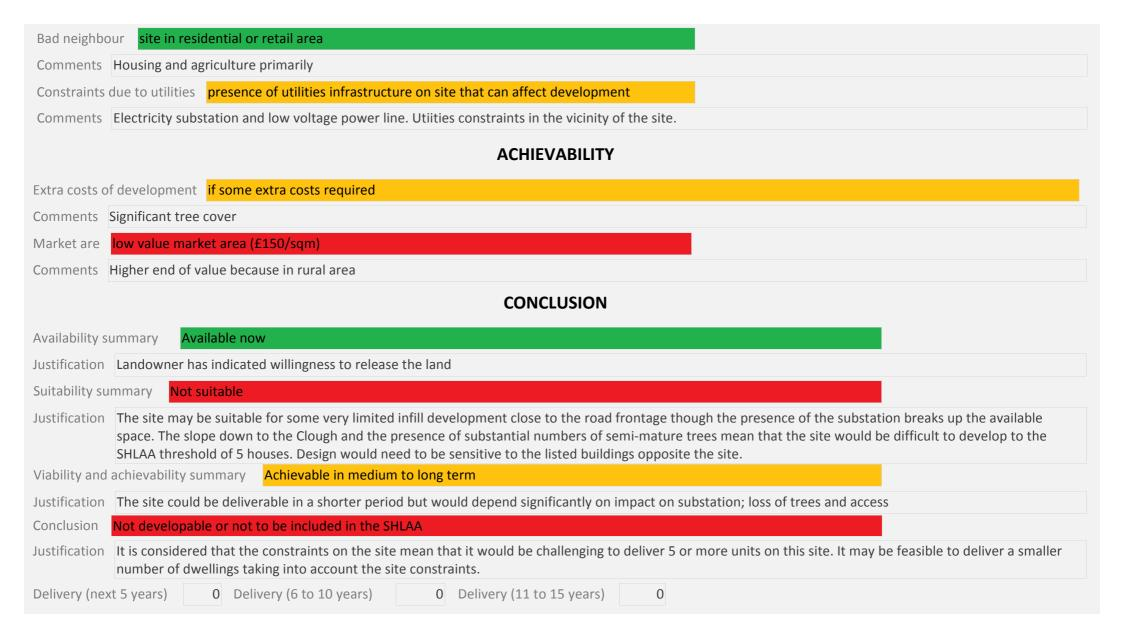
16 August 2018 Page 49 of 1050



16 August 2018 Page 50 of 1050

Comments 565m to Sharneyford Primary School
Access to secondary school access within 5km (approximately 3 miles)
Comments 4755m to Fearns Community Sports College
Access to GP surgery access within 3km (1.8 miles)
Comments 1520m to nearest GP
Access to a local centre or convenience shop access within 1.5km (approximately 1 mile)
Comments 1.4km to Bacup town centre shops
Access to a park or play area access within 300m (0.18 miles)
Comments Adjacent
Flood risk less than 50% in flood zone 2 or affected by medium surface water flood risk
Comments Flood Level 2/3 along Greave Clough; Surface Water 1 in 1000 year flooding along top of site down to stream
Ecological value not located in or adjacent to a Biological Heritage Site, Local Geodiversity Site or Core Area or Stepping Stone areas
Comments In greater than 5km corridor for Grassland
Recreational value presence of Public Rights Of Way or informal use
Recreational value comme Public Footpath 408 along northern boundary
Heritage assets site within or adjoins a Conservation Area
Comments 142/144 and 156/158 Todmorden Road immediately opposite the land are listed Grade 2 so development would affect the setting
Landscape value low landscape impact
Comments Suburban
Land contamination potential contamination issues or known issues but capable of remediation
Comments 1x SPC
Mineral sterilisation if entirely within or partly within a Mineral Safeguarding Area or surface coal area
Comments May require further site investigation
Land instability if severe instability issues or entirely or partly within a high risk development area
Comments May require further site investigation or a coal mining risk assessment
Proximity to dangerous structures not within any HSE consultation zones
Comments

16 August 2018 Page 51 of 1050



16 August 2018 Page 52 of 1050

GENERAL INFORMATION

Site Ref SHLAA16403 Most Recent Source Call for Sites 2016 Site Gross Area (ha) 2.24
Site Name Red Well, Bacup
Greenfield versus Brownfield Greenfield Designations None
Site Location - Urban Area, Countryside or Green Belt Countryside adjoining the urban area
Current Land Use Grazing land
Characteristics of the site reducing the development area Trees along the southern border and one individual TPO (0.17ha)
Area available for development 2.07 Net Development Area (ha) 1.55 Density 30 dwellings per hectare Crown Copyright. Licence no.: 100023294
Yield calculated 46 Yield proposed by applicant Current planning permission
AVAILABILITY
Land ownership single ownership
Comments Private ownership
Intentions of landowner developer/landowner willing to deliver residential units in the short term (next 5 years)
Comments The landowner submitted a call for sites in 2017, stating that the site is immediately available (CFDS97).
Legal constraints / ownership issues no legal or ownership constraints known
Comments
SUITABILITY
Topography gradient present but can be mitigated
Comments
Vehicular access access is a major constraint and significant new infrastructure is required
Comments Access via Todmorden Old Road is poor as it is a narrow steep lane
Distance to strategic road network greater than 5.5km (approximately 3.5 miles)
Comments Approximately 9.8km/ 6miles to A56/A682 junctin
Access by public transport medium frequency bus service (hourly) or low frequency (less then hourly) bus service within 400m (0.24 miles)
Comments 390m to bus stop on Todmorden Road with an 7 services a day to Todmorden
Access to primary school access within 500m (0.31 miles)

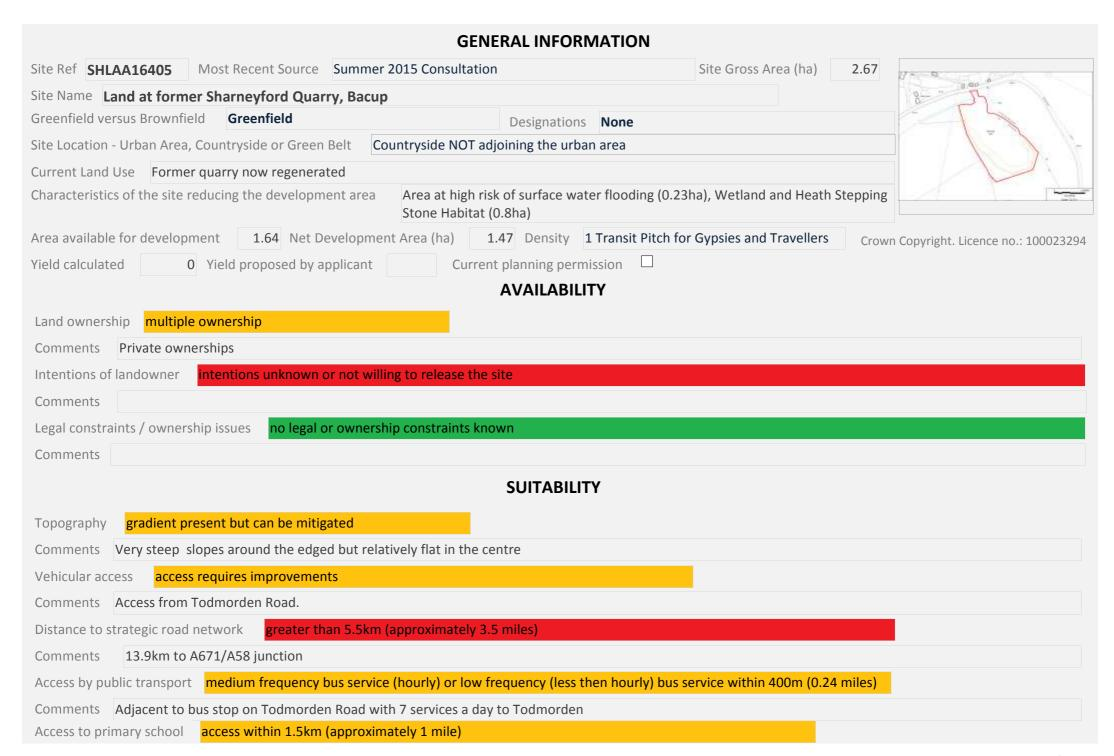
16 August 2018 Page 53 of 1050

Comments 480m to Bacup Thorn primary School via footpath
Access to secondary school access within 5km (approximately 3 miles)
Comments 4.3km / 2.6 miles to Fearns College
Access to GP surgery access within 1km (0.6 miles)
Comments 1km to Irwell medical practice
Access to a local centre or convenience shop access within 1.5km (approximately 1 mile)
Comments 800m to Bacup District Centre
Access to a park or play area access within 1.5km (approximately 1 mile)
Comments 455m to Cricket Ground and 810m to Football Ground
Flood risk flood zone 1 or low surface water flood risk
Comments Todmorden Old Road is at high risk of surface water flooding
Ecological value not located in or adjacent to a Biological Heritage Site, Local Geodiversity Site or Core Area or Stepping Stone areas
Comments
Recreational value presence of Public Rights Of Way or informal use
Recreational value comme Public right of way along the western and northern boundaries of the site
Heritage assets site contains or adjoins a Listed Building
Comments The site adjoins the Pinfold which is a listed structure grade II. Other listed buildings are situated to the south and south east.
Landscape value medium landscape impact
Comments One third in Settled Valleys and two thirds in Moorland Fringe
Land contamination no known issues
Comments
Mineral sterilisation if entirely within or partly within a Mineral Safeguarding Area or surface coal area
Comments May require further site investigation
Land instability if severe instability issues or entirely or partly within a high risk development area
Comments May require further site investigation or a coal mining risk assessment
Proximity to dangerous structures not within any HSE consultation zones
Comments

16 August 2018 Page 54 of 1050

Bad neighbo	ur site in residential or retail area
Comments	
Constraints	due to utilities no known utilities infrastructure on site
Comments	
	ACHIEVABILITY
Extra costs of	f development if some extra costs required
Comments	Improved or new vehicular access. Heritage Impact assessment. Landscape impact assessment. Coal Mining Risk Assessment.
Market are	low value market area (£150/sqm)
Comments	Attractive area of bacup
	CONCLUSION
Availability su	ummary Available now
Justification	The landowner has brought the site forward for residential development (Call for Sites 2016, ref CFDS97) and stated that the site is immediately available.
Suitability su	mmary Suitable in medium to long term
Justification	There is a slope on the site however it does not preclude development. The current vehicular access is poor as it is via Todmorden Old Road which is a narrow and steep site. The access should be improved or another access created. Future residents will be able to access an hourly bus service (via a steep lane) and some local services are situated within walking distances (e.g. primary school, local centre and cricket ground). The public right of way along the site's boundaries should be maintained and a landscape impact assessment is recommended due to the fact that two thirds of the site are in the Moorland Fringe character type. The site adjoins Pinfold which is a listed structure of grade II, therefore a heritage impact assessment will be required. The site is situated within the Coal Authority high risk development area therefore a Coal Mining Risk Assessment is needed. It seems that coal is situated in proximity to the surface so extraction prior to development might be a consideration. The site can become suitable in the future if the constraints identified can be addressed and mitigated.
Viability and	achievability summary Achievable in medium to long term
Justification	The site is within a low value market area and extra costs have been identified for the development of the site. The development might be marginally viable. The landowner is willing to develop the site, however no developer has expressed an interest, therefore the deliverability is liekly to be within the medium term.
Conclusion	Developable in the medium to long term (within 6 to 10 years, or after 10 years)
Justification	The site is available now and can become suitable in the future provided that the constraints identified are adequately addressed (e.g. vehicular access, site within the settings of a listed building, important landscape value, high risk development area in terms of mining legacy and presence of coal at the surface). The development can be marginally viable and the deliverability is likely to be within the long term.
Delivery (nex	t 5 years) 0 Delivery (6 to 10 years) 0 Delivery (11 to 15 years) 46

16 August 2018 Page 55 of 1050



16 August 2018 Page 56 of 1050

Comments 700m to Sharneyford Primary School
Access to secondary school no access within 5km (approximately 3 miles)
Comments Approximately 6km to Fearns College
Access to GP surgery access within 3km (1.8 miles)
Comments Within 3km to Irwell Medical Practice
Access to a local centre or convenience shop no access within 1.5km (approximately 1 mile)
Comments 2.4km to Bacup Town centre
Access to a park or play area access within 1.5km (approximately 1 mile)
Comments 1.1km to Sharneyford playground
Flood risk more than 50% in flood zone 2 or affected by medium surface water flood risk, or more than 10% in flood zone 3 or affected by high surface water flood risk
Comments
Ecological value located in a Biological Heritage Site, Local Geodiversity Site or Core Area or Stepping Stone areas
Comments Small part of the site in the southern section is within the Wetland and Heath Stepping Stone Habitat.
Recreational value no recreational value
Recreational value comme
Heritage assets site contains or adjoins a Listed Building
Comments Toll House, 278 Todmorden Road is a listed building situated on the other of Todmorden Road
Landscape value medium landscape impact
Comments Site within Moorland Fringe landscape character type. The site can be hidden by the steep slopes along the edge of the site.
Land contamination no known issues
Comments
Mineral sterilisation if entirely within or partly within a Mineral Safeguarding Area or surface coal area
Comments May require further site investigation
Land instability if no known issues and situated in a low risk development area
Comments
Proximity to dangerous structures not within any HSE consultation zones

16 August 2018 Page 57 of 1050

Comments		
Bad neighbo	our site in residential or retail area	
Comments	Isolated site with few residential properties in the vicinity	
Constraints	due to utilities no known utilities infrastructure on site	
Comments		
	ACHIEVABILITY	
Extra costs o	f development if some extra costs required	
	Vehicular access improvement, especially if the site is for a Gypsies and Travellers transit pitch, the access should have enough space for caravans with trailers to entre and exit the site. Flood risk mitigation. Ecological Impact Assessment.	
Market are	low value market area (£150/sqm)	
Comments		
CONCLUSION		
Availability o		
Availability S	ummary Available in medium to long term	
	The intentions of the landowners are unknown. The site can become available in the long term.	
	The intentions of the landowners are unknown. The site can become available in the long term.	
Justification Suitability su	The intentions of the landowners are unknown. The site can become available in the long term.	
Justification Suitability su Justification	The intentions of the landowners are unknown. The site can become available in the long term. Mot suitable The site is relatively isolated and far from local services. Part of the site is at high risk of surface water flooding and would require appropriate mitigation. The southern section of the site has important ecological value as it is indetified as a Wetland and Heath Stepping Stone Habitat. An Ecological Impact Assessment will be required. There is a listed building on the other side of Todmorden Road, therefore the devellopment should not have anegative impact on the settings of the propertie. Tree screening may be act as a good buffer between the transit pitch and the listed property. The site is relatively isolated from services. The	
Justification Suitability su Justification Viability and	The intentions of the landowners are unknown. The site can become available in the long term. Not suitable The site is relatively isolated and far from local services. Part of the site is at high risk of surface water flooding and would require appropriate mitigation. The southern section of the site has important ecological value as it is indetified as a Wetland and Heath Stepping Stone Habitat. An Ecological Impact Assessment will be required. There is a listed building on the other side of Todmorden Road, therefore the devellopment should not have anegative impact on the settings of the propertie. Tree screening may be act as a good buffer between the transit pitch and the listed property. The site is relatively isolated from services. The site is not suitable for a permanent residnetial scheme but it can be suitable for a transit site for Gypsies and Travellers.	
Justification Suitability su Justification Viability and Justification	The intentions of the landowners are unknown. The site can become available in the long term. Mot suitable The site is relatively isolated and far from local services. Part of the site is at high risk of surface water flooding and would require appropriate mitigation. The southern section of the site has important ecological value as it is indetified as a Wetland and Heath Stepping Stone Habitat. An Ecological Impact Assessment will be required. There is a listed building on the other side of Todmorden Road, therefore the devellopment should not have anegative impact on the settings of the propertie. Tree screening may be act as a good buffer between the transit pitch and the listed property. The site is relatively isolated from services. The site is not suitable for a permanent residnetial scheme but it can be suitable for a transit site for Gypsies and Travellers. achievability summary Achievable in medium to long term Extra costs have been identified for the development of the site (e.g. vehicular access improvements, flood risk mitigation, ecological impact assessment) and	
Justification Suitability su Justification Viability and Justification Conclusion	The intentions of the landowners are unknown. The site can become available in the long term. Mot suitable The site is relatively isolated and far from local services. Part of the site is at high risk of surface water flooding and would require appropriate mitigation. The southern section of the site has important ecological value as it is indetified as a Wetland and Heath Stepping Stone Habitat. An Ecological Impact Assessment will be required. There is a listed building on the other side of Todmorden Road, therefore the devellopment should not have anegative impact on the settings of the propertie. Tree screening may be act as a good buffer between the transit pitch and the listed property. The site is relatively isolated from services. The site is not suitable for a permanent residnetial scheme but it can be suitable for a transit site for Gypsies and Travellers. achievability summary Achievable in medium to long term Extra costs have been identified for the development of the site (e.g. vehicular access improvements, flood risk mitigation, ecological impact assessment) and the site is within a low value market area. The development is considered marginally viable and achievable in the medium to long term.	

16 August 2018 Page 58 of 1050

GENERAL INFORMATION

Site Ref SHLAA16409 Most Recent Source Planning Officer Site Gross Area (ha) 4.59		
Site Name Land to south of Weir Bottom Farm, Weir		
Greenfield versus Brownfield Greenfield Designations None		
Site Location - Urban Area, Countryside or Green Belt Countryside adjoining the urban area		
Current Land Use Horse riding school, grassland and farm buildings, access road to Scar End Farm		
Characteristics of the site reducing the development area Areas at high risk of surface water flooding (0.19 ha)		
Area available for development 4.4 Net Development Area (ha) 3.3 Density 30 dwellings per hectare Crown Copyright. Licence no.: 100023294		
Yield calculated 99 Yield proposed by applicant Current planning permission		
AVAILABILITY		
Land ownership multiple ownership		
Comments Private ownership and ownerhsip unknown (not registered in the Land Registry)		
Intentions of landowner intentions unknown or not willing to release the site		
Comments A landonwer owning 0.22 ha expressed the willingness to develp the site for residential use (Call for sites). The intentions of the other landowners are unknown.		
Legal constraints / ownership issues no legal or ownership constraints known		
Comments		
SUITABILITY		
Topography gradient present but can be mitigated		
Comments		
Vehicular access access requires improvements		
Comments Potential access via track to Scar End Farm but would require imrpovements		
Distance to strategic road network greater than 5.5km (approximately 3.5 miles)		
Comments 11km to A56 /A682 junction		
Access by public transport medium frequency bus service (hourly) or low frequency (less then hourly) bus service within 400m (0.24 miles)		
Comments Adjacent to bus stop with an hourly service		
Access to primary school access within 1.5km (approximately 1 mile)		

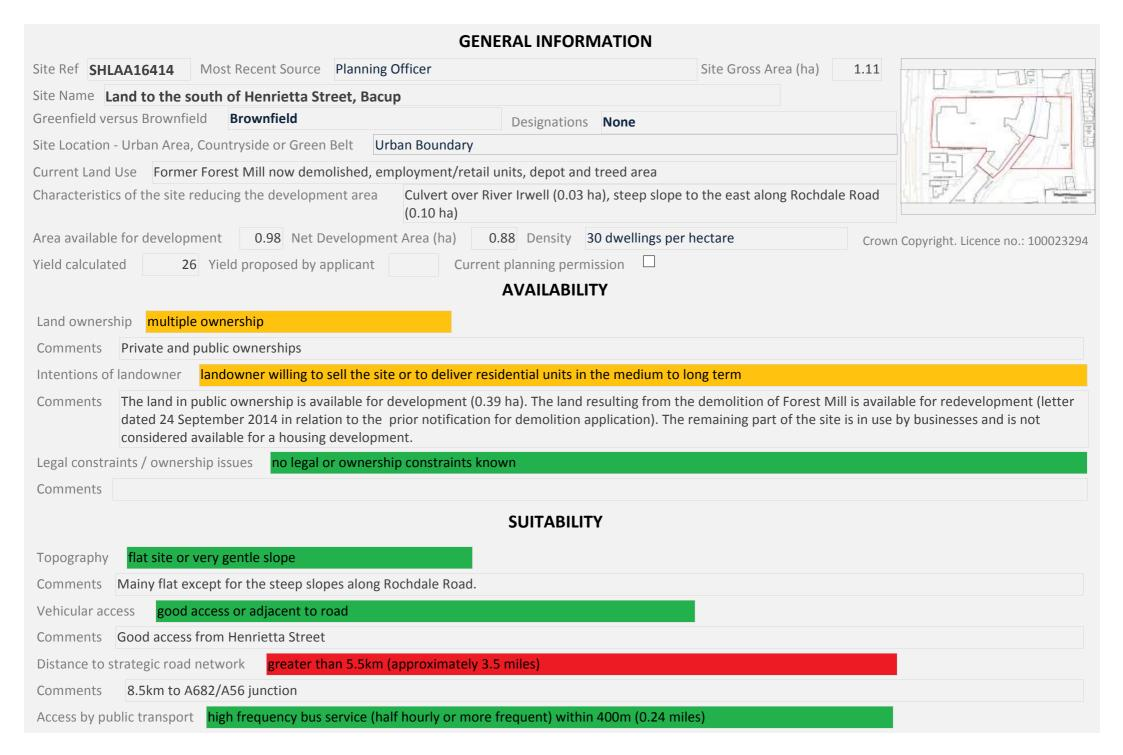
16 August 2018 Page 59 of 1050

Comments 515m to Northern Primary School
Access to secondary school no access within 5km (approximately 3 miles)
Comments 5.6km to Fearns College
Access to GP surgery access within 3km (1.8 miles)
Comments 2.5km to Irwell Medical Practice
Access to a local centre or convenience shop no access within 1.5km (approximately 1 mile)
Comments 2.1km to Bacup town centre (Weir village shop advertised for sale)
Access to a park or play area access within 1.5km (approximately 1 mile)
Comments 310m to play area off Wesley Terrace
Flood risk less than 50% in flood zone 2 or affected by medium surface water flood risk
Comments Less than 10% of the site at high risk of surface water flooding and less than 10% at medium risk of surface water flooding.
Ecological value not located in or adjacent to a Biological Heritage Site, Local Geodiversity Site or Core Area or Stepping Stone areas
Comments Grassland and Woodland ecological corridor. Site adjoins TPO area situated to the south of the site.
Recreational value no recreational value
Recreational value comme
Heritage assets site does not contain or adjoin a Listed Building and site is not within or adjoins a Conservation Area
Comments Dog Pits Farmhouse in the vicinity but not directly adjoining the site
Landscape value low landscape impact
Comments Site within Setlled Valley landscape character type
Land contamination no known issues
Comments
Mineral sterilisation if entirely within or partly within a Mineral Safeguarding Area or surface coal area
Comments May require further site investigation
Land instability if severe instability issues or entirely or partly within a high risk development area
Comments May require further site investigation or a coal mining risk assessment
Proximity to dangerous structures not within any HSE consultation zones
Comments

16 August 2018 Page 60 of 1050

Bad neighbou	ur site in residential or retail area
Comments	Residential properties, horse riding school amd farm buildings
Constraints d	lue to utilities presence of utilities infrastructure on site that can affect development
Comments	Waste water infrastucture going through the site that can affect the layou of the development
	ACHIEVABILITY
Extra costs of	development if some extra costs required
Comments V	Pehicular access improvements, flood risk assessment, coal mining risk assessment
Market are	medium value market area (£170/sqm)
Comments A	Attractive area
	CONCLUSION
Availability su	mmary Available in medium to long term
	The intentions of the landowners are unknown (except for the landowner owning 0.22ha who is willing to develop the site for housing). The whole site is not currently available but can become available in the long term.
Suitability sun	nmary Suitable in medium to long term
	The vehicular access off Burnley Road will require improvements. The site is relatively isolated from local services, although it has access to an hourly bus service to Bacup and Burnley. A small part of the site is at high or medium risk of surface water flooding. Therefore a flood risk assessment would be important to understand the risks and to propose adequate mitigations. A third of the site is within the Coal Authority high risk development area, therefore a Coal Mining Risk Assessment will be required. Since coal is also present at or near the surface, it is important to discuss any potential extraction to avoid sterilisation of resources. The site can become suitable for a housing development in the medium to long term if the constraints identified are adequately addressed.
Viability and a	achievability summary Achievable in medium to long term
	Extra costs have been identified (e.g. vehicular access improvements, flood risk assessment, coal mining risk assesment), but since the site is situated in a medium market value area, the development is considered viable. The development is likely to be achievable in the medium to long term.
Conclusion	Developable in the medium to long term (within 6 to 10 years, or after 10 years)
	The whole site is not currently available but can become available in the long term. It can also become suitable for a residential development if the constraints are adequately. The site is relatively far from local services but has access to an hourly bus service. The site is developable in the long term.
Delivery (next	5 years) 0 Delivery (6 to 10 years) 0 Delivery (11 to 15 years) 94

16 August 2018 Page 61 of 1050



16 August 2018 Page 62 of 1050

Comments Good access to a high quality bus route (464) Access to primary school access within 1.5km (approximately 1 mile)
Comments 1.2km to St Mary's Primary School
Access to secondary school access within 5km (approximately 3 miles)
Comments 3km to Fearns College
Access to GP surgery access within 1km (0.6 miles)
Comments 200m to Irwell Medical Practice
Access to a local centre or convenience shop access within 500m (0.31 miles)
Comments Within 100m to Morrissons supermarket
Access to a park or play area access within 1.5km (approximately 1 mile)
Comments Within 800m to Thorn Bank play area
Flood risk more than 50% in flood zone 2 or affected by medium surface water flood risk, or more than 10% in flood zone 3 or affected by high surface water flood risk
Less than 10% of the site is within flood zone 3 along the River Irwell. More than half the site is within flood zone 2. Part of the site are also at high, medium and low risk of surface water flooding.
Ecological value not located in or adjacent to a Biological Heritage Site, Local Geodiversity Site or Core Area or Stepping Stone areas
Comments Trees within the eastern section of the site although no protected by TPO.
Recreational value no recreational value
Recreational value comme
Heritage assets site within or adjoins a Conservation Area
Comments The site adjoins Bacup Town Centre Conservation Area
Landscape value low landscape impact
Comments Largely within the Historic Core landscape character type. The re-development of the site for residential use can have a positive impact on the local character of the area.
Land contamination potential contamination issues or known issues but capable of remediation
Comments The whole site has potential land contamination
Mineral sterilisation not within a Mineral Safeguarding Area or surface coal area
Comments

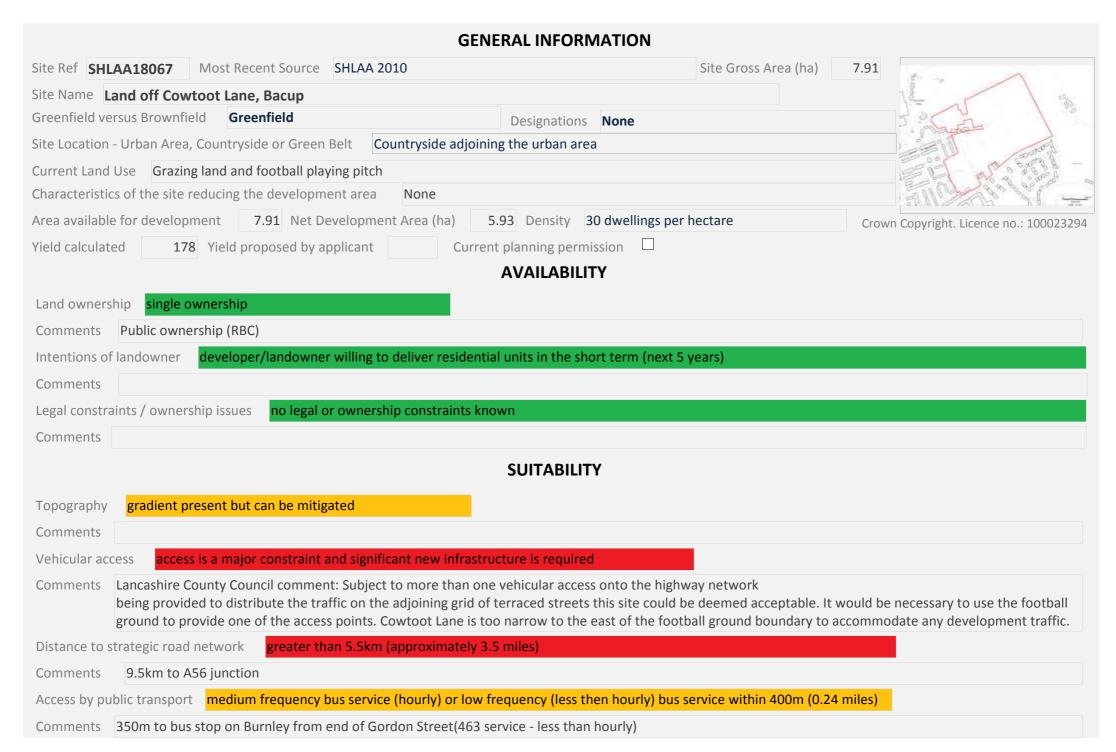
16 August 2018 Page 63 of 1050

Comments	
Proximity to	dangerous structures not within any HSE consultation zones
Comments	
Bad neighbo	our site in mixed-use area (employment and residential area)
Comments	Retail and some residential properties to the north, residential properties to the east,= and employment units to the south
Constraints	due to utilities presence of utilities infrastructure on site that can affect development
Comments	Some waste water infrastructure draining water to the river that can affacet the layout of the site
	ACHIEVABILITY
-	
	of development o <mark>if some extra costs required</mark>
	Flood risk mitigation, demolition of existing buildings, high quality design and materials due to the proximity with Bacup Town Centre Conservation Area, land contamination survey, screening from existing employment uses.
Market are	low value market area (£150/sqm)
Comments	
	CONCLUSION
Availability s	ummary Available in medium to long term
Justification	Part of the site is available now (0.49 ha). Regarding the remaining part, the intentions of the landowners are unknown, byut the site is currently in active use businesses and is tehrefore not cosnidered available for development.
Suitability su	ımmary Not suitable
Justification	A large part of the site is within flood zone 2, including the former Forest Mill which is available for re-development. The land in public ownership is not within flood zone 2, but part of the building has been built over the river Irwell and the access via Henrietta Street is within flood zone 2. the site is not considered suitable for residential use but can potentially be redeveloped as an employment site.
Viability and	achievability summary Not achievable
Justification	Extra costs are associated with the re-development of the former Forest Mill and the Council's building and yard situated within the eastern section of the site. Flood risk is a significant issue and would need apporpriate mitigation. There is potential land contamination and the proximity to the Bacup Town centre
	Conservation Area would require a high quality designs and high quality building materials. The site is within a low market value area and is not considered viable for a housing development.

16 August 2018 Page 64 of 1050

	site is within	ıflood z	•	ne remaini		ble for residential use mainly due to the fact that more than half of the ooding is via Henrietta Street which is in flood zone2. An employment
Delivery (next	t 5 years)	0	Delivery (6 to 10 years)	0	Delivery (11 to 15 years)	0

16 August 2018 Page 65 of 1050



16 August 2018 Page 66 of 1050

Access to primary	school access within 500m (0.31 miles)
Comments 65m	to Thorn Primary School
Access to seconda	rry school access within 5km (approximately 3 miles)
Comments 4km	to Ferans College
Access to GP surge	access within 1km (0.6 miles)
Comments 790n	n to Irwell medical practice
Access to a local c	entre or convenience shop access within 1.5km (approximately 1 mile)
Comments 750n	n to Co-operative supermarket
Access to a park o	r play area access within 1.5km (approximately 1 mile)
Comments 400n	n to play area on Gordon Street
Flood risk flood	zone 1 or low surface water flood risk
Comments Smal	ll part of the site is affected by low risk surface water flooding
Ecological value	adjacent to a SSSI, LNR, Biological Heritage Site, Local Geodiversity Site or Core Area or Stepping Stone areas
Comments Adja	cent to Wetland and Heath stepping stone habitat
Recreational value	site within or contains park, play area or playing pitch currently in use
Recreational value	There is a football playing pitch on the site. Provision of another football pitch of similar or better quality in the local area will be required. Footpaths along the north, east and southern boundaries of the site (including Irwell Sculpture Trail)
Heritage assets	site does not contain or adjoin a Listed Building and site is not within or adjoins a Conservation Area
Comments Poun	d, Cow Toot Farm LB -180m
Landscape value	high landscape impact
	nly within Settled Valleys and partly within Moorland Fringe. The landscape study (2015) concluded that the site is not suitable for development on scape grounds except for a small area of 0.32ha behind the row of terraces on Farm Avenue.
Land contamination	no known issues
Comments	
Mineral sterilisation	if entirely within or partly within a Mineral Safeguarding Area or surface coal area
Comments May I	require further site investigation
Land instability if	f severe instability issues or entirely or partly within a high risk development area

16 August 2018 Page 67 of 1050

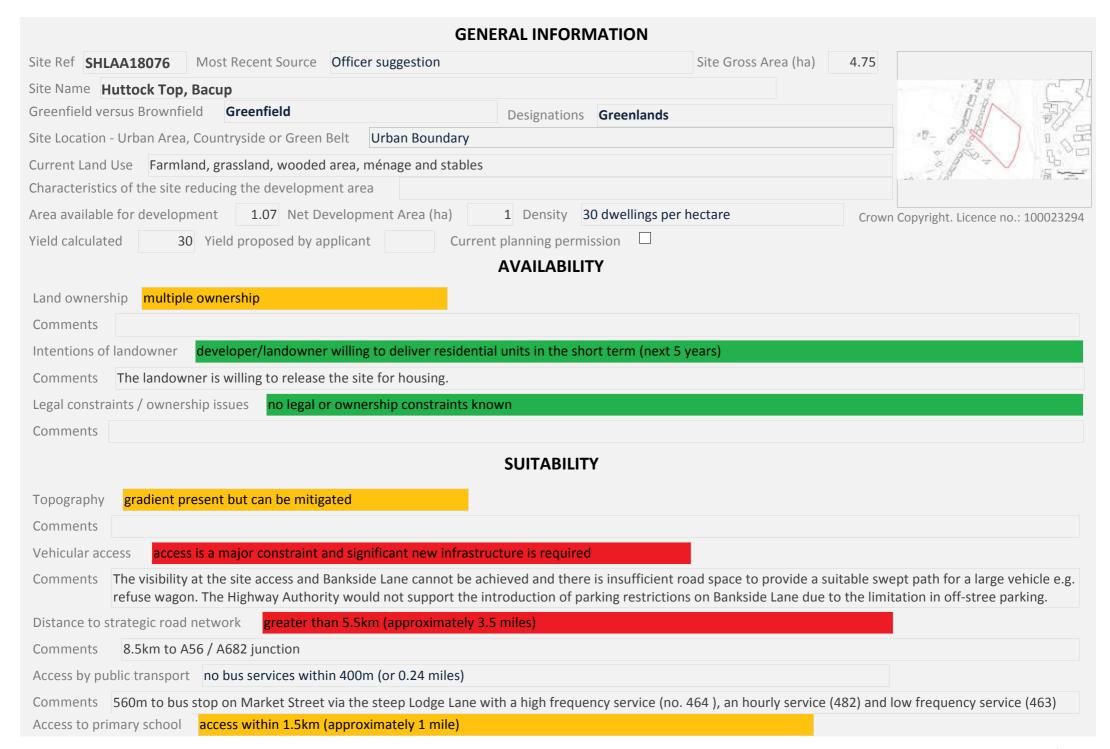
Comments May require further site investigation or a coal mining risk assessment				
Proximity to dangerous structures not within any HSE consultation zones				
Comments				
Bad neighbour site in residential or retail area				
Comments Grazing land, residential area, football ground				
Constraints due to utilities no known utilities infrastructure on site				
Comments				
ACHIEVABILITY				
Extra costs of development if significant extra costs required				
Comments Access is a significant constraint. Landscape mitigation. Coal risk assessment.				
Market are low value market area (£150/sqm)				
Comments				
CONCLUSION				
Availability summary Available in medium to long term				
ustification The site is considered to be available in the medium term.				
Suitability summary Suitable in medium to long term				
The site is within walking distance from a primary school and in proximity to a doctor's surgery. However, other services are situated further away and there is only access to an unfrequent bus service. It is likely that future residents will rely on the use of private cars to commute and access local services. The landscape study (2015) concluded that the site is not suitable for development on landscape grounds, except for a small area of 0.32 ha situated behind the row of terraces on Farm Avenue. Access is a constraint, with potential accesses from Cowtoot Lane, Cooper Street, Russell Street and Gordon Street. Part of the site is also within the Coal Authority high risk development area, therefore a coal mining risk assessment will be required. The site is considered suitable in the medium term, if the constraints are adequately addressed.				
Viability and achievability summary Achievable in medium to long term				
ustification The development requires significant extra costs in relation to access and landscape mitigation. A small scale development is probably unviable, however the development of the whole site can be viable but significant constraints need to be addressed. This site is a long term option.				
Conclusion Developable in the medium to long term (within 6 to 10 years, or after 10 years)				
ustification The site is considered available and suitable for development in the medium term. The development is marginally viable and can be achieved in the medium to long term.				

16 August 2018 Page 68 of 1050

Delivery (next 5 years) 0 Delivery (6 to 10 years) 0 Delivery (11 to 15 years)

16 August 2018 Page 69 of 1050

178



16 August 2018 Page 70 of 1050

Comments 1.4km to Thorn Primary School
Access to secondary school access within 5km (approximately 3 miles)
Comments 4.2km to Fearns College
Access to GP surgery access within 3km (1.8 miles)
Comments 1.1km to Irwell Medical Practice
Access to a local centre or convenience shop access within 1.5km (approximately 1 mile)
Comments 725m to Bacup Town Centre
Access to a park or play area access within 1.5km (approximately 1 mile)
Comments 825m to Maden Recreational Ground
Flood risk flood zone 1 or low surface water flood risk
Comments Flood zone 1 and no surface water flood risk
Ecological value adjacent to a SSSI, LNR, Biological Heritage Site, Local Geodiversity Site or Core Area or Stepping Stone areas
Comments Adjacent to Woodland Stepping Stone Habitat
Recreational value presence of Public Rights Of Way or informal use
Recreational value comme Public footpath along the northern site's boundary
Heritage assets site does not contain or adjoin a Listed Building and site is not within or adjoins a Conservation Area
Comments Bacup Town Centre Conservation area and curtilage of Listed Building within 150m
Landscape value low landscape impact
Comments Site within Industrial Age landscape character type
Land contamination no known issues
Comments
Mineral sterilisation not within a Mineral Safeguarding Area or surface coal area
Comments
Land instability if no known issues and situated in a low risk development area
Comments
Proximity to dangerous structures not within any HSE consultation zones

16 August 2018 Page 71 of 1050

Comments
Bad neighbour site in mixed-use area (employment and residential area)
Comments Residential area fields and woodland adjoining the site.
Constraints due to utilities presence of utilities infrastructure on site that can affect development
Comments Presence of utilities structure on site
ACHIEVABILITY
Extra costs of development if some extra costs required
Comments Slope gradient to dealt with. Ecological assessment.
Market are low value market area (£150/sqm)
Comments
CONCLUSION
Availability summary Available now
Justification The landowner is willing to release the site for development. This part of the site is available now.
Suitability summary Not suitable
There is a slope that will need to be dealt with but it does not preclude development of the site. Vehicular access is available from Bankside Lane which is steep and narrow at the Bacup end. However the Highway Authority has serious concerns: "The visibility at the site access and Bankside Lane cannot be achieved and there is insufficient road space to provide a suitable swept path for a large vehicle e.g refuse wagon. There is on-street parking present and the Highway Authority would not support the introduction of parking restrictions on Bankside Lane at this point as there are residents who have no alternative off-street parking provision." The site is not considered suitable for housing development due to highways issues.
Viability and achievability summary Achievable in medium to long term
There are some extra costs associated with the development of the site (e.g. land engineering due to the slope and ecological assessment). The site is situated in a low market value area, however the site is still considered viable for a housing development. No developer has expressed an interest therefore the development is likely to be achieved in the medium term.
Conclusion Not developable or not to be included in the SHLAA
Justification The site is not considered developable due to highways issues.
Delivery (next 5 years) 0 Delivery (6 to 10 years) 0 Delivery (11 to 15 years) 0

16 August 2018 Page 72 of 1050

GENERAL INFORMATION

Site Ref SHLAA18419 Most Recent Source Draft Local Plan Reg 18 Comment Site Gross Area (ha) 0.59
Site Name Land off Todmorden Road
Greenfield versus Brownfield Greenfield Designations None
Site Location - Urban Area, Countryside or Green Belt Countryside NOT adjoining the urban area
Current Land Use Grassland / field
Characteristics of the site reducing the development area None
Area available for development 0.59 Net Development Area (ha) 0.49 Density 30 dwellings per hectare Crown Copyright. Licence no.: 10002329
Yield calculated 14 Yield proposed by applicant Current planning permission
AVAILABILITY
Land ownership single ownership
Comments Private owenrship
Intentions of landowner developer/landowner willing to deliver residential units in the short term (next 5 years)
Comments The leasers have expressed an interest to release the site for development (draft Local Plan regulation 18 consultation).
Legal constraints / ownership issues no legal or ownership constraints known
Comments
SUITABILITY
Topography gradient present but can be mitigated
Comments
Vehicular access good access or adjacent to road
Comments Access from Todmorden Road
Distance to strategic road network greater than 5.5km (approximately 3.5 miles)
Comments 10km to A56 / A682 junction
Access by public transport medium frequency bus service (hourly) or low frequency (less then hourly) bus service within 400m (0.24 miles)
Comments 100m to bus stop with 7 services a day to Todmorden (route 466)
Access to primary school access within 1.5km (approximately 1 mile)

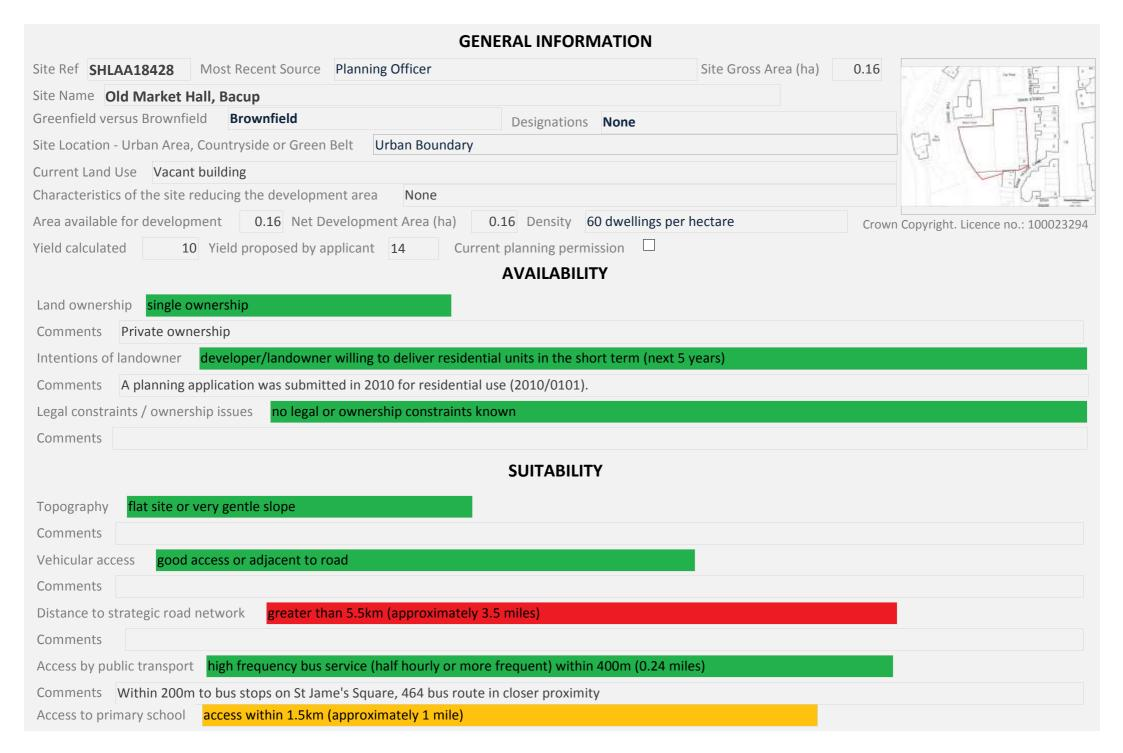
16 August 2018 Page 73 of 1050

Comments 750m to Sharneyford Primary School
Access to secondary school access within 5km (approximately 3 miles)
Comments 4.7km to Fearns College
Access to GP surgery access within 3km (1.8 miles)
Comments 1.3km to GP surgery
Access to a local centre or convenience shop access within 1.5km (approximately 1 mile)
Comments 950m to Bacup Town Centre
Access to a park or play area access within 300m (0.18 miles)
Comments Within 300m to Sharneyford playground
Flood risk flood zone 1 or low surface water flood risk
Comments Flood zone 1 and small area at low risk of surface water flodd risk
Ecological value not located in or adjacent to a Biological Heritage Site, Local Geodiversity Site or Core Area or Stepping Stone areas
Comments Grassland corridor network
Recreational value no recreational value
Recreational value comme Public rightof way situated to the east of the site
Heritage assets site does not contain or adjoin a Listed Building and site is not within or adjoins a Conservation Area
Comments Listed buildings present along Todmorden Road and listed structure within a field situated at a higher ground from the site.
Landscape value medium landscape impact
Comments Within settled valleys landscape character type, however the site is within a prominent position, therefore it is considered to have landscape value.
Land contamination no known issues
Comments
Mineral sterilisation if entirely within or partly within a Mineral Safeguarding Area or surface coal area
Comments May require further site investigation
Land instability if severe instability issues or entirely or partly within a high risk development area
Comments May require further site investigation or a coal mining risk assessment
Proximity to dangerous structures not within any HSE consultation zones
Comments

16 August 2018 Page 74 of 1050

Bad neighbo	ur site in residential or retail area
Comments	
Constraints	due to utilities no known utilities infrastructure on site
Comments	
	ACHIEVABILITY
Extra costs o	f development if some extra costs required
Comments	Coal risk assessment. Gradient mitigation. Landscape assessment.
Market are	low value market area (£150/sqm)
Comments	
	CONCLUSION
Availability s	ummary Available now
Justification	Landowners have expressed an interest to develop the site for residential use.
Suitability su	mmary Suitable now
Justification	The site is situated on the edge of Bacup settlement, within the countryside. It can be accessed from Todmorden Road where a bus servcice runs between Bacup and Todmorden. The land is within the Coal Authority high risk development area and is identified as a mineral safeguarding area on the Lancashire Mineral and Wasdt Local Plan, therefore a coal risk assessment is required. Since the site is within a prominent location a landscape assessment would be needed to understand the potential impacts of development and if any mitigation is required. The site is considered suitable for residential development subject to the findings from the coal risk and landscape assessment studies.
Viability and	achievability summary Achievable in medium to long term
Justification	The site is situated on a low market value area, however it is situated within an attractive part of the settlement. Extra costs are likely to be involved regarding mitigation of the slope, potential landscape impact and coal risk from mining history or sterilisation of resources. The site is non-the-less cosnidered viable and achievable in the medium to long term.
Conclusion	Developable in the medium to long term (within 6 to 10 years, or after 10 years)
Justification	The site is available for development and is considered suitable subject to the findings from a coal risk assessment and landscape study. The site is cosnidered viable and development can be delivered withiin the medium term.
Delivery (nex	t 5 years) 0 Delivery (6 to 10 years) 14 Delivery (11 to 15 years) 0

16 August 2018 Page 75 of 1050



16 August 2018 Page 76 of 1050

Comments 900m to bacup Thorn Primary School
Access to secondary school access within 5km (approximately 3 miles)
Comments 3.3km to Fearns Community Sports College
Access to GP surgery access within 1km (0.6 miles)
Comments 450m to Irwell Medical Practice
Access to a local centre or convenience shop access within 500m (0.31 miles)
Comments The site is situated just outside of Bacup Town centre
Access to a park or play area access within 1.5km (approximately 1 mile)
Comments 450m to cricket ground and 600m to Maden recreational ground
Flood risk flood zone 1 or low surface water flood risk
Comments
Ecological value adjacent to a SSSI, LNR, Biological Heritage Site, Local Geodiversity Site or Core Area or Stepping Stone areas
Comments Site adjoins a woodland stepping stone area
Recreational value no recreational value
Recreational value comme
Heritage assets site contains or adjoins a Listed Building
Comments The property is listed (Grade II) and situated within Bacup Town Centre Conservation Area. The property is vacant, at risk so will benefit from a conversion into residential use. Its re-development will improve the character of the conservation area.
Landscape value low landscape impact
Comments The site is within the Industrial Age character type. The site is currenlty vaccant at risk and the re-development of the site is likely to improve the character of the area.
Land contamination potential contamination issues or known issues but capable of remediation
Comments
Mineral sterilisation if entirely within or partly within a Mineral Safeguarding Area or surface coal area
Comments May require further site investigation
Land instability if severe instability issues or entirely or partly within a high risk development area
Comments May require further site investigation or a coal mining risk assessment

16 August 2018 Page 77 of 1050

Proximity to dangerous structures not within any HSE consultation zones
Comments
Bad neighbour site in residential or retail area
Comments Site surrounded by residential use and retail
Constraints due to utilities no known utilities infrastructure on site
Comments Potential to link to existing services adjoining the site.
ACHIEVABILITY
Extra costs of development if some extra costs required
Comments Extra costs to conversion du to listed buidling status (high quality materials to be used)
Market are low value market area (£150/sqm)
Comments
CONCLUSION
Availability summary Available now
Justification The site is currently available for a residnetial conversion.
Suitability summary Suitable now
The site is situated in proximity to Bacup town centre and has a fair access to local services. The property is a vacant and underused listed building at rist which is situated within the Bacup Town centre conservation area. The conversion of the building to residential use will improve the status of the property and enhance the character of the conservation area as explained in the conservation area appraisal. The site is considered suitable for a resindetial conversion.
Viability and achievability summary Achievable now
Justification Extra costs are likely to be involved for the conservation (e.g. use of high quality material to enhance the listed status of the building), however, the development is considered viable.
Conclusion Deliverable in the next 5 years
The site is currently available and suitable for a residential conversion. It is considered that the re-development will enhance the status of the building and the character of the conservation area. High quality materials should be used in accordance with the listed status of the property and the local character of the area. Despite extra costs involved, the development is considered viable and the site is expected to be delivered within the next five years.
Delivery (next 5 years) 14 Delivery (6 to 10 years) 0 Delivery (11 to 15 years) 0

16 August 2018 Page 78 of 1050

16 August 2018 Page 79 of 1050

WARD Irwell

16 August 2018 Page 80 of 1050

GENERAL INFORMATION

Site Ref SHLAA16035 Most Recent Source SHLAA 2010 Site	e Gross Area (ha)	0.41
Site Name Land to the south east of Britannia School		
Greenfield versus Brownfield Greenfield Designations Greenland		
Site Location - Urban Area, Countryside or Green Belt Urban Boundary		
Current Land Use Grassland, trees part of the site used as playground by the school		0 0 0 0
Characteristics of the site reducing the development area None		tronger and the second
Area available for development 0.37 Net Development Area (ha) 0.37 Density 30 dwellings per hecta	are	Crown Copyright. Licence no.: 100023294
Yield calculated 11 Yield proposed by applicant Current planning permission		
AVAILABILITY		
Land ownership single ownership		
Comments Public ownership (Lancashire County Council)		
Intentions of landowner intentions unknown or not willing to release the site		
Comments The landowner wish to retain this land in educational use.		
Legal constraints / ownership issues no legal or ownership constraints known		
Comments		
SUITABILITY		
Topography flat site or very gentle slope		
Comments		
Vehicular access access requires improvements		
Comments Access off Rochdale Road is good. Potential access from Tong Lane is poor as it is a single road.		
Distance to strategic road network greater than 5.5km (approximately 3.5 miles)		
Comments 9.6km to A56 / A682 junction		
Access by public transport high frequency bus service (half hourly or more frequent) within 400m (0.24 miles)		
Comments 140m to bus stop with two bus services 464 (every 15 minutes) and 446 (hourly)		
Access to primary school access within 500m (0.31 miles)		

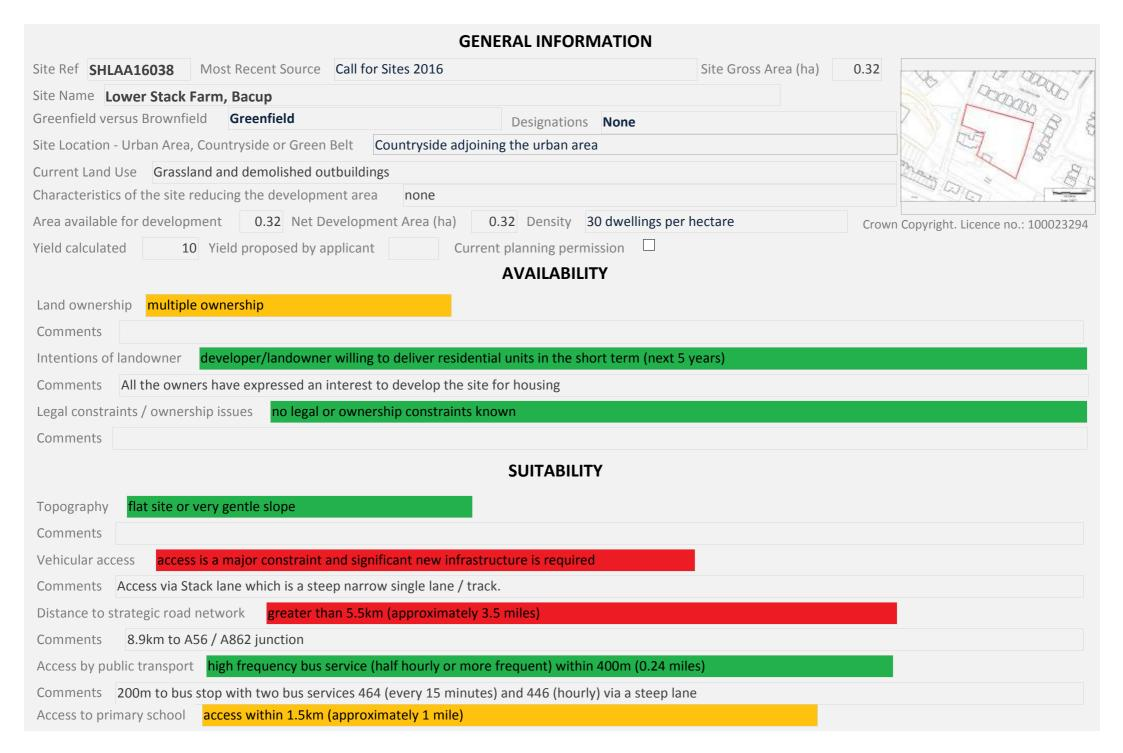
16 August 2018 Page 81 of 1050

Comments Adjacent to Bacup Britannia Primary School
Access to secondary school access within 5km (approximately 3 miles)
Comments 4.4km to Fearns Community High School
Access to GP surgery access within 3km (1.8 miles)
Comments 1.8km to Irwell Medical Practice
Access to a local centre or convenience shop access within 500m (0.31 miles)
Comments Within 200m to Post Office / convenience store on Rochdale Road
Access to a park or play area access within 300m (0.18 miles)
Comments 50m to play area
Flood risk flood zone 1 or low surface water flood risk
Comments
Ecological value not located in or adjacent to a Biological Heritage Site, Local Geodiversity Site or Core Area or Stepping Stone areas
Comments
Recreational value site within or contains park, play area or playing pitch currently in use
Recreational value comme Part of the site used as a playground by the school
Heritage assets site contains or adjoins a Listed Building
Comments Britannia Mill reservoir and Britannia Mill are Listed Buildings on the other side of Rochdale Road
Landscape value low landscape impact
Comments Site within Settled Valleys landscape character type
Land contamination no known issues
Comments
Mineral sterilisation if entirely within or partly within a Mineral Safeguarding Area or surface coal area
Comments May require further site investigation
Land instability if no known issues and situated in a low risk development area
Comments
Proximity to dangerous structures not within any HSE consultation zones
Comments

16 August 2018 Page 82 of 1050

Bad neighbour site in residential or retail area	
Comments Primary school, open field, grazing land and residential area	
Constraints due to utilities presence of utilities infrastructure on site that can affect development	
Comments sewers along the site's boundaries	
ACHIEVABILITY	
Extra costs of development if some extra costs required	
Comments Access improvements. High quality design and material. Particular attention to design and materials used will be required.	
Market are medium value market area (£170/sqm)	
Comments	
CONCLUSION	
Availability summary Not available	
Justification The landowner wish to retain the land in educational use. The site is not available for development.	
Suitability summary Suitable in medium to long term	
The access requires improvement. The site is situated more than 5.5km / 3.5 miles from a strategic road network, however the site has good access to public transport. The primary school, play area and convenience store are accessible by walking while the other local services can be accessed by public transport. Pa of the site is used as a recreational ground by the school, this part could be excluded form the development site. The site is also situated on the other side of t road from Britannia Mill reservoir which is listed, therefore particular attention to the design and the materials used for the construction is required. The site is considered to be suitable for development in the medium term.	he
Viability and achievability summary Achievable now	
There are extra costs associated with the development (e.g. access improvement, high quality design and materials). The site is situated in a medium market value area and the development is therefore considered viable. The development can be achieved in the short term.	
Conclusion Not developable or not to be included in the SHLAA	
Justification The site is not available for development as the landowner wants to retain the site in educational use. The site is not developable.	
Delivery (next 5 years) 0 Delivery (6 to 10 years) 0 Delivery (11 to 15 years) 0	

16 August 2018 Page 83 of 1050



16 August 2018 Page 84 of 1050

Comments 700m to Britannia Bacup Primary School
Access to secondary school access within 5km (approximately 3 miles)
Comments 3.5km to Fearns College
Access to GP surgery access within 3km (1.8 miles)
Comments 1.3km to Irwell Medical Practice
Access to a local centre or convenience shop access within 1.5km (approximately 1 mile)
Comments 1.2km to Bacup Town Centre
Access to a park or play area access within 1.5km (approximately 1 mile)
Comments 670m to play area in Britannia (near primary school)
Flood risk flood zone 1 or low surface water flood risk
Comments Stack Lane is at low risk of surface water flooding
Ecological value not located in or adjacent to a Biological Heritage Site, Local Geodiversity Site or Core Area or Stepping Stone areas
Comments Wetland and Heath corridor
Recreational value no recreational value
Recreational value comme
Heritage assets site does not contain or adjoin a Listed Building and site is not within or adjoins a Conservation Area
Comments
Landscape value low landscape impact
Comments Site within Settled Valleys landscape character type
Land contamination no known issues
Comments
Mineral sterilisation not within a Mineral Safeguarding Area or surface coal area
Comments
Land instability if severe instability issues or entirely or partly within a high risk development area
Comments May require further site investigation or a coal mining risk assessment
Proximity to dangerous structures not within any HSE consultation zones
Comments

16 August 2018 Page 85 of 1050

Bad neighbour site in mixed-use area (employment and residential area)
Comments Residential properties to the south, north and east. Businesses units to the west.
Constraints due to utilities no known utilities infrastructure on site
Comments
ACHIEVABILITY
Extra costs of development if significant extra costs required
Comments Access is a significant constraint and needs to be addressed.
Market are medium value market area (£170/sqm)
Comments
CONCLUSION
Availability summary Available now
Justification The landowners have expressed an interest to develop the site for housing in the short term.
Suitability summary Suitable now
Access is a constraint and needs to be addressed. The site is situated more than 5.5km / 3.5 miles away from a strategic road network, however it has fair access to public transport. The primary school, play area and Bacup town centre are within walking distances, while the other services can be accessed by public transport. Planning permission was granted for 3 dwellings (2006/587) adjoining the farm house unit. The site is considered suitable in the short term for development provided that the access is improved.
Viability and achievability summary Achievable now
Justification Extra costs of development are associated with the access improvements via Stack Lane. The site is situated in a medium market value area and is considered viable. The development is achievable in the short term.
Conclusion Deliverable in the next 5 years
Justification The site is considered deliverable in the next five years.
Delivery (next 5 years) 10 Delivery (6 to 10 years) 0 Delivery (11 to 15 years) 0

16 August 2018 Page 86 of 1050

GENERAL INFORMATION

Site Ref SHLAA16040 Most Recent Source Call for Sites 2016 (CFDS64)	Site Gross Area (ha) 5.7
Site Name Sheephouse Reservoir, Britannia	
Greenfield versus Brownfield Greenfield Design	nations None
Site Location - Urban Area, Countryside or Green Belt Countryside adjoining the ur	pan area
Current Land Use Former water treatment works and vacant land	1 1 mm
Characteristics of the site reducing the development area Drain and area at high r Stepping Stone Habitat	sk of surface water flooding (0.4ha), Wetland and Heath (approx. 2.5ha)
Area available for development 2.8 Net Development Area (ha) 2.1 Der	sity 30 dwellings per hectare Crown Copyright. Licence no.: 100023294
Yield calculated 63 Yield proposed by applicant Current plannin	g permission
AVAIL	ABILITY
Land ownership single ownership	
Comments Private ownership	
Intentions of landowner developer/landowner willing to deliver residential units in	the short term (next 5 years)
Comments The landowner has expressed an interest to develop the site for housin	g and keep an area for open space.
Legal constraints / ownership issues no legal or ownership constraints known	
Comments	
SUITA	ABILITY
Topography gradient present but can be mitigated	
Comments	
Vehicular access good access or adjacent to road	
Comments Two access points off Rochdale Road	<u> </u>
Distance to strategic road network greater than 5.5km (approximately 3.5 miles)	
Comments 10km to A56 / A682 junction	
Access by public transport high frequency bus service (half hourly or more frequent) within 400m (0.24 miles)
Comments less than 50m to bus stop with 2 services: 464 (every 15 mins) and 446	hourly)
Access to primary school access within 1.5km (approximately 1 mile)	

16 August 2018 Page 87 of 1050

Comments	550m to Bacup Britannia Primary School
Access to se	condary school access within 5km (approximately 3 miles)
Comments	5km to Fearns College
Access to GF	surgery access within 3km (1.8 miles)
Comments	1.2km to Irwell Medical Practice
Access to a l	ocal centre or convenience shop access within 1.5km (approximately 1 mile)
Comments	1.1km to Bacup Town Centre
Access to a p	park or play area access within 1.5km (approximately 1 mile)
Comments	550m to play area near Bacup Britannia Primary School
Flood risk	less than 50% in flood zone 2 or affected by medium surface water flood risk
Comments	The drain and the area at high risk of surface water flooding have been excluded from the area available for development. Small parts of the site are at medium and low risk of surface water flooding.
Ecological va	located in a Biological Heritage Site, Local Geodiversity Site or Core Area or Stepping Stone areas
Comments	Wetland and heath stepping stone habitat (approximately 2.5ha)
Recreationa	l value presence of Public Rights Of Way or informal use
Recreationa	I value comme Two footpaths going through the site.
Heritage ass	ets site does not contain or adjoin a Listed Building and site is not within or adjoins a Conservation Area
Comments	Britannia Mill reservoir within 150m from the site
Landscape v	alue medium landscape impact
Comments	Site within Settled Valleys landscape character type, however, the site landscape assessment undertaken in 2015 revealed that only parts of the site are suitable for development with mitigation.
Land contan	nination potential contamination issues or known issues but capable of remediation
Comments	Potential contamination within the northern half of the site
Mineral ster	ilisation if entirely within or partly within a Mineral Safeguarding Area or surface coal area
Comments	May require further site investigation
Land instabi	lity if severe instability issues or entirely or partly within a high risk development area
Comments	May require further site investigation or a coal mining risk assessment

16 August 2018 Page 88 of 1050

Proximity to dangerous structures not within any HSE consultation zones
Comments
Bad neighbour site in residential or retail area
Comments Residential properties to the west and south, farmland (grassland and farmhouse) to the north and east
Constraints due to utilities no known utilities infrastructure on site
Comments Former reservoir
ACHIEVABILITY
Extra costs of development if some extra costs required
Comments Wetland and heath habitat conservation or enhancement. Flood risk and landscape mitigation. Coal risk assessment.
Market are medium value market area (£170/sqm)
Comments
CONCLUSION
Availability summary Available now
Justification The site is available now.
Suitability summary Suitable now
There is a slope gradient on the site so land engineering are likely to be required to enable development. The site is situated more than 5.5km /3.5 miles away from a strategic road, however it has good access to public transport. The primary school, play area and Bacup Town Centre are within walking distance. The secondary school and GP surgery can be accessed by public transport. Small areas of the site are affected by medium and low risk of surface water flooding. The risks of flooding need to be adequately mitigated. There is a wetland and heath stepping stone habitat covering approximately 2.5ha, this area has been excluded from the area available for development. Landscape mitigation will be required in lines with the landscape assessment. The footpaths should be maintained. There are potential contamination issues, thus further assessment is needed. A coal mining risk assessment is also required as a small part of the site is within the Coal Authority high risk development area. The site is considered to be suitable in the short term if the constraints can been appropriately addressed.
Viability and achievability summary Achievable now
Extra costs are associated with the development of the site (ecological value conservation or enhancement, flood risk mitigation), however the site is within a medium value market area, therefore the development is considered viable. The development is also considered achievable in the short term.
Conclusion Deliverable in the next 5 years

16 August 2018 Page 89 of 1050

Justification The site is available now and is suitable in the short term provided that the constraints identified can be adequately addressed or mitigated. The development is

considered deliverable and achievable in the short term.

Delivery (next 5 years) 63 Delivery (6 to 10 years) 0 Delivery (11 to 15 years) 0

16 August 2018 Page 90 of 1050

GENERAL INFORMATION

Site Ref SHLAA16041 Most Recent Source SHLAA 2010	Site Gross Area (ha) 14.6
Site Name Land around Sheephouse Reservoir, Britannia	
Greenfield versus Brownfield Greenfield Designations None	e
Site Location - Urban Area, Countryside or Green Belt Countryside adjoining the urban area	
Current Land Use Grazing Land and farm	
Characteristics of the site reducing the development area Higher Stack farm and Cottages	
Area available for development	ellings per hectare Crown Copyright. Licence no.: 100023294
Yield calculated 318 Yield proposed by applicant Current planning permission	
AVAILABILITY	
Land ownership multiple ownership	
Comments Private ownerships	
Intentions of landowner developer/landowner willing to deliver residential units in the short term	m (next 5 years)
Comments The landowners owning approximately 77% of the site have expressed an interest in landowner owning the remaining 23% also expressed an interest to release the site for	
Legal constraints / ownership issues ownership constraints or ransom strip issues that can be res	solved in the medium to long term
Comments Covenants and rights associated with the land title	
SUITABILITY	
Topography gradient present but can be mitigated	
Comments	
Vehicular access access requires improvements	
Potential access of Douglas Road. Tonmg lane and Lee's Street thar are adjoining the	site ar quite narrow.
Distance to strategic road network greater than 5.5km (approximately 3.5 miles)	
Comments 9.3km to A56 / A682 junction	
Access by public transport high frequency bus service (half hourly or more frequent) within 400m	n (0.24 miles)
Comments 300m to bus stop with 2 services: 446 (hourly) and 464 (every 15 minutes)	
Access to primary school access within 1.5km (approximately 1 mile)	

16 August 2018 Page 91 of 1050

Comments within 1km from Bacup Britannia Primary School and Bacup St Saviours Primary School
Access to secondary school access within 5km (approximately 3 miles)
Comments 3.9km to Fearns College
Access to GP surgery access within 3km (1.8 miles)
Comments 1.3km to Irwell medical practice
Access to a local centre or convenience shop access within 1.5km (approximately 1 mile)
Comments 1.2km to Bacup Town Centre
Access to a park or play area access within 1.5km (approximately 1 mile)
Comments Within 950m to play area near Bacup Britannia primary school
Flood risk less than 50% in flood zone 2 or affected by medium surface water flood risk
Comments Small area of land affected by high, medium and low surface water flood risk
Ecological value not located in or adjacent to a Biological Heritage Site, Local Geodiversity Site or Core Area or Stepping Stone areas
Comments Wetland and Heath Corridor
Recreational value presence of Public Rights Of Way or informal use
Recreational value comme Several public footpaths going through the site
Heritage assets site does not contain or adjoin a Listed Building and site is not within or adjoins a Conservation Area
Comments
Landscape value medium landscape impact
Comments Settled valley and Moorland Fringe
Land contamination no known issues
Comments
Mineral sterilisation if entirely within or partly within a Mineral Safeguarding Area or surface coal area
Comments May require further site investigation
Land instability if no known issues and situated in a low risk development area
Comments
Proximity to dangerous structures not within any HSE consultation zones

16 August 2018 Page 92 of 1050

Comments	
Bad neighbo	ur site in residential or retail area
Comments	Grazing Land, Residential Area
Constraints	due to utilities no known utilities infrastructure on site
Comments	
	ACHIEVABILITY
Extra costs of	development if some extra costs required
Comments I	Land engineering, flood risk mitigation.
Market are	medium value market area (£170/sqm)
Comments	
	CONCLUSION
Availability su	ummary Available now
Justification	Both landowners have expressed an interest to release the site for housing development.
Suitability su	mmary Suitable in medium to long term
Justification	The land has a pronounced slope gradient so some land engineering works will be required prior to development. The site is situated further than 5.5km / 3.5 miles away from a strategic road but it has good access to public services. The primary school, Bacup Town Centre, the Irwell Medical Practice and a play area are accessible by walk, while the secondary school can be accessible via public transport or school bus. There are various footpaths crisscrossing the site that would need to be maintained. The site is partly within the Moorland Fringe and in a prominent location, therefore further assessment is required. The site is considered suitable provided those constraints can be adequately addressed.
Viability and	achievability summary Achievable in medium to long term
Justification	Extra costs are associated with the development, however since the site is within a medium value market, the development is considered viable. Due to the scale of the site the deliverability is likely to be in the medium to long term.
Conclusion	Developable in the medium to long term (within 6 to 10 years, or after 10 years)
Justification	The site is considered developable in the long term.
Delivery (nex	t 5 years) 0 Delivery (6 to 10 years) 0 Delivery (11 to 15 years) 60

16 August 2018 Page 93 of 1050

GENERAL INFORMATION	
Site Ref SHLAA16042 Most Recent Source Call for Sites 2016 (CFDS59) Site Gross Area (ha)	1.39
Site Name Land north-east of Pennine Road, Bacup	19 8 9
Greenfield versus Brownfield Greenfield Designations Greenland	501,0
Site Location - Urban Area, Countryside or Green Belt Urban Boundary	6 8
Current Land Use Vacant land (grassland)	100 May 100 Ma
Characteristics of the site reducing the development area High surface water flood risk (0.06ha)	State But
Area available for development 1.33 Net Development Area (ha) 1.19 Density 30 dwellings per hectare	Crown Copyright. Licence no.: 100023294
Yield calculated 36 Yield proposed by applicant Current planning permission	
AVAILABILITY	
Land ownership multiple ownership	
Comments Private ownerships	
Intentions of landowner developer/landowner willing to deliver residential units in the short term (next 5 years)	
Comments One of the landowner has expressed an interest to develop the site for housing in the short term via the call for sites exe	ercise (2016).
Legal constraints / ownership issues covenant on the use of the site or other issues constraining the availability of the site for develop	oment
Comments Unilateral agreement to keep part of the site as open space	
SUITABILITY	
Topography flat site or very gentle slope	
Comments	
Vehicular access access is a major constraint and significant new infrastructure is required	
Potential access via Fieldfare Way, Goldcrest Avenue Or Tong Lane. Lancashire County Council Highways Department con width between 112 – 114 Pennine Road to provide a vehicular access that is safe and suitable to the site. The land would pedestrian/cycleway only. Alternative means of vehicle access to the highway network will be required."	
Distance to strategic road network greater than 5.5km (approximately 3.5 miles)	
Comments 9.3km to A56 / A682 junction	
Access by public transport high frequency bus service (half hourly or more frequent) within 400m (0.24 miles)	
Comments 60m to bus stop for service 482 (half hourly)	

16 August 2018 Page 94 of 1050

Access to primary school acc	cess within 1.5km (approximately 1 mile)
Comments 600m to St Mary's	s primary School
Access to secondary school a	ccess within 5km (approximately 3 miles)
Comments 3.9km to Fearns C	College
Access to GP surgery access v	within 1km (0.6 miles)
Comments 1km to Irwell Med	dical Practice
Access to a local centre or conv	venience shop access within 1.5km (approximately 1 mile)
Comments 1km to Bacup Tov	wn Centre
Access to a park or play area	access within 1.5km (approximately 1 mile)
Comments 330m to Hawthor	n Road play area
Flood risk flood zone 1 or lov	w surface water flood risk
_	isk of surface water flooding has been excluded from the area available for development. Small areas are affected by medium and low surface long the northern boundary.
Ecological value not located in	n or adjacent to a Biological Heritage Site, Local Geodiversity Site or Core Area or Stepping Stone areas
Comments N/A	
Recreational value presence of	of Public Rights Of Way or informal use
Recreational value comme Pu	blic footpath going along the northern boundary. Land used for dog walking.
Heritage assets site does not	t contain or adjoin a Listed Building and site is not within or adjoins a Conservation Area
Comments	
Landscape value low landsca	ape impact
	s situated within the Settled valleys landscape character type. The specific site assessment undertaken in 2015 concluded that the site is opment with mitigation.
Land contamination no know	vn issues
Comments	
Mineral sterilisation if entirel	ly within or partly within a Mineral Safeguarding Area or surface coal area
Comments May require further	er site investigation
Land instability if severe insta	bility issues or entirely or partly within a high risk development area

16 August 2018 Page 95 of 1050

Comments May require further site investigation or a coal mining risk assessment	
Proximity to dangerous structures not within any HSE consultation zones	
Comments	
Bad neighbour site in residential or retail area	
Comments Residential properties to the west and east, primary school to the north and vacant land to the south	
Constraints due to utilities presence of utilities infrastructure on site that can affect development	
Comments	
ACHIEVABILITY	
Extra costs of development if some extra costs required	
Comments Access to be created in collaboration with landowner / developer of the land to the south of the site.	
Market are low value market area (£150/sqm)	
Comments	
CONCLUSION	
Availability summary Available now	
Justification The landowner has expressed an interest to develop the site for housing in the short term. The land is available now.	
Suitability summary Suitable now	
Access is possible via the land situated to the south of the site which is in public ownership. The access should be discussed and created as part of the development of the site situated to the south. The site is situated further than 5.5km / 3.5 miles away from a strategic road but it has good access to public services. All local services are accessible within walking distance except the secondary school which is accessible by public transport. The public footpath along the northern boundary of the site should be maintained. The site is situated in the Settled Valley landscape character type, however landscape mitigation is recommended by the landscape assessment study undertaken in 2015. The site is considered suitable for development in the short term subject to the mitigation of the constraints identified.	
Viability and achievability summary Achievable now	
There are extra costs associated with the development of the site and the site is situated in a low market value area. If it is demonstrated that the site is not viable then negotiations on the affordable housing requirement and planning obligations can take place. The site is considered to be viable. The site is achievable in the short term if the site situated to the south is also developed.	
Conclusion Deliverable in the next 5 years	
Justification The site is considered to be deliverable in the short term.	

16 August 2018 Page 96 of 1050

Delivery (next 5 years) 36 Delivery (6 to 10 years)

0 Delivery (11 to 15 years)

0

16 August 2018 Page 97 of 1050

GENERAL INFORMATION	N	
Site Ref SHLAA16043 Most Recent Source SHLAA 2015	Site Gross Area (ha) 2.15	(C
Site Name Land Behind Pennine Road, Bacup		TOOK WALLOW
Greenfield versus Brownfield Greenfield Designations Greenl	land	1 1 1 1 1 1 1 1 1 1 1 1 1 1 1 1 1 1 1
Site Location - Urban Area, Countryside or Green Belt		E H
Current Land Use Vacant land (grassland)		annunco anno girano
Characteristics of the site reducing the development area None		Book 8.00
Area available for development 2.15 Net Development Area (ha) 1.61 Density 30 dwelling	ngs per hectare Crown Copyright. Licence	ce no.: 100023294
Yield calculated 48 Yield proposed by applicant Current planning permission		
AVAILABILITY		
Land ownership single ownership		
Comments Public ownership (Rossendale Borough Council)		
Intentions of landowner developer/landowner willing to deliver residential units in the short term	(next 5 years)	
Comments		
Legal constraints / ownership issues ownership constraints or ransom strip issues that can be resol	lved in the medium to long term	
Comments Access from Fieldfare Way or Goldcrest Avenue is not within the same ownership		
SUITABILITY		
Topography flat site or very gentle slope		
Comments		
Vehicular access access requires improvements		
Comments Access possible off Pennine Road between properties 112 & 114 or off Fieldfare Way or	r Goldcrest Ave subject to agreement with landowner	
Distance to strategic road network greater than 5.5km (approximately 3.5 miles)		
Comments 9km to junction A56		
Access by public transport high frequency bus service (half hourly or more frequent) within 400m (Control of the frequency bus service)	0.24 miles)	
Comments 60m to bus stop for service 482 (half hourly)		
Access to primary school access within 500m (0.31 miles)		

16 August 2018 Page 98 of 1050

Comments 500m to Bacup St Mary's Primary School
Access to secondary school access within 5km (approximately 3 miles)
Comments 3.7km to the Fearns College
Access to GP surgery access within 1km (0.6 miles)
Comments 1km to the Irwell Medical Practice
Access to a local centre or convenience shop access within 1.5km (approximately 1 mile)
Comments 1.1km to Bacup Town Centre
Access to a park or play area access within 300m (0.18 miles)
Comments 300m to play area off Hawthorn road
Flood risk flood zone 1 or low surface water flood risk
Comments A small part of the site is affected by low surface water flood risk
Ecological value not located in or adjacent to a Biological Heritage Site, Local Geodiversity Site or Core Area or Stepping Stone areas
Comments N/A
Recreational value presence of Public Rights Of Way or informal use
Recreational value comme Site used informally (e.g. dog walking).
Heritage assets site does not contain or adjoin a Listed Building and site is not within or adjoins a Conservation Area
Comments
Landscape value low landscape impact
Comments Site within Settled Valleys landscape character type. The specific site assessment undertaken in 2015 concluded that the site is suitable for development with mitigation.
Land contamination no known issues
Comments
Mineral sterilisation if entirely within or partly within a Mineral Safeguarding Area or surface coal area
Comments May require further site investigation
Land instability if no known issues and situated in a low risk development area
Comments
Proximity to dangerous structures not within any HSF consultation zones

16 August 2018 Page 99 of 1050

Comments
Bad neighbour site in residential or retail area
Comments Residential properties to the west, south, east and vacant land to the north
Constraints due to utilities presence of utilities infrastructure on site that can affect development
Comments Sewers present on site
ACHIEVABILITY
Extra costs of development if some extra costs required
Comments Access improvement of Pennine Road or new access off Fieldfare Way or Goldcrest Avenue.
Market are low value market area (£150/sqm)
Comments
CONCLUSION
Availability summary Available now
Justification The site is available now.
Suitability summary Suitable now
Discussions are required with other landowners for the access from Fieldfare Way or Goldcrest Avenue. Potential access off Pennine Road. The site is situated further than 5.5 km / 3.5 miles to a strategic road, but is has good access to public transport. All services are accessible by walk except the secondary school which is accessible by public transport. The site is informally used for recreation (e.g. dog walking). The site is considered suitable now for housing development.
Viability and achievability summary Achievable now
Justification Access requires improvement and can be delivered from Pennine Road, Fieldfare Ware or Goldcrest Avenue. The site is situated in a low market value area, however the site is considered viable as no significant costs are associated with the development. The development is achievable in the short term.
Conclusion Deliverable in the next 5 years
Justification The site is deliverable in the short term.
Delivery (next 5 years) 48 Delivery (6 to 10 years) 0 Delivery (11 to 15 years) 0

16 August 2018 Page 100 of 1050

GENERAL INFORMATION

Site Ref SHLAA16044 Most Recent Source SHLAA 2015 Site Gross Area (ha)	0.84
Site Name Land at Douglas Road Fieldfare Way, Bacup	1000 B 00000
Greenfield versus Brownfield Greenfield Designations None	8 00 00000
Site Location - Urban Area, Countryside or Green Belt	
Current Land Use Open space with footpath	The state of the s
Characteristics of the site reducing the development area	
Area available for development 0.79 Net Development Area (ha) 0.71 Density 30 dwellings per hectare	Crown Copyright. Licence no.: 100023294
Yield calculated 21 Yield proposed by applicant Current planning permission	
AVAILABILITY	
Land ownership multiple ownership	
Comments	
Intentions of landowner willing to sell the site or to deliver residential units in the medium to long term	
Comments The landowner is willing to develop the site for residential development.	
Legal constraints / ownership issues covenant on the use of the site or other issues constraining the availability of the site for devel	opment
Comments An unilateral agreement has been signed by the developer for the maintenance of the site as open space.	
SUITABILITY	
Topography flat site or very gentle slope	
Comments	
Vehicular access good access or adjacent to road	
Comments Access off Fieldfare Way or Douglas Road	
Distance to strategic road network greater than 5.5km (approximately 3.5 miles)	
Comments 9.1km to A56 junction	
Access by public transport high frequency bus service (half hourly or more frequent) within 400m (0.24 miles)	
Comments 175m to bus stop with service 482 (half hourly) Access to primary school access within 1.5km (approximately 1 mile)	

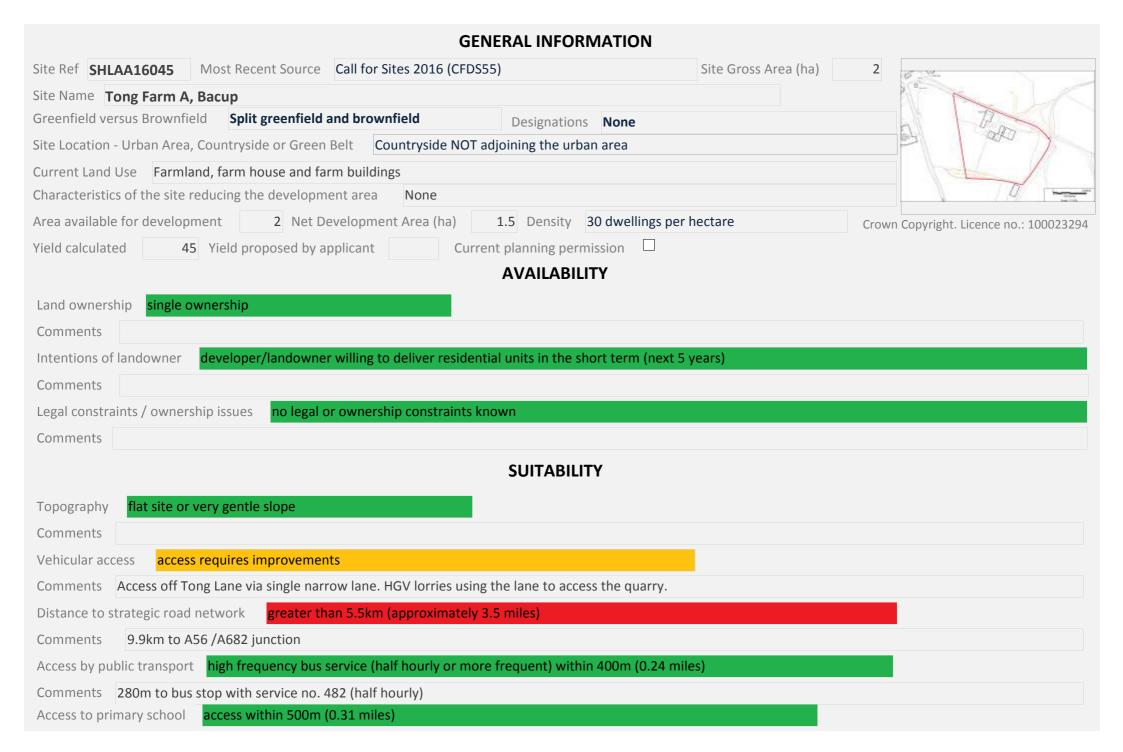
16 August 2018 Page 101 of 1050

Comments 715m to St Mary's Primary School
Access to secondary school access within 5km (approximately 3 miles)
Comments 3.7km to Fearns College
Access to GP surgery access within 1km (0.6 miles)
Comments 915m to Irwell Medical Practice
Access to a local centre or convenience shop access within 1.5km (approximately 1 mile)
Comments 900m to Bacup Town centre
Access to a park or play area access within 1.5km (approximately 1 mile)
Comments 600m to hawthorn Road Play Area
Flood risk flood zone 1 or low surface water flood risk
Comments A small pocket of low surface water flood risk is present on site
Ecological value not located in or adjacent to a Biological Heritage Site, Local Geodiversity Site or Core Area or Stepping Stone areas
Comments N/A
Recreational value presence of Public Rights Of Way or informal use
Recreational value comme Footpath on site although not registered as Public Right of Way.
Heritage assets site does not contain or adjoin a Listed Building and site is not within or adjoins a Conservation Area
Comments
Landscape value low landscape impact
Comments Within Settled Valleys landscape character type. The specific site assessment undertaken in 2015 identifies the site as suitable for development with mitigation
Land contamination no known issues
Comments
Mineral sterilisation if entirely within or partly within a Mineral Safeguarding Area or surface coal area
Comments May require further site investigation
Land instability if no known issues and situated in a low risk development area
Comments
Proximity to dangerous structures not within any HSE consultation zones
Comments

16 August 2018 Page 102 of 1050

Bad neighbour site in residential or retail area
Comments
Constraints due to utilities presence of utilities infrastructure on site that can affect development
Comments Sewers and electric sub station on site. The electric sub station has been excluded from the net development area
ACHIEVABILITY
Extra costs of development no extra costs to what is normally required (e.g. planning conditions, affordable housing, planning obligations)
Comments Landscape mitigation.
Market are low value market area (£150/sqm)
Comments
CONCLUSION
Availability summary Available in medium to long term
Justification The landowner is willing to develop the site, however an unilateral agreement has been signed for the site to be maintained as an open space.
Suitability summary Suitable now
The site is situated further than 5.5km / 3.5 miles from a strategic road network but is has good access to public transport. All local services are accessible by walk except the secondary school which can be accessed by public transport. The site is situated within the Settled Valley landscape character type but landscape mitigation is recommended by the site landscape assessment undertaken in 2015. The site is considered to be suitable now for housing development.
Viability and achievability summary Achievable now
The site is situated in a low value market area, however no significant costs are associated with the development of the site, therefore it is considered viable. The development is regarded as achievable in the short term.
Conclusion Developable in the medium to long term (within 6 to 10 years, or after 10 years)
Justification The site is considered developable in the long term.
Delivery (next 5 years) 0 Delivery (6 to 10 years) 0 Delivery (11 to 15 years) 21

16 August 2018 Page 103 of 1050



16 August 2018 Page 104 of 1050

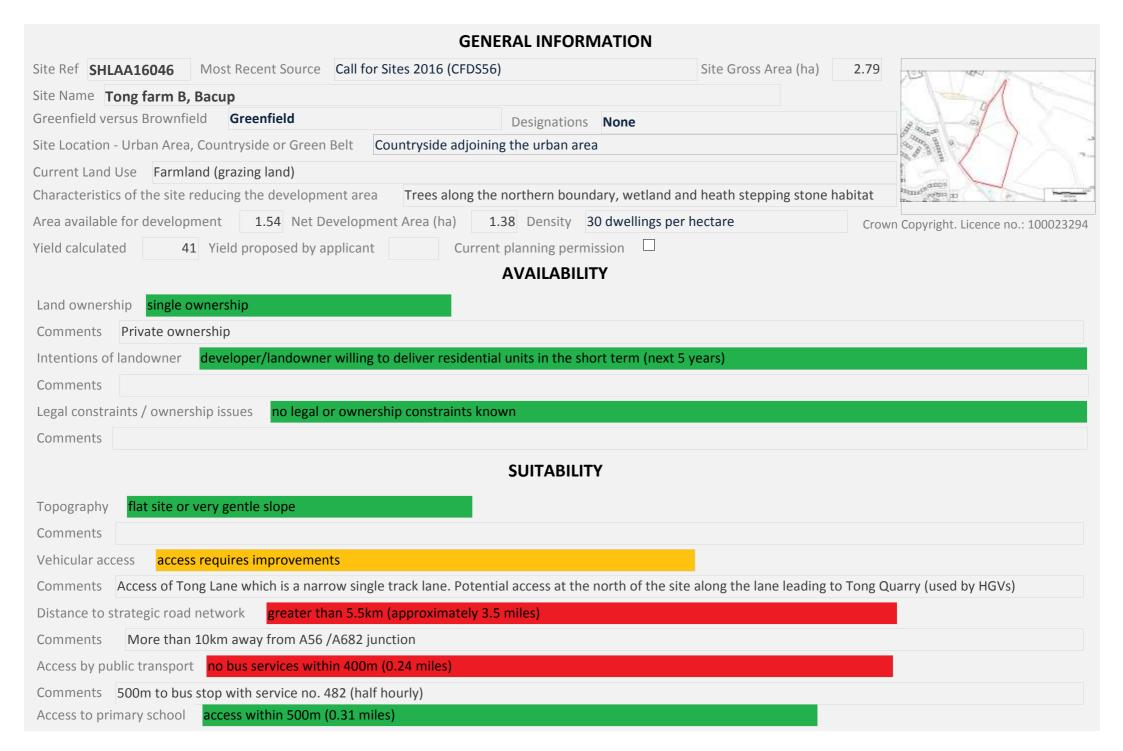
Comments Within 300m to St Mary's Primary School
Access to secondary school access within 5km (approximately 3 miles)
Comments 4.9km to Fearns College
Access to GP surgery access within 3km (1.8 miles)
Comments 1.4km to Irwell Medical Practice
Access to a local centre or convenience shop access within 1.5km (approximately 1 mile)
Comments 1.1km to convenience shop on South Street
Access to a park or play area access within 1.5km (approximately 1 mile)
Comments 880m to Hawthorn Road play area
Flood risk flood zone 1 or low surface water flood risk
Comments Small pockets of low risk surface water flooding are affecting the site. The access is affected by medium risk of surface water flooding.
Ecological value not located in or adjacent to a Biological Heritage Site, Local Geodiversity Site or Core Area or Stepping Stone areas
Comments N/A
Recreational value presence of Public Rights Of Way or informal use
Recreational value comme Public rights of way along the site's boundaries
Heritage assets site does not contain or adjoin a Listed Building and site is not within or adjoins a Conservation Area
Comments
Landscape value high landscape impact
Comments Part of the site is in the Moorland Fringe and part is in the Settled Valley landscape character type. The landscape assessment study undertook in 2015 concludes that a large part of the site is not suitable for development on landscape grounds
Land contamination potential contamination issues or known issues but capable of remediation
Comments
Mineral sterilisation if entirely within or partly within a Mineral Safeguarding Area or surface coal area
Comments May require further site investigation
Land instability if severe instability issues or entirely or partly within a high risk development area
Comments May require further site investigation or a coal mining risk assessment
Proximity to dangerous structures not within any HSE consultation zones

16 August 2018 Page 105 of 1050

Comments
Bad neighbour site in residential or retail area
Comments Surrounded by farmland
Constraints due to utilities no known utilities infrastructure on site
Comments
ACHIEVABILITY
Extra costs of development if some extra costs required
Comments Access requires improvements. Demolition of agricultural buildings. Coal risk assessment. Landscape assessment and mitigation
Market are low value market area (£150/sqm)
Comments
CONCLUSION
Availability summary Available now
Justification The landowner has expressed an interest to develop the site for housing in the next five years (call for sites 2011 and 2016). The site is considered available in the short term.
Suitability summary Suitable in medium to long term
The vehicular access requires improvements. The lane is also used by HGVs going to the quarry. The site is situated further than 5.5 km / 3.5 miles away from a strategic road, however there is good access to public transport. The primary school is situated near the site and other services are within he medium range of access. There are potential contamination therefore further assessment is required. A coal risk assessment is needed as part of the site is within a high risk development area. Also, the site is in a prominent location and partly within the moorland fringe, the landscape study undertook in 2015 considered that approximately 75% of the site is not suitable for development on landscape ground. Some mitigation would be required to prevent strong negative impact on the landscape. The site is suitable in the medium term subject to the constraints identified being adequately addressed.
Viability and achievability summary Achievable now
A farm house is present on site which can be reconverted into dwellings. Farm buildings are also present which would require demolition. Extra costs are associated with the access improvements, buildings demolition and landscape and land contamination assessment. If the viability study demonstrates that the development is not viable, flexibility can be applied to the affordable housing requirement and planning obligations. The site is therefore considered viable. The development is considered achievable in the short term.
Conclusion Developable in the medium to long term (within 6 to 10 years, or after 10 years)
Justification The site is considered developable in the medium term (6 to 10 years).
Delivery (next 5 years) 0 Delivery (6 to 10 years) 45 Delivery (11 to 15 years) 0

16 August 2018 Page 106 of 1050

16 August 2018 Page 107 of 1050



16 August 2018 Page 108 of 1050

Comments 500m to St Mary's Primary School
Access to secondary school no access within 5km (approximately 3 miles)
Comments 5.1km to Fearns College
Access to GP surgery access within 3km (1.8 miles)
Comments 1.6km to Irwell Medical Practice
Access to a local centre or convenience shop access within 1.5km (approximately 1 mile)
Comments 1.3km to convenience store on South Street
Access to a park or play area access within 1.5km (approximately 1 mile)
Comments 1.1km to Hawthorn Road play area
Flood risk flood zone 1 or low surface water flood risk
Comments Small pockets of low surface water flood risk on site
Ecological value located in a Biological Heritage Site, Local Geodiversity Site or Core Area or Stepping Stone areas
Comments The Wetland and Heath Stepping Stone Habitat area has been excluded from the area available for development.
Recreational value presence of Public Rights Of Way or informal use
Recreational value comme Public right of way going through the site
Heritage assets site does not contain or adjoin a Listed Building and site is not within or adjoins a Conservation Area
Comments
Landscape value high landscape impact
Comments Site within Moorland Fringe. The landscape assessment study (2015) concluded that the site is not suitable for development on landscape grounds.
Land contamination potential contamination issues or known issues but capable of remediation
Comments
Mineral sterilisation if entirely within or partly within a Mineral Safeguarding Area or surface coal area
Comments May require further site investigation
Land instability if severe instability issues or entirely or partly within a high risk development area
Comments May require further site investigation or a coal mining risk assessment
Proximity to dangerous structures not within any HSE consultation zones
Comments

16 August 2018 Page 109 of 1050

Bad neighbour site in an industrial or employment area
Comments Site situated in proximity of Tong Quarry
Constraints due to utilities no known utilities infrastructure on site
Comments
ACHIEVABILITY
Extra costs of development if some extra costs required
Comments Improvement of the vehicular access. Coal risk assessment. Landscape and land contamination assessment.
Market are low value market area (£150/sqm)
Comments
CONCLUSION
Availability summary Available now
Justification The landowner has expressed an interest to develop the site for housing in the short term (call for sites 2011 and 2016).
Suitability summary Suitable in medium to long term
The access requires improvement. The site is situated further than 5.5km /3.5 miles to a strategic road and has not access to public transport within 400m. The closest bus stop is within 500m which is accessible by walk. The primary school, Bacup town centre and a play area are within walking distance, the GP surgery and the secondary school are accessible by public transport. The Wetland and heath Stepping Stone Habitat has been excluded from the area available for development. The Public Rights of Way should be retained on site. Further assessments are required regarding landscape, land contamination and coal risk. The site is situated near the active Tong Quarry, thus the HGVs traffic can cause disturbance to future residents. The site can be suitable in the medium term provided that the constraints area adequately addressed.
Viability and achievability summary Achievable now
The development of the site required some extra costs. Since the land is within a low value market area, more flexibility can be applied to the affordable housing requirement and planning obligations if it is demonstrated that the site is not viable. The site is thus considered viable. The development is considered achievable in the short term.
Conclusion Developable in the medium to long term (within 6 to 10 years, or after 10 years)
Justification The site is considered developable in the medium term.
Delivery (next 5 years) 0 Delivery (6 to 10 years) 41 Delivery (11 to 15 years) 0

16 August 2018 Page 110 of 1050

GENERAL INFORMATION

Site Ref SHLAA16047 Most Recent Source Officer Suggestion	Site Gross Area (ha) 1.41
Site Name To the west of Tong Farm, Bacup	
Greenfield versus Brownfield Greenfield Designations None	The Date of the last of the la
Site Location - Urban Area, Countryside or Green Belt Countryside adjoining the urban area	
Current Land Use Grazing land	
Characteristics of the site reducing the development area	the southern part of the site
Area available for development 1.15 Net Development Area (ha) 1.03 Density 30 dwell	llings per hectare Crown Copyright. Licence no.: 100023294
Yield calculated 31 Yield proposed by applicant 33 Current planning permission	
AVAILABILITY	
Land ownership multiple ownership	
Comments Private ownership	
Intentions of landowner developer/landowner willing to deliver residential units in the short term	n (next 5 years)
One of the landowner has expressed an interest in developing the site (1.15ha) but the application has been submitted (2018/0271) for 33 dwellings on land excluding souther	
Legal constraints / ownership issues ownership constraints or ransom strip issues that can be reso	olved in the medium to long term
Comments Rights associated with the land title	
SUITABILITY	
Topography flat site or very gentle slope	
Comments	
Vehicular access access requires improvements	
Comments Access off Tong Lane would require improvements as it is a single track lane	
Distance to strategic road network greater than 5.5km (approximately 3.5 miles)	
Comments 9.8km to A56 / A682 junction	
Access by public transport high frequency bus service (half hourly or more frequent) within 400m ((0.24 miles)
Comments 100m to bus stop with service no. 482 (half hourly)	
Access to primary school access within 500m (0.31 miles)	

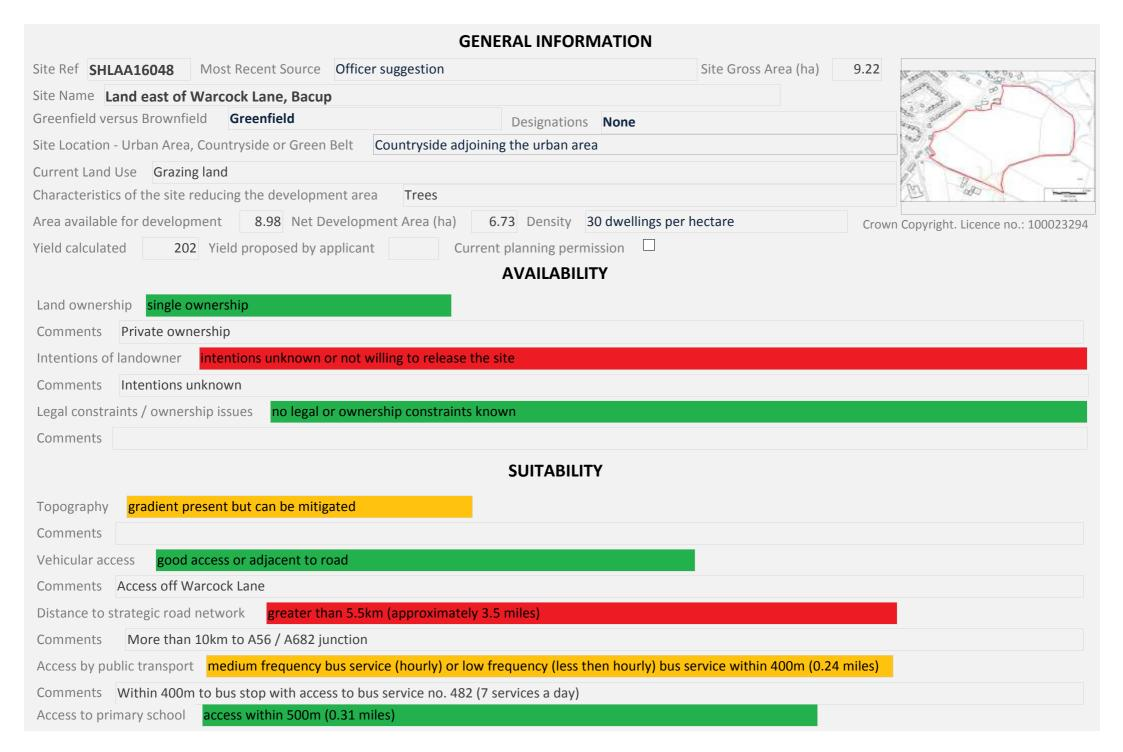
16 August 2018 Page 111 of 1050

Comments less than 100m to St Mary's Primary School
Access to secondary school access within 5km (approximately 3 miles)
Comments 4.7km to Fearns College
Access to GP surgery access within 3km (1.8 miles)
Comments 1.2km to Irwell medical Practice
Access to a local centre or convenience shop access within 1.5km (approximately 1 mile)
Comments 930m to convenience shop on South Street
Access to a park or play area access within 1.5km (approximately 1 mile)
Comments 700m to Hawthorn Road play area
Flood risk flood zone 1 or low surface water flood risk
Comments Small pockets of areas at low risk of surface water flooding. Medium surface water flood risk to the north of the site.
Ecological value not located in or adjacent to a Biological Heritage Site, Local Geodiversity Site or Core Area or Stepping Stone areas
Comments N/A
Recreational value no recreational value
Recreational value comme
Heritage assets site does not contain or adjoin a Listed Building and site is not within or adjoins a Conservation Area
Comments
Landscape value low landscape impact
Comments Mostly within Settled Valleys landscape character type, a small part of the site is within the Moorland Fringe character type. The landscape study (2015) concluded that the site is suitable for development.
Land contamination potential contamination issues or known issues but capable of remediation
Comments
Mineral sterilisation if entirely within or partly within a Mineral Safeguarding Area or surface coal area
Comments May require further site investigation
Land instability if severe instability issues or entirely or partly within a high risk development area
Comments May require further site investigation or a coal mining risk assessment
Proximity to dangerous structures not within any HSE consultation zones

16 August 2018 Page 112 of 1050

Comments
Bad neighbour site in residential or retail area
Comments Primary school to the west of the site, residential properties to the north and south, farmland to the east
Constraints due to utilities no known utilities infrastructure on site
Comments
ACHIEVABILITY
Extra costs of development if some extra costs required
Comments Vehicular access requires improvements. Further assessment needed regarding potential land contamination, and coal mining risk assessment needed.
Market are low value market area (£150/sqm)
Comments Attractive area at the edge of Bacup settlement.
CONCLUSION
Availability summary Available now
One of the landowner has expressed an interest to develop the site for housing (call for sites 2011 and 2016). The intentions of the second landowner are unknown, so the available area for development should be reduced to 1.15ha and the net development area to 1.03 ha providing a yield of 31 dwellings.
Suitability summary Suitable now
The vehicular access requires improvements. The site is situated further away than 5.5 km / 3.5 miles from a strategic road network, but it has good access to public transport. Local services are accessible by walk, except the GP surgery and the secondary school which can be accessible on public transport. There are potential land contamination issues therefore an assessment will be required. The site is considered suitable in the short term provided that the constraints identified can be appropriately addressed.
Viability and achievability summary Achievable now
Justification There are extra costs associated with the development of the site (e.g. vehicular access improvements, land contamination assessment) and the site is situated in a low market area. The development is therefore considered marginally viable, and achievable in the short to medium term.
Conclusion Deliverable in the next 5 years
Justification The site is deliverable in the short term.
Delivery (next 5 years) 31 Delivery (6 to 10 years) 0 Delivery (11 to 15 years) 0

16 August 2018 Page 113 of 1050



16 August 2018 Page 114 of 1050

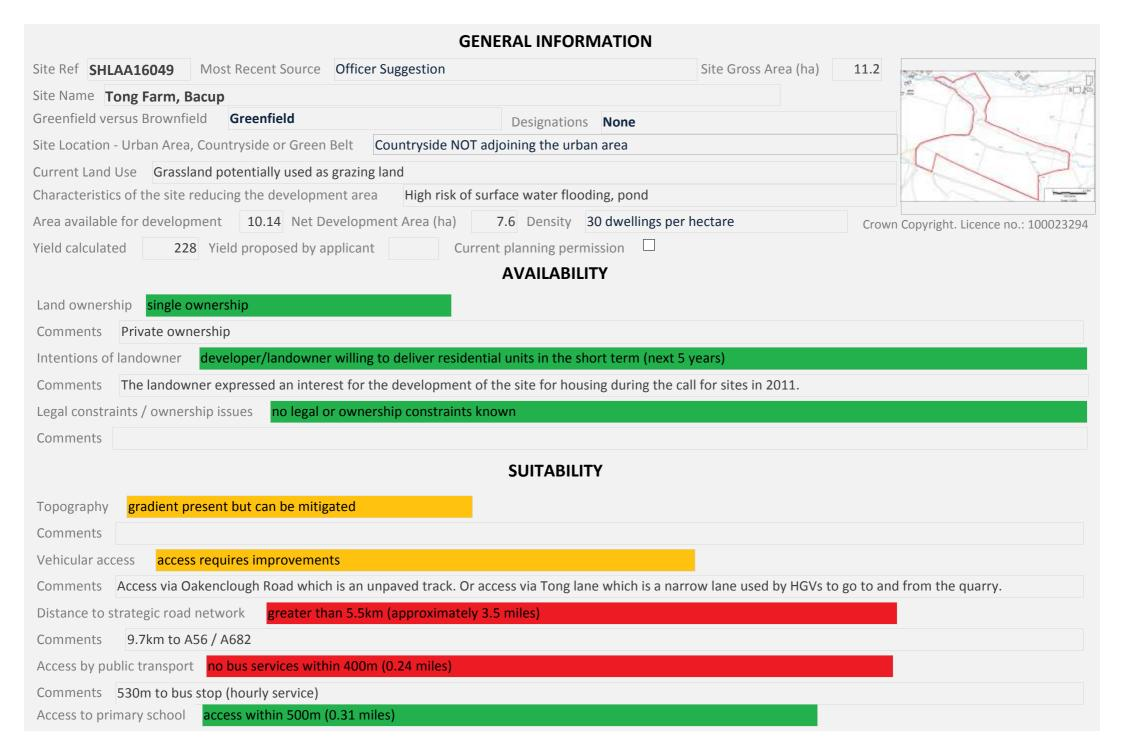
Comments Within 400m to St Mary's primary School
Access to secondary school access within 5km (approximately 3 miles)
Comments within 5km to Fearns College
Access to GP surgery access within 3km (1.8 miles)
Comments within 1.5km to GP surgery
Access to a local centre or convenience shop access within 1.5km (approximately 1 mile)
Comments within 1.2km to convenience shop on South street
Access to a park or play area access within 1.5km (approximately 1 mile)
Comments within 900m to Hawthorn Road play area
Flood risk flood zone 1 or low surface water flood risk
Comments Small pockets of land affected by low surface water flood risk. There is a high risk of surface water flooding along the northern boundary of the site but this can be excluded from the area available for development.
Ecological value not located in or adjacent to a Biological Heritage Site, Local Geodiversity Site or Core Area or Stepping Stone areas
Comments N/A
Recreational value presence of Public Rights Of Way or informal use
Recreational value comme Public Rights of Way crisscrossing the site
Heritage assets site contains or adjoins a Listed Building
Comments Listed Buildings on Oakenclough Road (no. 38 and 40)
Landscape value medium landscape impact
Comments The site is largely within the Moorland Fringe and partly within the Settled Valleys landscape character type.
Land contamination potential contamination issues or known issues but capable of remediation
Comments
Mineral sterilisation if entirely within or partly within a Mineral Safeguarding Area or surface coal area
Comments May require further site investigation
Land instability if severe instability issues or entirely or partly within a high risk development area
Comments May require further site investigation or a coal mining risk assessment
Proximity to dangerous structures not within any HSE consultation zones

16 August 2018 Page 115 of 1050

Comments	
Bad neighbour site in residential or retail area	
Comments Residential area, farms and grazing land	
Constraints due to utilities no known utilities infrastructure on site	
Comments	
A	CHIEVABILITY
Extra costs of development if some extra costs required	
Comments Extra costs are associated with the development of the site (e.g. la	nd engineering, coal risk assessment, landscape, heritage and land contamination assessments).
Market are low value market area (£150/sqm)	
Comments	
	CONCLUSION
Availability summary Available in medium to long term	
Justification The intentions of the landowner ares unknown. The site is not av	ailable now but can become available in the future.
Suitability summary Suitable in medium to long term	
strategic road network, however the site is situated in proximity walk, except the GP surgery and the secondary school which can maintained. There are 2 Listed Buildings on Oakenclough Road, the quality of the materials used. The site is in a prominent locati are potential land contamination issues, thus further assessment	works prior to development. The site is situated further away than 5.5 km/3.5 miles from a to a bus stop with 7 services a day to Rawtenstall and Bury. Local services are accessible by the accessed by public transport. Several public rights of way are present on site and should be nerefore further assessment is required and particular attention will be given to the design and on and largely within the Moorland Fringe, therefore a landscape assessment is required. There will be needed. in the medium to long term, provided that the constraints are adequately addressed.
Viability and achievability summary Achievable in medium to long term	
flexibility can be applied to the affordable housing requirement a	te is situated in a low value market area. It is demonstrated that the site is not viable then nd planning obligations. The site is considered viable in the short term. Part of the development ever the remainder of the site can be achieved in the medium term (100 dwellings) and long
Conclusion Developable in the medium to long term (within 6 to 10 years, or	after 10 years)
Justification The site is developable in the long term.	
Delivery (next 5 years) 0 Delivery (6 to 10 years) 0 Delivery	(11 to 15 years) 60

16 August 2018 Page 116 of 1050

16 August 2018 Page 117 of 1050



16 August 2018 Page 118 of 1050

Comments 500m to Bacup St Mary's Roman Catholic Primary School
Access to secondary school access within 5km (approximately 3 miles)
Comments 4.7 km to Fearns College
Access to GP surgery access within 3km (1.8 miles)
Comments 1.2km to Irwell Medical Practice
Access to a local centre or convenience shop access within 1.5km (approximately 1 mile)
Comments 1km to Bacup Town Centre
Access to a park or play area access within 300m (0.18 miles)
Comments Within 200m to open space off Warcock Lane and Greave Clough Drive
Flood risk less than 50% in flood zone 2 or affected by medium surface water flood risk
Comments Some areas at risk of medium and low surface water flood risk. The areas at high risk of surface water flooding have been excluded from the net development area.
Ecological value not located in or adjacent to a Biological Heritage Site, Local Geodiversity Site or Core Area or Stepping Stone areas
Comments Grassland, wetland and heath corridor
Recreational value presence of Public Rights Of Way or informal use
Recreational value comme Various public rights of way crisscrossing the site
Heritage assets site contains or adjoins a Listed Building
Comments Listed Buildings at 38-40 Oakenclough Road
Landscape value medium landscape impact
Comments Site is within Moorland Fringe
Land contamination potential contamination issues or known issues but capable of remediation
Comments
Mineral sterilisation if entirely within or partly within a Mineral Safeguarding Area or surface coal area
Comments May require further site investigation
Land instability if severe instability issues or entirely or partly within a high risk development area
Comments May require further site investigation or a coal mining risk assessment
Proximity to dangerous structures not within any HSE consultation zones

16 August 2018 Page 119 of 1050

Comments
Bad neighbour site in mixed-use area (employment and residential area)
Comments Surrounded by farmland. Active quarry located to the south of the site.
Constraints due to utilities no known utilities infrastructure on site
Comments
ACHIEVABILITY
Extra costs of development if significant extra costs required
Comments Land engineering due to the slope gradient, improvement of the access, surface water flood risk mitigation, heritage impact assessment, landscape and land contamination assessment / mitigation, coal risk assessment.
Market are low value market area (£150/sqm)
Comments
CONCLUSION
Availability summary Available now
Justification The site is available for development as the landowner expressed an interest to develop the site during the call for sites (2011).
Suitability summary Suitable in medium to long term
There is a slope gradient on the site this land engineering work is likely to be required prior to development. The vehicular access is poor and requires improvements. The site is situated further than 5.5km / 3.5 miles away from a strategic road network and there is no public transport available within 400m. The closest bus stop is within 530m, which is within walking distance, but has only an hourly service, thus future residents will be reliant on the use of private car. Most local services are accessible by walk, except the secondary school and GP surgery. There are some areas affected by medium and low surface water flooding that will require mitigation. There are several public rights of way within the site that would need to be maintained. There are two Listed Buildings on Oakenclough Road, therefore an assessment of the impact of a development on the heritage assets is recommended. The site is within the Moorland Fringe landscape character type thus a landscape assessment is required. Furthermore, there are potential land contamination issues on the site, thus a land contamination will be needed. The site is partly within the Coal high risk development area and therefore a coal risk assessment is required. There is an active quarry to the south of the site that can reduce the amenity of the site due to dust and noise generated by the quarry activities. The site is not considered suitable now but can become suitable in the long term.
Viability and achievability summary Achievable in medium to long term
There are significant extra costs associated with the development of the site and it is situated in a low market value area, thus the site is not considered viable now. Development can be achieved in the long term.
Conclusion Developable in the medium to long term (within 6 to 10 years, or after 10 years)

16 August 2018 Page 120 of 1050

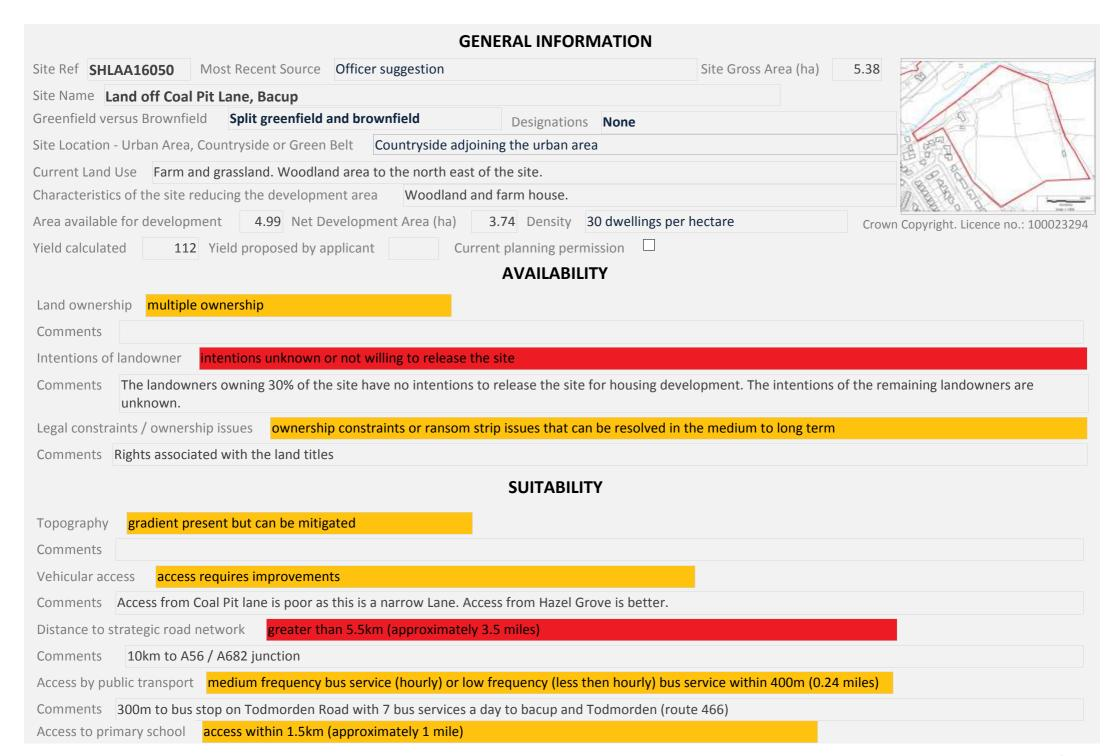
Justification The site is considered developable in the long term.

Delivery (next 5 years) 0 Delivery (6 to 10 years)

O Delivery (11 to 15 years)

60

16 August 2018 Page 121 of 1050



16 August 2018 Page 122 of 1050

Comments 660m to Bacup Britannia Primary School
Access to secondary school access within 5km (approximately 3 miles)
Comments 4.6km to Fearns College
Access to GP surgery access within 3km (1.8 miles)
Comments 1.3km to Irwell Medical Practice
Access to a local centre or convenience shop access within 1.5km (approximately 1 mile)
Comments 1.1km to Bacup Town Centre
Access to a park or play area access within 300m (0.18 miles)
Comments 260m to open space off Greave Close Clough
Flood risk flood zone 1 or low surface water flood risk
Comments Small parts of the site affected by low surface water flood risk
Ecological value not located in or adjacent to a Biological Heritage Site, Local Geodiversity Site or Core Area or Stepping Stone areas
Comments Grassland Corridor
Recreational value presence of Public Rights Of Way or informal use
Recreational value comme Public rights of way going through the site
Heritage assets site does not contain or adjoin a Listed Building and site is not within or adjoins a Conservation Area
Comments
Landscape value low landscape impact
Comments Site is within Settled valleys landscape character type
Land contamination potential contamination issues or known issues but capable of remediation
Comments Previous mining activities and coal storage
Mineral sterilisation if entirely within or partly within a Mineral Safeguarding Area or surface coal area
Comments May require further site investigation
Land instability if severe instability issues or entirely or partly within a high risk development area
Comments May require further site investigation or a coal mining risk assessment
Proximity to dangerous structures not within any HSE consultation zones

16 August 2018 Page 123 of 1050

Comments
Bad neighbour site in residential or retail area
Comments Woodland to the north and wooded area to the east, grassland to the south and residential properties to the west
Constraints due to utilities no known utilities infrastructure on site
Comments
ACHIEVABILITY
Extra costs of development if some extra costs required
Comments Land engineering due to slope gradient. Improvement of the access. Land contamination and stability survey.
Market are low value market area (£150/sqm)
Comments
CONCLUSION
Availability summary Available in medium to long term
Justification The site is in multiple ownerships and landowners owning 30% of the site are not willin to release the site for development. The intentions of the other landowners are unknown. Therefore site is not available now but part of the site can become available in the future.
Suitability summary Suitable in medium to long term
There is a slope gradient on site thus land engineering are likely to be required on site. The access from Coal Pit lane is poor, however the access via Hazel Grove is good but will require improvements. The site is situated further than 5.5 km / 3.5 miles away from a strategic road but within proximity to a bus service to Bacup and Todmorden. Local services are accessible by walk except the secondary school and GP surgery. The public footpaths would need to be maintained. Further assessments are required including a coal risk assessment, a land contamination and land stability assessments due to the mining history of the site. The site is considered suitable in the medium term subject to the constraints identified being adequately addressed.
Viability and achievability summary Achievable in medium to long term
There are extra costs associated with the development and the site is situated in a low value market area. If it is demonstrated that the site is unviable, then the affordable housing requirement and planning obligations can be negotiated. The site is considered viable in the medium term. The site is not currently achievable, as the owners intentions are unknown, but the site can become achievable in the long term.
Conclusion Developable in the medium to long term (within 6 to 10 years, or after 10 years)
Justification The site is considered to be developable in the long term.
Delivery (next 5 years) 0 Delivery (6 to 10 years) 0 Delivery (11 to 15 years) 60

16 August 2018 Page 124 of 1050

GENERAL INFORMATION

Site Ref SHLAA16055 Most Recent Source SHLAA 2015	Site Gross Area (ha)	0.71
Site Name Land at Rossendale Crescent/Greave Clough Lane, Bacup		\$ 50 B B
Greenfield versus Brownfield Greenfield De	signations Greenland and Recreation Area	
Site Location - Urban Area, Countryside or Green Belt Urban Boundary		7295
Current Land Use Open space		50
Characteristics of the site reducing the development area None		
Area available for development 0.71 Net Development Area (ha) 0.63	Density 30 dwellings per hectare	Crown Copyright. Licence no.: 10002329
Yield calculated 19 Yield proposed by applicant Current plan	ning permission \Box	
AVA	AILABILITY	
Land ownership single ownership		
Comments Public ownership (Rossendale Borough Council)		
Intentions of landowner developer/landowner willing to deliver residential unit	s in the short term (next 5 years)	
Comments The landowner is willing to release the site for housing development	t. The developer has not expressed an interest to c	develop the site in the short term.
Legal constraints / ownership issues no legal or ownership constraints known		
Comments		
SU	ITABILITY	
Topography flat site or very gentle slope		
Comments		
Vehicular access good access or adjacent to road		
Comments Good access via Rossendale Crescent or Warcock Lane		
Distance to strategic road network greater than 5.5km (approximately 3.5 mile	s)	
Comments More than 6km to A56/ A682 junction		
Access by public transport medium frequency bus service (hourly) or low frequency	ncy (less then hourly) bus service within 400m (0.2	24 miles)
Comments 300m to Tong Lane with bus stop for service no. 482 to Rawtenstall a	and Bury (7 servces a day)	
Access to primary school access within 500m (0.31 miles)		

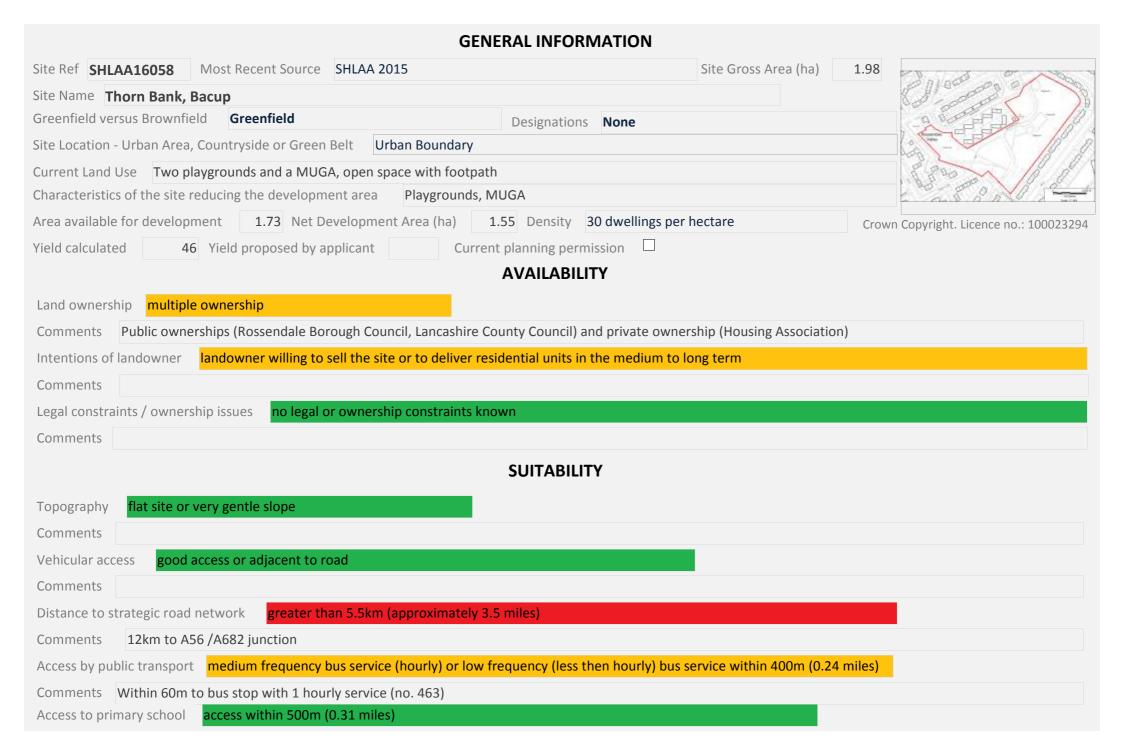
16 August 2018 Page 125 of 1050

Comments 2 prima	ry schools within 500m
Access to secondary s	school access within 5km (approximately 3 miles)
Comments 3.5km t	o Fearns College
Access to GP surgery	access within 1km (0.6 miles)
Comments 800m to	o Irwell Medical Practice
Access to a local cent	rre or convenience shop access within 1.5km (approximately 1 mile)
Comments 600m to	o convenience shop on South Street
Access to a park or pl	lay area access within 300m (0.18 miles)
Comments 200m to	o playground at Rossendale Crescent
Flood risk flood zo	ne 1 or low surface water flood risk
Comments Warcoc	k Lane and Rossendale Crescent at low risk of flooding by surface water
Ecological value no	t located in or adjacent to a Biological Heritage Site, Local Geodiversity Site or Core Area or Stepping Stone areas
Comments N/A	
Recreational value	site within or contains park, play area or playing pitch currently in use
Recreational value co	Used as informal kickabout area, but designated as a recreation area
Heritage assets site	e does not contain or adjoin a Listed Building and site is not within or adjoins a Conservation Area
Comments Listed Bu	uildings at no. 38 and 40 Oakenclough Road within 80m
Landscape value lo	ow landscape impact
Comments Within I	Industrial Age landscape character type
Land contamination	· · · · · · · · · · · · · · · · · · ·
	s use as mill lodges, subsequenity filled in.
Mineral sterilisation	if entirely within or partly within a Mineral Safeguarding Area or surface coal area
	uire further site investigation
	vere instability issues or entirely or partly within a high risk development area
	uire further site investigation or a coal mining risk assessment
Proximity to dangero	us structures not within any HSE consultation zones
Comments	

16 August 2018 Page 126 of 1050

Bad neighbour site in residential or retail area	
Comments Sub-urban character	
Constraints due to utilities no known utilities infrastructure on site	
Comments	
ACHIEVABILITY	
Extra costs of development if some extra costs required	
Comments Coal risk assessment required and land contamination survey. Beacuse of previous use as mill lodges, attention would need to be given to any foundations.	
Market are low value market area (£150/sqm)	
Comments	
CONCLUSION	
Availability summary Available now	
Justification The landowner is willing to release the site for housing development.	
Suitability summary Not suitable	
The site is situated further than 5.5 km /3.5 miles away from a strategic road network, but the closest bus stop is situated within 5 min walk with an hourly service. All local services are available within walking distances except the secondary school which can be accessed by public transport. The site is a designated recreation area and is in current use. A coal risk assessment is required as the site is situated within a high risk development area and land contamination surv is recommended as there are potential contamination and land satbility issues. The site is currently used as a recreational open space and is not considered suitable for housing development.	
Viability and achievability summary Achievable now	
Some extra costs are identified for the development of the site and the land is situated in a low value market area. If it is demonstrated that the site is not viable, then the affordable housing requirement and planning obligations can be negotiated. The housing association has not expressed an interest to develop the land in the short term. The site is considered viable and achievable in the short term.	
Conclusion Not developable or not to be included in the SHLAA	
The site is not considered developable as it is an open space in active use for recreational purposes. The site has also potential contamination and land satbility issues.	/
Delivery (next 5 years) 0 Delivery (6 to 10 years) 0 Delivery (11 to 15 years) 0	

16 August 2018 Page 127 of 1050



16 August 2018 Page 128 of 1050

Comments Bacup St Mary's primary school within 400m
Access to secondary school access within 5km (approximately 3 miles)
Comments 3km to Fearns College
Access to GP surgery access within 1km (0.6 miles)
Comments 500m to Irwell Medical Centre
Access to a local centre or convenience shop access within 500m (0.31 miles)
Comments 230m to convenience store on South Street
Access to a park or play area access within 300m (0.18 miles)
Comments Adjacent to play area and MUGA
Flood risk flood zone 1 or low surface water flood risk
Comments Parts of the site is within a low risk area of surface water flooding
Ecological value not located in or adjacent to a Biological Heritage Site, Local Geodiversity Site or Core Area or Stepping Stone areas
Comments N/A
Recreational value site within or contains park, play area or playing pitch currently in use
Recreational value comme Open space. The play areas and MUGA have been excluded from the developable area.
Heritage assets site does not contain or adjoin a Listed Building and site is not within or adjoins a Conservation Area
Comments
Landscape value low landscape impact
Comments Within Industrial Age landscape character type
Land contamination potential contamination issues or known issues but capable of remediation
Comments Potential contamination on a small part of the site
Mineral sterilisation if entirely within or partly within a Mineral Safeguarding Area or surface coal area
Comments May require further site investigation
Land instability if no known issues and situated in a low risk development area
Comments
Proximity to dangerous structures not within any HSE consultation zones
Comments

16 August 2018 Page 129 of 1050

Bad neighbour site in residential or retail area
Comments Surrounded by residential properties
Constraints due to utilities presence of utilities infrastructure on site that can affect development
Comments Sewers present on site
ACHIEVABILITY
Extra costs of development if some extra costs required
Comments A land contamination survey is required.
Market are low value market area (£150/sqm)
Comments
CONCLUSION
Availability summary Available in medium to long term
Justification The site is in multiple ownerships, some of the landowner have not expressed a strong interest in developing the site for housing use.
Suitability summary Suitable now
The site is situated further than 5.5 km / 3.5 miles from a strategic road, however the closest bus stop is within 60 m from the site and provides access to an hourly service. Most local services are accessible within walking distance, except the secondary school that can be accessed via bus. The site contains play areas and a MUGA that should be retained. There are potential land contamination issues therefore further assessment is required. Some wastewater infrastructure are present underground thus it can constraint development. The site is considered suitable provided that the constraints identified are adequately addressed.
Viability and achievability summary Achievable now
Justification No significant costs are associated with the development of the site, but the site is within a low value market area. The site is considered viable. The development is considered to be achievable in the short term.
Conclusion Developable in the medium to long term (within 6 to 10 years, or after 10 years)
Justification The site is considered developable in the medium term. The number of dwellings has been reduced to reflect the playgrounds and MUGA currently on site and which would be kept as part of a residdential scheme.
Delivery (next 5 years) 0 Delivery (6 to 10 years) 46 Delivery (11 to 15 years) 0

16 August 2018 Page 130 of 1050

GENERAL INFORMATION

Site Ref SHLAA16059 Most Recent Source SHLAA 2015	Site Gross Area (ha)	0.47
Site Name Thorn Gardens, Bacup		The state of the s
Greenfield versus Brownfield Greenfield Designations None		
Site Location - Urban Area, Countryside or Green Belt Urban Boundary		5,007
Current Land Use Vacant land and partly open space		8 8 11 5000000
Characteristics of the site reducing the development area Steep area along Tong Lane		3/800 0000
Area available for development 0.13 Net Development Area (ha) 0.13 Density 30 dwellings p	er hectare	Crown Copyright. Licence no.: 100023294
Yield calculated 4 Yield proposed by applicant Current planning permission		
AVAILABILITY		
Land ownership single ownership		
Comments Private ownership (Housing Association)		
Intentions of landowner landowner willing to sell the site or to deliver residential units in the medium to	o long term	
Comments No objection to the site being develop for housing (comment received during the draft Site	Allocations and Developme	ent Management Policies DPD 2015)
Legal constraints / ownership issues no legal or ownership constraints known		
Comments		
SUITABILITY		
Topography gradient present but can be mitigated		
Comments Steep area along Tong Lane but flatter near Thorn Gardens		
Vehicular access good access or adjacent to road		
Comments		
Distance to strategic road network greater than 5.5km (approximately 3.5 miles)		
Comments 9.2km to A56 / A682 junction		
Access by public transport medium frequency bus service (hourly) or low frequency (less then hourly) but	us service within 400m (0.2	24 miles)
Comments 50m to bus stop with service no 463 (hourly)		
Access to primary school access within 500m (0.31 miles)		

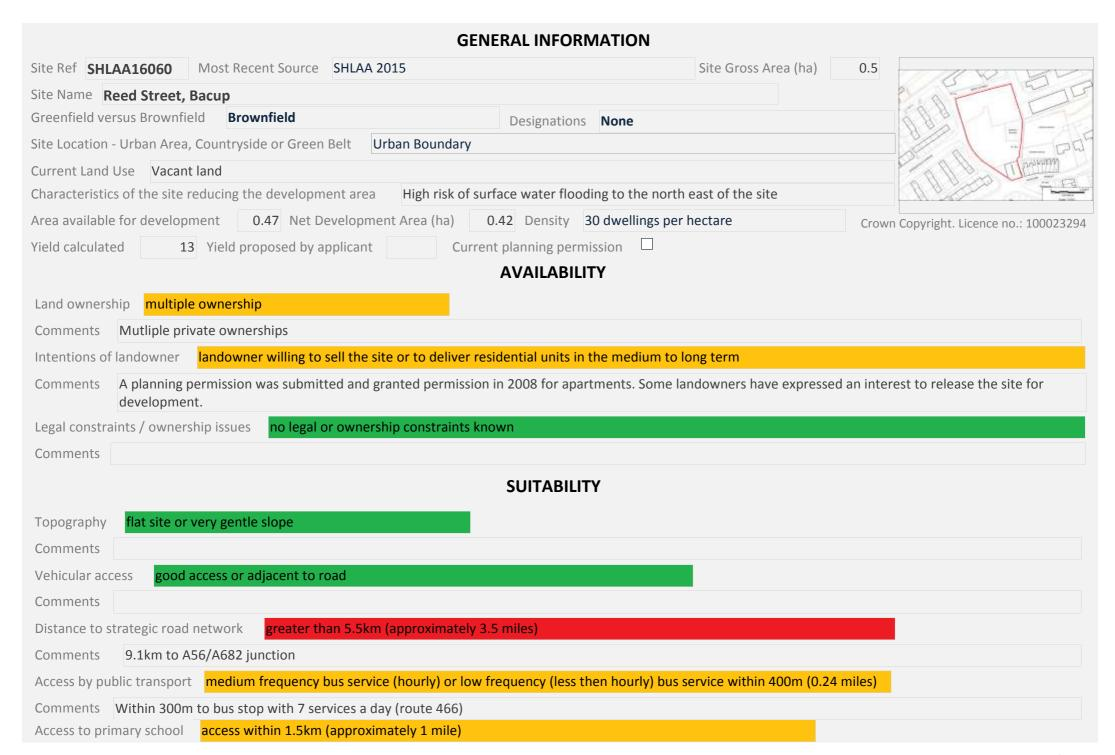
16 August 2018 Page 131 of 1050

Comments 500m to Bacup St Mary's primary school
Access to secondary school access within 5km (approximately 3 miles)
Comments 4km to Fearns College
Access to GP surgery access within 1km (0.6 miles)
Comments 630m to Irwell Medical Practice
Access to a local centre or convenience shop access within 500m (0.31 miles)
Comments 300m to convenience store on South Street
Access to a park or play area access within 300m (0.18 miles)
Comments 50m to Rossendale Valley Playground
Flood risk flood zone 1 or low surface water flood risk
Comments Some areas of the site are at low risk of surface water flooding. Tong Land is affected by high and medium surface water flood risk.
Ecological value not located in or adjacent to a Biological Heritage Site, Local Geodiversity Site or Core Area or Stepping Stone areas
Comments N/A
Recreational value presence of Public Rights Of Way or informal use
Recreational value comme Part of the site is likely to be in informal use (e.g. dog walking)
Heritage assets site does not contain or adjoin a Listed Building and site is not within or adjoins a Conservation Area
Comments
Landscape value low landscape impact
Comments Within Industrial Age landscape character type
Land contamination potential contamination issues or known issues but capable of remediation
Comments
Mineral sterilisation if entirely within or partly within a Mineral Safeguarding Area or surface coal area
Comments May require further site investigation
Land instability if no known issues and situated in a low risk development area
Comments
Proximity to dangerous structures not within any HSE consultation zones
Comments

16 August 2018 Page 132 of 1050

Pad naighbar	ur site in residential or retail area
Bad neighbou	
Comments	Residential properties
Constraints d	ue to utilities no known utilities infrastructure on site
Comments	
	ACHIEVABILITY
Extra costs of	development if some extra costs required
Comments L	and engineering due to slope gradient to the north of the site. Land contamination assessment.
Market are	ow value market area (£150/sqm)
Comments	
	CONCLUSION
Availability su	mmary Available now
	The site is in single public ownership, the landowner has no objection to the development of the site for housing (comments received during the draft Local Plan Part 2 consultation in 2015). The site is considered available now.
Suitability sun	nmary Not suitable
	The site is steep along Tong Lane, therefore potential development will be concentrated near Thorn Gardens whithin an area of 1.3ha. Considering 30 dwelings per hectare, the site would deliver 4 dwellings, which is below the threshold for inclusion in the SHLAA.
Viability and a	achievability summary Achievable in medium to long term
	Some extra costs are associated with the development of the site and the land is within a low value market area. The site is considered viable in the medium to long term. Therefore, the site can be achieved in the medium to long term.
Conclusion	Not developable or not to be included in the SHLAA
Justification	The developable area is too small, therefore the site should not be included in the SHLAA.
Delivery (next	5 years) 0 Delivery (6 to 10 years) 0 Delivery (11 to 15 years) 0

16 August 2018 Page 133 of 1050



16 August 2018 Page 134 of 1050

Comments 620m to Bacup St Mary's primary school
Access to secondary school access within 5km (approximately 3 miles)
Comments 3.9km to Fearns College
Access to GP surgery access within 1km (0.6 miles)
Comments 570m to Irwell Medical Practice
Access to a local centre or convenience shop access within 500m (0.31 miles)
Comments 150m to convenience store on South street
Access to a park or play area access within 1.5km (approximately 1 mile)
Comments 340m to open space off Earnshaw Road
Flood risk less than 50% in flood zone 2 or affected by medium surface water flood risk
Comments Small part of the site affected by high, medium and low risk of surface water flooding. The area at high risk of surface water flooding has been excluded from the developable area.
Ecological value not located in or adjacent to a Biological Heritage Site, Local Geodiversity Site or Core Area or Stepping Stone areas
Comments N/A
Recreational value presence of Public Rights Of Way or informal use
Recreational value comme Public footpath along the eastern boundary of the site
Heritage assets site does not contain or adjoin a Listed Building and site is not within or adjoins a Conservation Area
Comments no 10 and 11 Esther Place, off Todmorden Road within 80m to the site
Landscape value low landscape impact
Comments Within Industrial Age landscape character type
Land contamination potential contamination issues or known issues but capable of remediation
Comments
Mineral sterilisation if entirely within or partly within a Mineral Safeguarding Area or surface coal area
Comments May require further site investigation
Land instability if no known issues and situated in a low risk development area
Comments
Proximity to dangerous structures not within any HSE consultation zones

16 August 2018 Page 135 of 1050

Comments	
Bad neighbo	ur site in mixed-use area (employment and residential area)
Comments	Residential use to the west and south, business units to the east and north
Constraints	due to utilities no known utilities infrastructure on site
Comments	
	ACHIEVABILITY
Extra costs of	development if some extra costs required
Comments	Flood risk mitigation. Land contamination survey.
Market are	low value market area (£150/sqm)
Comments	
	CONCLUSION
Availability su	ummary Available in medium to long term
Justification	A planning permission was submitted in 2008 for residential apartments. Some landowners are willing to develop the site while the intentions of one landowner is unknown.
Suitability sur	mmary Suitable now
Justification	The site is situated further than 5.5 km /3.5 miles from a strategic road but an hourly bus service is accessible within walking distance. Most local services are accessible within walking distance except the secondary school that can be accessed by bus. There are surface water flooding risks to the north eastern part of the site. The area at high risk of surface water flooding has been excluded from the development area. The public footpath along the eastern boundary of the site should be maintained. There are potential land contamination issues therefore a further assessment is required. The site is surrounded by residential properties and businesses. The businesses are unlikely to affect the amenity of future residents as the garage, children nursery and offices not considered to generate pollution (including noise, light and smell). A planning permission was granted for the erection of 2 blocks of apartments (50 units) in 2008 (2008/0244) but has now expired. The site is considered suitable for housing development provided that the constraints are adequately addressed.
Viability and	achievability summary Achievable now
Justification	There are some extra costs associated with the development of the site and the land is within a low value market area. However, the site is non-the-less considered viable now and achievable in the short term.
Conclusion	Developable in the medium to long term (within 6 to 10 years, or after 10 years)
Justification	A planning permission was granted for the erection of 2 blocks of apartments (50 units) in 2008 (2008/0244) but has now expired. The site is considered suitable for housing development provided that the constraints are adequately addressed.
Delivery (nex	t 5 years) 13 Delivery (6 to 10 years) 0 Delivery (11 to 15 years) 0

16 August 2018 Page 136 of 1050

GENERAL INFORMATION

Site Ref SHLAA16062 Most Recent Source Proposed New Sites Site Gross Area (ha) 0.32	EF
Site Name Land off Alma Street, Bacup	18
Greenfield versus Brownfield Greenfield Designations None	1
Site Location - Urban Area, Countryside or Green Belt Urban Boundary	
Current Land Use Open space and wooded areas	1
Characteristics of the site reducing the development area Trees	WW.Rem
Area available for development 0.14 Net Development Area (ha) 0.14 Density 30 dwellings per hectare Crown Copyright. Licence no.: 1000	23294
Yield calculated 4 Yield proposed by applicant Current planning permission	
AVAILABILITY	
Land ownership single ownership	
Comments Public ownership (RBC)	
Intentions of landowner developer/landowner willing to deliver residential units in the short term (next 5 years)	
Comments Landower willing to release the site for development.	
Legal constraints / ownership issues no legal or ownership constraints known	
Comments Not all of the site is in freehold.	
SUITABILITY	
Topography gradient present but can be mitigated	
Comments Site sloping from Alma Street to South Street.	
Vehicular access good access or adjacent to road	
Comments Potential access off Alma Street or South Street	
Distance to strategic road network greater than 5.5km (approximately 3.5 miles)	
Comments Approximately 9km to A682 junction with A56	
Access by public transport high frequency bus service (half hourly or more frequent) within 400m (0.24 miles)	
Comments	
Access to primary school access within 1.5km (approximately 1 mile)	

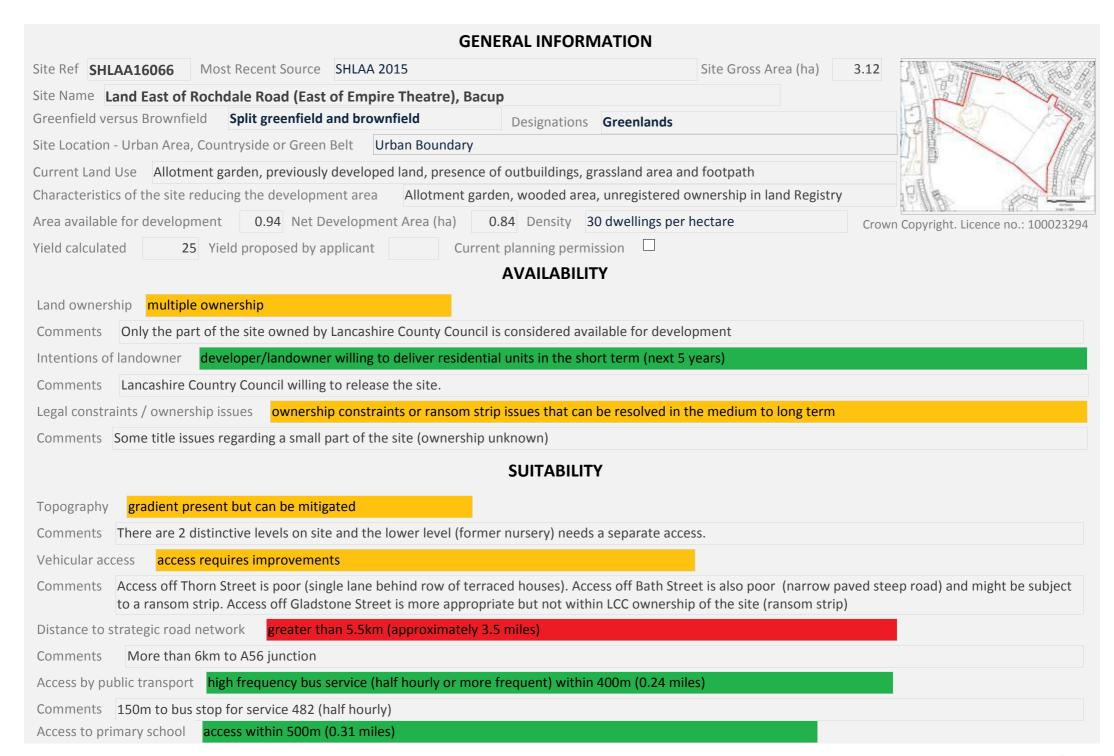
16 August 2018 Page 137 of 1050

Comments Approximately 600m to Thorn Primary; 1km to St Mary's Primary
Access to secondary school access within 5km (approximately 3 miles)
Comments Fearns 3.5km; BRGS 4.1km
Access to GP surgery access within 1km (0.6 miles)
Comments Irwell Medical Centre within 200m
Access to a local centre or convenience shop access within 500m (0.31 miles)
Comments Located in Bacup Town Centre - 250m to Morrisons
Access to a park or play area access within 1.5km (approximately 1 mile)
Comments 350m to Thornbank; 550m to Bankside Lane
Flood risk flood zone 1 or low surface water flood risk
Comments A small part of the site is affected by surface water flood risk (1 in a 1000 years event)
Ecological value not located in or adjacent to a Biological Heritage Site, Local Geodiversity Site or Core Area or Stepping Stone areas
Comments Treed area and single trees not protected by TPO
Recreational value no recreational value
Recreational value comme
Heritage assets site within or adjoins a Conservation Area
Comments Site adjoins Bacup Town centre Conservation Area and a cast iron wall to bridge is a listed structure situated within 50m
Landscape value low landscape impact
Comments Most of the site is within the Industrial Age landscape character type
Land contamination no known issues
Comments
Mineral sterilisation if entirely within or partly within a Mineral Safeguarding Area or surface coal area
Comments May require further site investigation
Land instability issues or entirely or partly within a high risk development area
Comments May require further site investigation or a coal mining risk assessment
Proximity to dangerous structures not within any HSE consultation zones
Comments

16 August 2018 Page 138 of 1050

Bad neighbour site in mixed-use area (employment and residential area)
Comments Surrounded by residential properties and a garage
Constraints due to utilities presence of utilities infrastructure on site that can affect development
Comments Sewer outfall on site
ACHIEVABILITY
Extra costs of development if some extra costs required
Comments Coal Mining Risk Assessment to ensure there are no risk associated with the mining legacy
Market are low value market area (£150/sqm)
Comments
CONCLUSION
Availability summary Available now
Justification The site is in public ownership and is available for release.
Suitability summary Not suitable
The site is situated far away from a strategic road network but has good access to quality bus route. A small part fo the site is within the Coal Authority high risk development area. Therefore a Coal Mining Risk Assessment is recommended. Hald of the site is covered by trees, although they are not protected by TPO, they should eb maintained as much as possible. The area available for development would host 4 dwellings are a density of 30 dwellings per hectare. Therefore the site is below the threshold of 5 dwellings and should not be included in the SHLAA.
Viability and achievability summary Achievable in medium to long term
Justification The site is situated in a low market value area and some extra costs are associated with the development (e.g. coal mining risk assessment), however it is considered that the development is viable. No developer has expressed an interest, thus the development is likely to be achieved in the medium to long term.
Conclusion Not developable or not to be included in the SHLAA
Justification The site is covered by mature trees and the area available for development is too small to be able to deliver 5 or more dwellings. Therefore the site should not be included in the SHLAA.
Delivery (next 5 years) 0 Delivery (6 to 10 years) 0 Delivery (11 to 15 years) 0

16 August 2018 Page 139 of 1050



16 August 2018 Page 140 of 1050

Comments 375m to St Mary's Primary School
Access to secondary school access within 5km (approximately 3 miles)
Comments 4.1km to Fearns Community Sports College
Access to GP surgery access within 1km (0.6 miles)
Comments 660m to Irwell Medical Practice
Access to a local centre or convenience shop access within 500m (0.31 miles)
Comments 350m to convenience store on South Street
Access to a park or play area access within 1.5km (approximately 1 mile)
Comments 340m to Hawthorn play area
Flood risk flood zone 1 or low surface water flood risk
Comments Small part of the site is affected by low risk of surface water flooding
Ecological value not located in or adjacent to a Biological Heritage Site, Local Geodiversity Site or Core Area or Stepping Stone areas
Comments
Recreational value no recreational value
Recreational value comme Public footpath to the south of the site
Heritage assets site within or adjoins a Conservation Area
Comments Adjoins Bacup Town Centre Conservation Area
Landscape value low landscape impact
Comments Settled Valleys landscape character type. The landscape study (2015) concluded that the site is suitable for development with mitigation.
Land contamination potential contamination issues or known issues but capable of remediation
Comments Known Issues but Capable of Remediation
Mineral sterilisation if entirely within or partly within a Mineral Safeguarding Area or surface coal area
Comments May require further site investigation
Land instability if severe instability issues or entirely or partly within a high risk development area
Comments May require further site investigation or a coal mining risk assessment
Proximity to dangerous structures not within any HSE consultation zones

16 August 2018 Page 141 of 1050

Comments
Bad neighbour site in residential or retail area
Comments Residential properties to the north, west and east and woodland area to the south
Constraints due to utilities presence of utilities infrastructure on site that can affect development
Comments Presence of sewers on site
ACHIEVABILITY
Extra costs of development if some extra costs required
Comments Works required on access. Coal risk assessment and land contamination reports needed.
Market are low value market area (£150/sqm)
Comments
CONCLUSION
Availability summary Available now
Justification The area owned by LCC is identified as surplus to requirement, therefore the site is considered available in the short term.
Suitability summary Suitable in medium to long term
The site is more than 5.5km away from a strategic road network but has good access to public transport and most local services are accessible by walk except the secondary school which can be accessed by bus. Access is poor and further works are required. The land adjoins Bacup Town Centre Conservation Area, therefore a high quality design and the use of local sandstone materials is recommended. There are potential land contamination issues in a small area of the site and the land is partly within the Coal Authority high risk development area, therefore a land contamination report and a coal risk assessment are required. The site is considered suitable for development in the short to medium term, provided that the constraints identified are adequately mitigated.
Viability and achievability summary Achievable in medium to long term
The site is located in a low market and some extra costs can be involved in the development of the site (potential decontamination /remediation and improvement to the access). The site is considered to be marginally viable, and the site is more likely to be achieved in the medium term rather than in the next five years as a consequence of the constraints identified.
Conclusion Developable in the medium to long term (within 6 to 10 years, or after 10 years)
Justification The site is considered to be developable in the medium term.
Delivery (next 5 years) 0 Delivery (6 to 10 years) 25 Delivery (11 to 15 years) 0

16 August 2018 Page 142 of 1050

GENERAL INFORMATION

Site Ref SHLAA16375 Most Recent Source Call for Sites 2016 (CFDS26)	Site Gross Area (ha)	0.6	A Charles
Site Name Height Barn Lane, Bacup		8 14 000	Come es
Greenfield versus Brownfield Greenfield Designations None		7/5	8 50
Site Location - Urban Area, Countryside or Green Belt Countryside adjoining the urban area		/	0 0
Current Land Use Grassland		(h)	E
Characteristics of the site reducing the development area Slight slope		F OD	-
Area available for development 0.55 Net Development Area (ha) 0.5 Density 30 dwellings	per hectare	Crown Copyright. Licence no.: 10	00023294
Yield calculated 15 Yield proposed by applicant 20 Current planning permission			
AVAILABILITY			
Land ownership single ownership			
Comments Private ownership			
Intentions of landowner developer/landowner willing to deliver residential units in the short term (nex	xt 5 years)		
Comments The landowners have expressed an interest to develop the site for housing in the short term	m via Call for Sites		
Legal constraints / ownership issues no legal or ownership constraints known			
Comments			
SUITABILITY			
Topography gradient present but can be mitigated			
Comments Gradient present but could be relatively easily developed			
Vehicular access access requires improvements			
Comments Access via a narrow track and then relatively poor visibility splays onto New Line			
Distance to strategic road network greater than 5.5km (approximately 3.5 miles)			
Comments 8.5km to Rawtenstall			
Access by public transport medium frequency bus service (hourly) or low frequency (less then hourly) b	ous service within 400m (0.24	miles)	
Comments 315m away from bus stop with medium frequency (over hourly) service 466			
Access to primary school access within 1 5km (approximately 1 mile)			

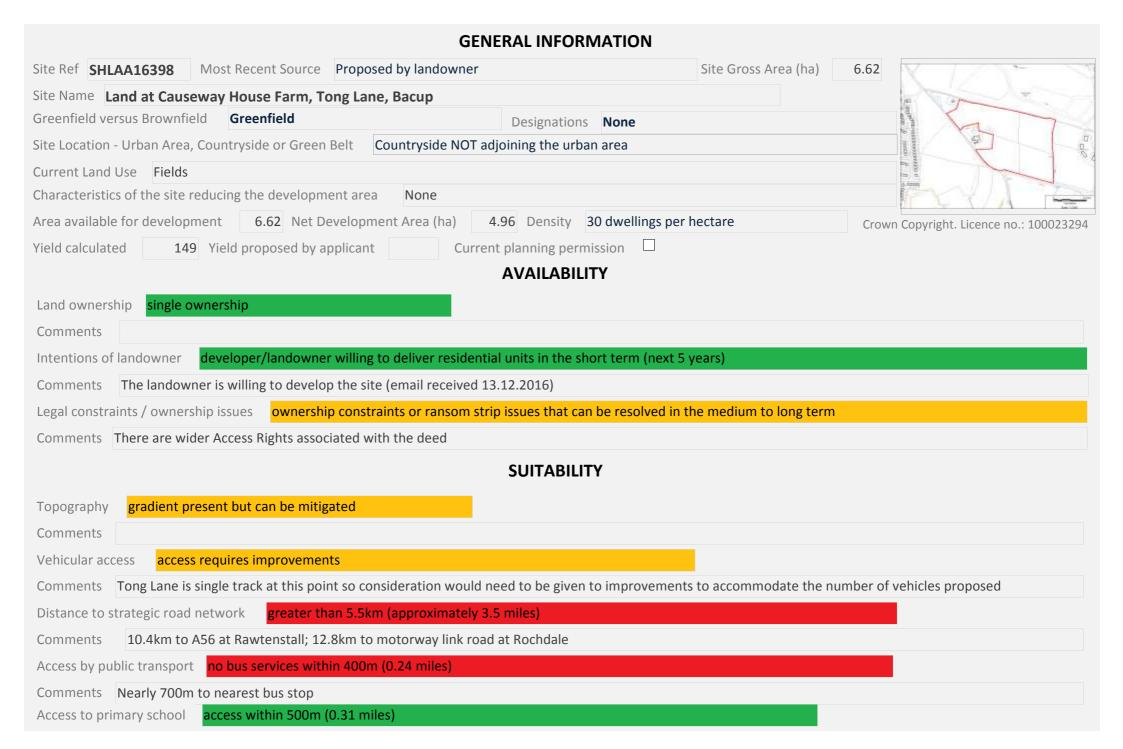
16 August 2018 Page 143 of 1050

Comments 680m to Bacup St Saviours Community Primary School
Access to secondary school access within 5km (approximately 3 miles)
Comments 3370m
Access to GP surgery access within 3km (1.8 miles)
Comments 1850m to nearest GP
Access to a local centre or convenience shop access within 1.5km (approximately 1 mile)
Comments 1km to Britannia Post Office
Access to a park or play area access within 1.5km (approximately 1 mile)
Comments 580m to nearest play area
Flood risk flood zone 1 or low surface water flood risk
Comments
Ecological value adjacent to a SSSI, LNR, Biological Heritage Site, Local Geodiversity Site or Core Area or Stepping Stone areas
Comments Immediately adjacent to a Woodland Stepping Stone Habitat
Recreational value presence of Public Rights Of Way or informal use
Recreational value comme Public Rights of Way exist along Height Barn Lane and on the western boundary of the site
Heritage assets site does not contain or adjoin a Listed Building and site is not within or adjoins a Conservation Area
Comments
Landscape value low landscape impact
Comments Settled Valleys
Land contamination no known issues
Comments
Mineral sterilisation not within a Mineral Safeguarding Area or surface coal area
Comments
Land instability if no known issues and situated in a low risk development area
Comments
Proximity to dangerous structures not within any HSE consultation zones
Comments

16 August 2018 Page 144 of 1050

Bad neighbour site in mixed-use area (employment and residential area)
Comments Mixed area with different land uses-adjacent to both housing and employment
Constraints due to utilities no known utilities infrastructure on site
Comments
ACHIEVABILITY
Extra costs of development if some extra costs required
Comments Would need good landscaping and significantly improved access
Market are low value market area (£150/sqm)
Comments
CONCLUSION
Availability summary Available now
Justification Landowner has indicated that the site is available for development via the "Call for Sites" exercise
Suitability summary Suitable in medium to long term
A significant improvement to the road access would be required. The site is remote from services, though the introduction of the medium frequency 466 bus route down New Line has improved transport facilities.
Viability and achievability summary Achievable in medium to long term
Justification While located in a low value area this is within an attractive part of the town. However the need to enhance the access onto New Line and address the location adjacent to a small industrial estate means that the site must be considered as marginal.
Conclusion Developable in the medium to long term (within 6 to 10 years, or after 10 years)
The site is currently in the countryside but adjacent to existing housing and employment uses. It has poor availability to services and work will be required to upgrade the access onto New Line
Delivery (next 5 years) 0 Delivery (6 to 10 years) 20 Delivery (11 to 15 years) 0

16 August 2018 Page 145 of 1050



16 August 2018 Page 146 of 1050

Comments 440m to Bacup Britannia Community Primary School
Access to secondary school access within 5km (approximately 3 miles)
Comments 5225m to Fearns Community Sports College
Access to GP surgery access within 3km (1.8 miles)
Comments 1435m to nearest GP
Access to a local centre or convenience shop access within 1.5km (approximately 1 mile)
Comments 1.25km to Nisa Store on South Street
Access to a park or play area access within 1.5km (approximately 1 mile)
Comments 440m to nearest play area
Flood risk less than 50% in flood zone 2 or affected by medium surface water flood risk
Comments Very small area of Level 2/3 at ponds within the site plus 1 in 1000 year flood risk from stream
Ecological value adjacent to a SSSI, LNR, Biological Heritage Site, Local Geodiversity Site or Core Area or Stepping Stone areas
Comments Adjacent to a Grassland Stepping Stone Habitat at Tong Quarry
Recreational value presence of Public Rights Of Way or informal use
Recreational value comme Public Right of Way 472 along northern boundary and 480 along southern boundary
Heritage assets site does not contain or adjoin a Listed Building and site is not within or adjoins a Conservation Area
Comments
Landscape value high landscape impact
Comments Moorland Fringe landscape
Land contamination potential contamination issues or known issues but capable of remediation
Comments 1x SPC
Mineral sterilisation if entirely within or partly within a Mineral Safeguarding Area or surface coal area
Comments May require further site investigation
Land instability if severe instability issues or entirely or partly within a high risk development area
Comments May require further site investigation or a coal mining risk assessment
Proximity to dangerous structures not within any HSE consultation zones
Comments

16 August 2018 Page 147 of 1050

Bad neighbour site in mixed-use area (employment and residential area)
Comments A couple of residential properties are adjacent to the land. However, Tong Quarry is also very close and should be considered as a bad neighbour
Constraints due to utilities no known utilities infrastructure on site
Comments
ACHIEVABILITY
Extra costs of development if some extra costs required
Comments Would need improvements to Tong Lane to accommodate the numbers of houses proposed
Market are medium value market area (£170/sqm)
Comments Countryside location
CONCLUSION
Availability summary Available now
Justification The landowner has expressed an interest to release the land for development. The site is considered available now.
Suitability summary Not suitable
The principal concerns about this site relate to its relatively isolated location at 330m above sea level. Location in the Moorland Fringe landscape means that it would be highly visible over a wide area and would have a significant urbanising effect. Tong Lane is a single track road that would need widening to accommodate this volume of vehicles.
Viability and achievability summary Achievable in medium to long term
Justification There are likely to be extra costs in bringing the site forward because of the need to improve the access. However because it is located in a medium value area there should be sufficient value to enable these to go ahead
Conclusion Not developable or not to be included in the SHLAA
Justification The landscape impacts of the proposal, it's relatively isolated location and the need for road improvements mean that the site should not be brought forward.
Delivery (next 5 years) 0 Delivery (6 to 10 years) 0 Delivery (11 to 15 years) 0

16 August 2018 Page 148 of 1050

GENERAL INFORMATION

Site Ref SHLAA16399 Most Recent Source Proposed by landowner Site Gross Area (ha)	0.09
Site Name Land at the corner of Fieldfare Way and Goldcrest Avenue, Bacup	5
Greenfield versus Brownfield Greenfield Designations None	
Site Location - Urban Area, Countryside or Green Belt	0000
Current Land Use Open space	TOTAL MANNE AND A
Characteristics of the site reducing the development area None	DOUGH STOL
Area available for development 0.09 Net Development Area (ha) 0.09 Density 30 dwellings per hectare	Crown Copyright. Licence no.: 100023294
Yield calculated 3 Yield proposed by applicant Current planning permission	
AVAILABILITY	
Land ownership single ownership	
Comments Private ownership	
Intentions of landowner developer/landowner willing to deliver residential units in the short term (next 5 years)	
Comments The landowner expressed an interest to develop the site in the future.	
Legal constraints / ownership issues covenant on the use of the site or other issues constraining the availability of the site for development of the site or other issues constraining the availability of the site for development of the site or other issues constraining the availability of the site for development of the site or other issues constraining the availability of the site for development of the site or other issues constraining the availability of the site for development of the site or other issues constraining the availability of the site for development of the site or other issues constraining the availability of the site for development of the site or other issues constraining the availability of the site for development of the site of th	pment
Comments A unilateral undertaking to maintain the site as open space was signed by the developer in 2005.	
SUITABILITY	
Topography flat site or very gentle slope	
Comments	
Vehicular access good access or adjacent to road	
Comments Access off Fieldfare Way or Goldcrest Avenue	
Distance to strategic road network greater than 5.5km (approximately 3.5 miles)	
Comments	
Access by public transport medium frequency bus service (hourly) or low frequency (less then hourly) bus service within 400m (0.24	miles)
Comments 300m to bus stop with access to an hourly bus service (463)	
Access to primary school access within 1 5km (approximately 1 mile)	

16 August 2018 Page 149 of 1050

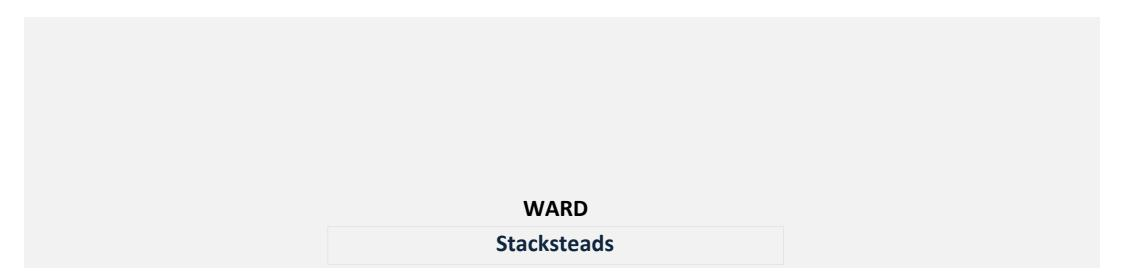
Comments 940m to Primary school
Access to secondary school access within 5km (approximately 3 miles)
Comments 3.7km to Fearns College
Access to GP surgery access within 1km (0.6 miles)
Comments 1km to Irwell Medical Practice
Access to a local centre or convenience shop access within 1.5km (approximately 1 mile)
Comments Approximately 1km to Bacup District Centre
Access to a park or play area access within 300m (0.18 miles)
Comments Within 100m to Douglas Road open space (but considered for housing development)
Flood risk flood zone 1 or low surface water flood risk
Comments Fieldfare Way is at medium risk of surface water floodings
Ecological value not located in or adjacent to a Biological Heritage Site, Local Geodiversity Site or Core Area or Stepping Stone areas
Comments Grassland previously used as car park and storage
Recreational value presence of Public Rights Of Way or informal use
Recreational value comme Informal use by local residents, especially to access larger open space site to the west.
Heritage assets site does not contain or adjoin a Listed Building and site is not within or adjoins a Conservation Area
Comments
Landscape value low landscape impact
Comments Within Settled Valleys landscape character type
Land contamination no known issues
Comments
Mineral sterilisation if entirely within or partly within a Mineral Safeguarding Area or surface coal area
Comments May require further site investigation
Land instability if no known issues and situated in a low risk development area
Comments
Proximity to dangerous structures not within any HSE consultation zones
Comments

16 August 2018 Page 150 of 1050

Bad neighbour site in residential or retail area		
Comments Within residential area		
Constraints due to utilities no known utilities infrastructure on site		
Comments		
ACHIEVABILITY		
Extra costs of development no extra costs to what is normally required (e.g. planning conditions, affordable housing, planning obligations)		
Comments		
Market are low value market area (£150/sqm)		
Comments		
CONCLUSION		
Availability summary Available in medium to long term		
The site is owned by a developer who signed an unilaterla agreement to keep and maintain the land as open space. The developer expressed an interest to develop the site however this would require the withdrawal of the agreement. The site is not considered currently available.		
Suitability summary Not suitable		
The site is small and could deliver 3 dwellings considering a density of 30 dwellings per hectare. As this number is below the SHLAA threshold it should not be assessed as part of the SHLAA. The site could however form part of a larger development site (SHLAA16042 and SHLAA16043).		
Viability and achievability summary Achievable in medium to long term		
Justification The site is currently subject to a restrictive covenant.		
Conclusion Not developable or not to be included in the SHLAA		
Justification The site isn't considered appropriate for consideration in the SHLAA because of its small size.		
Delivery (next 5 years) 0 Delivery (6 to 10 years) 0 Delivery (11 to 15 years) 0		

16 August 2018 Page 151 of 1050

16 August 2018 Page 152 of 1050



16 August 2018 Page 153 of 1050

GENERAL INFORMATION

Site Ref SHLAA16079 Most Recent Source SHLAA 2010	Site Gross Area (ha) 5.91
Site Name Land off Newchurch Old Road, Bacup	
Greenfield versus Brownfield Greenfield Designations Greenla	ands
Site Location - Urban Area, Countryside or Green Belt Countryside adjoining the urban area	
Current Land Use Grazing land in part (horse related activities), woodland area and shrub area	Thomas and the second district
Characteristics of the site reducing the development area Wooded and steep area to the south of	the site
Area available for development 4.14 Net Development Area (ha) 3.1 Density 30 dwelling	ngs per hectare Crown Copyright. Licence no.: 100023294
Yield calculated 93 Yield proposed by applicant Current planning permission	
AVAILABILITY	
Land ownership single ownership	
Comments Public ownership (Rossendale Borough Council)	
Intentions of landowner developer/landowner willing to deliver residential units in the short term	(next 5 years)
Comments The landowner is willing to release the site	
Legal constraints / ownership issues no legal or ownership constraints known	
Comments	
SUITABILITY	
Topography gradient present but can be mitigated	
Comments The steep slope to the south of the site has been excluded from the area available for de	evelopment
Vehicular access a major constraint and significant new infrastructure is required	
The Highways Authority has serious concerns. "The existing layout on Bankside Lane is be acceptable under the current standards. The land to the west of Bankside Lane is at a high there are buildings on both sides of Bankside Lane at several points which abut the road widths are sub-standard along most sections. There is little opportunity for improvement highway. () Therefore any development land allocated off Bankside Lane should provide a second The topography of the land presents difficulty in providing a suitable route and within the The Highway Authority has serious concerns about these sites and the ability to provide permeability for traffic distribution in accordance with Manual for Streets. Subject to the	gher level than the road which results in high retaining structures and with no footway provision. Where there is footway provision, the nt works to the current road layout within the extents of the adopted and any vehicle access point onto the highway network. The land that is proposed for allocation it appears unlikely. The asafe and suitable access in accordance with the NPPF and adequate

16 August 2018 Page 154 of 1050

(Lodge Lane has been reviewed and discounted due to its narrow width over a significant length and gradient), this site could be considered acceptable. A pedestrian and cycle link to Osbourne Terrace would be necessary to support the sustainability of the site and provide a suitable walking distance to the nearest bus stops on Newchurch Road, the local Primary School and food shop." greater than 5.5km (approximately 3.5 miles) Distance to strategic road network Comments 7km to A56 / A682 Access by public transport no bus services within 400m (0.24 miles) Comments 500m to bus stop with high quality bus service (464) Access to primary school access within 500m (0.31 miles) Comments 270m to St Joseph Primary School Access to secondary school access within 5km (approximately 3 miles) Comments 1.7km to Fearns College Access to GP surgery access within 3km (1.8 miles) Comments 2.2km to Irwell Medical Practice Access to a local centre or convenience shop access within 500m (0.31 miles) Comments 500m to convenience shop on Newchurch Road Access to a park or play area access within 300m (0.18 miles) Comments 200m to Rosemount Community Park flood zone 1 or low surface water flood risk Flood risk Comments A small part of the footpath (Newchurch Old Road) is affected by low surface water flooding Ecological value not located in or adjacent to a Biological Heritage Site, Local Geodiversity Site or Core Area or Stepping Stone areas Comments Grassland Corridor Recreational value presence of Public Rights Of Way or informal use Recreational value comme Several public footpaths on site and along the boundaries site does not contain or adjoin a Listed Building and site is not within or adjoins a Conservation Area Heritage assets Comments Rockcliffe Wood, Wesley Place is a Listed Building Grade II - 80m from site

concluded that the site is not suitable for development on landscape ground.

Comments Southern part within Suburban landscape character type, northern part within Settled Valleys landscape character type. The site specific landscape assessment

Landscape value

high landscape impact

16 August 2018 Page 155 of 1050

Land contamination no known issues
Comments
Mineral sterilisation if entirely within or partly within a Mineral Safeguarding Area or surface coal area
Comments May require further site investigation
Land instability if severe instability issues or entirely or partly within a high risk development area
Comments May require further site investigation or a coal mining risk assessment
Proximity to dangerous structures not within any HSE consultation zones
Comments
Bad neighbour site in residential or retail area
Comments Residential
Constraints due to utilities no known utilities infrastructure on site
Comments Presence of sewers in the steep area not available for development
ACHIEVABILITY
Extra costs of development if some extra costs required
Comments Coal risk assessment. Landscape assessment.
Comments Coal risk assessment. Landscape assessment. Market are low value market area (£150/sqm)
Market are low value market area (£150/sqm)
Market are low value market area (£150/sqm) Comments
Market are low value market area (£150/sqm) Comments CONCLUSION
Market are low value market area (£150/sqm) Comments CONCLUSION Availability summary Available now

16 August 2018 Page 156 of 1050

the secondary school and the Irwell Medical Practice that can be access by public transport. Vehicular access via Bankside Labe is poor and Lancashire County Council Highways Department has raised serious concerns. A small part of the site is within a high risk development area of the Coal Authority, therefore a coal risk assessment will be required. The site is within the Suburban and settled Valleys landscape character types, however the site specific assessment undertaken

	in 2015 concluded that the site is not suitable on landscape grounds. Due to the serious concerns expressed regarding vehicular acces to the site via Bankside Lane, it is not considered suitable for development.	
Viability and	achievability summary Achievable in medium to long term	
Some extra costs are associated with the development (e.g. coal mining risk assessment, landscape assessment) and the site is within a low value market rea, therefore the development is considered marginally viable. Potential funding from HCA can be requested to improve the viability of the housing scheme. No developer has expressed an interest therefore the development is likely to be achieved in the medium to long term.		
Conclusion	Not developable or not to be included in the SHLAA	
Justification	The site is available now (in public ownership), however it is not considered suitable due to serious concerns regarding vehicular access. The site is therefore not considered developable.	
Delivery (nex	5 years) 0 Delivery (6 to 10 years) 0 Delivery (11 to 15 years) 0	

16 August 2018 Page 157 of 1050

GENERAL INFORMATION

Site Ref SHLAA16088 Most Recent Source Officer suggestion Site Gross Area (ha) 1.2	
Site Name Land west of Sow Clough, Stacksteads	
Greenfield versus Brownfield Greenfield Designations None	1
Site Location - Urban Area, Countryside or Green Belt Countryside adjoining the urban area	
Current Land Use Grassland	1
Characteristics of the site reducing the development area None	
Area available for development 1.2 Net Development Area (ha) 1.08 Density 30 dwellings per hectare Crown Copyright. Licence no.: 100)023294
Yield calculated 32 Yield proposed by applicant Current planning permission	
AVAILABILITY	
Land ownership single ownership	
Comments	
Intentions of landowner intentions unknown or not willing to release the site	
Comments The solicitor of the landowners informed us that the land has been sold in 2015. The new landowners are not yet registered on the Land Registry.	
Legal constraints / ownership issues no legal or ownership constraints known	
Comments	
SUITABILITY	
Topography flat site or very gentle slope	
Comments Gentle slope on site	
Vehicular access a major constraint and significant new infrastructure is required	
Comments Potential access off Tunstead Road but road would need to be extended to reach the site. Poor access via Honey Hole Farm using a track to the site.	
Distance to strategic road network greater than 5.5km (approximately 3.5 miles)	
Comments 7.1km to A56/ A682 junction	
Access by public transport no bus services within 400m (0.24 miles)	
Comments 430m to bus stop with one hourly service (no 463)	
Access to primary school access within 1.5km (approximately 1 mile)	

16 August 2018 Page 158 of 1050

Comments 600m to Bacup Holy Trinity Primary School
Access to secondary school access within 1.5km (approximately 1 mile)
Comments 1.4km to Fearns College
Access to GP surgery access within 3km (1.8 miles)
Comments 2.9km to Waterfoot Health Centre and 3.1km to Irwell Medical Centre
Access to a local centre or convenience shop access within 500m (0.31 miles)
Comments Stacksteads neighbourhood centre accessible within 300m via footpath
Access to a park or play area access within 1.5km (approximately 1 mile)
Comments 600m to play area and MUGA off Western Road via footpath
Flood risk flood zone 1 or low surface water flood risk
Comments Flood zone 1 and low water flood risk along the footpath adjoining the site
Ecological value located in a Biological Heritage Site, Local Geodiversity Site or Core Area or Stepping Stone areas
Comments The site is within the Stacksteads Gorge Local Geodiversity Site and a Lancashire Ecological network Grassland Corridor
Recreational value presence of Public Rights Of Way or informal use
Recreational value comme Public footpaths along the eastern and northern boundaries of the site. Within Rosemount community park
Heritage assets site does not contain or adjoin a Listed Building and site is not within or adjoins a Conservation Area
Comments Waggoner Tunstead Farm, Tunstead Road is a Listed Building within 50m but not adjoining the site
Landscape value low landscape impact
Comments Within Settled Valleys landscape character type
Land contamination no known issues
Comments
Mineral sterilisation if entirely within or partly within a Mineral Safeguarding Area or surface coal area
Comments May require further site investigation
Land instability if no known issues and situated in a low risk development area
Comments
Proximity to dangerous structures not within any HSE consultation zones
Comments

16 August 2018 Page 159 of 1050

Bad neighbo	ur site in residential or retail area
Comments	Residential area, primary school with associated sport area and grassland corridor
Constraints of	due to utilities no known utilities infrastructure on site
Comments	
	ACHIEVABILITY
Extra costs of	development if significant extra costs required
Comments	Access is a significant constraint.
Market are	low value market area (£150/sqm)
Comments	
	CONCLUSION
Availability su	ummary Available in medium to long term
Justification	The intentions of the landowner are unknown, therefore the site is not considered to be available now. However it can become available in the long term.
Suitability sui	mmary Not suitable
Justification	Access is a major constraint and a new access is required. The site is situated further than 5.5 km / 3.5 miles away from a strategic road. There are no bus stops within 400m, however the closest bus stop is within 430m which is accessible by walking. The primary school, play area and local centre are available within walking distance. Other local services like the secondary school and medical centre are not accessible by walking. Future residents are likely to rely on private cars as the bus service situated on the main road runs every hour. The site is within the Local Geodiversity Site of Stacksteads Gorge and there are public footpath along its western and northern boundaries that should be maintained. The access to the site is via a private road is considered by Lancashire County Coubncil Highways Department insufficent in width to accommodate any development traffic. The site is notconsidered suitable for residential development.
Viability and	achievability summary Achievable in medium to long term
Justification	There are significant extra costs associated with the development of the site (e.g. new access requirement) and the site is within a low value market area. It is considered that the site is marginally viable. The site can be achieved in the medium term.
Conclusion	Not developable or not to be included in the SHLAA
Justification	The site is not currently available, however it can become available in the long term (subject to landowners). The site is not suitable due to vehicular access issues.
Delivery (nex	t 5 years) 0 Delivery (6 to 10 years) 0 Delivery (11 to 15 years) 0

16 August 2018 Page 160 of 1050

GENERAL INFORMATION			
Site Ref SHLAA16090 Most Recent Source Call for Sites 2016 (CFDS34)	Site Gross Area (ha)	1.36	
Site Name Land at Acre Avenue, Stacksteads			
Greenfield versus Brownfield Greenfield Designations None		O.E.	
Site Location - Urban Area, Countryside or Green Belt Countryside adjoining the urban area			0000 000
Current Land Use Grassland and wooded area		8	0.00
Characteristics of the site reducing the development area Wooded area and cemetery office			
Area available for development 1.16 Net Development Area (ha) 1.04 Density 30 dwellings pe	r hectare	Crown Cop	pyright. Licence no.: 100023294
Yield calculated 31 Yield proposed by applicant Current planning permission			
AVAILABILITY			
Land ownership multiple ownership			
Comments A small portion of the site (the wooded area) is owned by a private owner. The rest of the site	e is within 2 ownerships, o	ne private and	d one public.
Intentions of landowner intentions unknown or not willing to release the site			
Comments The main landowner does not want to release the site for housing (response received in Auguinterest to develop the land, however the area is unable to deliver 5 or more dwellings.	ust 2015). The landowner o	of the wooded	l area has expressed an
Legal constraints / ownership issues no legal or ownership constraints known			
Comments			
SUITABILITY			
Topography gradient present but can be mitigated			
Comments			
Vehicular access access requires improvements			
Comments Needs to be resolved; possibly via Brunswick terrace			
Distance to strategic road network greater than 5.5km (approximately 3.5 miles)			
Comments 7.3 km to A56 / A682 junction			
Access by public transport high frequency bus service (half hourly or more frequent) within 400m (0.24 m	iles)		
Comments 350m to bus stop with 2 services: 464 (every 15 mins) and 482 (every 30 mins)			
Access to primary school access within 1.5km (approximately 1 mile)			

16 August 2018 Page 161 of 1050

Comments 700m to Holy Trinity CoE Primary School
Access to secondary school access within 5km (approximately 3 miles)
Comments 1.9km to Fearns College
Access to GP surgery access within 3km (1.8 miles)
Comments 2km to Irwell Medical Practice
Access to a local centre or convenience shop access within 500m (0.31 miles)
Comments 350m to "Best" convenience store
Access to a park or play area access within 300m (0.18 miles)
Comments 260m to playing pitch
Flood risk less than 50% in flood zone 2 or affected by medium surface water flood risk
Comments Flood zone 1 but small area at risk of medium and low surface water flooding
Ecological value adjacent to a SSSI, LNR, Biological Heritage Site, Local Geodiversity Site or Core Area or Stepping Stone areas
Comments Adjacent to Wetland and Heath Stepping Stone Habitat and within grassland corridor
Recreational value presence of Public Rights Of Way or informal use
Recreational value comme Public footpath leading from Brunswick terrace to Acres Avenue and along the eastern boundary of the site
Heritage assets site does not contain or adjoin a Listed Building and site is not within or adjoins a Conservation Area
Comments Fairwall Barn and Farmhouse are listed buildings within 200m
Landscape value low landscape impact
Comments Within Settled Valleys landscape character type
Land contamination no known issues
Comments
Mineral sterilisation if entirely within or partly within a Mineral Safeguarding Area or surface coal area
Comments May require further site investigation
Land instability if no known issues and situated in a low risk development area
Comments
Proximity to dangerous structures not within any HSE consultation zones

16 August 2018 Page 162 of 1050

Comments
Bad neighbour site in residential or retail area
Comments Residential properties and cemetery office to the north, residential properties to the west and south. Grassland to the east.
Constraints due to utilities no known utilities infrastructure on site
Comments Sewers adjoining the site
ACHIEVABILITY
Extra costs of development if some extra costs required
Comments Access improvements. Surface water flood risk assessment / mitigation.
Market are low value market area (£150/sqm)
Comments
CONCLUSION
Availability summary Not available
Part of the site to the north west was kept as a wooded area as part of the planning permission 1993/541 for the adjacent residential estate. The landowner of this wooded area wishes to develop the site for residential use, however the area is too small to be able to deliver 5 or more houses. The main landowner does not wish to release the land for housing development (letter received in August 2015). Therefore, the site is not available for development.
Suitability summary Suitable in medium to long term
Justification The land is capable of development, although the access is a problem and the narrow and steep nature of the site makes production of a suitable design challenging.
Viability and achievability summary Achievable in medium to long term
Justification Extra costs for vehicular access and flood risk mitigation. Deisgn challenging due to the steep and narrow nature of the site. A development would be marginally viable and could be delivered in the medium term.
Conclusion Not developable or not to be included in the SHLAA
Justification The site is not developable, as the land is not available for housing development. The main landowner does not wish to release the land for housing development.
Delivery (next 5 years) 0 Delivery (6 to 10 years) 0 Delivery (11 to 15 years) 0

16 August 2018 Page 163 of 1050

GENERAL INFORMATION

Site Ref SHLAA16091 Most Recent Source SHLAA 2015 Site Gross Area (ha) 0.18
Site Name Brunswick Terrace, Stacksteads
Greenfield versus Brownfield Greenfield Designations None
Site Location - Urban Area, Countryside or Green Belt Urban Boundary
Current Land Use Wooded area and private gardens
Characteristics of the site reducing the development area Mature trees
Area available for development
Yield calculated 3 Yield proposed by applicant Current planning permission
AVAILABILITY
Land ownership unknown ownership
Comments
Intentions of landowner intentions unknown or not willing to release the site
Comments
Legal constraints / ownership issues no legal or ownership constraints known
Comments
SUITABILITY
Topography steep slope gradient prohibiting development
Comments
Vehicular access access is a major constraint and significant new infrastructure is required
Comments Vehicular access is a significant constraint as it would affect private agrden or a public right of way
Distance to strategic road network greater than 5.5km (approximately 3.5 miles)
Comments 7.4km to A56/A682 junction
Access by public transport high frequency bus service (half hourly or more frequent) within 400m (0.24 miles)
Comments 300m to high quality bus route
Access to primary school access within 1.5km (approximately 1 mile)

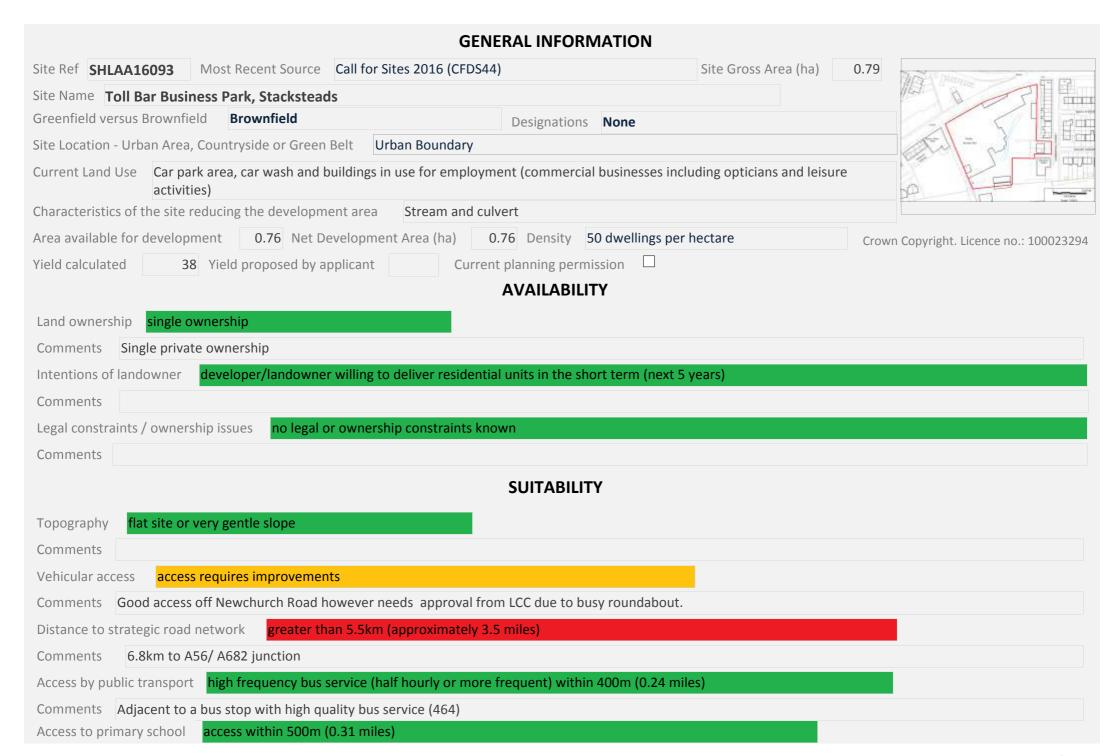
16 August 2018 Page 164 of 1050

Comments 700m to Holy Trinity primary school
Access to secondary school access within 5km (approximately 3 miles)
Comments 1.9km to Fearns College
Access to GP surgery access within 3km (1.8 miles)
Comments 2km to Irwell Medical Practice
Access to a local centre or convenience shop access within 500m (0.31 miles)
Comments 330m to convenience store (Best on Newchurch Road)
Access to a park or play area access within 300m (0.18 miles)
Comments 300m to Stackstead's Recreation Ground
Flood risk flood zone 1 or low surface water flood risk
Comments
Ecological value not located in or adjacent to a Biological Heritage Site, Local Geodiversity Site or Core Area or Stepping Stone areas
Comments Treed area
Recreational value no recreational value
Recreational value comme Part of the site used as private gardens
Heritage assets site does not contain or adjoin a Listed Building and site is not within or adjoins a Conservation Area
Comments
Landscape value low landscape impact
Comments Within Industrial Age landscape character type
Land contamination no known issues
Comments
Mineral sterilisation not within a Mineral Safeguarding Area or surface coal area
Comments
Land instability if no known issues and situated in a low risk development area
Comments
Proximity to dangerous structures not within any HSE consultation zones
Comments

16 August 2018 Page 165 of 1050

Bad neighbour site in residential or retail area
Comments Surrounded by residential properties and wooded areas to the west and east
Constraints due to utilities no known utilities infrastructure on site
Comments
ACHIEVABILITY
Extra costs of development if some extra costs required
Comments Land engineering works (for development and access road)
Market are low value market area (£150/sqm)
Comments
CONCLUSION
Availability summary Available in medium to long term
Justification The site is in unknown ownership and the intentions of the landowners are unknown. The site can become available in the long term.
Suitability summary Not suitable
The site is steep and vehicular access is asignificant constraint. Part of the site is used as private gardens and most of the land is covered by trees. The net developable area is too small to be able to deliver 5 or more dwellings, so the site should not be included in the SHLAA.
Viability and achievability summary Achievable in medium to long term
Justification The site is marginally viable and can be deliverable in the medium to long term.
Conclusion Not developable or not to be included in the SHLAA
Justification The site is partly covered by mature trees and has a net development area of 0.11ha, providing a yield of 3 dwellings (at 30 dph). The site is too small to be included in the SHLAA.
Delivery (next 5 years) 0 Delivery (6 to 10 years) 0 Delivery (11 to 15 years) 0

16 August 2018 Page 166 of 1050



16 August 2018 Page 167 of 1050

Comments Within 100m to Bacup Holy Trinity primary School via footpath
Access to secondary school access within 1.5km (approximately 1 mile)
Comments 1.3km to fearns College
Access to GP surgery access within 3km (1.8 miles)
Comments 2.2km to Waterfoot Health Centre
Access to a local centre or convenience shop access within 500m (0.31 miles)
Comments The site is within Stacksteads Neighbourhood centre
Access to a park or play area access within 300m (0.18 miles)
Comments The site adjoins a Bowling Green and is within 100m to a Playing Pitch and a MUGA
Flood risk more than 50% in flood zone 2 or affected by medium surface water flood risk, or more than 10% in flood zone 3 or affected by high surface water flood risk
Comments Southern part of the site within flood zone 2. Also the site adjoins flood zone 3. There is a high and medium risk of surface water flooding along the stream and culvert and also within the southern part of the site.
Ecological value located in a Biological Heritage Site, Local Geodiversity Site or Core Area or Stepping Stone areas
Comments Within a Local Geodiversity Site (Stacksteads Gorge) and a grassland corridor area
Recreational value no recreational value
Recreational value comme There is flight deck experience and a martial art club. These services are available for customers / club members.
Heritage assets site contains or adjoins a Listed Building
Comments Stacksteads Mill is a Listed Building Grade II
Landscape value low landscape impact
Comments Toll Bar Business Park within Industrial Age landscape character type
Land contamination potential contamination issues or known issues but capable of remediation
Comments Potential land contamination for the whole site
Mineral sterilisation not within a Mineral Safeguarding Area or surface coal area
Comments
Land instability if no known issues and situated in a low risk development area
Comments
Proximity to dangerous structures not within any HSE consultation zones

16 August 2018 Page 168 of 1050

Comments	
Bad neighbou	site in residential or retail area
	Public house and bowling green to the west, borded by Newchurch Road to the north, residential properties to the east and ambulance station and storage yard to the south.
Constraints d	ue to utilities no known utilities infrastructure on site
Comments	The culvert has been excluded from the area available for development
	ACHIEVABILITY
Extra costs of	development if some extra costs required
Comments F	lood risk mitigation, heritage assessment and Listed Building Consent, land contamination report.
Market are	ow value market area (£150/sqm)
Comments	
	CONCLUSION
Availability su	mmary Available now
Justification	The site is in single private ownership and the landowner has expressed an interest to develop the site in the short term for housing use.
Suitability sur	nmary Suitable now
	The vehicular access off Newchurch requires approval from LCC Highways It is situated further than 5.5km /3.5 miles away from a strategic road network, however, it has good access to a high quality bus route and most local services are accessible by walk except the GP surgery which can be accessed by public transport. Part of the site is within flood zone 2 and part is at high and medium risk of surface water flooding, therefore particular attention to the layout and design will be required. The site is situated within a Local Geodiversity Site (Stacksteads Gorge). Stacksteads Mill, situated on the site, is a Listed Building Grade II. A Listed Building Consent will be required and the scheme should include a conversion of the mill that will enhance or maintain the character of the Listed Building and the local area. There is potential land contamination therefore a land contamination report will be needed. The site is in a sustainable location and is considered suitable for a housing development provided that the constraints identified are adequately addressed.
Viability and a	chievability summary Achievable now
	Extra costs are associated with the development of the site (e.g. Flood risk mitigation, heritage assessment and Listed Building Consent, land contamination survey) and the site is in a low value market area, however the site is considered to be viable for a housing development. The development can be achieved within the next 5 years.
Conclusion	Deliverable in the next 5 years
	The site is available now (landowner / developer intentions to developer the site for housing in the short term), suitable provided that the constraints identified are adequately addressed, viable and achievable in the short term.

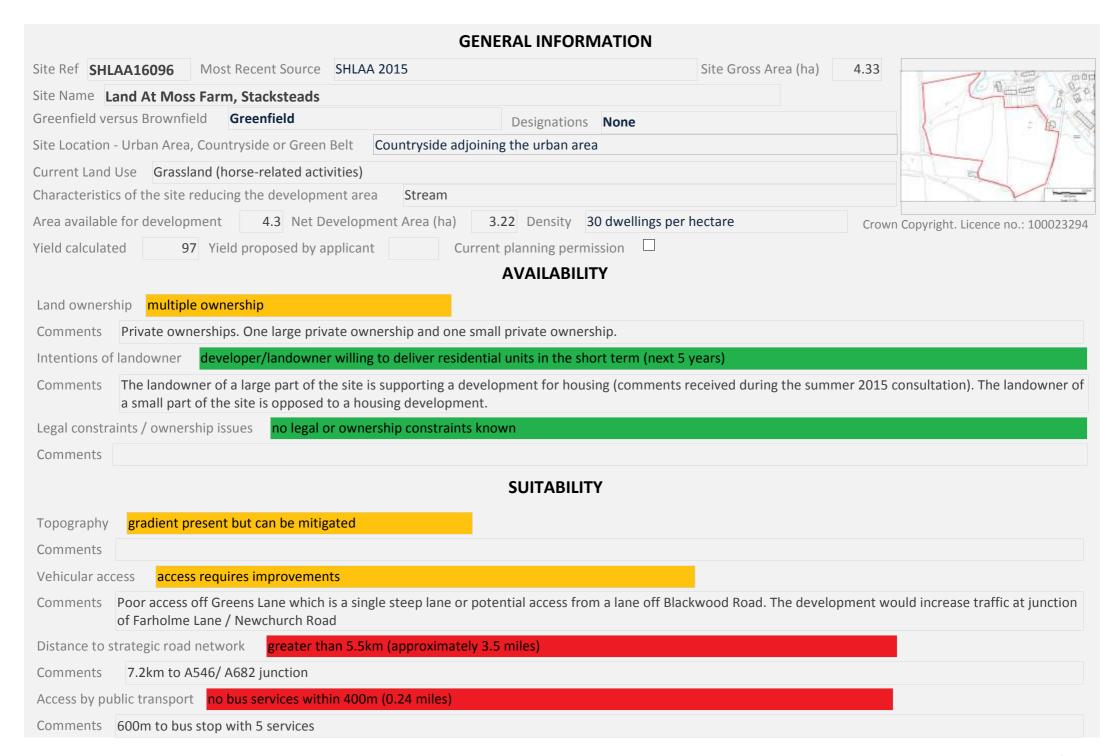
16 August 2018 Page 169 of 1050

Delivery (next 5 years) 38 Delivery (6 to 10 years)

O Delivery (11 to 15 years)

0

16 August 2018 Page 170 of 1050



16 August 2018 Page 171 of 1050

ccess to primary	school access within 1.5km (approximately 1 mile)
omments 920r	n to Holy Trinity Primary School
ccess to seconda	ary school access within 5km (approximately 3 miles)
omments 2.1k	m to Fearns College
ccess to GP surg	ery access within 3km (1.8 miles)
omments 2.2k	m to Irwell Medical practice
ccess to a local c	entre or convenience shop access within 1.5km (approximately 1 mile)
omments 520r	n to convenience store (Best)
ccess to a park o	r play area access within 1.5km (approximately 1 mile)
omments 440r	n to recreational ground (Acre Park)
ood risk less t	han 50% in flood zone 2 or affected by medium surface water flood risk
omments Sma	Il part of the site is affected by high, medium and low risk of surface water flooding
cological value	not located in or adjacent to a Biological Heritage Site, Local Geodiversity Site or Core Area or Stepping Stone areas
omments Part	ly within the grassland corridor and adjacent to a Woodland Trust site.
ecreational value	presence of Public Rights Of Way or informal use
ecreational value	e comme Public footpath crisscrossing the site
eritage assets	site does not contain or adjoin a Listed Building and site is not within or adjoins a Conservation Area
omments	
andscape value	low landscape impact
	site is within the Settled Valleys Character Type. The landscape assessment undertook in 2015 concludes that the site is suitable for development on scape grounds.
and contamination	on no known issues
omments	
lineral sterilisation	on if entirely within or partly within a Mineral Safeguarding Area or surface coal area
omments May	require further site investigation
and instability i	f no known issues and situated in a low risk development area
omments	

16 August 2018 Page 172 of 1050

Proximity to	dangerous structures not within any HSE consultation zones
Comments	
Bad neighbo	ur site in residential or retail area
Comments	Surrounded by residential properties, farmland and grassland
Constraints of	due to utilities no known utilities infrastructure on site
Comments	
	ACHIEVABILITY
Extra costs of	development if some extra costs required
Comments	Access improvements. Flood risk mitigation.
Market are	low value market area (£150/sqm)
Comments	
	CONCLUSION
Availability su	ımmary Available in medium to long term
Justification	The owner of a parcel of land is not willing to release the land for housing development, however the landowner of the remaining and largest part of the site is willing to release the site for housing development. The site is considered available in the medium term.
Suitability sur	mmary Suitable in medium to long term
Justification	There is a significant slope on the site that requires attention. The access to the site is via two narrow lanes therefore it needs significant improvements. The site is situated further than 5.5km / 3.5 miles away from a strategic road and has not access to public transport within 400m. The closest bus stop is accessible within 600m. The primary school, a convenience store and a park are accessible within walking distance; while the secondary school and the GP surgery can be accessed by public transport. There are some areas of the site at risk of high, medium and low surface water flood risk that require mitigation. Several public footpaths are present on site and will need to be maintained. The site is considered suitable for housing development in the medium term provided that the constraints identified are adequately addressed.
Viability and	achievability summary Achievable in medium to long term
Justification	There are extra costs associated with the development (e.g. improvements of the vehicular access and surface water flood risk mitigation) and the site is situated in a low value market area. It is considered that the site is viable for a housing development. There is currently no developer interest. The development is achievable in the medium term.
Conclusion	Developable in the medium to long term (within 6 to 10 years, or after 10 years)
Justification	The site is available and achievable in the medium term (the landowner of the largest part of the site is willing to sell the land for housing development), also the site is considered suitable for a residential development in the medium term, provided that the constraints identified (i.e. access and surface water flood risk)

16 August 2018 Page 173 of 1050

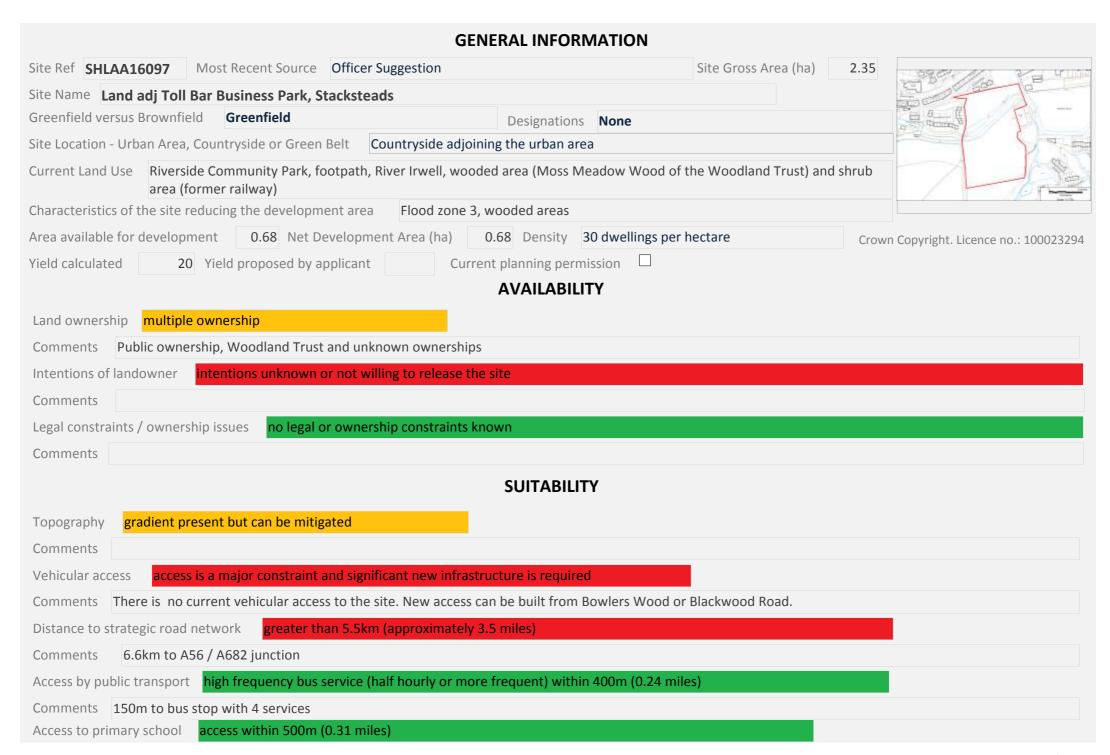
are appropriately addressed.

Delivery (next 5 years) 0 Delivery (6 to 10 years)

60 Delivery (11 to 15 years)

37

16 August 2018 Page 174 of 1050



16 August 2018 Page 175 of 1050

Comments 350m to Holy Trinity Primary School
Access to secondary school access within 1.5km (approximately 1 mile)
Comments 1.5km to Fearns College
Access to GP surgery access within 3km (1.8 miles)
Comments 2km to Irwell Medical Practice
Access to a local centre or convenience shop access within 500m (0.31 miles)
Comments 330m to 'Premier' convenience store
Access to a park or play area access within 300m (0.18 miles)
Comments Adjacent to Stacksteads Recreational Ground
Flood risk more than 50% in flood zone 2 or affected by medium surface water flood risk, or more than 10% in flood zone 3 or affected by high surface water flood risk
The area within flood zone 3 has been excluded from the area available for development. Part of the site is within flood zone 2 and affected by high, medium and low surface water flood risk.
Ecological value adjacent to a SSSI, LNR, Biological Heritage Site, Local Geodiversity Site or Core Area or Stepping Stone areas
Comments Adjacent to Stacksteads Gorge Local Geodiversity Site and within the Grassland Corridor
Recreational value presence of Public Rights Of Way or informal use
Recreational value comme Bridleway going through the site along the river plus Moss Meadow Wood accessible to the public. Bridleway froms part of Valley of Stone Greenway. The site is also part of Stacksteads Countryside Park.
Heritage assets site does not contain or adjoin a Listed Building and site is not within or adjoins a Conservation Area
Comments Holy Trinity Church and no. 320-322 Newhcurch Road are Listed Buildings present in the vicinity
Landscape value high landscape impact
Northern part of the site within the Industrial Age and southern part within Settled Valleys Landscape Character Type. However, the landscape assessment undertook in 2015 concludes that the site is not suitable for development on landscape grounds
Land contamination no known issues
Comments
Mineral sterilisation if entirely within or partly within a Mineral Safeguarding Area or surface coal area
Comments May require further site investigation
Land instability if no known issues and situated in a low risk development area
Comments

16 August 2018 Page 176 of 1050

Proximity to dangerous structures not within any HSE consultation zones
Comments
Bad neighbour site in residential or retail area
Comments Residential area, playing field, woodland and grazing land
Constraints due to utilities no known utilities infrastructure on site
Comments
ACHIEVABILITY
Extra costs of development if significant extra costs required
Comments New access infrastructure is required and flood risk mitigation. Landscape impact assessment and mitigation.
Market are low value market area (£150/sqm)
Comments
CONCLUSION
Availability summary Available in medium to long term
Justification The intentions of the landowners are unknown.
Suitability summary Not suitable
The northern part of the site is relatively flat while the southern part has a pronouced slope. There is no current vehicular access to the site, thus new infrastructure is required. The site is situated further than 5.5 km /3.5 miles away from a strategic road. However, it has good access to public transport and local services. Indeed, most local services are accessible by walking, except the secondary school and GP surgery that can be accessed by public transport. The site is affected by river and surface water flood risk. The SFRA recommends to split the site in two parts, as the southern part is more suitable for development on flood risk grounds. The Exception Test will need to be passed for the site. The site is adjacent to the Stacksteads Gorge Local Geodiversity Site and there is a bridleway that needs to be retained. The site also hosts Moss Meadow Wood which consists of young trees planted by the Woodland Trust and accessible to the public. The site is not suitable for housing development and should be retained for leisure uses.
Viability and achievability summary Achievable in medium to long term
Justification There are significant costs associated with the housing development of the site (e.g. new access infrastructure, flood risk mitigation) and the site is situated in a low market value area. The site is considered marginally viable. The development is achievable in the medium term.
Conclusion Not developable or not to be included in the SHLAA
Justification The site can become available, viable and achievable in the long term, however the site is not considered suitable for a housing development due to access and flood risk issues. The land should be better retained for leisure uses.

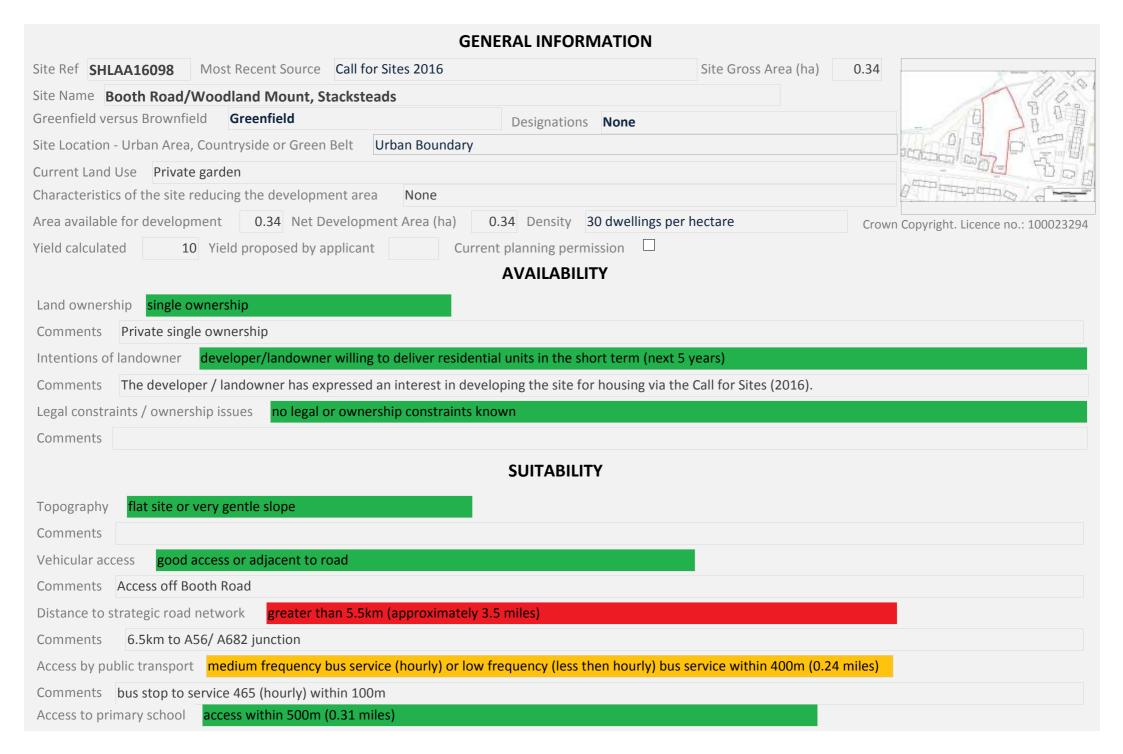
16 August 2018 Page 177 of 1050

Delivery (next 5 years) 0 Delivery (6 to 10 years

0 Delivery (6 to 10 years) 0 Delivery (11 to 15 years)

0

16 August 2018 Page 178 of 1050



16 August 2018 Page 179 of 1050

Comments Bacup Holy Trinity Primary School within 300m
Access to secondary school access within 1.5km (approximately 1 mile)
Comments less than 1km to Fearns College and 1.4km to Bacup and Rawtenstall Grammar School
Access to GP surgery access within 3km (1.8 miles)
Comments 2km to Waterfoot Health Centre and 2.4km to Irwell Medical Practice
Access to a local centre or convenience shop access within 1.5km (approximately 1 mile)
Comments 660m to convenience store on Newchurch Road (Best) via steep road
Access to a park or play area access within 300m (0.18 miles)
Comments 250m to sport pitch / play area on Western Road
Flood risk flood zone 1 or low surface water flood risk
Comments Flood zone 1 and no surface water flood risk on site
Ecological value located in a Biological Heritage Site, Local Geodiversity Site or Core Area or Stepping Stone areas
Comments Within Stacksteads Gorge Local Geodiversity Site
Recreational value no recreational value
Recreational value comme
Heritage assets site does not contain or adjoin a Listed Building and site is not within or adjoins a Conservation Area
Comments
Landscape value low landscape impact
Comments Within Suburban Landscape Character Type
Land contamination no known issues
Comments
Mineral sterilisation not within a Mineral Safeguarding Area or surface coal area
Comments
Land instability if no known issues and situated in a low risk development area
Comments
Proximity to dangerous structures not within any HSE consultation zones
Comments

16 August 2018 Page 180 of 1050

Bad neighbour site in residential or retail area		
Comments Surrounded by residential properties to the west, south and east. Grassland area to the north.		
Constraints due to utilities no known utilities infrastructure on site		
Comments		
ACHIEVABILITY		
Extra costs of development no extra costs to what is normally required (e.g. planning conditions, affordable housing, planning obligations)		
Comments No extra costs identified		
Market are low value market area (£150/sqm)		
Comments		
CONCLUSION		
Availability summary Available now		
Justification The landowner / developer has expressed an interest to develop the site for housing in the short term. The site is available now.		
Suitability summary Suitable now		
The site is situated further than 5.5 km / 3.5 miles from a strategic road. It has fair access to public transport (100m to an hourly bus service). Most local services are accessible within walking distance except the secondary school and GP surgery that can be access via public transport. The site is situated within Stacksteads Gorge Local Geodiversity Site Planning permission granted for 3 detached dwellings in 2001. The site is considered suitable for housing development.		
Viability and achievability summary Achievable now		
Justification The site is situated in low value market area, however no extra costs were identified for the housing development of the site, therefore the development is considered viable. The development can be achieved in the next five years.		
Conclusion Deliverable in the next 5 years		
Justification The site is available now as the landowner/ developer has expressed an interest to develop the site for housing in the short term. The site is also suitable, viable and achievable in the short term.		
Delivery (next 5 years) 10 Delivery (6 to 10 years) 0 Delivery (11 to 15 years) 0		

16 August 2018 Page 181 of 1050

GENERAL INFORMATION

Site Ref SHLAA16099 Most Recent Source SHLAA 2015	Site Gross Area (ha)	0.12
Site Name Heathbourne Road, Stacksteads		
Greenfield versus Brownfield Greenfield Designations None	 ∋	
Site Location - Urban Area, Countryside or Green Belt		I (4.1.1.) (-,d)
Current Land Use Vacant land		
Characteristics of the site reducing the development area Steep slopes		271111111
Area available for development 0.09 Net Development Area (ha) 0.09 Density 30 dwel	llings per hectare	Crown Copyright. Licence no.: 100023294
Yield calculated 3 Yield proposed by applicant Current planning permission		
AVAILABILITY		
Land ownership single ownership		
Comments Public owenrship (RBC)		
Intentions of landowner developer/landowner willing to deliver residential units in the short terr	n (next 5 years)	
Comments Landowner willing to release the site for housing development.		
Legal constraints / ownership issues no legal or ownership constraints known		
Comments		
SUITABILITY		
Topography gradient present but can be mitigated		
Comments Strong slope		
Vehicular access access requires improvements		
Comments Potential access from Heathbourne Road		
Distance to strategic road network greater than 5.5km (approximately 3.5 miles)		
Comments Approximately 6.5km to A56/ A682 junction		
Access by public transport high frequency bus service (half hourly or more frequent) within 400m	(0.24 miles)	
Comments 160m to bus stop on Booth Road (hourly bus service) and 400m to bus stop on Newch	nurch Road with high quality bus r	oute (but down a steep hill)
Access to primary school access within 500m (0.31 miles)		

16 August 2018 Page 182 of 1050

Comments Bacup Holy Trinity Primary School within 380m
Access to secondary school access within 1.5km (approximately 1 mile)
Comments 1km to Fearns College and 1.4km to Bacup and Rawtenstall Grammar School
Access to GP surgery access within 3km (1.8 miles)
Comments 2km to Waterfoot Health Centre and 2.4km to Irwell Medical Practice
Access to a local centre or convenience shop access within 500m (0.31 miles)
Comments 260m to convenience store on Newchurch Road via steep road
Access to a park or play area access within 300m (0.18 miles)
Comments 150m to playground Off Western Road
Flood risk flood zone 1 or low surface water flood risk
Comments N/A
Ecological value located in a Biological Heritage Site, Local Geodiversity Site or Core Area or Stepping Stone areas
Comments Within Stacksteads Gorge Local Geodiversity Site
Recreational value no recreational value
Recreational value comme
Heritage assets site does not contain or adjoin a Listed Building and site is not within or adjoins a Conservation Area
Comments
Landscape value low landscape impact
Comments Within Industrial Age landscape character type
Land contamination no known issues
Comments
Mineral sterilisation not within a Mineral Safeguarding Area or surface coal area
Comments
Land instability if no known issues and situated in a low risk development area
Comments
Proximity to dangerous structures not within any HSE consultation zones
Comments

16 August 2018 Page 183 of 1050

Bad neighbour site in residential or retail area
Comments Surrounded by residential properties
Constraints due to utilities no known utilities infrastructure on site
Comments
ACHIEVABILITY
Extra costs of development if some extra costs required
Comments Land engineering works to flatten the site. Vehicular access improvements.
Market are low value market area (£150/sqm)
Comments
CONCLUSION
Availability summary Available now
Justification The site is within public owenrship and is available for development.
Suitability summary Not suitable
Justification Steep slopes are present on site and the vehicular access requires improvements. The area available for development can host 3 dwellings, which is below the 5 dwellings threshold. The site should not be included in the SHLAA.
Viability and achievability summary Achievable in medium to long term
Justification Extra costs have been identifid therfore the development is considered to be marginally viable. The development can be delivered in the medium to long term.
Conclusion Not developable or not to be included in the SHLAA
Justification The steep slopes reduce the net developable area of the site. The yield is too small and the site should not be included in the SHLAA.
Delivery (next 5 years) 0 Delivery (6 to 10 years) 0 Delivery (11 to 15 years) 0

16 August 2018 Page 184 of 1050

GENERAL INFORMATION
Site Ref SHLAA16100 Most Recent Source Housing Association Site Gross Area (ha) 0.61
Site Name Western Road, Stacksteads Croonfield versus Brownfield Croonfield
Greenfield versus Brownfield Greenfield Designations None
Site Location - Urban Area, Countryside or Green Belt Urban Boundary
Current Land Use Play area, MUGA and wooded area
Characteristics of the site reducing the development area Playground, MUGA, wooded area and trees protected by TPO
Area available for development 0.16 Net Development Area (ha) 0.16 Density 30 dwellings per hectare Crown Copyright. Licence no.: 10002329
Yield calculated 5 Yield proposed by applicant Current planning permission
AVAILABILITY
Land ownership single ownership
Comments Public ownership (Rossendale Borough Council)
Intentions of landowner developer/landowner willing to deliver residential units in the short term (next 5 years)
Comments The site can be released for housing development.
Legal constraints / ownership issues no legal or ownership constraints known
Comments
SUITABILITY
Topography gradient present but can be mitigated
Comments
Vehicular access good access or adjacent to road
Comments Access off Western Road
Distance to strategic road network greater than 5.5km (approximately 3.5 miles)
Comments 6.5km to A56 / A682 junction
Access by public transport high frequency bus service (half hourly or more frequent) within 400m (0.24 miles)
Comments 370m to bus stop with 3 bus services including a high frequency service (464) via a step lane
Access to primary school access within 1.5km (approximately 1 mile)

16 August 2018 Page 185 of 1050

Comments 530m to Bacup Holy Trinity Stacksteads primary school
Access to secondary school access within 1.5km (approximately 1 mile)
Comments 1.1 km to Fearns College
Access to GP surgery access within 3km (1.8 miles)
Comments 2km to Waterfoot Health Centre
Access to a local centre or convenience shop access within 500m (0.31 miles)
Comments Convenience store within 350m on Newchurch Road
Access to a park or play area access within 1.5km (approximately 1 mile)
Comments 750m to Stacksteads Recreation Ground
Flood risk flood zone 1 or low surface water flood risk
Comments Small pockets of land at risk of surface water flooding. Western Road is at high and medium risk of surface water flooding
Ecological value located in a Biological Heritage Site, Local Geodiversity Site or Core Area or Stepping Stone areas
Comments The site is within Stacksteads Gorge Local Geodiversity Site. Treed area of the site protected by TPOs has not been included in the area available for development.
Recreational value site within or contains park, play area or playing pitch currently in use
Recreational value comme Active, well-used playground and MUGA excluded from the developable area. The rest of the site is well maintained grass and footpaths used to access the recreational areas.
Heritage assets site contains or adjoins a Listed Building
Comments no 366 and 368, Newchurch Road are Listed Buildings within 30 from the site, also Holy Trinity Church is a Listed Building
Landscape value low landscape impact
Comments Site within Industrial Age landscape character type
Land contamination no known issues
Comments
Mineral sterilisation not within a Mineral Safeguarding Area or surface coal area
Comments
Land instability if no known issues and situated in a low risk development area
Comments

16 August 2018 Page 186 of 1050

Proximity to dangerous structures not within any HSE consultation zones
Comments
Bad neighbour site in residential or retail area
Comments Surrounded by residential properties and wooded area
Constraints due to utilities no known utilities infrastructure on site
Comments
ACHIEVABILITY
Extra costs of development if some extra costs required
Comments Land engineering due to pronounced slope.
Market area low value market area (£150/sqm)
Comments
CONCLUSION
Availability summary Available now
Justification The site is in public ownership and can become available to housing development in the short term.
Suitability summary Not suitable
Pronounced slope especially along Western Road. The site is situated further than 5.5 km /3.5 miles from a strategic road. However, it has good access to a public transport network. Most local services are within walking distances except the secondary school which can be accessed by bus. The site is situated within the Stacksteads Gorge Local Geodiversity Site. There are several Listed Buildings in the vicinity, on Newchurch Road. Part of the site has a playground and MUGA which have been excluded from the developable area, however the remaining part of the site is steep and consists of well-maintained grassland and footpaths to access the playground and MUGA. It is considered that the grassland is also used as a playground by children. It is considered that due to its recreational value, the site is not suitable for housing development.
Viability and achievability summary Achievable now
Justification There are some extra costs associated with the development of the site and it is situated in a low market value area. However, it is considered that the site can be viable for residential use. The site can be achieved in the short term.
Conclusion Not developable or not to be included in the SHLAA
Justification Although the site is available and is considered viable and achievable in the short term, it is not suitable for housing development due to its important recreational value for the local community.
Delivery (next 5 years) 0 Delivery (6 to 10 years) 0 Delivery (11 to 15 years) 0

16 August 2018 Page 187 of 1050

GENERAL INFORMATION

Site Ref SHLAA16101 Most Recent Source Housing Association Site	Gross Area (ha)	0.52	
Site Name Heath Hill Drive, Stacksteads			
Greenfield versus Brownfield Greenfield Designations None			
Site Location - Urban Area, Countryside or Green Belt			AUGUS F
Current Land Use Woodland area protected by TPO, grassland and footpath			
Characteristics of the site reducing the development area Woodland area protected by TPO (0.45ha)			NAMES IN THE PARTY OF THE PARTY
Area available for development 0.07 Net Development Area (ha) 0.07 Density 30 dwellings per hectar	е	Crowi	n Copyright. Licence no.: 100023294
Yield calculated 2 Yield proposed by applicant Current planning permission			
AVAILABILITY			
Land ownership single ownership			
Comments Public ownership (Rossendale Borough Council)			
Intentions of landowner developer/landowner willing to deliver residential units in the short term (next 5 years)			
Comments			
Legal constraints / ownership issues no legal or ownership constraints known			
Comments			
SUITABILITY			
Topography steep slope gradient prohibiting development			
Comments Steep slopes			
Vehicular access good access or adjacent to road			
Comments Potential access off Heathfield Road			
Distance to strategic road network greater than 5.5km (approximately 3.5 miles)			
Comments 6.5km to A56 / A682 junction			
Access by public transport high frequency bus service (half hourly or more frequent) within 400m (0.24 miles)			
Comments 370m to bus stop with 3 bus services including a high frequency service (464) via a steep lane			
Access to primary school access within 500m (0.31 miles)			

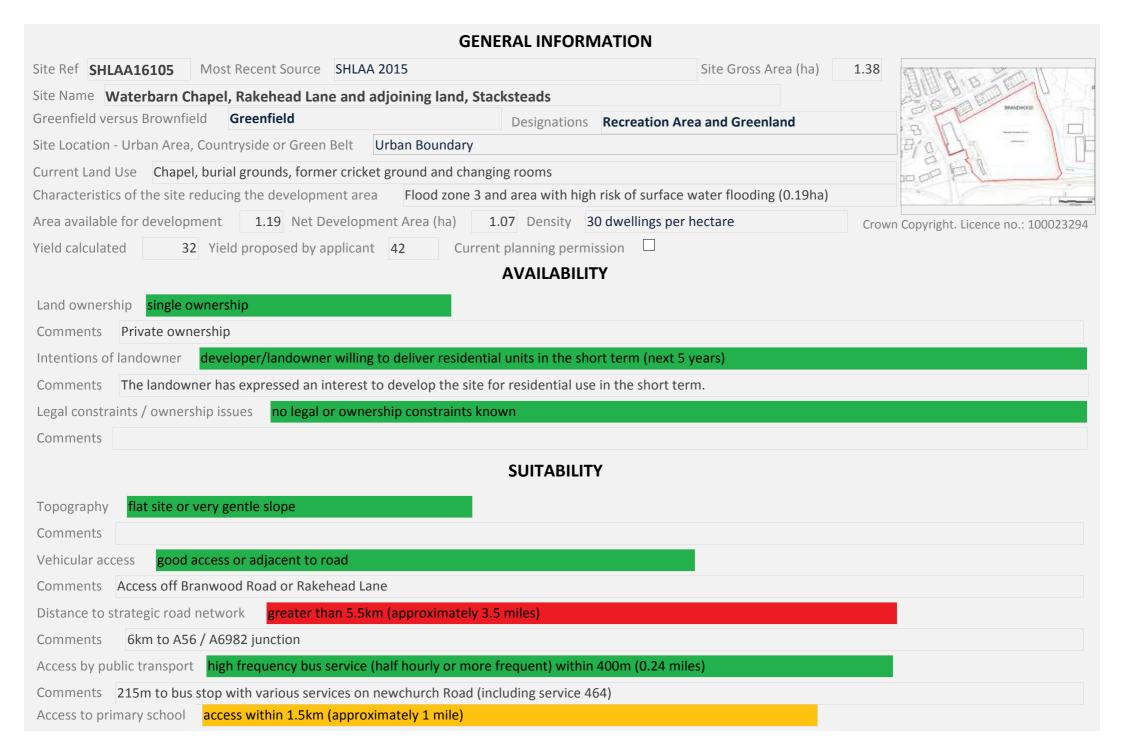
16 August 2018 Page 188 of 1050

Comments Approximately 500m to Bacup Holy Trinity Stacksteads primary school
Access to secondary school access within 1.5km (approximately 1 mile)
Comments 1.1 km to Fearns College
Access to GP surgery access within 3km (1.8 miles)
Comments Approximately 2km to Waterfoot Health Centre
Access to a local centre or convenience shop access within 500m (0.31 miles)
Comments Convenience store within 350m on Newchurch Road via a steep lane
Access to a park or play area access within 300m (0.18 miles)
Comments Playground and MUGA on the other side of the road (SHLAA16100)
Flood risk flood zone 1 or low surface water flood risk
Comments Small pockets area affected by surface water flooding (1 in a 1000 years event)
Ecological value located in a Biological Heritage Site, Local Geodiversity Site or Core Area or Stepping Stone areas
Comments Located in Stacksteads Gorge Local Geodiversity Site. Woodland area procted by TPO
Recreational value presence of Public Rights Of Way or informal use
Recreational value comme Public footpath goes through the site (but not designated as Public Right of Way) linking Heathfield Road to Newchurch Road
Heritage assets site contains or adjoins a Listed Building
Comments Adjoins the curtilage of Holy Tinity Church and Munn Monument, Newchurch Road (both graded II)
Landscape value low landscape impact
Comments Within Industrial Age landscape character type.
Land contamination potential contamination issues or known issues but capable of remediation
Comments Potential land contamination in the northern section of the site
Mineral sterilisation not within a Mineral Safeguarding Area or surface coal area
Comments
Land instability if no known issues and situated in a low risk development area
Comments
Proximity to dangerous structures not within any HSE consultation zones
Comments

16 August 2018 Page 189 of 1050

Bad neighbour site in residential or retail area
Comments Surrounded by residential properties and recreational uses
Constraints due to utilities no known utilities infrastructure on site
Comments
ACHIEVABILITY
Extra costs of development if some extra costs required
Comments Land engineering works to allow development on steep slopes. Ecological Impact assessment. High quality design and materials.
Market are low value market area (£150/sqm)
Comments
CONCLUSION
Availability summary Available now
Justification The site is in public ownership and available now for development.
Suitability summary Not suitable
The site has steep slopes and is largely covered by a wooded area protected by TPO. The wooded area has been excluded from the area available for development. The site has good access to local services. It is situated within the Stacksteads Gorge Local Geodiversity Site and adjoins the the Holy Trinity Church and a Munn Monument both listed (grade II). The area available for development is too small to enable tehd elievry of 5 or more dwellings, therefore the site is below the threshold for inclusion within the SHLAA.
Viability and achievability summary Achievable in medium to long term
Justification Extra costs are associated with the development and the site is situated in a low value market area. The development is considered to be marginally viable.
Conclusion Not developable or not to be included in the SHLAA
The site is largely covered by woodland and is protected by a Tree Preservation Order. The net development area is too small to enable the delivery of 5 or more houses. The site should not be included in the SHLAA.
Delivery (next 5 years) 0 Delivery (6 to 10 years) 0 Delivery (11 to 15 years) 0

16 August 2018 Page 190 of 1050



16 August 2018 Page 191 of 1050

Comments 1km to Holy Trinity primary school
Access to secondary school access within 1.5km (approximately 1 mile)
Comments 850m to the Fearns College
Access to GP surgery access within 3km (1.8 miles)
Comments 1.5km to Waterfoot Health Centre
Access to a local centre or convenience shop access within 500m (0.31 miles)
Comments 340m to convenience store on newchurch road (Premier)
Access to a park or play area access within 1.5km (approximately 1 mile)
Comments 615m to play area off Western Road
Flood risk more than 50% in flood zone 2 or affected by medium surface water flood risk, or more than 10% in flood zone 3 or affected by high surface water flood risk
Comments A small part of the site is within flood zone 3 and other parts of the site are at high risk of surface water flooding. The SFRA recommends withdrawal of the site due to the surface water flood risk.
Ecological value located in a Biological Heritage Site, Local Geodiversity Site or Core Area or Stepping Stone areas
Comments The site is within Stacksteads Gorge Local Geodiversity Site. Part of the site within wetland and heath ecological corridor.
Recreational value site within or contains park, play area or playing pitch currently in use
Recreational value comme The site is a former cricket ground that has not been in used since 5 years. The Playing Pitch Strategy states that cricket ground should be protected.
Heritage assets site contains or adjoins a Listed Building
Comments Waterbarn Baptist Chapel is a derelict Listed Building present on site
Landscape value low landscape impact
Comments The site is within the Industrial age landscape character type
Land contamination no known issues
Comments
Mineral sterilisation not within a Mineral Safeguarding Area or surface coal area
Comments
Land instability if no known issues and situated in a low risk development area
Comments

16 August 2018 Page 192 of 1050

Proximity to dangerous structures not within any HSE consultation zones
Comments
Bad neighbour site in mixed-use area (employment and residential area)
Residential properties to the north and west, active businesses to the east beyong the river and woodland to the south.
Constraints due to utilities presence of utilities infrastructure on site that can affect development
Comments Sewers present on site
ACHIEVABILITY
xtra costs of development if significant extra costs required
comments Flood risk assessment and mitigation. Heritage impact assessment and Listed Building Consent. Provision of an alternative cricket ground in the local area.
Market are low value market area (£150/sqm)
comments
CONCLUSION
vailability summary Available now
The landowner has expressed an interest to develop the site for 42 new dwellings in the short term.
uitability summary Not suitable
The site is at high risk of surface water flooding (1 in a 30 year rainfall event) and the draft SFRA recommends the withdrawal of the site. The site is not considered suitable for housing development on flood risk grounds. The Playing Pitch Strategy also states that cricket ground should be protected.
(iability and achievability summary Achievable now
There are significant extra costs associated with the development and the land is situated in a low value market area, however a site viability has been submitted for the site and an adjoining site, showing that the development is viable for 42 new dwellings. The site is considered to be achievable in the short term.
onclusion Not developable or not to be included in the SHLAA
The site is available and achievable in the short term, however it is not suitable for housing development due to high surface water flood risk. Deevlopment would also be contrary to the Playing Pitch Strategy as cricket ground should be protected.
Delivery (next 5 years) 0 Delivery (6 to 10 years) 0 Delivery (11 to 15 years) 0

16 August 2018 Page 193 of 1050

GENERAL INFORMATION

Site Ref SHLAA16107 Most R	Recent Source Officer suggestion		Site Gross Area (ha)	3.17
Site Name Land north of Blackw	wood Road, Stacksteads			
Greenfield versus Brownfield Gr	reenfield	Designations None		7
Site Location - Urban Area, Country	yside or Green Belt Countryside NOT a	djoining the urban area		
Current Land Use Grassland with	ı wooded area			080 1 7
Characteristics of the site reducing	the development area Wooded area (approximate)	to the north; 50% of the site with y 1ha)	willing landowners; stee	p slopes
Area available for development	0.34 Net Development Area (ha)	0.34 Density 30 dwellings per I	hectare	Crown Copyright. Licence no.: 100023294
Yield calculated 10 Yield I	proposed by applicant Curre	nt planning permission		
		AVAILABILITY		
Land ownership multiple owners	ship			
Comments 4 Land titles. Half of	f the site in public ownership (Lancashire (County Council), half of the site in	private ownership.	
Intentions of landowner develop	per/landowner willing to deliver resident	ial units in the short term (next 5 y	years)	
landowner (owning l	ner (owning 25%) expressed an interest fo less than 10%) of the site expressed an in C is willing to release the site for a housing	terest to develop the site. Anothe	er landowner owning 13%	· · · · · · · · · · · · · · · · · · ·
Legal constraints / ownership issue	es no legal or ownership constraints kn	own		
Comments				
		SUITABILITY		
Topography steep slope gradien	nt prohibiting development			
Comments Steep slopes within t	the northern section, however the area al	ong Blackwood Road is relatively t	flat	
Vehicular access good access or	or adjacent to road			
Comments Access from Blackwo	ood Road		-	
Distance to strategic road network	k greater than 5.5km (approximately 3	.5 miles)		
Comments				
Access by public transport no bus	us services within 400m (0.24 miles)			

16 August 2018 Page 194 of 1050

Comments 630m to bus stop with various services (including frequent service no. 464)
Access to primary school access within 1.5km (approximately 1 mile)
Comments Within 1km to Holy Trinity primary school
Access to secondary school access within 1.5km (approximately 1 mile)
Comments 1.5km to Fearns College
Access to GP surgery access within 3km (1.8 miles)
Comments 2.2km to Waterfoot Health Centre
Access to a local centre or convenience shop access within 1.5km (approximately 1 mile)
Comments 900m to convenience store on Newchurch Road
Access to a park or play area access within 1.5km (approximately 1 mile)
Comments 850m to Stacksteads Recreation Ground
Flood risk flood zone 1 or low surface water flood risk
Comments A very small area is affected by low surface water flood risk.
Ecological value adjacent to a SSSI, LNR, Biological Heritage Site, Local Geodiversity Site or Core Area or Stepping Stone areas
Comments The site is adjacent to the Stacksteads Gorge Local Geodiversity Site. A narrow strip of Wetland and Heath Corridor goes through the site.
Recreational value no recreational value
Recreational value comme
Heritage assets site contains or adjoins a Listed Building
Comments no 22, 24 and 26 Rakehead Lane are Listed Buildings Grade II are adjoining the site
Landscape value low landscape impact
Comments Site within the Settled Valleys Landscape Character Type, but would be very visible from the other side of the valley
Land contamination potential contamination issues or known issues but capable of remediation
Comments Some areas of the site have potential land contamination
Mineral sterilisation if entirely within or partly within a Mineral Safeguarding Area or surface coal area
Comments May require further site investigation
Land instability if no known issues and situated in a low risk development area
Comments

16 August 2018 Page 195 of 1050

Proximity to dangerous structures not within any HSE consultation zones
Comments
Bad neighbour site in mixed-use area (employment and residential area)
Comments Residential area, active employment area to the north and grazing field and former scrap yard to the south
Constraints due to utilities no known utilities infrastructure on site
Comments
ACHIEVABILITY

Extra costs of development if some extra costs required

Comments High quality design and materials to conserve the character of the local area and preserve the settings of the adjoining listed buildings. And a heritage impact assessment. Land contamination report.

Market are

low value market area (£150/sqm)

Comments

CONCLUSION

Availability summary Available now

Justification The landowner owning 50% of the site have expressed an interest to develop the site for residential use.

Suitability summary

Suitable now

Justification The site is on a gentle slope along Blackwood Road but is very steep northwards. A vehicular access can be provided from Blackwood Road. The site is situated further than 5.5 km / 3.5 miles away from a strategic road. The closest bus stop is situated 630m / 0.3 miles away, although requiring more than a 5 mins walk, a high quality bus route is accessible within 10 mins. The primary school, convenience shop and play area are within walking distance, however the secondary school and GP surgery are not within walking distances but can be accessed by public transport. There is no river flood risk and only a very small area is affected by low surface water flood risk. The site adjoins the Stackteads Gorge Local Geodiversity Site, so the development should not have a negative effect on the geological value of the adjoining site. The site is not considered to have any recreational value fro members of the. However, the site adjoins several listed buildings, therefore particular attention to the design and materials will be required and an heritage impact assessment will be required. The site is within the Settled valleys landscape character type and although situated in a prominent location should not have strong landscape impact. Certain areas of the site have potential land contamination therefore a land contamination report will be needed. The site is in the vicinity of an active employment area, however the site is screened by an area of woodland therefore the employment area should not have an impact in the amenity of the future residents. The southern part of the site along Blackwood Road is considered suitable for housing development in the short term provided that the constraints are adequately addressed.

Viability and achievability summary

Achievable now

Justification There are some extra costs associated with the development of the site (e.g. high quality design and materials, and land contamination assessment) and the site is within a low value market area, however it is considered that the development can be viable. The site is considered achievable in the short term.

16 August 2018 Page 196 of 1050 Deliverable in the next 5 years

Part of the site along Blackwood Road is available now and is suitable for housing development. The development is also considered viable and achievable in the short term. Part of the site (0.34 ha) along Blackwood Road is therefore deliverable in the short term.

Delivery (next 5 years)

10 Delivery (6 to 10 years)

0 Delivery (11 to 15 years)

0

16 August 2018 Page 197 of 1050

GENERAL INFORMATION

Site Ref SHLAA16108 Most Recent Source Officer suggestion Site Gross Area (ha) 0.67
Site Name Land off Rakehead Lane, Stacksteads
Greenfield versus Brownfield Greenfield Designations None
Site Location - Urban Area, Countryside or Green Belt Countryside NOT adjoining the urban area
Current Land Use Grazing land
Characteristics of the site reducing the development area Steep slopes at the edges of the site
Area available for development 0.46 Net Development Area (ha) 0.41 Density 30 dwellings per hectare Crown Copyright. Licence no.: 100023
Yield calculated 12 Yield proposed by applicant Current planning permission
AVAILABILITY
Land ownership multiple ownership
Comments Private ownerships (1 Land Title)
Intentions of landowner intentions unknown or not willing to release the site
Comments Intentions unknown
Legal constraints / ownership issues no legal or ownership constraints known
Comments Rights associated with the land title
SUITABILITY
Topography gradient present but can be mitigated
Comments Steep slopes at the edges of the site
Vehicular access access requires improvements
Comments Access off Rooley Moor which is narrow road
Distance to strategic road network greater than 5.5km (approximately 3.5 miles)
Comments 6.4km to A56/A682 junction
Access by public transport no bus services within 400m (0.24 miles)
Comments 800m to bus stop with high quality bus route (service 464)
Access to primary school access within 1.5km (approximately 1 mile)

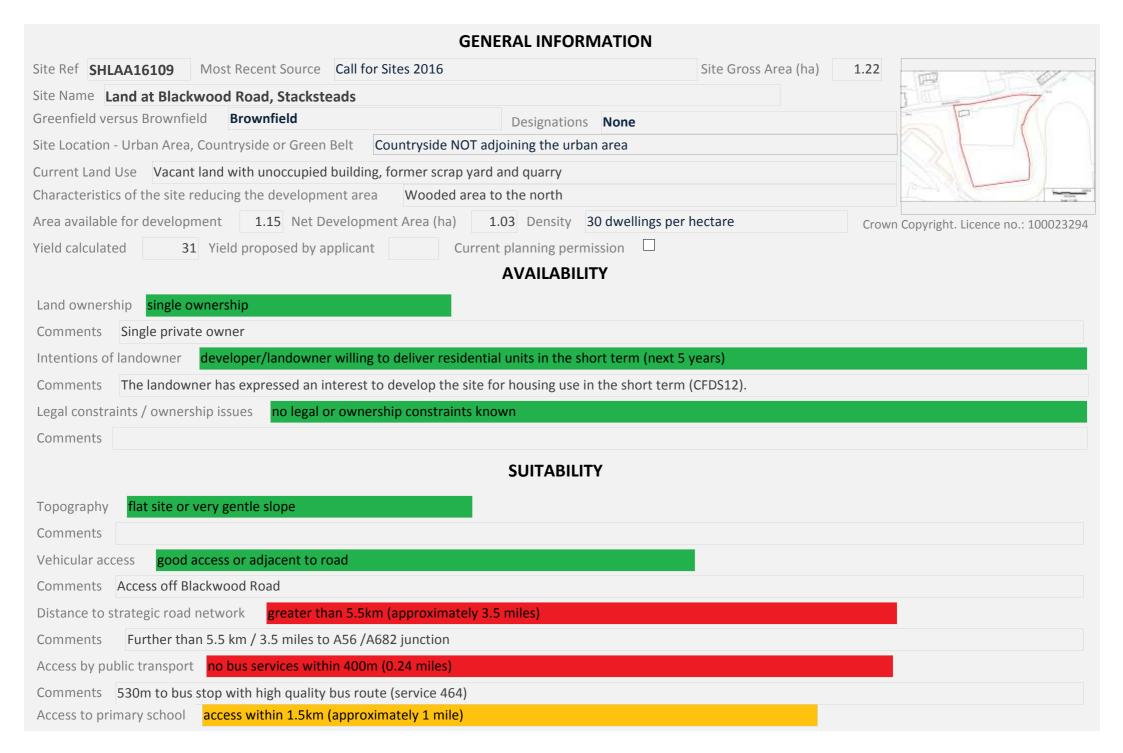
16 August 2018 Page 198 of 1050

Comments 1.3km to Bacup Holy Trinity primary school
Access to secondary school access within 1.5km (approximately 1 mile)
Comments 1.3km to Fearns College
Access to GP surgery access within 3km (1.8 miles)
Comments 2.1km to Waterfoot Health centre
Access to a local centre or convenience shop access within 1.5km (approximately 1 mile)
Comments 900m to convenience store on Newchurch Road
Access to a park or play area access within 1.5km (approximately 1 mile)
Comments 1.2km to Stacksteads playing pitch
Flood risk flood zone 1 or low surface water flood risk
Comments Rooley Moor Road and Blackwood Road are at low risk of surface water flooding
Ecological value not located in or adjacent to a Biological Heritage Site, Local Geodiversity Site or Core Area or Stepping Stone areas
Comments
Recreational value no recreational value
Recreational value comme
Heritage assets site contains or adjoins a Listed Building
Comments no 22, 24 and 26 Rakehead Lane are Listed Buildings Grade II within 60m
Landscape value low landscape impact
Comments Site within the Settled Valleys Landscape Character Type
Land contamination potential contamination issues or known issues but capable of remediation
Comments Small area to the north east of the site has potential land contamination
Mineral sterilisation if entirely within or partly within a Mineral Safeguarding Area or surface coal area
Comments May require further site investigation
Land instability if no known issues and situated in a low risk development area
Comments
Proximity to dangerous structures not within any HSE consultation zones
Comments

16 August 2018 Page 199 of 1050

Bad neighbour site in mixed-use area (employment and residential area)
Residential properties to the north, caravan pitch and scrapyard to the west, wooded area to the south and east.
Constraints due to utilities no known utilities infrastructure on site
Comments
ACHIEVABILITY
xtra costs of development if some extra costs required
omments Access improvement. High quality design and materials to conserve the character of the local area and preserve the settings of the adjoining listed buildings.
larket are low value market area (£150/sqm)
omments
CONCLUSION
vailability summary Available in medium to long term
The ownership and intentions of the landowners are unknown. The land is not available now but can become available in the long term.
uitability summary Suitable in medium to long term
There are steep slopes at the edges of the site that have been excluded for the area available for development. The vehicular access via Rooley Moor Road requires improvements as this is a narrow road. The site is situated further than 5.5 km / 3.5 miles from a strategic road network. The closest bus stop is situated within 800m down a steep hill. The convenience store can be accessed by walking (10 to 15 mins walk), however the primary school, secondary school and Health Centre are not within walking distance. The site is in the vicinity of Listed Buildings therefore particular attention to the design and materials used will be thought after. A part of the site has potential land contamination therefore a land contamination assessment will be needed. There is a scrap yard opposite the site on Rooley Moor Road that can affect the amenity of future residents in terms of traffic, noise, odour and dust. The site can become suitable in the medium to long term provided that the constraints identified are adequately addressed.
iability and achievability summary Achievable in medium to long term
There are extra costs associated with the development (e.g. access improvements, land contamination report, high quality design and materials) and the site is within a low value market area. It is considered that the site is marginally viable and can be achieved in the medium term.
onclusion Developable in the medium to long term (within 6 to 10 years, or after 10 years)
The site is not available, suitable and achievable now but can become available, suitable and achievable in the medium to long term. The site is therefore considered developable in the long term.
elivery (next 5 years) 0 Delivery (6 to 10 years) 0 Delivery (11 to 15 years) 12

16 August 2018 Page 200 of 1050



16 August 2018 Page 201 of 1050

Comments Within 850m to Holy Trinity Primary School
Access to secondary school access within 5km (approximately 3 miles)
Comments 2km to Fearns College
Access to GP surgery access within 3km (1.8 miles)
Comments 2.4km to Waterfoot Health Centre
Access to a local centre or convenience shop access within 1.5km (approximately 1 mile)
Comments 740m to convenience store on Newchurch Road
Access to a park or play area access within 1.5km (approximately 1 mile)
Comments within 700m to Stacksteads recreation ground via footpath
Flood risk flood zone 1 or low surface water flood risk
Comments A small area is affected by low surface water flooding.
Ecological value not located in or adjacent to a Biological Heritage Site, Local Geodiversity Site or Core Area or Stepping Stone areas
Comments Wetland and Heath Corridor
Recreational value no recreational value
Recreational value comme
Heritage assets site does not contain or adjoin a Listed Building and site is not within or adjoins a Conservation Area
Comments
Landscape value low landscape impact
Comments Site within the Settled Valleys Landscape Character Type
Land contamination potential contamination issues or known issues but capable of remediation
Comments Contamination testing carried out as part of the application 2011/0548 showed that the site is clear from contamination except from benzo(a)pyrene (BAP) to the north of the site. Further assessment will be required for the southern part of the site
Mineral sterilisation if entirely within or partly within a Mineral Safeguarding Area or surface coal area
Comments May require further site investigation
Land instability if no known issues and situated in a low risk development area
Comments
Proximity to dangerous structures not within any HSE consultation zones

16 August 2018 Page 202 of 1050

Comments		
Bad neighbour site in mixed-use area (employment and residential area)		
Comments Residential properties and wooded area		
Constraints due to utilities no known utilities infrastructure on site		
Comments		
ACHIEVABILITY		
Extra costs of development if some extra costs required		
Comments Land contamination report, especially for the southern part of the site		
Market are low value market area (£150/sqm)		
Comments		
CONCLUSION		
Availability summary Available now		
Justification The single landowner has expressed an interest to develop the site for housing within the next five years (call for sites 2016)		
Suitability summary Suitable in medium to long term		
Planning permission was granted for the change of use of former scrap yard to campsite for static and touring caravans (2011/0548). The site is situated 5.5km /3.5 miles away from a strategic road. The closest bus stop is also situated more than 400m from the site, but is still accessible by walking. The site is relatively isolated from local services. There is potential land contamination to the south of the site, as it has been used as a scrap yard and previously a quarry, therefore a land contamination report will be required. The site is considered suitable for housing development in the medium term, provided that the constraints identified can be adequately addressed.		
Viability and achievability summary Achievable now		
Justification There are extra costs associated with the development (e.g. land contamination report and potential decontamination) and the site is within a low value market area. However, the development is considered marginally viable and achievable in the short term.		
Conclusion Developable in the medium to long term (within 6 to 10 years, or after 10 years)		
Justification The site is available in the short term and the development is also achievable in the short term. However, the site is not considered suitable in the short term but can become suitable in the medium term provided that the constraints identified can be adequately mitigated.		
Delivery (next 5 years) 0 Delivery (6 to 10 years) 31 Delivery (11 to 15 years) 0		

16 August 2018 Page 203 of 1050

GENERAL INFORMATION

Site Ref SHLAA16110 Most Recent Source SHLAA2015 Site Gross Area (ha)	1.13
Site Name Shadlock Skip, Stacksteads	THE DELL STATE OF THE PARTY OF
Greenfield versus Brownfield Brownfield Designations None	RT-1/2
Site Location - Urban Area, Countryside or Green Belt Urban Boundary	The state of the s
Current Land Use Business units and yard	C J Ba
Characteristics of the site reducing the development area Flood zone 3 and wooded area to the south	0-
Area available for development 0.8 Net Development Area (ha) 0.72 Density 30 dwellings per hectare	Crown Copyright. Licence no.: 10002329
Yield calculated 22 Yield proposed by applicant Current planning permission	
AVAILABILITY	
Land ownership single ownership	
Comments Single private ownership	
Intentions of landowner developer/landowner willing to deliver residential units in the short term (next 5 years)	
Comments The landowners supports the development of Waterbarn Mill for housing (email received 01.12.2016)	
Legal constraints / ownership issues no legal or ownership constraints known	
Comments	
SUITABILITY	
Topography flat site or very gentle slope	
Comments	
Vehicular access access requires improvements	
Comments Access off Newchurch Road, however the current access to the car park is narrow	
Distance to strategic road network greater than 5.5km (approximately 3.5 miles)	
Comments Further than 5.5 km / 3.5 miles from A56 /A682 junction	
Access by public transport high frequency bus service (half hourly or more frequent) within 400m (0.24 miles)	
Comments 100m to bus stop with services 464 (every 15 mins) and 482 (half hourly)	
Access to primary school access within 1.5km (approximately 1 mile)	

16 August 2018 Page 204 of 1050

Comments 1.3km to Waterfoot Primary School
Access to secondary school access within 1.5km (approximately 1 mile)
Comments 1km to BRGS
Access to GP surgery access within 1km (0.6 miles)
Comments 1km to Waterfoot Health Centre
Access to a local centre or convenience shop access within 1.5km (approximately 1 mile)
Comments Within 600m to convenience shop on Newchurch road and 1.1km to Co-operative shop
Access to a park or play area access within 1.5km (approximately 1 mile)
Comments within 900m to play area off Western Road
Flood risk more than 50% in flood zone 2 or affected by medium surface water flood risk, or more than 10% in flood zone 3 or affected by high surface water flood risk
The part of the site within flood zone 3 has been excluded from the area available for development. A large part of the site is within flood zone 2 and the site has also small pockets affected by high, medium and low surface water flood risk.
Ecological value located in a Biological Heritage Site, Local Geodiversity Site or Core Area or Stepping Stone areas
Comments Within Stacksteads Gorge Local Geodiversity Site
Recreational value no recreational value
Recreational value comme
Heritage assets site does not contain or adjoin a Listed Building and site is not within or adjoins a Conservation Area
Comments
Landscape value low landscape impact
Comments Site within Industrial Age landscape character type
Land contamination potential contamination issues or known issues but capable of remediation
Comments The whole site has potential land contamination issues, therefore a land contamination survey will be required.
Mineral sterilisation not within a Mineral Safeguarding Area or surface coal area
Comments
Land instability if no known issues and situated in a low risk development area
Comments
Proximity to dangerous structures not within any HSE consultation zones

16 August 2018 Page 205 of 1050

Comments	
Bad neighbo	our site in mixed-use area (employment and residential area)
Comments	Residential properties to the east and north, businesses to the west, and wooded area to the south.
Constraints	due to utilities no known utilities infrastructure on site
Comments	
	ACHIEVABILITY
Extra costs o	f development if some extra costs required
Comments	Flood risk mitigation, land contamination survey and potential decontamination
Market are	low value market area (£150/sqm)
Comments	
	CONCLUSION
Availability s	ummary Available now
Justification	The business owner has expressed an interest to move the business uses into another location.
Suitability su	mmary Suitable in medium to long term
Justification	The access off Newchurch Road requires improvement. The site is situated further than 5.5 km / 3.5 miles from a strategic road, but it has good access to public transport. A convenience shop and play area are within walking distance from the site, however other services like the primary school, secondary school and GP surgery are not within walking distances but can be accessible by bus. The River Irwell is going through the site. The flood zone 3 has been excluded from the area available for development, however a large portion of the site is within flood zone 2. There are also pockets of site affected by high, medium and low surface water flood risk, including the access over the river. There is potential land contamination therefore a land contamination survey is required. The site is not considered suitable for housing development in the short term due to significant river and surface water flood risk. If the site passes the Exception Test than it can become suitable for housing development in the medium term.
Viability and	achievability summary Achievable in medium to long term
Justification	There are extra costs associated with the development and the site is within a low value market area. The site is considered marginally viable for housing development. The housing development is likely to be achieved in the medium to long term.
Conclusion	Developable in the medium to long term (within 6 to 10 years, or after 10 years)
Justification	The site is available in the short term, however it is not suitable for housing development in the short term due to the significant risk of flooding from the River Irwell and from surface water. If the site passes the Exception Test and appropriate flood mitigations are in place, then the site can become suitable in the long term. The development is considered marginally viable and achievable in the medium to long term. Overall, the site is developable in the long term.
Delivery (nex	

16 August 2018 Page 206 of 1050

16 August 2018 Page 207 of 1050

GENERAL INFORMATION

Site Ref SHLAA16112 Most Recent Source Call for sites 2016	Site Gross Area (ha)	0.17
Site Name Glen Mill, 640 Newchurch Road, Stacksteads		
Greenfield versus Brownfield Brownfield Designations None		S MIL
Site Location - Urban Area, Countryside or Green Belt		
Current Land Use Car repairs, spare parts sales, storage and distribution		
Characteristics of the site reducing the development area Flood zone 3		The second secon
Area available for development 0.16 Net Development Area (ha) 0.16 Density 70 dwelling	gs per hectare	Crown Copyright. Licence no.: 100023294
Yield calculated 11 Yield proposed by applicant 9 Current planning permission		
AVAILABILITY		
Land ownership single ownership		
Comments Single private ownership		
Intentions of landowner developer/landowner willing to deliver residential units in the short term (n	next 5 years)	
Comments The landowner has expressed an interest to develop the site for housing use in the short demolition of the mill and the erection of 9 residential units (2017/0130).	term. An outline planning appli	cation has been approved for the
Legal constraints / ownership issues no legal or ownership constraints known		
Comments		
SUITABILITY		
Topography flat site or very gentle slope		
Comments		
Vehicular access good access or adjacent to road		
Comments Good access off Newchurch Road		
Distance to strategic road network between 1.5km (approximately 1 mile) and 5.5km (approximately	ely 3.5 miles)	
Comments 5.4km to A56/A682 junction		
Access by public transport high frequency bus service (half hourly or more frequent) within 400m (0.2	24 miles)	
Comments Within 50m to bus stop with high quality bus route (service 464)		
Access to primary school access within 1.5km (approximately 1 mile)		

16 August 2018 Page 208 of 1050

Comments 1km to Waterfoot Primary School
Access to secondary school access within 1.5km (approximately 1 mile)
Comments 1km to Bacup and Rawtenstall Grammar School
Access to GP surgery access within 1km (0.6 miles)
Comments 900m to Waterfoot Health Centre
Access to a local centre or convenience shop access within 1.5km (approximately 1 mile)
Comments 1km to the Co-operative shop
Access to a park or play area access within 1.5km (approximately 1 mile)
Comments 850m to playing field at High Mill
Flood risk less than 50% in flood zone 2 or affected by medium surface water flood risk
Comments The southern boundary of the site is affected by flood zone 3 and 2. There is also a small pocket at low risk of surface water flooding at the centre of the site.
Ecological value located in a Biological Heritage Site, Local Geodiversity Site or Core Area or Stepping Stone areas
Comments Site located within Stacksteads Gorge Local Geodiversity Site
Recreational value no recreational value
Recreational value comme
Heritage assets site does not contain or adjoin a Listed Building and site is not within or adjoins a Conservation Area
Comments
Landscape value low landscape impact
Comments Site within Industrial Age landscape character type
Land contamination potential contamination issues or known issues but capable of remediation
Comments The southern half of the site has potential land contamination issues, therefore a land contamination survey will be required.
Mineral sterilisation not within a Mineral Safeguarding Area or surface coal area
Comments
Land instability if no known issues and situated in a low risk development area
Comments
Proximity to dangerous structures not within any HSE consultation zones

16 August 2018 Page 209 of 1050

Comments	
Bad neighbo	ur site in mixed-use area (employment and residential area)
Comments	Garage to the west, houses to the north, bungalows to the east, River Irwell and wooded area to the south
Constraints	due to utilities no known utilities infrastructure on site
Comments	
	ACHIEVABILITY
Extra costs of	f development if some extra costs required
Comments	Flood risk mitigation, land contamination survey (and potential decontamination)
Market are	low value market area (£150/sqm)
Comments	
	CONCLUSION
Availability su	ummary Available now
Justification	The site is in single private ownership and the owner has expressed an interest to develop the site for residential use. An outline application for the demolition of the mill and the erection of 9 dwellings has been approved. The site is available in the short term.
Suitability su	mmary Suitable now
Justification	The site is flat with a good vehicular access from Newchurch Road. It is situated within 5.5km /3.5 miles to a strategic road and has good access to a frequent bus service. Local services are within walking distances and can also be accessed by bus. The southern boundary of the site is within flood zone 3 and 2, therefore adequate flood mitigation is required. The SFRA recommends to consider the layout and design of the development in accordance with a Flood risk Assessment. The site is situated within the Stacksteads Gorge Local Geodiversity Site. There is potential land contamination therefore a land contamination assessment is required. There is an active garage to the west of the site, it is considered that the garage activities will not affect the amenity of future residents. The site is considered suitable for housing development in the short term, provided that the constraints are adequately addressed
Viability and	achievability summary Achievable now
Justification	There are extra costs associated with the development of the site (e.g. flood risk mitigation, land contamination survey) and the site is within a low value market area. However, it is considered that the site can still be viable. The site is likely to be achievable in the short term.
Conclusion	Deliverable in the next 5 years
Justification	The site is available and suitable, however some constraints need to be addressed prior to development (e.g. flood risk and land contamination). The site is considered to be viable and achievable in the short term.
Delivery (nex	t 5 years) 9 Delivery (6 to 10 years) 0 Delivery (11 to 15 years) 0

16 August 2018 Page 210 of 1050

GENERAL INFORMATION
Site Ref SHLAA18418 Most Recent Source Draft Local Plan Reg 18 Comment Site Gross Area (ha) 0.08
Site Name Land east of 119 Booth Road, Stacksteads
Greenfield versus Brownfield Split greenfield and brownfield Designations None
Site Location - Urban Area, Countryside or Green Belt Green Belt NOT adjoining the urban area
Current Land Use Shrubs, trees and one shed
Characteristics of the site reducing the development area High surface water flood risk
Area available for development 0.05 Net Development Area (ha) 0.05 Density 30 dwellings per hectare Crown Copyright. Licence no.: 100023294
Yield calculated 1 Yield proposed by applicant Current planning permission
AVAILABILITY
Land ownership single ownership
Comments private ownership
Intentions of landowner developer/landowner willing to deliver residential units in the short term (next 5 years)
Comments The landowner expressed an intention to develop the site for housing within the summer 2017 consultation.
Legal constraints / ownership issues no legal or ownership constraints known
Comments
SUITABILITY
Topography gradient present but can be mitigated
Comments
Vehicular access good access or adjacent to road
Comments Vehicular access to be created off Booth Rd
Distance to strategic road network greater than 5.5km (approximately 3.5 miles)
Comments More than 6km to A56/A682 junction
Access by public transport medium frequency bus service (hourly) or low frequency (less then hourly) bus service within 400m (0.24 miles)
Comments 150m to bus stop on Booth Road with medium frequency bus route (463)
Access to primary school access within 1.5km (approximately 1 mile)

16 August 2018 Page 211 of 1050

Comments 800m to Bacup Holy Trinity CoE primary School
Access to secondary school access within 1.5km (approximately 1 mile)
Comments Within 400m to Fearns College
Access to GP surgery access within 3km (1.8 miles)
Comments 1.5km to Waterfoot Health Centre
Access to a local centre or convenience shop access within 1.5km (approximately 1 mile)
Comments 700m to local shop on Newchurch Road
Access to a park or play area access within 1.5km (approximately 1 mile)
Comments 500m to former criket ground off Brandwood Road and 1km to Edgeside Park
Flood risk more than 50% in flood zone 2 or affected by medium surface water flood risk, or more than 10% in flood zone 3 or affected by high surface water flood risk
Comments The north-east part of the site is an area of high surface water flood risk.
Ecological value located in a Biological Heritage Site, Local Geodiversity Site or Core Area or Stepping Stone areas
Comments The site is within A Local Geodiversity Site and is covered by shrub and trees.
Recreational value no recreational value
Recreational value comme Public right of way adjoing the site
Heritage assets site does not contain or adjoin a Listed Building and site is not within or adjoins a Conservation Area
Comments Listed buildings situated off Booth Road to the east. Design should be in keeping with the character of the local area.
Landscape value low landscape impact
Comments Site within Settled Valleys landscape character type.
Land contamination no known issues
Comments
Mineral sterilisation not within a Mineral Safeguarding Area or surface coal area
Comments
Land instability if no known issues and situated in a low risk development area
Comments
Proximity to dangerous structures not within any HSE consultation zones
Comments

16 August 2018 Page 212 of 1050

Bad neighbour site in residential or retail area
Comments
Constraints due to utilities no known utilities infrastructure on site
Comments
ACHIEVABILITY
Extra costs of development no extra costs to what is normally required (e.g. planning conditions, affordable housing, planning obligations)
Comments Mitigation of surface water flood risk. Tree and shrub clearing.
Market are low value market area (£150/sqm)
Comments
CONCLUSION
Availability summary Available now
Justification The site has been put forward during the draft Local Plan Regulation 18 consultation in summer 2017. The site is considered available for development.
Suitability summary Suitable in medium to long term
The site can be accessed from Booth Road. It is covered by shrub and trees but no TPO has been identified. The site is sitauted within the Green Belt and a Local Geodiversity Site. It is considered that the site could constitute an infill between the semi-detached properties to the west and the garage colony to the east in a rural location. There is a high risk of surface water flood risk on part of the site therefore appropriate mitigation should be considered.
Viability and achievability summary Achievable in medium to long term
Justification
Conclusion Not developable or not to be included in the SHLAA
Justification The site could constitute an infill between houses and a garage colony wihin a rural location, but could only deliver one house, therefore the site should not be inluded in the SHLAA.
Delivery (next 5 years) 0 Delivery (6 to 10 years) 0 Delivery (11 to 15 years) 0

16 August 2018 Page 213 of 1050

GENERAL INFORMATION

Site Ref SHLAA18420 Most Recent Source Draft Local Plan Reg 18 Comment Site Gross Area (ha) 0.13
Site Name Brearley Street Garage Site
Greenfield versus Brownfield Brownfield Designations None
Site Location - Urban Area, Countryside or Green Belt Urban Boundary
Current Land Use Garage colony
Characteristics of the site reducing the development area Unknown ownership for part of the site (0.02ha)
Area available for development
Yield calculated 3 Yield proposed by applicant Current planning permission
AVAILABILITY
Land ownership multiple ownership
Comments Partly public ownership (0.11ha) partly unknown (0.02ha)
Intentions of landowner developer/landowner willing to deliver residential units in the short term (next 5 years)
Comments The site within public ownership is available for development.
Legal constraints / ownership issues no legal or ownership constraints known
Comments
SUITABILITY
Topography gradient present but can be mitigated
Comments
Vehicular access good access or adjacent to road
Comments Access from Brearley Street
Distance to strategic road network greater than 5.5km (approximately 3.5 miles)
Comments 7km to A56/ A682 junction
Access by public transport high frequency bus service (half hourly or more frequent) within 400m (0.24 miles)
Comments Within 200m to bus stop with access to a high quality bus route (464)
Access to primary school access within 500m (0.31 miles)

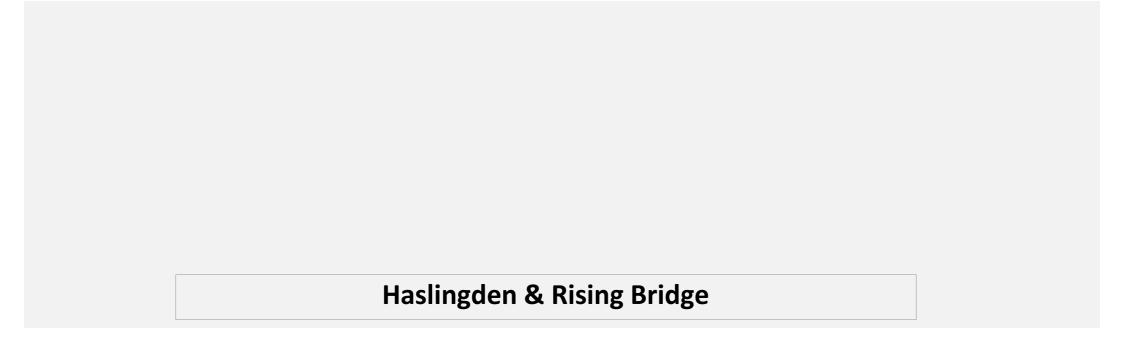
16 August 2018 Page 214 of 1050

Comments Within 400m to St Joseph's Roman Catholic Primary School
Access to secondary school access within 1.5km (approximately 1 mile)
Comments 1.4km to Fearns College
Access to GP surgery access within 3km (1.8 miles)
Comments 2.6km to Irwell Medical Practice
Access to a local centre or convenience shop access within 500m (0.31 miles)
Comments Wthin 100m to shops on Newchurch Road
Access to a park or play area access within 1.5km (approximately 1 mile)
Comments within 500m to playing pitch
Flood risk flood zone 1 or low surface water flood risk
Comments Low risk of surface water flooding
Ecological value not located in or adjacent to a Biological Heritage Site, Local Geodiversity Site or Core Area or Stepping Stone areas
Comments
Recreational value no recreational value
Recreational value comme
Heritage assets site does not contain or adjoin a Listed Building and site is not within or adjoins a Conservation Area
Comments
Landscape value low landscape impact
Comments Within surburban landscape character type.
Land contamination no known issues
Comments
Mineral sterilisation not within a Mineral Safeguarding Area or surface coal area
Comments
Land instability if no known issues and situated in a low risk development area
Comments
Proximity to dangerous structures not within any HSE consultation zones
Comments

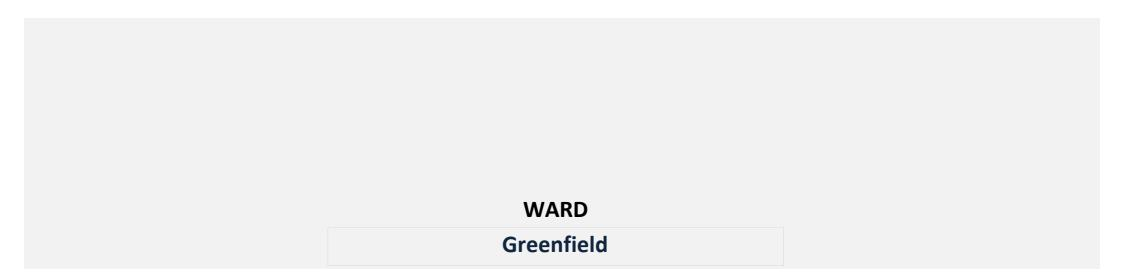
16 August 2018 Page 215 of 1050

Bad neighbour site in residential or retail area
Comments
Constraints due to utilities presence of utilities infrastructure on site that can affect development
Comments Surface water sewer present undergound
ACHIEVABILITY
Extra costs of development no extra costs to what is normally required (e.g. planning conditions, affordable housing, planning obligations)
Comments Demolition of sheds.
Market are low value market area (£150/sqm)
Comments
CONCLUSION
Availability summary Available now
Justification Part of the site (0.11ha) is available for development.
Suitability summary Suitable now
Justification The site is considered suitable for development althoughthe layout will be limited by the presence of undergound utilities structures.
Viability and achievability summary Achievable in medium to long term
Justification The site is considered viable and achievable in the short to medium term.
Conclusion Not developable or not to be included in the SHLAA
Part of the site is available for development and the site is considered suitable for residential use. However, approximately 3 dwellings can be delivered on the site therefore the site should not included within the SHLAA. However, if a higher density of units is considered (e.g. 50 houses per hectare for terraced houses), then the site could deliver 5 dwellings and be considered within the SHLAA.
Delivery (next 5 years) 0 Delivery (6 to 10 years) 0 Delivery (11 to 15 years) 0

16 August 2018 Page 216 of 1050



16 August 2018 Page 217 of 1050



16 August 2018 Page 218 of 1050

GENERAL INFORMATION

Site Ref SHLAA16276 Most Recent Source Call for Sites 2016 Site Gross Area (ha) 4.78		
Site Name Land off Blackburn Road, Ewood Bridge		
Greenfield versus Brownfield Split greenfield and brownfield Designations None		
Site Location - Urban Area, Countryside or Green Belt Green Belt adjoining the urban area		
Current Land Use Storage yard and grassland area to the north		
Characteristics of the site reducing the development area Grassland and Woodland Stepping Stone habitat (1.84 ha)		
Area available for development 2.94 Net Development Area (ha) 2.2 Density 30 dwellings per hectare Crown Copyright. Licence no.: 10002329		
Yield calculated 66 Yield proposed by applicant Current planning permission		
AVAILABILITY		
Land ownership multiple ownership		
Comments Private and public ownership		
Intentions of landowner developer/landowner willing to deliver residential units in the short term (next 5 years)		
Comments The private and public landowners are willing to develop the site for residential use or mixed-use development (call for site 2016).		
Legal constraints / ownership issues no legal or ownership constraints known		
Comments		
SUITABILITY		
Topography flat site or very gentle slope		
Comments		
Vehicular access good access or adjacent to road		
Comments Access from Blackburn Road		
Distance to strategic road network within 1.5km (approximately 1 mile)		
Approximately 1.3km to A56 / Manchester Road junction		
Access by public transport high frequency bus service (half hourly or more frequent) within 400m (0.24 miles)		
Comments Site adjoins bus stop on Blackburn Road - X41 and 842		
Access to primary school access within 1.5km (approximately 1 mile)		

16 August 2018 Page 219 of 1050

Comments 1,1 km to Edenfield Church of England School Access to secondary school access within 1.5km (approximately 1 mile) Comments 1 km to Haslingden High School Specialist Arts College Access to GP surgery access within 3km (1.8 miles) Comments 2,8 km to nearest GP in Haslingden Access to a local centre or convenience shop no access within 1.5km (approximately 1 mile) Comments 1.6km to Tesco superstore access within 1.5km (approximately 1 mile) Access to a park or play area Comments The football ground at Ewood Bridge is no longer in use. Approximately 870m to Clod Lane play area less than 50% in flood zone 2 or affected by medium surface water flood risk Flood risk Comments Less than 10% of the site in flood zone 3 and less than 50% of the site in flood zone 2. Less than 10% of the site at high risk of surface water flooding along the East Lancashire Railway. Ecological value located in a Biological Heritage Site, Local Geodiversity Site or Core Area or Stepping Stone areas Comments Parts of the site within Grassland and Woodland Stepping Stone Habitat. Large part of the site within the Wetland and Heath corridor. Recreational value presence of Public Rights Of Way or informal use Recreational value comme Public right of way along the western boundary of the site site contains or adjoins a Listed Building Heritage assets Comments Ashenbottom Farm on Blackburn Road is a listed building grade II adjoining the site. Ewood Hall (grade II*) is situated on the other side of Blackburn Road medium landscape impact Landscape value Comments Site is within the Settled Valleys landscape character type, however, the northern part of the site is not considered suitable for development on landscape grounds according to the detailed landscape study (2015). Land contamination potential contamination issues or known issues but capable of remediation Comments Potential land contamination. if entirely within or partly within a Mineral Safeguarding Area or surface coal area Mineral sterilisation Comments May require further site investigation Land instability if no known issues and situated in a low risk development area Comments

16 August 2018 Page 220 of 1050

Proximity to dangerous structures not within any HSE consultation zones			
Comments			
Bad neighbour site in mixed-use area (employment and residential area)			
Comments Businesses, some residential properties and grassland			
Constraints due to utilities no known utilities infrastructure on site			
Comments			
ACHIEVABILITY			
Extra costs of development if some extra costs required			
Comments Flood risk assessment and mitigation. Ecological and heritage impact assessment. Landscape assessment. Land contamination survey /remediation.			
Market are high value market area (£190 to £210/sqm)			
Comments			
CONCLUSION			

Justification

Parts of the site are at risk of river and surface water flooding, thus a flood risk assessment is required. The site is isolated from local services. Parts of the site have high ecological value as they are identified as Stepping Stone Habitats on the lancashire ecological network maps. These areas have been excluded from the area available for development. Ashenbottom Farm is a listed building grade II that adjoins the site, so an heritage impact assessment is required to ensure the setting of the listed building is preserved. The site is within the Settled Valleys landscape character type, however the landscape study undertook in 2015 concluded that the northern section of the site is unsuitable for development on landscape grounds. There are operational businesses to the west and east of the site. The site is likely to be more appropriate for an employment use or mixed-use due to the presence of employment sites in the vicinity and the distance of the site from local services.

Viability and achievability summary Achievable in medium to long term

Available now

Availability summary

Justification Extra costs have been identified but since the site is within a high value market area, the development is considered viable. The agent stated in the letter dated March 2016 that the site could be delivered within 1 to 5 years post-adoption of the Local Plan. The emerging Local Plan is expected to be in 2020, therefore the delivery of the site is likely to be in the medium term.

Conclusion Developable in the medium to long term (within 6 to 10 years, or after 10 years)

Justification The landowners are willing to release the site for residential or mixed-use development.

Justification The site is available now and can be suitable for a mixed-use development or for an employment site. The development is considered viable and can be achieved in the medium term.

16 August 2018 Page 221 of 1050

Delivery (next 5 years) 0 Delivery (6 to 10 years) 60 Delivery (11 to 15 years) 6

16 August 2018 Page 222 of 1050

GENERAL INFORMATION

Site Ref SHLAA16280 Most Recent Source SHLAA 2010 Site Gross Area (ha) 0.18
Site Name Land at Holme Lane, Haslingden
Greenfield versus Brownfield Greenfield Designations None
Site Location - Urban Area, Countryside or Green Belt Green Belt adjoining the urban area
Current Land Use Grassland
Characteristics of the site reducing the development area None
Area available for development 0.18 Net Development Area (ha) 0.18 Density 30 dwellings per hectare Crown Copyright. Licence no.: 10002:
Yield calculated 5 Yield proposed by applicant Current planning permission
AVAILABILITY
Land ownership multiple ownership
Comments Private ownerships. Both owners agree to release the site.
Intentions of landowner developer/landowner willing to deliver residential units in the short term (next 5 years)
Comments The landowners have expressed an interest to develop the site for residential use during the call for sites 2008.
Legal constraints / ownership issues no legal or ownership constraints known
Comments
SUITABILITY
Topography flat site or very gentle slope
Comments
Vehicular access access is a major constraint and significant new infrastructure is required
Comments Poor access via Holme Lane which is a narrow track
Distance to strategic road network within 1.5km (approximately 1 mile)
Comments 300m to A56/Manchester Road junction
Access by public transport high frequency bus service (half hourly or more frequent) within 400m (0.24 miles)
Comments 230m to bus stop on Manchester Road with half hourly bus service (X41) as well as 842.
Access to primary school access within 1.5km (approximately 1 mile)

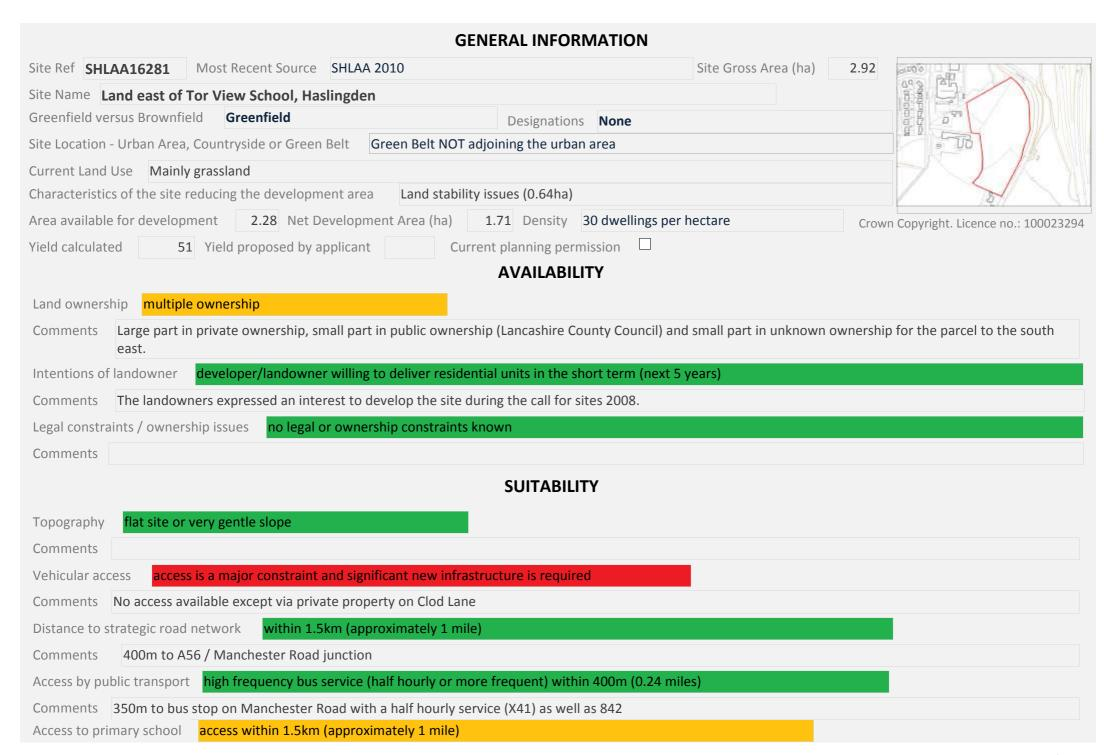
16 August 2018 Page 223 of 1050

Comments 660m to Broadway Primary School
Access to secondary school access within 1.5km (approximately 1 mile)
Comments 1490m to Haslingden High School
Access to GP surgery access within 3km (1.8 miles)
Comments 1730m to nearest GP
Access to a local centre or convenience shop access within 1.5km (approximately 1 mile)
Comments 630m to Tesco superstore
Access to a park or play area access within 1.5km (approximately 1 mile)
Comments 1150m to nearest play area
Flood risk flood zone 1 or low surface water flood risk
Comments
Ecological value not located in or adjacent to a Biological Heritage Site, Local Geodiversity Site or Core Area or Stepping Stone areas
Comments
Recreational value no recreational value
Recreational value comme
Heritage assets site does not contain or adjoin a Listed Building and site is not within or adjoins a Conservation Area
Comments Woolpack Inn (listed building grade II) situated 150m to the west but not adjoining the site
Landscape value low landscape impact
Comments Suburban
Land contamination potential contamination issues or known issues but capable of remediation
Comments Contaminated land from former Bengate Works
Mineral sterilisation not within a Mineral Safeguarding Area or surface coal area
Comments
Land instability if no known issues and situated in a low risk development area
Comments
Proximity to dangerous structures not within any HSE consultation zones
Comments

16 August 2018 Page 224 of 1050

Bad neighbo	ur site in resid	dential or retail area
Comments	Residential are	a, grassland, nursery and A56
Constraints	due to utilities	no known utilities infrastructure on site
Comments		
		ACHIEVABILITY
Extra costs of	f development	if some extra costs required
Comments	Improvement o	f the vehicular access. Land contamination survey and remediation.
Market are	high value mar	ket area (£190 to £210/sqm)
Comments		
		CONCLUSION
Availability su	ummary <mark>Ava</mark>	ilable now
Justification	The landowne	rs put the site forward during the call for sites in 2008.
Suitability su	mmary <mark>Suital</mark>	ple in medium to long term
Justification	development.	access is a significant constraint as Holme Lane is a narrow track. The access needs to be improved to allow traffic that will be generated by the The land was formerly used by Bentgate Works so there is potential land contamination. A survey is recommended and if contamination is found, d be adequately remediated prior to a residential development. The site can become suitable in the medium term provided that those issues can
Viability and	achievability su	mmary Achievable now
Justification		we been identified with the development of the site (e.g. vehicular access improvement, land contamination survey and remediation). The site is alue market area and despite the small scale of development it is considered viable. Once the constraints have been adressed, the site can be e short term.
Conclusion	Developable in	the medium to long term (within 6 to 10 years, or after 10 years)
Justification		sidered available in the short term and become suitable once the constraints identified above have been adequately dealt with. The site is ble and achievable in the shrt term. Overall, the site is developable in the medium term.
Delivery (nex	t 5 years)	O Delivery (6 to 10 years) 5 Delivery (11 to 15 years) 0

16 August 2018 Page 225 of 1050



16 August 2018 Page 226 of 1050

Comments 740m to Broadway Primary School
Access to secondary school access within 1.5km (approximately 1 mile)
Comments 980m to Haslingden High School Specialist Arts College
Access to GP surgery access within 3km (1.8 miles)
Comments 1770m to nearest GP
Access to a local centre or convenience shop access within 1.5km (approximately 1 mile)
Comments 830m to Tesco superstore
Access to a park or play area access within 1.5km (approximately 1 mile)
Comments 800m to nearest play area
Flood risk less than 50% in flood zone 2 or affected by medium surface water flood risk
Comments Small pockets of land, less than 10% of the site, are at high and medium risk of surface water flooding
Ecological value not located in or adjacent to a Biological Heritage Site, Local Geodiversity Site or Core Area or Stepping Stone areas
Comments Woodland and Grassland corridor
Recreational value no recreational value
Recreational value comme
Heritage assets site does not contain or adjoin a Listed Building and site is not within or adjoins a Conservation Area
Comments Woolpack Inn (listed building grade II) situated 270m to the north but not adjoining the site
Landscape value medium landscape impact
Comments Site within the Settled Valleys, however the landscape assessment (2015) concluded that only the northern section of the site is suitable for development on landscape grounds.
Land contamination no known issues
Comments
Mineral sterilisation not within a Mineral Safeguarding Area or surface coal area
Comments
Land instability if severe instability issues or entirely or partly within a high risk development area
Comments May require further site investigation or a coal mining risk assessment
Proximity to dangerous structures not within any HSE consultation zones

16 August 2018 Page 227 of 1050

Comments		
Bad neighbour site in residential or retail area		
Comments Schools and day centre, grassland, residential area		
Constraints due to utilities no known utilities infrastructure on site		
Comments		
ACHIEVABILITY		
Extra costs of development if significant extra costs required		
Comments New vehicular access required. Flood risk assessment. Land stability report.		
Market are high value market area (£190 to £210/sqm)		
Comments		
CONCLUSION		
Availability summary Available in medium to long term		
Justification The landowner expressed an interest to develop the site during the call for sites in 2008 but did not renew his interest during the 2016 call for sites. It is considered that the site can be available in the medium term.		
Suitability summary Suitable in medium to long term		
There is no existing vehicular access to the site. A new access can potentially be created via the residential property to the west. A flood risk assessment should be undertaken. The southern part of the site has land stability issue and has been excluded from the area available for development. The northern section of the site can become suitable in the medium to long term if a new access is created.		
Viability and achievability summary Achievable in medium to long term		
Justification The viability of the site is affected by the creation of a new access. A land stability report is also recommended to ensure there are no land stability issues. The development can be marginally viable. It can be deliverable in the medium to long term.		
Conclusion Developable in the medium to long term (within 6 to 10 years, or after 10 years)		
Justification The site can become available and suitable in the medium term. The development is considered marginally viable and be achieved in the medium to long term. Overall, the development is considered developable in the medium to long term.		
Delivery (next 5 years) 0 Delivery (6 to 10 years) 51 Delivery (11 to 15 years) 0		

16 August 2018 Page 228 of 1050

GENERAL INFORMATION

Site Ref SHLAA16282 Most Recent Source Call for Sites 2016 (CFDS22) Site Gross Area (ha) 0.42
Cita Nama Cladia a di Haliana Haliana
Site Name Clod Lane, Haslingden Greenfield versus Brownfield Brownfield Designations None Site Location - Urban Area Country vide or Green Polt - Green Polt adjoining the urban area
Greenfield versus Brownfield Brownfield Designations None Site Location - Urban Area, Countryside or Green Belt Green Belt adjoining the urban area
Current Land Use Dwelling, stables and ménage
Characteristics of the site reducing the development area Two dwellings and private garden.
Area available for development 0.18 Net Development Area (ha) 0.18 Density 30 dwellings per hectare Crown Copyright. Licence no.: 10002329
Yield calculated 5 Yield proposed by applicant Current planning permission
AVAILABILITY
Land ownership single ownership
Comments Private ownership
Intentions of landowner developer/landowner willing to deliver residential units in the short term (next 5 years)
Comments The landowner expressed an interest to develop the site for residential or employment use in the call for sites 2016.
Legal constraints / ownership issues no legal or ownership constraints known
Comments
SUITABILITY
Topography flat site or very gentle slope
Comments
Vehicular access good access or adjacent to road
Comments Access from Clod Lane
Distance to strategic road network within 1.5km (approximately 1 mile)
Comments 365m to A56/ Manchester Road junction
Access by public transport high frequency bus service (half hourly or more frequent) within 400m (0.24 miles)
Comments Less than 300m to bus stop with a half hourly service (X41) and 842.
Access to primary school access within 1.5km (approximately 1 mile)

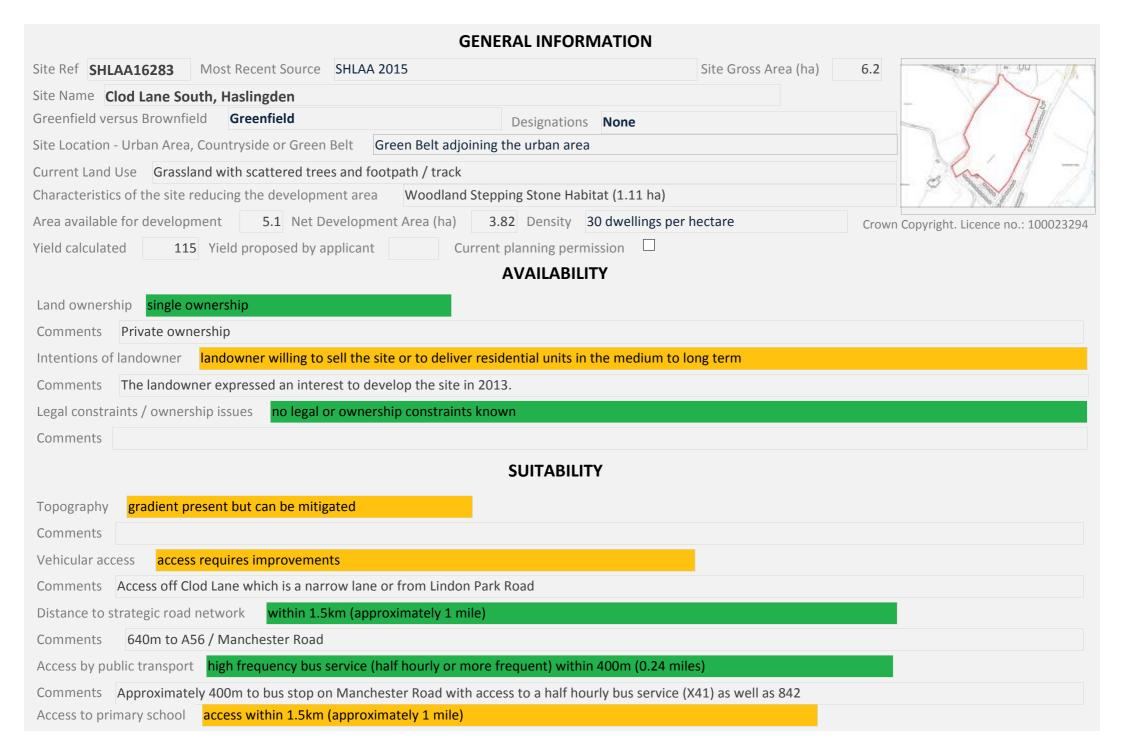
16 August 2018 Page 229 of 1050

Comments 725m to Broadway Primary School
Access to secondary school access within 1.5km (approximately 1 mile)
Comments 890m to Haslingden High School Specialist Arts College
Access to GP surgery access within 3km (1.8 miles)
Comments 1760m to nearest GP
Access to a local centre or convenience shop access within 1.5km (approximately 1 mile)
Comments 730m to Tesco superstore
Access to a park or play area access within 1.5km (approximately 1 mile)
Comments 990m to nearest play area
Flood risk flood zone 1 or low surface water flood risk
Comments
Ecological value not located in or adjacent to a Biological Heritage Site, Local Geodiversity Site or Core Area or Stepping Stone areas
Comments
Recreational value no recreational value
Recreational value comme
Heritage assets site does not contain or adjoin a Listed Building and site is not within or adjoins a Conservation Area
Comments Woolpack Inn (listed building grade II) situated 325m to the north and not adjoining the site
Landscape value low landscape impact
Comments Settled Valleys.
Land contamination potential contamination issues or known issues but capable of remediation
Comments A part of the site has potential land contamination
Mineral sterilisation not within a Mineral Safeguarding Area or surface coal area
Comments
Land instability if severe instability issues or entirely or partly within a high risk development area
Comments May require further site investigation or a coal mining risk assessment
Proximity to dangerous structures not within any HSE consultation zones
Comments

16 August 2018 Page 230 of 1050

Bad neighbour site in residential or retail area
Comments
Constraints due to utilities no known utilities infrastructure on site
Comments
ACHIEVABILITY
Extra costs of development if some extra costs required
Comments Land contamination survey. Coal Mining Risk Assessment.
Market are high value market area (£190 to £210/sqm)
Comments
CONCLUSION
Availability summary Available now
Instification The site is available now as the landowner put the site forward during the call for sites 2016.
Suitability summary Suitable in medium to long term
There is potential land contamination on part of the site therefore a land contamination survey is required. The site is also situated partly within the Coal Authority High Risk Development Area, so a Coal Mining Risk Assessment is recommended to understand the risk associated with coal mining legacy. The site can become suitable for development provided that if land contamination is found it can be remediated and if there are any risk associated with former coal mining that it can be adequately mitigated. It is considered that those constraints can be adressed in the short to medium term.
Viability and achievability summary Achievable now
Extra costs have been identified for the development of the site, but because the site is within a high value market area, the development is considered viable. The site is cosnidered achievable in the short term.
Conclusion Developable in the medium to long term (within 6 to 10 years, or after 10 years)
The site is available now and the development is considered viable and achievable in the short term. The site is considered to be suitable for a residential scheme provided that the constraints identified above (e.g. potential land contamination and coal mining legacy) can be adequately addressed.
Delivery (next 5 years) 0 Delivery (6 to 10 years) 5 Delivery (11 to 15 years) 0

16 August 2018 Page 231 of 1050



16 August 2018 Page 232 of 1050

Comments 870m to Broad	dway Primary School
Access to secondary school	access within 1.5km (approximately 1 mile)
Comments 470m to Hasli	ngden High School Specialist Arts College
Access to GP surgery acce	
Comments 1855m to nea	rrest GP
Access to a local centre or c	convenience shop access within 1.5km (approximately 1 mile)
Comments 925m to Tesco	o superstore
Access to a park or play are	access within 1.5km (approximately 1 mile)
Comments 620m to near	est play area
Flood risk less than 50% i	in flood zone 2 or affected by medium surface water flood risk
Comments Less than 10%	of the site is at medium risk of surface water flooding.
Ecological value located in	n a Biological Heritage Site, Local Geodiversity Site or Core Area or Stepping Stone areas
Comments Site within Wo	oodland Stepping Stone Habitat (approximately 1.11 ha)
Recreational value no rec	reational value
Recreational value comme	
Heritage assets site does	not contain or adjoin a Listed Building and site is not within or adjoins a Conservation Area
Comments Ewood Hall situ	uated 275m to the south but not adjoining the site
Landscape value medium	n landscape impact
Comments Independent I	landscape appraisal indicates that only a part of the site would be suitable for development.
Land contamination pote	ential contamination issues or known issues but capable of remediation
Comments Northern half	of the site has potential land contamination issues
Mineral sterilisation not v	within a Mineral Safeguarding Area or surface coal area
Comments	
Land instability if severe in	nstability issues or entirely or partly within a high risk development area
Comments May require fu	urther site investigation or a coal mining risk assessment
Proximity to dangerous stru	not within any HSE consultation zones
Comments	

16 August 2018 Page 233 of 1050

Bad neighbour site in residential or retail area			
Comments			
Constraints due to utilities no known utilities infrastructure on site			
Comments			
ACHIEVABILITY			
Extra costs of development if significant extra costs required			
Comments Land stability issues, the cost of mitigation is expected to be significant. Ecological impact assessment. Flood risk assessment.			
Market are high value market area (£190 to £210/sqm)			
Comments			
CONCLUSION			
Availability summary Available now			
Justification The site is considered to be available for development.			
Suitability summary Not suitable			
Justification The site is not currently suitable due to land stability issues.			
Viability and achievability summary Not achievable			
Justification A developer expressed an interest to develop the site in 2013. However, the land stability issues associated with the site incurs a significant costs on development, therefore the site is not likely to be viable.			
Conclusion Not developable or not to be included in the SHLAA			
Justification The site is considered to be available for a housing development but is not suitable due to land stability issues. The site is considered to be unviable, although a developer expressed an interest in developing the site in 2013.			
Delivery (next 5 years) 0 Delivery (6 to 10 years) 0 Delivery (11 to 15 years) 0			

16 August 2018 Page 234 of 1050

GENERAL INFORMATION

Site Ref SHLAA16284 Most Recent Source SHLAA 2015	Site Gross Area (ha)	0.74				
Site Name Land Rear Of Haslingden Cricket Club, Haslingden		O DOMESTIC OF STREET				
Greenfield versus Brownfield Greenfield Designations Greenla	and and Recreation Area	R.E.				
Site Location - Urban Area, Countryside or Green Belt						
Current Land Use Openspace, cricket practice area and car park area adjoining Haslingden Cricket Clu	ub	CALL IN THE STREET				
Characteristics of the site reducing the development area		and the company of th				
Area available for development 0.5 Net Development Area (ha) 0.45 Density 30 dwelling	gs per hectare	Crown Copyright. Licence no.: 100023294				
Yield calculated 13 Yield proposed by applicant Current planning permission						
AVAILABILITY						
Land ownership single ownership						
Comments Unregistered land in the land registry, however comments received during the summer	2017 consultation informed us	thatvthe site was in private ownership.				
Intentions of landowner developer/landowner willing to deliver residential units in the short term (next 5 years)					
Comments The stakeholders of the Cricket Club are willing to release part of the site for housing (co	omemnts received during the s	ummer 2017 consultation on the draft				
Legal constraints / ownership issues no legal or ownership constraints known						
Comments						
SUITABILITY						
Topography flat site or very gentle slope						
Comments Comments						
·						
Comments Narrow private lane toa ccess the site.						
Distance to strategic road network within 1.5km (approximately 1 mile)						
Comments 235m to the A56/ Manchester Road junction						
Access by public transport high frequency bus service (half hourly or more frequent) within 400m (0.	.24 miles)					
Comments Less than 100m to bus stop on Broadway road with access to several services including 4	64 and X41.					
Access to primary school access within 500m (0.31 miles)						

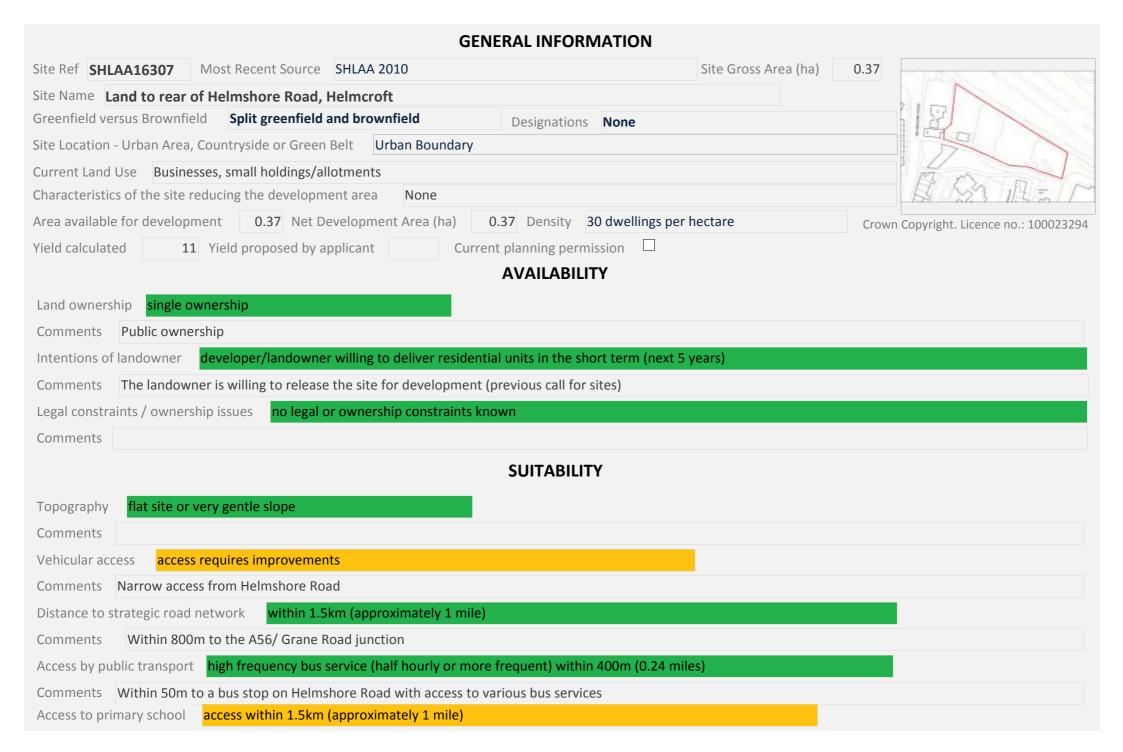
16 August 2018 Page 235 of 1050

Comments 230m to Broadway Primary School
Access to secondary school access within 1.5km (approximately 1 mile)
Comments 410m to Haslingden High School Specialist Arts College
Access to GP surgery access within 3km (1.8 miles)
Comments 1630m to nearest GP
Access to a local centre or convenience shop access within 1.5km (approximately 1 mile)
Comments 600m to supermarket
Access to a park or play area access within 300m (0.18 miles)
Comments Adjacent to cricket ground
Flood risk less than 50% in flood zone 2 or affected by medium surface water flood risk
Comments Small area at medium risk of surface water flooding
Ecological value not located in or adjacent to a Biological Heritage Site, Local Geodiversity Site or Core Area or Stepping Stone areas
Comments
Recreational value site within or contains park, play area or playing pitch currently in use
Recreational value comme Playing Pitch Strategy indicates that all cricket facilities should be retained
Heritage assets site does not contain or adjoin a Listed Building and site is not within or adjoins a Conservation Area
Comments Woolpack Inn is a listed buildling (grade II) situated on Manchester Road, approximately 200m from the site. Not adjoining the site.
Landscape value low landscape impact
Comments
Land contamination no known issues
Comments
Mineral sterilisation not within a Mineral Safeguarding Area or surface coal area
Comments
Land instability if no known issues and situated in a low risk development area
Comments
Proximity to dangerous structures not within any HSE consultation zones

16 August 2018 Page 236 of 1050

Comments	
Bad neighbo	site in residential or retail area
Comments	Within residential area with cricket ground to the east
Constraints	due to utilities no known utilities infrastructure on site
Comments	
	ACHIEVABILITY
Extra costs o	f development no extra costs to what is normally required (e.g. planning conditions, affordable housing, planning obligations)
Comments	
Market are	high value market area (£190 to £210/sqm)
Comments	
	CONCLUSION
Availability s	ummary Available now
lustification	Halsingden Cricket Club stakeholders are willing to release the western part of the site for housing development. The eastern part of the land has been granted planning permission for a cricket practice area in 2016.
Suitability su	mmary <mark>Suitable in medium to long term</mark>
lustification	The site has a planning permission for a cricket practice area. The Playing Pitch Strategy indicates that all cricket facilities should be retained, therefore the development is subject to Sports England agreement. The remaining part of the site appears suitable for housing development, although if the development occurs on the car park it can lead to highway issues in terms of access and safety. The vehicular access to the site is also via a private lane which restraints the access. The site is considered suitable for housing development subject to Sports England and Lancashire County Council Highways agreement.
Viability and	achievability summary Achievable now
lustification	The development is likely to be viable. The site can be delivered in the short to medium term.
Conclusion	Developable in the medium to long term (within 6 to 10 years, or after 10 years)
lustification	The site is available although the south-eastern corner has a planning permission for a cricket practice area and the northern part is currenty used as a car park for the cricket club. The site is suitable for a housing development subject to Sports England and Highways agreements due to concern on cricket pitch availability in the Borough and loss of car parking.
Delivery (nex	tt 5 years) 0 Delivery (6 to 10 years) 13 Delivery (11 to 15 years) 0

16 August 2018 Page 237 of 1050



16 August 2018 Page 238 of 1050

Comments 845m to Helmshore Primary School
Access to secondary school access within 1.5km (approximately 1 mile)
Comments 1255m to Haslingden High School Specialist Arts College
Access to GP surgery access within 1km (0.6 miles)
Comments 670m to nearest GP
Access to a local centre or convenience shop access within 1.5km (approximately 1 mile)
Comments Approximately 700m to Helmshore local centre and 1km to Haslingden Town Centre
Access to a park or play area access within 300m (0.18 miles)
Comments 120m to nearest play area
Flood risk flood zone 1 or low surface water flood risk
Comments
Ecological value not located in or adjacent to a Biological Heritage Site, Local Geodiversity Site or Core Area or Stepping Stone areas
Comments
Recreational value presence of Public Rights Of Way or informal use
Recreational value comme Public right of way running along the southern and eastern boundary of the site. Allotments/small holdings are present on site.
Heritage assets site does not contain or adjoin a Listed Building and site is not within or adjoins a Conservation Area
Comments
Landscape value low landscape impact
Comments Suburban
Land contamination no known issues
Comments
Mineral sterilisation not within a Mineral Safeguarding Area or surface coal area
Comments
Land instability if severe instability issues or entirely or partly within a high risk development area
Comments May require further site investigation or a coal mining risk assessment
Proximity to dangerous structures not within any HSE consultation zones
Comments

16 August 2018 Page 239 of 1050

Bad neighbour site in mixed-use area (employment and residential area)
Comments Residential area to the south, business park to the south east and A56 to the north
Constraints due to utilities no known utilities infrastructure on site
Comments
ACHIEVABILITY
Extra costs of development if some extra costs required
Comments Improvement of the vehicular access. Coal mining risk assessment recommended, although a very small portion of the site is at risk. Provision of allotments in another area of the local community.
Market are high value market area (£190 to £210/sqm)
Comments
CONCLUSION
Availability summary Available now
Justification The site is in RBC ownership and is available for development.
Suitability summary Suitable in medium to long term
The majority of the site is in use as allotments / small holdings, therefore if a housing ascheme is proposed new provision of allotments will be required elsewhere within the local area. The access from Helsmhore Road is narrow and would require improvements. Only a very small portion of the site, the north-western corner is within the Coal Authority high risk development area, however a coal risk mining assessment is recommended. The site can become suitable for a residential scheme provided that the access is improved and also approved by LCC Highway department, and that the allotments are provided elsewhere within the local area.
Viability and achievability summary Achievable in medium to long term
Justification Extra costs have been identified (e.g. vehicular improvement), however the site is within a high value market area, therefore the development is considered viable. No developer has expressed an interest to develop the site, so the deliverability is likely to be within the medium to long term.
Conclusion Developable in the medium to long term (within 6 to 10 years, or after 10 years)
Justification The site is available now and can become suitable provided that the vehicular access is improved. The development is considered viable and deliverable in the medium to long term. Overall, the site is developable in the medium term.
Delivery (next 5 years) 0 Delivery (6 to 10 years) 11 Delivery (11 to 15 years) 0

16 August 2018 Page 240 of 1050

GENERAL INFORMATION

Site Ref SHLAA16308 Most Recent Source SHLAA 2015 Site Gross Area (ha) 1.33
Site Name Land Adjacent Park Avenue/Cricceth Close, Haslingden
Greenfield versus Brownfield Greenfield Designations Greenlands
Site Location - Urban Area, Countryside or Green Belt Urban Boundary
Current Land Use Grassland with scattered trees
Characteristics of the site reducing the development area Area at high risk of surface water flooding (0.21ha)
Area available for development 1.12 Net Development Area (ha) 1 Density 30 dwellings per hectare Crown Copyright. Licence no.: 10002329
Yield calculated 30 Yield proposed by applicant Current planning permission
AVAILABILITY
Land ownership single ownership
Comments Public ownership
Intentions of landowner developer/landowner willing to deliver residential units in the short term (next 5 years)
Comments The landowner is willing to release the site for housing development in the short term.
Legal constraints / ownership issues no legal or ownership constraints known
Comments
SUITABILITY
Topography flat site or very gentle slope
Comments
Vehicular access good access or adjacent to road
Comments Potential access off Park Avenue or Criccieth Close
Distance to strategic road network within 1.5km (approximately 1 mile)
Comments 0.6km to A56/ Manchester Road junction
Access by public transport high frequency bus service (half hourly or more frequent) within 400m (0.24 miles)
Comments Approximately 160m to bus stop on Manchester Road with access to regular bus services
Access to primary school access within 1.5km (approximately 1 mile)

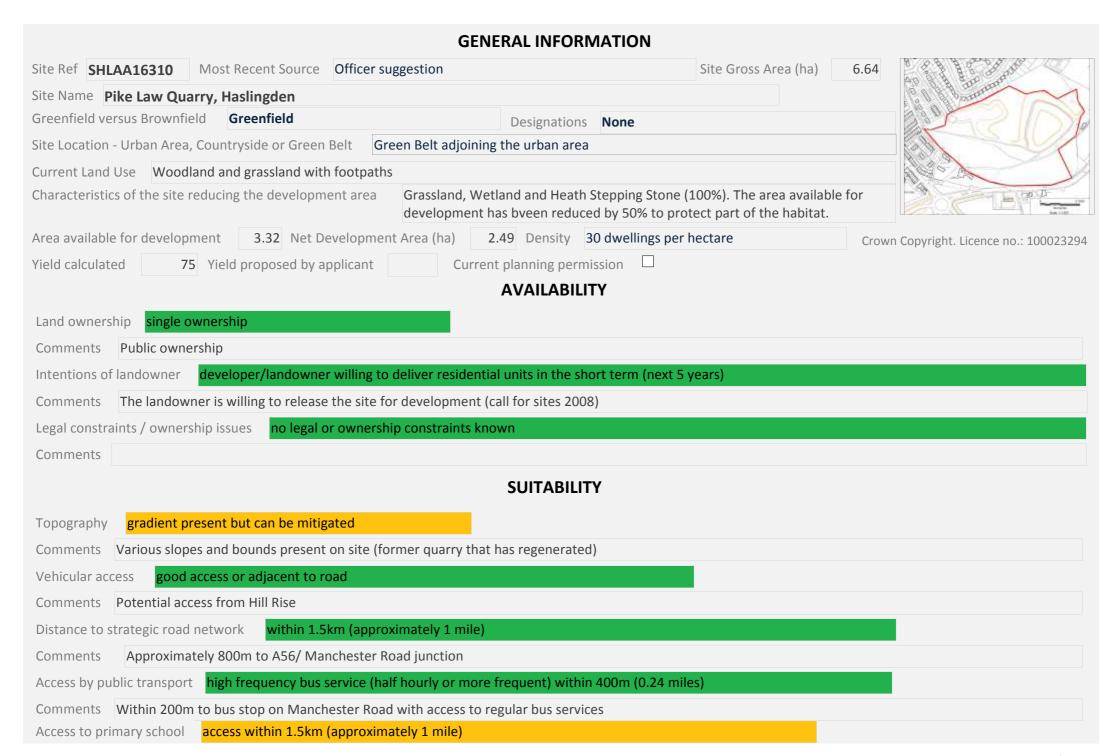
16 August 2018 Page 241 of 1050

Comments 830m to Haslingden Primary School
Access to secondary school access within 1.5km (approximately 1 mile)
Comments 985m to Haslingden Primary School
Access to GP surgery access within 1km (0.6 miles)
Comments 1000m to nearest GP
Access to a local centre or convenience shop access within 1.5km (approximately 1 mile)
Comments Within 1km to Haslingden Town Centre
Access to a park or play area access within 300m (0.18 miles)
Comments 45m to Victoria Park
Flood risk more than 50% in flood zone 2 or affected by medium surface water flood risk, or more than 10% in flood zone 3 or affected by high surface water flood risk
Comments Site affected by high, medium and low risk of surface water flooding.
Ecological value not located in or adjacent to a Biological Heritage Site, Local Geodiversity Site or Core Area or Stepping Stone areas
Comments Presence of scattered trees but not protected by TPO
Recreational value presence of Public Rights Of Way or informal use
Recreational value comme The site may be used for informal recreation but no formal public right of way run through the site.
Heritage assets site does not contain or adjoin a Listed Building and site is not within or adjoins a Conservation Area
Comments
Landscape value low landscape impact
Comments Suburban
Land contamination potential contamination issues or known issues but capable of remediation
Comments Half of the site has potential land contamination issues
Mineral sterilisation not within a Mineral Safeguarding Area or surface coal area
Comments
Land instability if severe instability issues or entirely or partly within a high risk development area
Comments May require further site investigation or a coal mining risk assessment
Proximity to dangerous structures not within any HSE consultation zones
Comments

16 August 2018 Page 242 of 1050

Bad neighbou	site in residential or retail area
Comments	
Constraints d	ue to utilities no known utilities infrastructure on site
Comments	
	ACHIEVABILITY
Extra costs of	development if some extra costs required
Comments F	lood risk assessment. Land contamination survey and potential remediation. Coal mining risk assessment.
Market are r	nedium value market area (£170/sqm)
Comments	
	CONCLUSION
Availability sui	mmary Available now
Justification	The site is within RBC ownership and is available for development.
Suitability sum	nmary <mark>Suitable in medium to long term</mark>
	15% of the site is at high risk of surface water flooding and about half of the site is at medium risk of surface water flooding. A flood risk assessment is required to assess the suitability of a residential scheme. The site can be informally used by local residents for recreational purposes, however Victoria Park situated on the other side of Park Avenue is a good alternative space for recreational uses. Half of the site has potential land contamination issues, therefore a land contamination survey is required, and if contamination is found, adequate land remediation is needed. A strip of land is also situated within the Coal authority high risk development area, therefore a coal mining risk assessment is important to understand the legacy from previous coal mining activities. The site can become suitable in the medium term provided that the constraints identified are adequately addressed. Since a developer has shown interest in the site, the constraints can be addressed in the shorter term.
Viability and a	chievability summary Achievable now
,	Extra costs have been identified (e.g. flood risk assessment, land contamination survey) and the site is within a medium value market area. The development is still considered viable as the landowner can benefit from subsidies to develo the site. Since a developer has expressed an interest in developing the site, the development is achievable in the short term.
Conclusion [Deliverable in the next 5 years
	The site is available now and can become suitable provided that the constraints identified are adequately addressed. Since a developer is interested in developing the site, it is considered that the constraints can be addressed in the short term and that the development can be achieved in the short term. Overall, the development is considered deliverable in the next five years.
Delivery (next	5 years) 30 Delivery (6 to 10 years) 0 Delivery (11 to 15 years) 0

16 August 2018 Page 243 of 1050



16 August 2018 Page 244 of 1050

Comments 935m to Broadway Primary School
Access to secondary school access within 1.5km (approximately 1 mile)
Comments 270m to All Saints RC Language College
Access to GP surgery access within 3km (1.8 miles)
Comments 1400m to nearest GP
Access to a local centre or convenience shop access within 1.5km (approximately 1 mile)
Comments 1.1km to Haslingden Town Centre
Access to a park or play area access within 1.5km (approximately 1 mile)
Comments 820m to nearest play area
Flood risk less than 50% in flood zone 2 or affected by medium surface water flood risk
Comments Less than 10% of the site is at high and medium risk of surface water flooding
Ecological value located in a Biological Heritage Site, Local Geodiversity Site or Core Area or Stepping Stone areas
Comments Whole site identified as Grassland Stepping Stone and Wetland and Heath Stepping Stone. The area available for development has been reduced by 50% to protect part of the habitat.
Recreational value presence of Public Rights Of Way or informal use
Recreational value comme Public right of way are crisscrossing the site
Heritage assets site contains or adjoins a Listed Building
Comments Syke Side House is a listed building grade II adjoining the site
Landscape value low landscape impact
Comments Settled Valleys
Land contamination potential contamination issues or known issues but capable of remediation
Comments Most of the site has potential land contamination issues.
Mineral sterilisation if entirely within or partly within a Mineral Safeguarding Area or surface coal area
Comments May require further site investigation
Land instability if no known issues and situated in a low risk development area
Comments
Proximity to dangerous structures not within any HSE consultation zones

16 August 2018 Page 245 of 1050

Comments					
Bad neighbo	pur site in residential or retail area				
_	Residential area, woodland and grassland				
	Constraints due to utilities presence of utilities infrastructure on site that can affect development Comments Electricity pylon and overhead line situated at the northern corner of the site				
Comments	Electricity pylon and overnead line situated at the northern corner of the site				
	ACHIEVABILITY				
Extra costs o	f development if some extra costs required				
	Land engineering works to flatten the site. Ecological impact assessment and heritage impact assessment. Land contamination survey and potential land remediation.				
Market are	high value market area (£190 to £210/sqm)				
Comments	Half High, Half Medium				
	CONCLUSION				
Availability s	ummary Available now				
Justification	The site is within RBC ownership and is available for development.				
Suitability su	mmary Suitable in medium to long term				
Justification	There are various slopes on site and some bunds, therefore land engineering works might be required prior to development. A very small portion of the site it high and medium risk of surface water flooding. Since the area available for development is over 1ha, a flood risk assessment is recommended. The site has important ecological value as the whole site is identified as grassland and wetland and heath Stepping Stone areas on the Lancashire Ecological Network Map, therefore the area available for development has been reduced by 50% to protect part of the habitat. An ecological impact assessment is recommended. Syke Side House is a listed building (grade II) adjoining the site to the south and therefore a heritage impact assessment is needed to ensure the development does not affect the character of the local area and the setting of the listed building. Overall, the site can become suitable provided that the constraints identified are adequately addressed and adequate mitigations are proposed.				
Viability and	achievability summary Achievable in medium to long term				
Justification	Extra costs have been identified (please see above), however the site is in a high value market area therefore the development is considered to be viable. Due to the constraints identified and the scale of the site, the site is considered achievable in the medium to long term.				
Conclusion	Developable in the medium to long term (within 6 to 10 years, or after 10 years)				
Justification	The site is available now and can become suitable for a housing scheme provided that the constraints identified are adequately addressed and suitable mitigation proposed. The development is considered viable and can be achieved in the medium to long term. Overall, the site is developable in the medium to long term.				

16 August 2018 Page 246 of 1050

Delivery (next 5 years) 0 Delivery (6 to 10 years) 60 Delivery (11 to 15 years)

16 August 2018 Page 247 of 1050

15

GENERAL INFORMATION
Site Ref SHLAA16319 Most Recent Source Call for Sites 2016 (CFDS70) Site Gross Area (ha) 2.41
Site Name Land at Kirkhill Avenue, Haslingden
Greenfield versus Brownfield Greenfield Designations None
Site Location - Urban Area, Countryside or Green Belt Countryside adjoining the urban area
Current Land Use Fields to the south, grassland area to the north with scattered trees. Presence of various footpaths
Characteristics of the site reducing the development area Wooded area covering approximately 50% of the site (1.58 ha)
Area available for development 0.83 Net Development Area (ha) 0.74 Density 30 dwellings per hectare Crown Copyright. Licence no.: 100023294
Yield calculated 22 Yield proposed by applicant Current planning permission
AVAILABILITY
Land ownership single ownership
Comments Private ownership. Owned by a developer willing to develop the site.
Intentions of landowner developer/landowner willing to deliver residential units in the short term (next 5 years)
Comments The developer has expressed an interest in developing the site for residential use in the next fiver years (call for sites 2016)
Legal constraints / ownership issues no legal or ownership constraints known
Comments
SUITABILITY
Topography gradient present but can be mitigated
Comments
Vehicular access access requires improvements
Access would need to be created from Kirkhill Road or Kirkhill Avenue. Kirkhill Avenue is unadopted, this would need to be resolved. LCC Highways have concerns with an access from the north of the site.
Distance to strategic road network between 1.5km (approximately 1 mile) and 5.5km (approximately 3.5 miles)
Comments Approximately 1.5 miles / 2.4 km
Access by public transport medium frequency bus service (hourly) or low frequency (less then hourly) bus service within 400m (0.24 miles)
Comments Bus stops to services 464 and 484 situated approximately 600m away-could also be accessed by No.11 which is hourly and runs along Haslingden Old Road
Access to primary school access within 500m (0.31 miles)

16 August 2018 Page 248 of 1050

Comments St James's school situated 0.96 km away . St Mary's school situated within 400m
Access to secondary school access within 5km (approximately 3 miles)
Comments All Saints – 2.97km (or less if access created via Kirkhill Avenue). 2.2km from Kirkhill Avenue
Access to GP surgery access within 3km (1.8 miles)
Comments Rossendale Valley Med Practice – approx. 1.2km
Access to a local centre or convenience shop access within 1.5km (approximately 1 mile)
Comments Haslingden town centre
Access to a park or play area access within 300m (0.18 miles)
Comments Clegg Street Playground – 266 metres
Flood risk less than 50% in flood zone 2 or affected by medium surface water flood risk
Comments Small parts of the site affected by medium and low surface water flood risk.
Ecological value not located in or adjacent to a Biological Heritage Site, Local Geodiversity Site or Core Area or Stepping Stone areas
Comments Southern part of the site within grassland, wetland and heath ecological corridor
Recreational value presence of Public Rights Of Way or informal use
Recreational value comme There are informal footpaths and several walkers noted i.e. recreational value.
Heritage assets site does not contain or adjoin a Listed Building and site is not within or adjoins a Conservation Area
Comments Not adjoining a Conservation Area or a Listed Building
Landscape value medium landscape impact
Comments Mainly within the Urban character type, but northern part of the site within Enclosed Uplands. Landscape study concluded that the site is not suitable for development on landscape grounds except the southern western part of the site.
Land contamination no known issues
Comments Adjoins a potential contaminated area to the north -western corner of the site
Mineral sterilisation not within a Mineral Safeguarding Area or surface coal area
Comments
Land instability if no known issues and situated in a low risk development area
Comments
Proximity to dangerous structures not within any HSE consultation zones

16 August 2018 Page 249 of 1050

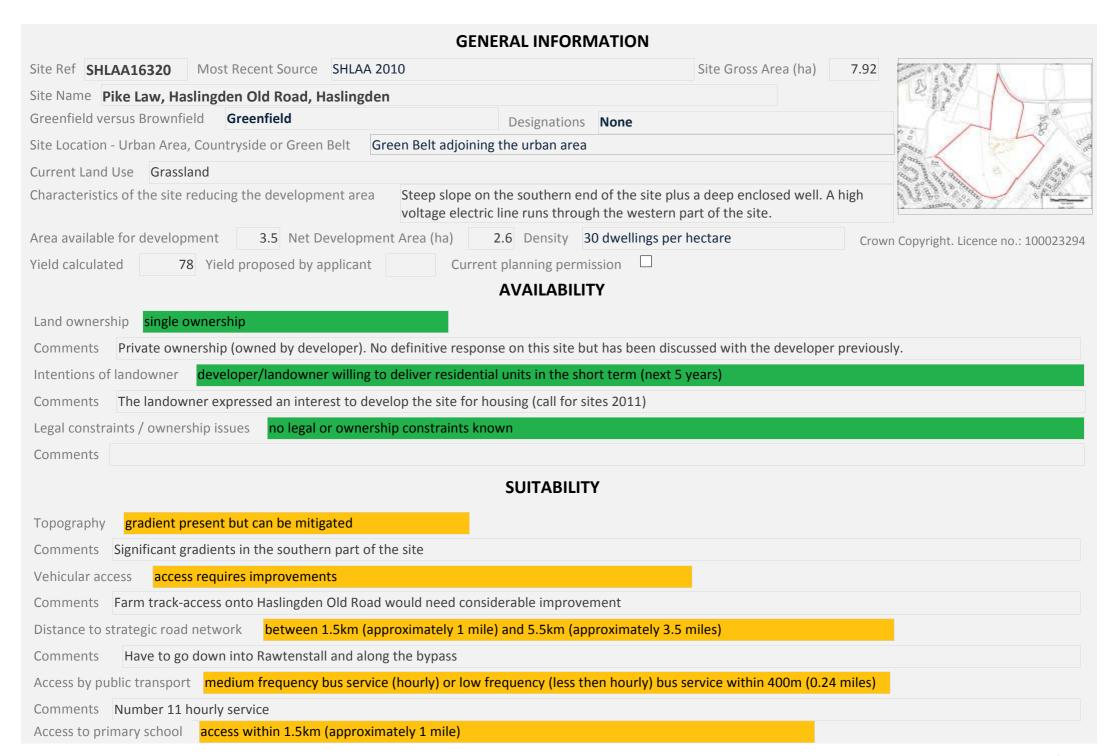
omments Not within HSE consultation zone for dangerous structure
nd neighbour site in residential or retail area
omments
onstraints due to utilities no known utilities infrastructure on site
Sewers present along the boundaries of the site or below Moorland Rise thus not affecting the development of the site.
ACHIEVABILITY
ra costs of development if some extra costs required
Access improvement (road is unadopted). Landscape assessment. Surface water flooding mitigation.
arket are high value market area (£190 to £210/sqm)
mments
CONCLUSION
ailability summary Available now
The site is owned by the developer who expressed the intentions to develop the site for housing in the short term.
itability summary Suitable now
The site is situated more than 400m / 0.2 miles to a bus stop on high frequency services, however the closest bus stop is still accessible by walk. A primary school and a playground are accessible by walk while other local services such as secondary school, local centre and GP surgery are not within walking distance but can be accessible by public transport. The south-eastern part of the site is situated within the Coal Authority high risk development area therefore a coal risk assessment will be required. The site specific landscape study (2015) concluded that the majority of the site was not suitable for development on landscape grounds. It is argued that the site can become suitable in the medium to long term with appropriate landscape mitigation. The footpaths within the northern part of the site are well used and should be retained. There is potential land contamination within the south east corner of the site, therefore a land contamination report will be needed. The site is considered to be suitable for a housing development in the short term subject to the mitigation of the constraints identified.
ability and achievability summary Achievable now
The site is situated in a high value market area and although extra costs are associated with the development, it is considered to be viable. The developer is willing to develop the site in the short term, therefore the site is considered achievable in the short term.
nclusion Deliverable in the next 5 years
The site is available now. Some constraints are associated with the site (e.g. landscape impact, surface water flood risk), but subject to these constraints adequately adressed, the site is considered suitable in the short term. The site is considered viable and achievable in the short term subject to the issues being addressed.

16 August 2018 Page 250 of 1050

Delivery (next 5 years) 22 Delivery (6 to 10 years) 0 Delivery (11 to 15 years)

16 August 2018 Page 251 of 1050

0



16 August 2018 Page 252 of 1050

Comments St Marys Primary
Access to secondary school access within 5km (approximately 3 miles)
Comments Closer to All Saints if walk or cycle
Access to GP surgery access within 3km (1.8 miles)
Comments St James the Less Surgery
Access to a local centre or convenience shop access within 1.5km (approximately 1 mile)
Comments Haslingden Town Centre but hilly and exposed if walking
Access to a park or play area access within 1.5km (approximately 1 mile)
Comments Whitaker Park
Flood risk flood zone 1 or low surface water flood risk
Comments Would need careful attention to surface water runoff, especially on the lower slopes
Ecological value adjacent to a SSSI, LNR, Biological Heritage Site, Local Geodiversity Site or Core Area or Stepping Stone areas
Comments Sykeside Quarry is very close and is a Stepping Stone Habitat
Recreational value presence of Public Rights Of Way or informal use
Recreational value comme Public Rights of Way around the edge of the site
Heritage assets site does not contain or adjoin a Listed Building and site is not within or adjoins a Conservation Area
Comments
Landscape value medium landscape impact
Comments It is within Settled Valleys landscape type but is in a very prominent location-Penny Bennett Study considered that it would have a negative impact
Land contamination potential contamination issues or known issues but capable of remediation
Comments On the flatter part of the site there is some potential for contamination
Mineral sterilisation if entirely within or partly within a Mineral Safeguarding Area or surface coal area
Comments May require further site investigation
Land instability if severe instability issues or entirely or partly within a high risk development area
Comments May require further site investigation or a coal mining risk assessment
Proximity to dangerous structures not within any HSE consultation zones

16 August 2018 Page 253 of 1050

Comments	
Bad neighbour site in residential or retail area	
Comments In countryside fairly close to a residential area	
Constraints due to utilities presence of utilities infrastructure on site that can affect development	
Comments High power electricity cables run through the site that would prohibit development within the immediate wayleave	
ACHIEVABILITY	
Extra costs of development if some extra costs required	
Comments Improving access would be key as well as mitigating the impact of the overhead powerline wayleave and reducing visual impact	
Market are high value market area (£190 to £210/sqm)	
Comments High value area	
CONCLUSION	
Availability summary Available in medium to long term	
Justification The site is available but is not an immediate priority for development by the landowner	
Suitability summary Suitable in medium to long term	
Not a particularly suitable site because of the significant landscape impact in a highly visible location. Not recommended for release in the Penny Bennett Landscape Study prepared for the Council. Development of the site is also limited by the steep gradients on parts of the land; the presence of high voltage cables and the challenge of creating a suitable access. It is not especially sustainable with respect to services. It would require high quality landscaping and form part of a strategic gap between Haslingden and Rawtenstall	
Viability and achievability summary Achievable in medium to long term	
Justification Would be very viable as in a high demand area with extensive views despite costs of bringing site forward	
Conclusion Developable in the medium to long term (within 6 to 10 years, or after 10 years)	
Justification This site would be a long term option with significant landscape impacts	
Delivery (next 5 years) 0 Delivery (6 to 10 years) 0 Delivery (11 to 15 years) 60	

16 August 2018 Page 254 of 1050

GENERAL INFORMATION

Site Ref SHLAA16323 Most Recent Source SHLAA 2015 Si	ite Gross Area (ha)	0.31
Site Name Land To Side And Rear Of Petrol Station, Manchester Road, Haslingden		
Greenfield versus Brownfield Brownfield Designations None		
Site Location - Urban Area, Countryside or Green Belt		
Current Land Use Petrol station in use and vacant land		
Characteristics of the site reducing the development area		
Area available for development 0.16 Net Development Area (ha) 0.16 Density 30 dwellings per hec	tare	Crown Copyright. Licence no.: 100023294
Yield calculated 5 Yield proposed by applicant Current planning permission		
AVAILABILITY		
Land ownership single ownership		
Comments Private ownership		
Intentions of landowner willing to sell the site or to deliver residential units in the medium to long	term	
Comments There was a developer interest in 2007 to develop residential units (planning application 2007/074	16)	
Legal constraints / ownership issues no legal or ownership constraints known		
Comments		
SUITABILITY		
Topography flat site or very gentle slope		
Comments Slight gradient		
Vehicular access good access or adjacent to road		
Comments Adjacent to Manchester Road with existing vehicular access		
Distance to strategic road network within 1.5km (approximately 1 mile)		
Comments Tesco Haslingden junction		
Access by public transport high frequency bus service (half hourly or more frequent) within 400m (0.24 miles)		
Comments Right on 464 corridor		
Access to primary school access within 500m (0.31 miles)		

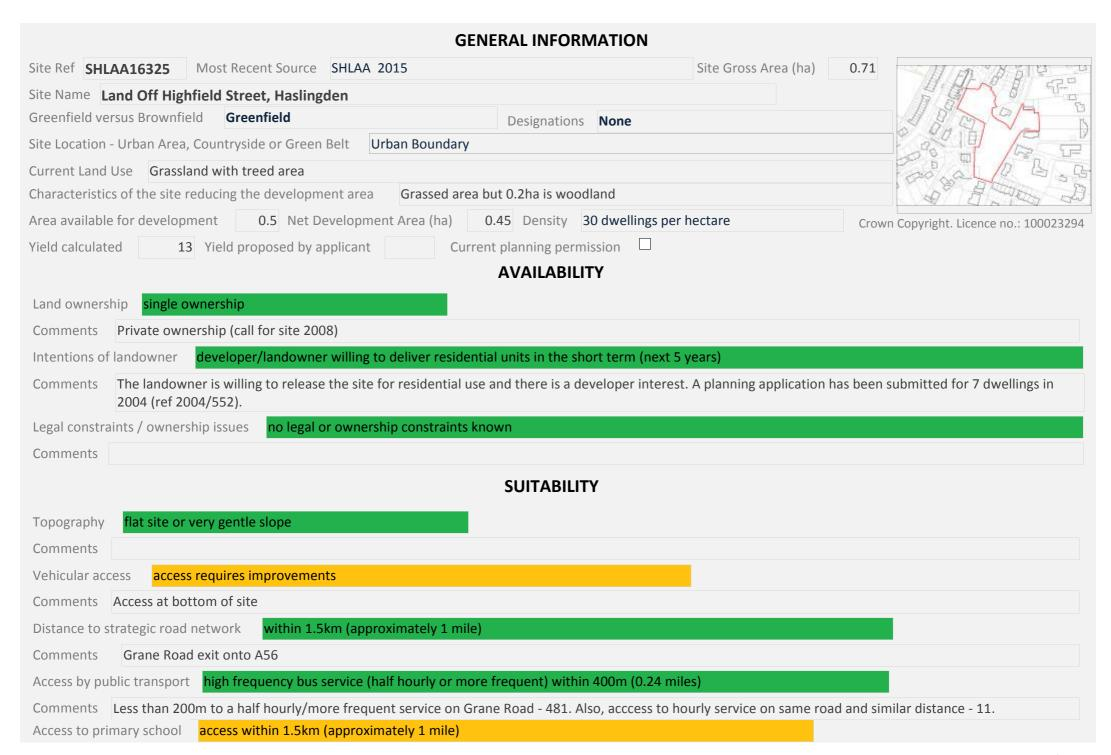
16 August 2018 Page 255 of 1050

Comments Haslingden Primary less than 300m
Access to secondary school access within 1.5km (approximately 1 mile)
Comments 1250m to All Saints and 1450m to Haslingden High
Access to GP surgery access within 1km (0.6 miles)
Comments Approx. 535m to nearest surgery
Access to a local centre or convenience shop access within 500m (0.31 miles)
Comments Corner shop within this distance; Haslingden Town centre within 600m and Haslingden Tesco 800m
Access to a park or play area access within 300m (0.18 miles)
Comments St Peters playing pitch within 250m; Memorial Park is marginally over 300m
Flood risk less than 50% in flood zone 2 or affected by medium surface water flood risk
Comments Risk of surface water flooding along stream which makes up southern boundary of the site as well as from main road
Ecological value not located in or adjacent to a Biological Heritage Site, Local Geodiversity Site or Core Area or Stepping Stone areas
Comments
Recreational value no recreational value
Recreational value comme Petrol station and derelict land
Heritage assets site does not contain or adjoin a Listed Building and site is not within or adjoins a Conservation Area
Comments Nearest is Grane Mill which is about 100m from the rear of the site
Landscape value low landscape impact
Comments Within the urban area
Land contamination potential contamination issues or known issues but capable of remediation
Comments Was previously a cotton mill on the site and current presence of a petrol station and underground tanks. Potentially high remediation costs but would require site investigation
Mineral sterilisation not within a Mineral Safeguarding Area or surface coal area
Comments
Land instability if no known issues and situated in a low risk development area
Comments Nothing specified
Proximity to dangerous structures not within any HSE consultation zones

16 August 2018 Page 256 of 1050

Comments
Bad neighbour site in mixed-use area (employment and residential area)
Comments Industry across the road (Metso) and to the north (Grane Mill)-otherwise residential
Constraints due to utilities presence of utilities infrastructure on site that can affect development
Comments Culvert to the south of the site
ACHIEVABILITY
Extra costs of development if significant extra costs required
Comments Significant land decontamination costs are expected from the petrol station and former mill
Market are medium value market area (£170/sqm)
Comments Next to main road which could reduce attractiveness
CONCLUSION
Availability summary Available in medium to long term
Justification Previous invalid application for an outline residential development. Could not become available until contamination issues addressed. Unclear if landowner wants to progress immediately
Suitability summary Suitable in medium to long term
Justification Suitable for development but would need mitigation to deal with locational issues at a busy road junction and close to industry
Viability and achievability summary Achievable in medium to long term
Justification Site would be in a medium viability area but there would be considerable additional costs to bring it forward.
Conclusion Developable in the medium to long term (within 6 to 10 years, or after 10 years)
Justification Site is deliverable but subject to landowner interest and decontamination costs. A very small site if considered for allocation
Delivery (next 5 years) 0 Delivery (6 to 10 years) 6 Delivery (11 to 15 years) 0

16 August 2018 Page 257 of 1050



16 August 2018 Page 258 of 1050

Comments 760m to Haslingden Primary
Access to secondary school access within 5km (approximately 3 miles)
Comments Just under 3km to both All Saints and Haslingden High
Access to GP surgery access within 1km (0.6 miles)
Comments Surgery in Haslingden Town Centre
Access to a local centre or convenience shop access within 1.5km (approximately 1 mile)
Comments About 560m to corner shop and &50m to town centre
Access to a park or play area access within 1.5km (approximately 1 mile)
Comments Nearest is about 550m
Flood risk flood zone 1 or low surface water flood risk
Comments
Ecological value not located in or adjacent to a Biological Heritage Site, Local Geodiversity Site or Core Area or Stepping Stone areas
Comments
Recreational value no recreational value
Recreational value comme
Heritage assets site does not contain or adjoin a Listed Building and site is not within or adjoins a Conservation Area
Comments
Landscape value low landscape impact
Comments
Land contamination no known issues
Comments
Mineral sterilisation not within a Mineral Safeguarding Area or surface coal area
Comments
Land instability if no known issues and situated in a low risk development area
Comments
Proximity to dangerous structures not within any HSE consultation zones

16 August 2018 Page 259 of 1050

Comments
Bad neighbour site in residential or retail area
Comments
Constraints due to utilities no known utilities infrastructure on site
Comments
ACHIEVABILITY
Extra costs of development no extra costs to what is normally required (e.g. planning conditions, affordable housing, planning obligations)
Comments
Market are medium value market area (£170/sqm)
Comments One of the more attractive areas within Haslingden
CONCLUSION
Availability summary Available now
Justification 2004/552; 2004/623 and 2004/758 for different numbers of dwellings. However there has not been any interest for a significant time in developing this area.
Suitability summary Suitable now
Justification The location is suitable but would need some screening
Viability and achievability summary Achievable now
Justification In an area of good viability
Conclusion Deliverable in the next 5 years
Justification Potentially a good site but attention would need to be given to the proximity of nearby properties and overlooking. The treed area should be retained
Delivery (next 5 years) 13 Delivery (6 to 10 years) 0 Delivery (11 to 15 years) 0

16 August 2018 Page 260 of 1050

GENERAL INFORMATION

Site Ref SHLAA16326 Most Recent Source SHLAA 2015 Site Gross Are	a (ha) 0.29
Site Name Land West Of B6232, Haslingden	A P S TO TO
Greenfield versus Brownfield Greenfield Designations None	B SF
Site Location - Urban Area, Countryside or Green Belt	0 5 0 1
Current Land Use Dwelling and private garden	
Characteristics of the site reducing the development area	
Area available for development 0.13 Net Development Area (ha) 0.13 Density 30 dwellings per hectare	Crown Copyright. Licence no.: 100023294
Yield calculated 3 Yield proposed by applicant Current planning permission	
AVAILABILITY	
Land ownership multiple ownership	
Comments Private ownership (1 Land title but a number of names on the title)	
Intentions of landowner intentions unknown or not willing to release the site	
Comments A planning application was submitted in 2007 for the erection of 3 dwellings and approved at appeal in 2008.	
Legal constraints / ownership issues no legal or ownership constraints known	
Comments	
SUITABILITY	
Topography flat site or very gentle slope	
Comments	
Vehicular access access requires improvements	
Comments	
Distance to strategic road network within 1.5km (approximately 1 mile)	
Comments Grane road	
Access by public transport high frequency bus service (half hourly or more frequent) within 400m (0.24 miles)	
Comments 464, etc. along main road into Haslingden	
Access to primary school access within 500m (0.31 miles)	

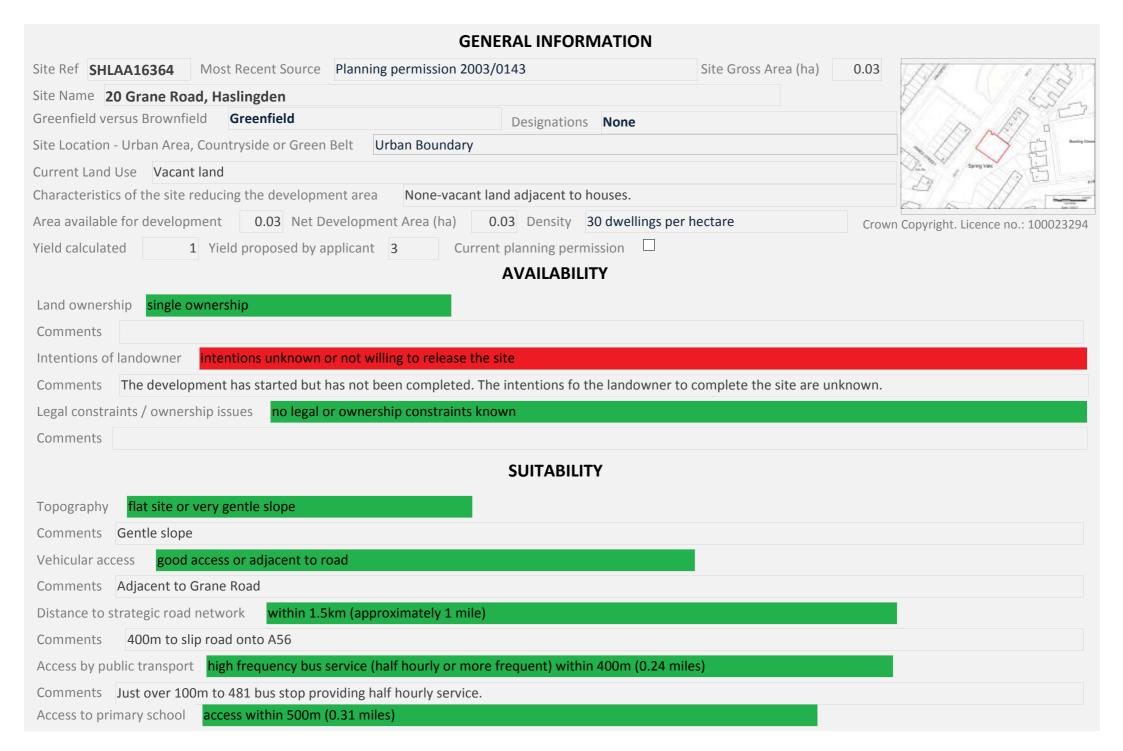
16 August 2018 Page 261 of 1050

Comments Haslingden Primary
Access to secondary school access within 5km (approximately 3 miles)
Comments All Saints and Haslingden High
Access to GP surgery access within 1km (0.6 miles)
Comments Haslingden town centre
Access to a local centre or convenience shop access within 500m (0.31 miles)
Comments Shops on lower Deardengate
Access to a park or play area access within 300m (0.18 miles)
Comments Memorial Park or St Peters Rec
Flood risk flood zone 1 or low surface water flood risk
Comments
Ecological value not located in or adjacent to a Biological Heritage Site, Local Geodiversity Site or Core Area or Stepping Stone areas
Comments
Recreational value no recreational value
Recreational value comme Garden area
Heritage assets site does not contain or adjoin a Listed Building and site is not within or adjoins a Conservation Area
Comments
Landscape value low landscape impact
Comments Within residential area
Land contamination no known issues
Comments
Mineral sterilisation not within a Mineral Safeguarding Area or surface coal area
Comments
Land instability if no known issues and situated in a low risk development area
Comments
Proximity to dangerous structures not within any HSE consultation zones
Comments

16 August 2018 Page 262 of 1050

Bad neighbour site in residential or retail area
Comments
Constraints due to utilities no known utilities infrastructure on site
Comments
ACHIEVABILITY
Extra costs of development no extra costs to what is normally required (e.g. planning conditions, affordable housing, planning obligations)
Comments
Market are medium value market area (£170/sqm)
Comments Within a desirable area of Haslingden
CONCLUSION
Availability summary Available in medium to long term
Justification 2007/0467 permission for 3 detached dwellings granted at appeal in April 2008. However there are a number of owners on the land title who need to agree to progress
Suitability summary Suitable now
Justification Relatively easy backland development though an improved access would be required.
Viability and achievability summary Achievable in medium to long term
Justification Subject to all landowners agreeing. Is in a medium viability area
Conclusion Not developable or not to be included in the SHLAA
Justification Site could only deliver 3 or 4 houses unless demolition occurred-below SHLAA threshold
Delivery (next 5 years) 0 Delivery (6 to 10 years) 0 Delivery (11 to 15 years) 0

16 August 2018 Page 263 of 1050



16 August 2018 Page 264 of 1050

Comments Haslingden Primary School 450m
Access to secondary school access within 5km (approximately 3 miles)
Comments All Saints 2.2km and Haslingden High 2.5km
Access to GP surgery access within 1km (0.6 miles)
Comments Dr Mannaen on Manchester Road
Access to a local centre or convenience shop access within 500m (0.31 miles)
Comments Haslingden Town Centre, 300m
Access to a park or play area access within 300m (0.18 miles)
Comments 280m to South Shore St; 400m to Memorial Gardens
Flood risk flood zone 1 or low surface water flood risk
Comments
Ecological value not located in or adjacent to a Biological Heritage Site, Local Geodiversity Site or Core Area or Stepping Stone areas
Comments
Recreational value no recreational value
Recreational value comme
Heritage assets site does not contain or adjoin a Listed Building and site is not within or adjoins a Conservation Area
Comments
Landscape value low landscape impact
Comments
Land contamination no known issues
Comments
Mineral sterilisation not within a Mineral Safeguarding Area or surface coal area
Comments
Land instability if no known issues and situated in a low risk development area
Comments
Proximity to dangerous structures not within any HSE consultation zones
Comments

16 August 2018 Page 265 of 1050

Bad neighbour site in	residential or retail area
Comments	
Constraints due to utili	no known utilities infrastructure on site
Comments	
	ACHIEVABILITY
Extra costs of developm	ent no extra costs to what is normally required (e.g. planning conditions, affordable
Comments Non knows	
Market are medium v	alue market area (£170/sqm)
Comments in a desiral	ole part of Haslingden
	CONCLUSION
Availability summary	Available now
Justification Planning	permission for 8 dwellings (2003/0143). 3 dwellings remaining to be built
Suitability summary	uitable now
Justification In an exis	ing residential location with no significant constraints
Viability and achievabili	ty summary Achievable now
Justification The site c	ould be built out with little difficulty
Conclusion Not develo	pable or not to be included in the SHLAA
Justification The site is	developable but numbers are too small to meet the SHLAA threshold of 5 dwellings $$
Delivery (next 5 years)	O Delivery (6 to 10 years) O Delivery (11 to 15 years) O

16 August 2018 Page 266 of 1050

GENERAL INFORMATION

Site Ref SHLAA16395 Most Recent Source Call for Sites 2016 (CFDS70)	Site Gross Area (ha) 5.37
Site Name Land at Moorland Rise, Haslingden	
Greenfield versus Brownfield Greenfield Designations None	1 2 8 2 D
Site Location - Urban Area, Countryside or Green Belt Green Belt adjoining the urban area	
Current Land Use Grassland	Special of
Characteristics of the site reducing the development area None	
Area available for development 5.37 Net Development Area (ha) 4.02 Density 30 dwelling	gs per hectare Crown Copyright. Licence no.: 100023294
Yield calculated 121 Yield proposed by applicant Current planning permission	
AVAILABILITY	
Land ownership single ownership	
Comments Private ownership	
Intentions of landowner developer/landowner willing to deliver residential units in the short term (r	next 5 years)
Comments The developer owns the site and is willing to develop the site for housing (call for sites 20	016).
Legal constraints / ownership issues no legal or ownership constraints known	
Comments	
SUITABILITY	
Topography gradient present but can be mitigated	
Comments Reasonably level but some slopes on the site, especially down to Kirkhill Rise	
Vehicular access access requires improvements	
Comments Access would be via an improved link onto Kirkhill Avenue-no access via Haslingden Old R Avenue and who is responsible for it.	Road. There are significant ongoing issues with the condition of Kirkhill
Distance to strategic road network between 1.5km (approximately 1 mile) and 5.5km (approximate	ely 3.5 miles)
Comments 2km	
Access by public transport no bus services within 400m (0.24 miles)	
Comments The distance calculated here is based on the 750m walk to the nearest bus stop on Manc	chester Road which is served by frequent services
Access to primary school access within 500m (0.31 miles)	

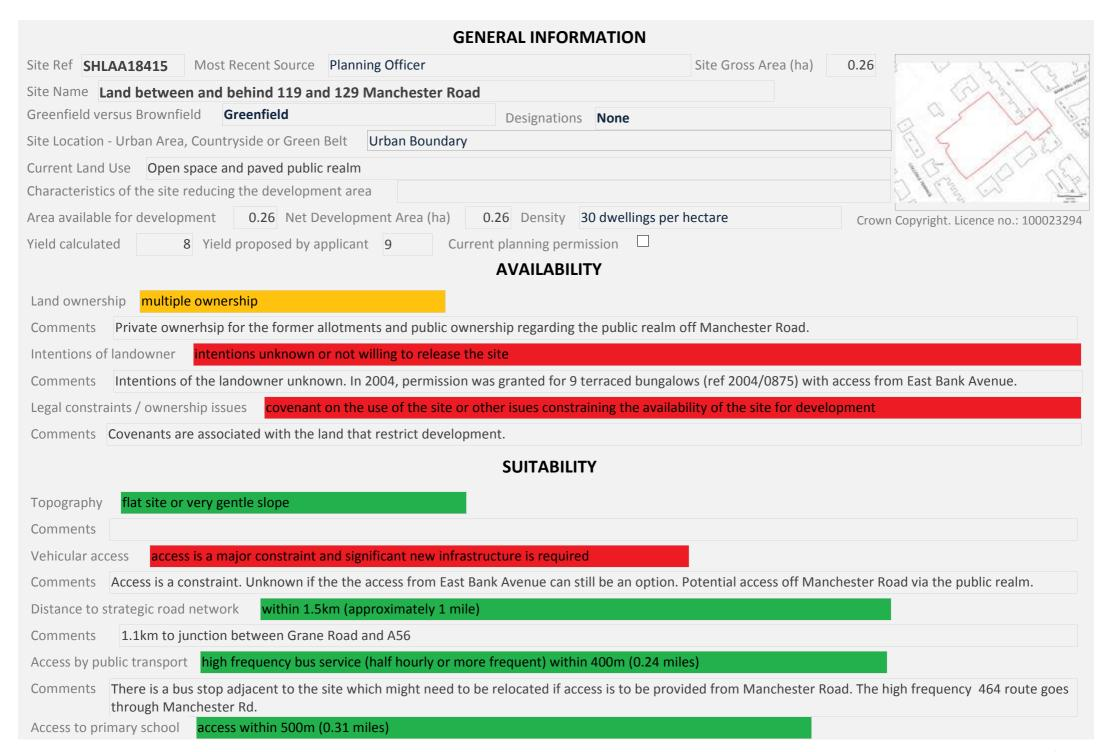
16 August 2018 Page 267 of 1050

Comments Adjacent to St Mary's RC Primary School
Access to secondary school access within 5km (approximately 3 miles)
Comments 1520m to All Saints RC Language College
Access to GP surgery access within 3km (1.8 miles)
Comments 1025m to nearest GP
Access to a local centre or convenience shop access within 500m (0.31 miles)
Comments 350m to convenience shop on Birch Avenue
Access to a park or play area access within 1.5km (approximately 1 mile)
Comments 725m to nearest play area
Flood risk flood zone 1 or low surface water flood risk
Comments The streams that pass through the site have a 1 in 1 000 year flood risk
Ecological value not located in or adjacent to a Biological Heritage Site, Local Geodiversity Site or Core Area or Stepping Stone areas
Comments About 40% of the site is within grassland 3-5km corridors
Recreational value presence of Public Rights Of Way or informal use
Recreational value comme Path 140 goes along the northern boundary of the site and 338 along the eastern and southern edge of the site
Heritage assets site does not contain or adjoin a Listed Building and site is not within or adjoins a Conservation Area
Comments
Landscape value high landscape impact
Comments Just within Settled Valleys however the Penny Bennett Landscape Assessment of the site stresses the visual prominence of the site from many areas
Land contamination potential contamination issues or known issues but capable of remediation
Comments 1x SPC-small and in south eastern corner of the site.
Mineral sterilisation if entirely within or partly within a Mineral Safeguarding Area or surface coal area
Comments May require further site investigation
Land instability if severe instability issues or entirely or partly within a high risk development area
Comments May require further site investigation or a coal mining risk assessment
Proximity to dangerous structures not within any HSE consultation zones

16 August 2018 Page 268 of 1050

Bad neighbour site in residential or retail area Comments Residential and agricultural area Constraints due to utilities presence of utilities infrastructure on site that can affect development Comments High power 33kv line runs across the middle of the site ACHIEVABILITY Extra costs of development if some extra costs required Comments No substantial extra costs-it will be necessary to improve access to the site Market are high value market area (£190 to £210/sqm) Right on fringe of a high and medium value area CONCLUSION	
Constraints due to utilities presence of utilities infrastructure on site that can affect development Comments High power 33kv line runs across the middle of the site ACHIEVABILITY Extra costs of development if some extra costs required Comments No substantial extra costs-it will be necessary to improve access to the site Market are high value market area (£190 to £210/sqm) Right on fringe of a high and medium value area	
ACHIEVABILITY Extra costs of development if some extra costs required Comments No substantial extra costs-it will be necessary to improve access to the site Market are high value market area (£190 to £210/sqm) Right on fringe of a high and medium value area	
Extra costs of development if some extra costs required Comments No substantial extra costs-it will be necessary to improve access to the site Market are high value market area (£190 to £210/sqm) Comments Right on fringe of a high and medium value area	
Extra costs of development if some extra costs required Comments No substantial extra costs-it will be necessary to improve access to the site Market are high value market area (£190 to £210/sqm) Right on fringe of a high and medium value area	
Comments No substantial extra costs-it will be necessary to improve access to the site Market are high value market area (£190 to £210/sqm) Comments Right on fringe of a high and medium value area	
Market are high value market area (£190 to £210/sqm) Comments Right on fringe of a high and medium value area	
Comments Right on fringe of a high and medium value area	
CONCLUSION	
COINCLUSION	
Availability summary Available now	
Justification The landowner has confirmed the availability of the site and has previously submitted a Masterplan setting out how it would be developed if allocated.	
Suitability summary Not suitable	
Kirkhill Avenue would need issues with it's existing condition and maintenance resolved before a junction could be installed. Landscape is a major issue with this site which although within the "Settled Valleys" landscape has been independently assessed as having a significant land impact on the wider surrounding area and views into the area, both from the west and the south. Reducing the area for development and substantial plantimay partly address this but overall the affects are considered to be substantial enough to resist development of this site. The presence of the 33kv power littering the site would also require addressing.	ng
Viability and achievability summary Achievable in medium to long term	
The site is in a high value area and would be attractive to the market. Improvements to the access could be resolved but may be legally complex as this is currently unadopted. The main constraint to be overcome in planning terms however is the landscape impact.	
Conclusion Not developable or not to be included in the SHLAA	
The site is physically developable if the access issues can be resolved and would be attractive to the market. Design issues would need to be addressed with respect to the Electricity wayleave. However the most serious concern remains the impact on the landscape and this weighs heavily against the proposal. Delivery (next 5 years) O Delivery (6 to 10 years) O Delivery (11 to 15 years)	

16 August 2018 Page 269 of 1050



16 August 2018 Page 270 of 1050

Comments 200m to Haslingden Primary School
Access to secondary school access within 1.5km (approximately 1 mile)
Comments 1.4km to All Saints Catholic Language College
Access to GP surgery access within 1km (0.6 miles)
Comments Within 400m to Health centre in Haslingden
Access to a local centre or convenience shop access within 500m (0.31 miles)
Comments 100m to a local shop off Manchester Road and 150m to a local shop situated at the petrol station off Manchester Road
Access to a park or play area access within 300m (0.18 miles)
Comments 200m to playing field off St Peter's Avenue
Flood risk flood zone 1 or low surface water flood risk
Comments High risk of surface water flood risk on Manchester Road but not on the site. Low risk of surface water flooding on adjoining lanes and public realm.
Ecological value not located in or adjacent to a Biological Heritage Site, Local Geodiversity Site or Core Area or Stepping Stone areas
Comments No specific designation. The site is not maintained as open space.
Recreational value presence of Public Rights Of Way or informal use
Recreational value comme The public realm off Manchester Road is likely to be sued by the public. The open space night be informally used by the local community for dog walling.
Heritage assets site does not contain or adjoin a Listed Building and site is not within or adjoins a Conservation Area
Comments St Peter's Church situated off St Peter's Avenue is a listed heritage asset. However the site is hidden by a pair of semi-detached 2 storey properties and 2 bungalows.
Landscape value low landscape impact
Comments The site has no landscape value. It is an untidy piece of land surrounded by resindetial proprties in the urban area.
Land contamination no known issues
Comments
Mineral sterilisation not within a Mineral Safeguarding Area or surface coal area
Comments
Land instability if no known issues and situated in a low risk development area
Comments

16 August 2018 Page 271 of 1050

Proximity to dangerous structures not within any HSE consultation zones
Comments
Bad neighbour site in residential or retail area
Comments
Constraints due to utilities no known utilities infrastructure on site
Comments
ACHIEVABILITY
Extra costs of development if some extra costs required
Comments Access provision would be a significant cost.
Market are medium value market area (£170/sqm)
Comments Close to town centre services.
CONCLUSION
Availability summary Not available
Justification The intentions of the landowner are unknown. There are covenants associated with the land that restrict development, therefore the site is not considered available for development.
Suitability summary Suitable in medium to long term
Vehcular access is a significnat constraint for this site. The planning history show a potnetial access off East Bank Avenue between no. 3 and no.5. It is not known whether this access can still be an option. There is potnetial access off Manchetser Road, but this would involve the creation of a road over the pubvlic realm and relocation of the bus stop. The site is situated in proximity to services and no other significant constraints have been identified. Therefore, the site is considered suitable for residential development (it has obtained permission for 9 retirement bungalows in 2004) provided that a new vehicular access is created and approved by Lancashire County Council Highways department.
Viability and achievability summary Achievable now
Justification Provision of a new access will be required which will have costs implications. The site is within a mewdium value market area and it is considered that a residnetial development is viable and achievable in the short term.
Conclusion Not developable or not to be included in the SHLAA
Justification The site is not available for development due to covenants. The site is therefore not considered developable unless those covenants can be withdrawn.
Delivery (next 5 years) 0 Delivery (6 to 10 years) 0 Delivery (11 to 15 years) 0

16 August 2018 Page 272 of 1050

16 August 2018 Page 273 of 1050

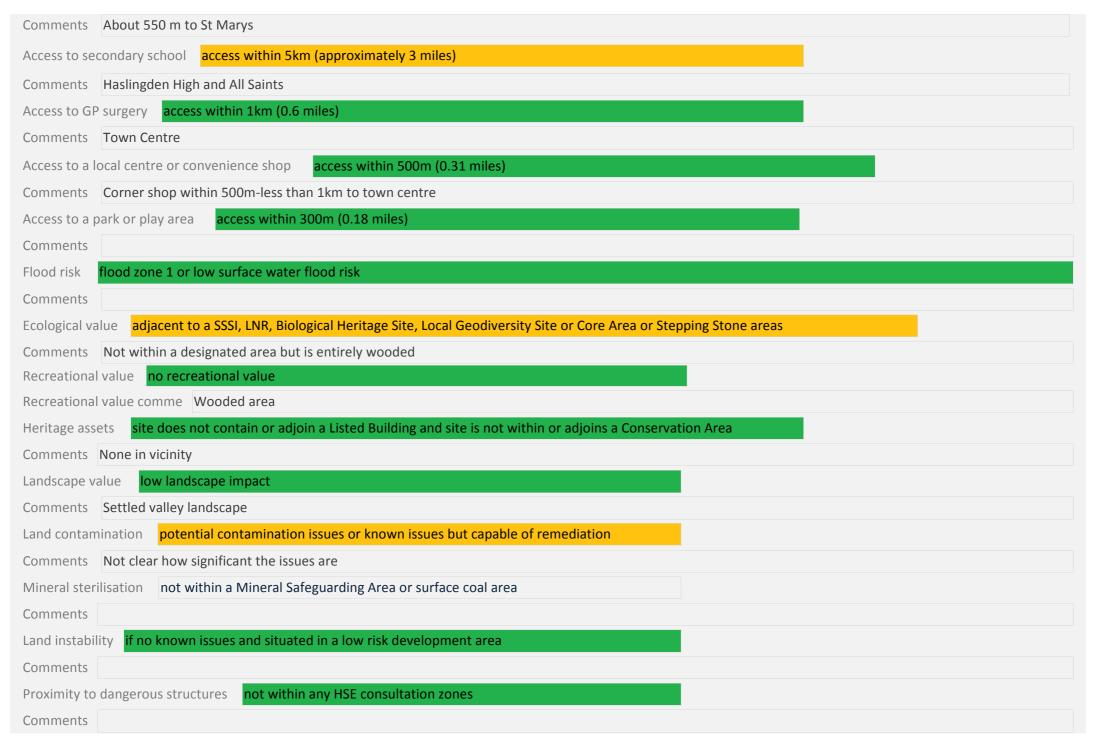


16 August 2018 Page 274 of 1050

GENERAL INFORMATION

Site Ref SHLAA16321 Most Recent Source Housing Association Site Gross Area (ha) 0.41
Site Name Rakefoot, Haslingden
Greenfield versus Brownfield Greenfield Designations None
Site Location - Urban Area, Countryside or Green Belt Countryside adjoining the urban area
Current Land Use Woodland
Characteristics of the site reducing the development area Quite steep and entirely wooded
Area available for development 0 Net Development Area (ha) 0 Density Crown Copyright. Licence no.: 10002329
Yield calculated 0 Yield proposed by applicant Current planning permission
AVAILABILITY
Land ownership single ownership
Comments Public ownership (Rossendale Borough Council)
Intentions of landowner developer/landowner willing to deliver residential units in the short term (next 5 years)
Comments The landowner / developer is willing to develop the site for housing.
Legal constraints / ownership issues no legal or ownership constraints known
Comments
SUITABILITY
Topography gradient present but can be mitigated to allow develop
Comments
Vehicular access access requires improvements
Comments Access onto Poplar St requires upgrade
Distance to strategic road network between 1.5km (approximately 1 mile) and 5.5km (approximately 3.5 miles)
Comments Tesco Haslingden roundabout
Access by public transport medium frequency bus service (hourly) or low frequency (less then hourly) bus service within 400m (0.24 miles)
Comments No. 11 hourly service is nearest and half hourly services are 450m away.
Access to primary school access within 1.5km (approximately 1 mile)

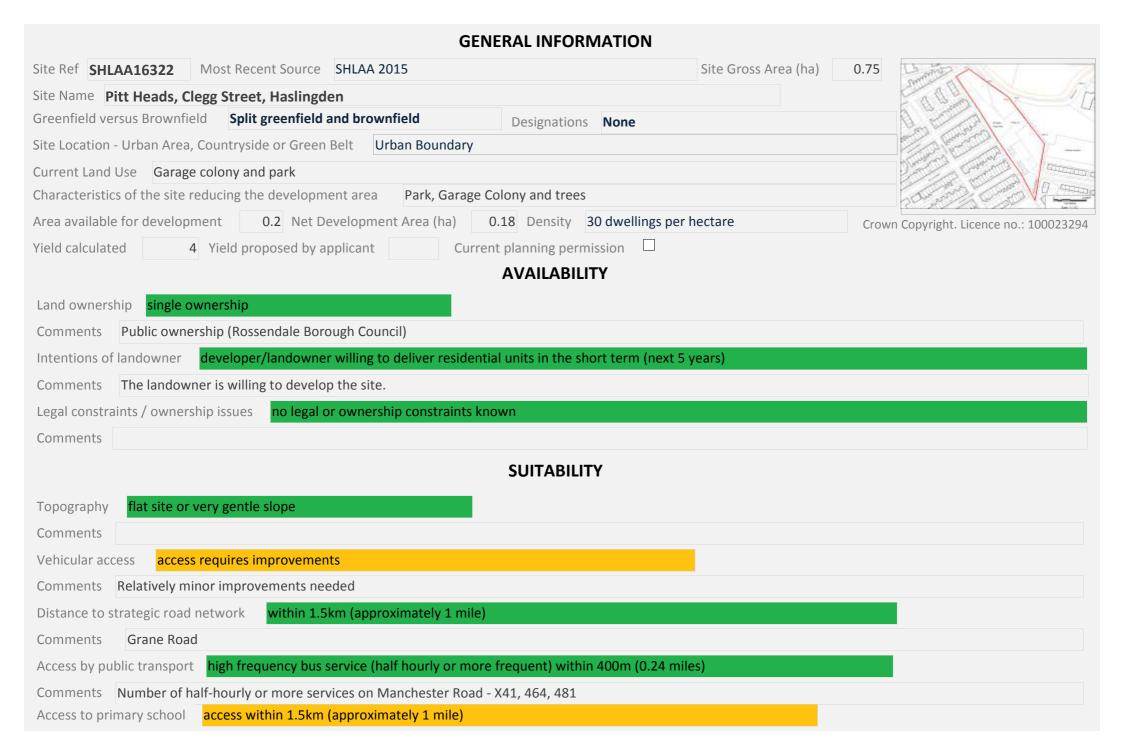
16 August 2018 Page 275 of 1050



16 August 2018 Page 276 of 1050

Bad neighbour site in mixed-use area (employment and residential area)
Comments
Constraints due to utilities no known utilities infrastructure on site
Comments
ACHIEVABILITY
Extra costs of development if some extra costs required
Comments Removal of all trees; development on a gradient and access
Market are high value market area (£190 to £210/sqm)
Comments On the very edge of Haslingden which is a medium market area. Neighbouring properties are terraces/HA
CONCLUSION
Availability summary Available now
Justification The land is available subject to clearance of the trees
Suitability summary Not suitable
Justification The loss of an area of woodland would normally be resisted. The site is also quite steep.
Viability and achievability summary Not achievable
Justification While technically the site is capable of development, though at some cost, and the general market area is at least medium, the presence of the tree planting rules means that development is not considered appropriate
Conclusion Not developable or not to be included in the SHLAA
Justification The tree planting on the site and the gradient mean that the site should not be considered for development
Delivery (next 5 years) 0 Delivery (6 to 10 years) 0 Delivery (11 to 15 years) 0

16 August 2018 Page 277 of 1050



16 August 2018 Page 278 of 1050

Comments St Mary's School or Haslingden Primary School
Access to secondary school access within 5km (approximately 3 miles)
Comments All Saints or Haslingden High
Access to GP surgery access within 1km (0.6 miles)
Comments Town Centre
Access to a local centre or convenience shop access within 500m (0.31 miles)
Comments Corner Shop or town centre within 1km
Access to a park or play area access within 300m (0.18 miles)
Comments Play area on site currently
Flood risk flood zone 1 or low surface water flood risk
Comments
Ecological value not located in or adjacent to a Biological Heritage Site, Local Geodiversity Site or Core Area or Stepping Stone areas
Comments
Recreational value site within or contains park, play area or playing pitch currently in use
Recreational value comme Is currently a park
Heritage assets site does not contain or adjoin a Listed Building and site is not within or adjoins a Conservation Area
Comments
Landscape value low landscape impact
Comments
Land contamination potential contamination issues or known issues but capable of remediation
Comments Small area of contamination at the north of the site
Mineral sterilisation not within a Mineral Safeguarding Area or surface coal area
Comments
Land instability if no known issues and situated in a low risk development area
Comments
Proximity to dangerous structures not within any HSE consultation zones
Comments

16 August 2018 Page 279 of 1050

Bad neighbour site in mixed-use area (employment and residential area)
Comments
Constraints due to utilities no known utilities infrastructure on site
Comments
ACHIEVABILITY
Extra costs of development if some extra costs required
Comments Development of more than 5 houses would entail relocation of the park and the garage colony .
Market are high value market area (£190 to £210/sqm)
Comments Adjacent to medium value area of Haslingden and terraces/HA housing
CONCLUSION
Availability summary Available in medium to long term
Justification Site could make a contribution to housing land supply but too small to be carried forward as an allocation.
Suitability summary Suitable in medium to long term
Justification Finding alternative locations for the Park and garage colony mean that the full site could only be brought forward in medium to long term; if the latter were retained great care would need to be taken to how the new housing and play area inter-relate. The existing woodland should be retained.
Viability and achievability summary Achievable in medium to long term
Justification There would be physical and administrative costs in delivering this site
Conclusion Not developable or not to be included in the SHLAA
Justification The issues in relationship to the existing uses on the site would need careful consideration before any development could be brought forward. The small area of the site that could be developed would probably be too small for allocation and below the yield for a SHLAA.
Delivery (next 5 years) 0 Delivery (6 to 10 years) 0 Delivery (11 to 15 years) 0

16 August 2018 Page 280 of 1050

GENERAL INFORMATION

Site Ref SHLAA16331 Most Recent Source SHLAA 2015 Site Gross Area (ha) 0.42
Site Name Land west of Fern Terrace, Haslingden
Greenfield versus Brownfield Split greenfield and brownfield Designations None
Site Location - Urban Area, Countryside or Green Belt Urban Boundary
Current Land Use Garage colony and open space
Characteristics of the site reducing the development area Garage Colony and some trees
Area available for development 0.3 Net Development Area (ha) 0.27 Density 30 dwellings per hectare Crown Copyright. Licence no.: 100023294
Yield calculated 8 Yield proposed by applicant Current planning permission
AVAILABILITY
Land ownership multiple ownership
Comments Part owned by a utility company, and part in public ownership
Intentions of landowner developer/landowner willing to deliver residential units in the short term (next 5 years)
Comments The area in public ownership is available for development.
Legal constraints / ownership issues no legal or ownership constraints known
Comments
SUITABILITY
Topography gradient present but can be mitigated
Comments There is a slope present
Vehicular access good access or adjacent to road
Comments Adjacent to road
Distance to strategic road network within 1.5km (approximately 1 mile)
Comments Grane Road Junction
Access by public transport high frequency bus service (half hourly or more frequent) within 400m (0.24 miles)
Comments Approximately 340m services on Manchester Road - 11, 464, 481, X41
Access to primary school access within 500m (0.31 miles)

16 August 2018 Page 281 of 1050

Comments Haslingden Primary 440m
Access to secondary school access within 5km (approximately 3 miles)
Comments Haslingden High and All Saints
Access to GP surgery access within 1km (0.6 miles)
Comments Within Town Centre
Access to a local centre or convenience shop access within 500m (0.31 miles)
Comments Within Town Centre
Access to a park or play area access within 300m (0.18 miles)
Comments Immediately across the road
Flood risk flood zone 1 or low surface water flood risk
Comments
Ecological value not located in or adjacent to a Biological Heritage Site, Local Geodiversity Site or Core Area or Stepping Stone areas
Comments Not immediately adjacent
Recreational value site within or contains park, play area or playing pitch currently in use
Recreational value comme Was previously identified by Council as a "Pocket Park" in mid 1990's but not maintained as such
Heritage assets site does not contain or adjoin a Listed Building and site is not within or adjoins a Conservation Area
Comments
Landscape value low landscape impact
Comments Within urban area
Land contamination no known issues
Comments
Mineral sterilisation not within a Mineral Safeguarding Area or surface coal area
Comments
Land instability if no known issues and situated in a low risk development area
Comments
Proximity to dangerous structures not within any HSE consultation zones
Comments

16 August 2018 Page 282 of 1050

Bad neighbour site in residential or retail area
Comments
Constraints due to utilities no known utilities infrastructure on site
Comments
ACHIEVABILITY
Extra costs of development no extra costs to what is normally required (e.g. planning conditions, affordable housing, planning obligations)
Comments Grassed area but some slope
Market are medium value market area (£170/sqm)
Comments Would have a good view towards the Grane
CONCLUSION
Availability summary Available in medium to long term
Applications in relation to the garage colony have previously been made. The issue of whether the site is a "pocket park" and can be released needs resolution. Also the willingness of Utility landowner to release their land.
Suitability summary Suitable now
Instification The site is suitable for development. The retention of as many of the existing trees as possible should be sought within any design and the relationship of the houses to the site gradient appropriately considered.
Viability and achievability summary Achievable in medium to long term
Justification In a medium value area; could be achievable in the short term if "Pocket Park" issue can be resolved easily and commitment is secured from landowners
Conclusion Developable in the medium to long term (within 6 to 10 years, or after 10 years)
Justification Could be in green category if "Pocket Park" issue can be resolved easily and commitment to develop is secured from landowners
Delivery (next 5 years) 0 Delivery (6 to 10 years) 8 Delivery (11 to 15 years) 0

16 August 2018 Page 283 of 1050

GENERAL INFORMATION
Site Ref SHLAA16332 Most Recent Source Call for Sites 2016 (CFDS19) Site Gross Area (ha) 0.86
Site Name Hutch Bank Farm, Flip Road, Haslingden
Greenfield versus Brownfield Greenfield Designations None
Site Location - Urban Area, Countryside or Green Belt Urban Boundary
Current Land Use Farm and cottage with grassland
Characteristics of the site reducing the development area Site within HSE Inner and Middle consultation zones (0.86 ha)
Area available for development 0 Net Development Area (ha) 0 Density 30 dwellings per hectare Crown Copyright. Licence no.: 100023294
Yield calculated 0 Yield proposed by applicant Current planning permission
AVAILABILITY
Land ownership multiple ownership
Comments Information from call for sites
Intentions of landowner developer/landowner willing to deliver residential units in the short term (next 5 years)
Comments All landowners are willing to release the site for residential or employment or mixed-use in the next five years.
Legal constraints / ownership issues no legal or ownership constraints known
Comments
SUITABILITY
Topography gradient present but can be mitigated
Comments Steepness on verges of viability
Vehicular access good access or adjacent to road
Comments Hutch Bank Road off Flip Road
Distance to strategic road network within 1.5km (approximately 1 mile)
Comments About 800m to Grane Road entrance
Access by public transport no bus services within 400m (0.24 miles)
Comments Nearest bus is about 575m away on Grane Road
Access to primary school access within 1.5km (approximately 1 mile)

16 August 2018 Page 284 of 1050

Comments Haslingden Primary	
Access to secondary school access within 5km (approximately 3 miles)	
Comments Haslingden and All Saints	
Access to GP surgery access within 1km (0.6 miles)	
Comments 990m to Dr Mannan in Haslingden	
Access to a local centre or convenience shop access within 1.5km (approximately 1 mile)	
Comments Haslingden Town Centre 750m	
Access to a park or play area access within 1.5km (approximately 1 mile)	
Comments 535m to Southbank Street	
Flood risk flood zone 1 or low surface water flood risk	
Comments No identified problems	
Ecological value not located in or adjacent to a Biological Heritage Site, Local Geodiversity Site or Core Area or Stepping Stone areas	
Comments None on site	
Recreational value presence of Public Rights Of Way or informal use	
Recreational value comme Right of Way through the site	
Heritage assets site does not contain or adjoin a Listed Building and site is not within or adjoins a Conservation Area	
Comments	
Landscape value low landscape impact	
Comments At base of a very steep hillside	
Land contamination no known issues	
Comments	
Mineral sterilisation not within a Mineral Safeguarding Area or surface coal area	
Comments	
Land instability if no known issues and situated in a low risk development area	
Comments	
Proximity to dangerous structures within inner or middle HSE consultation zones	
Comments High pressure gas pipeline runs through the site and the whole site is within the HSE Middle consultation zone (half of the site is within the Inner consultation	

16 August 2018 Page 285 of 1050

zone).
Bad neighbour site in an industrial or employment area
Comments Immediately next to Carrs Industrial Estate
Constraints due to utilities presence of utilities infrastructure on site that can affect development
Comments High pressure gas pipeline along site boundary
ACHIEVABILITY
Extra costs of development if some extra costs required
Comments Steepness of site and need to leave an easement for the gas pipeline will increase costs
Market are high value market area (£190 to £210/sqm)
Comments Location adjacent to Industrial estate will diminish value
CONCLUSION
Availability summary Available now
Justification The landowners have indicated their willingness for the land to come forward via their response to the "Call for Sites" exercise
Suitability summary Not suitable
Justification There are a number of issues with the gas pipeline easement and the steepness of the site that could reduce the ability to deliver the full number of houses on the site. It is also within the middle of an employment area. It is therefore considered that the site is not suitable.
Viability and achievability summary Achievable in medium to long term
Justification Issues around the easement and design could affect achievability; the location next to the Industrial Estate may also impact. The site is currently outside the Urban Boundary.
Conclusion Not developable or not to be included in the SHLAA
Justification The physical constraints on this site mean that it is not considered as deliverable
Delivery (next 5 years) 0 Delivery (6 to 10 years) 0 Delivery (11 to 15 years) 0

16 August 2018 Page 286 of 1050

GENERAL INFORMATION

Site Ref SHLAA16333 Most Recent Source NLUDS 2012 Site Gross Area (ha) 22.27
Site Name Hutch Bank Quarry, Haslingden
Greenfield versus Brownfield Brownfield Designations None
Site Location - Urban Area, Countryside or Green Belt Countryside NOT adjoining the urban area
Current Land Use Quarry (partly in use, partly disused)
Characteristics of the site reducing the development area Partly operational quarry (18.62ha) and HSE midle consultation zone (0.17ha)
Area available for development 3.48 Net Development Area (ha) 2.61 Density 30 dwellings per hectare Crown Copyright. Licence no.: 100023294
Yield calculated 78 Yield proposed by applicant Current planning permission
AVAILABILITY
Land ownership multiple ownership
Comments Private ownership (2 Land Titles)
Intentions of landowner intentions unknown or not willing to release the site
Comments Intentions unknown
Legal constraints / ownership issues no legal or ownership constraints known
Comments
SUITABILITY
Topography gradient present but can be mitigated
Comments Quarry has many varied areas of topography including cliff faces
Vehicular access good access or adjacent to road
Comments Road to Quarry is good though new roads would be needed within the site
Distance to strategic road network within 1.5km (approximately 1 mile)
Comments Grane Road junction
Access by public transport no bus services within 400m (0.24 miles)
Comments Over 500m to main road
Access to primary school access within 1.5km (approximately 1 mile)

16 August 2018 Page 287 of 1050

Comments Haslingden Primary School about 1.3 km
Access to secondary school access within 5km (approximately 3 miles)
Comments Haslingden High and All Saints
Access to GP surgery access within 3km (1.8 miles)
Comments Haslingden town centre about 1.6 km
Access to a local centre or convenience shop access within 1.5km (approximately 1 mile)
Comments Local shop about 700m
Access to a park or play area access within 1.5km (approximately 1 mile)
Comments
Flood risk flood zone 1 or low surface water flood risk
Comments Some surface water flooding areas within the broader quarry area
Ecological value not located in or adjacent to a Biological Heritage Site, Local Geodiversity Site or Core Area or Stepping Stone areas
Comments There may be areas of the land that have regenerated and could be of value to some rarer species-this would need looking at via a Habitat Survey
Recreational value no recreational value
Recreational value comme
Heritage assets site does not contain or adjoin a Listed Building and site is not within or adjoins a Conservation Area
Comments
Landscape value low landscape impact
Comments Any development within the Quarry would be well hidden
Land contamination no known issues
Comments
Mineral sterilisation if entirely within or partly within a Mineral Safeguarding Area or surface coal area
Comments May require further site investigation
Land instability if known issues and land engineering works required or adjoining a high risk development ar
Comments Stability of rock faces would need checking. Still partly an operational quarry-so would need to address the risk with blasting, noise and wider Health and Safety.
Proximity to dangerous structures within inner or middle HSE consultation zones
Comments A small portion of the site (less than 10%) is within an HSE middle consultation zone.

16 August 2018 Page 288 of 1050

Bad neighbour site in an industrial or employment area
Comments Quarry area could be classified as industrial
Constraints due to utilities no known utilities infrastructure on site
Comments
ACHIEVABILITY
Extra costs of development if significant extra costs required
Comments There would be significant extra costs in remediating the land and making sure that there are no conflicts with the operational quarry and related Health and Safety
Market are high value market area (£190 to £210/sqm)
Comments Location within a quarry will significantly impact on viability
CONCLUSION
Availability summary Not available
Justification Would be very difficult to deliver this site if the existing quarry was operational
Suitability summary Not suitable
Justification Conflict with the operational quarry and sterilisation of minerals. It would also not be sustainable by non-car modes
Viability and achievability summary Not achievable
Justification The cost of additional work to the site would be very expensive and it would be difficult to gain approval immediately adjacent to an existing quarry
Conclusion Not developable or not to be included in the SHLAA
Justification The site should not be taken forward because of the conflicts with an operational quarry
Delivery (next 5 years) 0 Delivery (6 to 10 years) 0 Delivery (11 to 15 years) 0

16 August 2018 Page 289 of 1050

GENERAL INFORMATION	
Site Ref SHLAA16336 Most Recent Source SHLAA 2015 Site Gross Area (ha)	0.3
Site Name Land At South Side of Hud Rake, Haslingden	
Greenfield versus Brownfield Greenfield Designations None	
Site Location - Urban Area, Countryside or Green Belt Countryside adjoining the urban area	
Current Land Use countryside	
Characteristics of the site reducing the development area None	70 - 5 C
Area available for development 0.3 Net Development Area (ha) 0.3 Density 30 dwellings per hectare	Crown Copyright. Licence no.: 100023294
Yield calculated 9 Yield proposed by applicant Current planning permission	
AVAILABILITY	
Land ownership unknown ownership	
Comments No entry in the Land Registry	
Intentions of landowner developer/landowner willing to deliver residential units in the short term (next 5 years)	
Comments Submitted as part of a previous Call for Sites exercise	
Legal constraints / ownership issues no legal or ownership constraints known	
Comments	
SUITABILITY	
Topography gradient present but can be mitigated	
Comments Slope is present but is developable	
Vehicular access good access or adjacent to road	
Comments Would require improvement to the existing access to a residential property	
Distance to strategic road network within 1.5km (approximately 1 mile)	
Comments Rising Bridge Roundabout-1450m	
Access by public transport high frequency bus service (half hourly or more frequent) within 400m (0.24 miles)	
Comments 350m to high frequency 464 and X41 corridor	
Access to primary school access within 1.5km (approximately 1 mile)	

16 August 2018 Page 290 of 1050

Comments About 640m to Haslingden St James
Access to secondary school access within 5km (approximately 3 miles)
Comments 2.6km to All Saints; around 3km to Haslingden High
Access to GP surgery access within 1km (0.6 miles)
Comments 750m to Dr Mannan's in centre of Haslingden
Access to a local centre or convenience shop access within 1.5km (approximately 1 mile)
Comments Approx. 580m to Deardengate in Haslingden
Access to a park or play area access within 1.5km (approximately 1 mile)
Comments 580m to Worsley Park
Flood risk flood zone 1 or low surface water flood risk
Comments None identified
Ecological value not located in or adjacent to a Biological Heritage Site, Local Geodiversity Site or Core Area or Stepping Stone areas
Comments
Recreational value no recreational value
Recreational value comme Relatively scrubby piece of grassland
Heritage assets site does not contain or adjoin a Listed Building and site is not within or adjoins a Conservation Area
Comments
Landscape value low landscape impact
Comments Settled Valleys Landscape area
Land contamination no known issues
Comments
Mineral sterilisation if entirely within or partly within a Mineral Safeguarding Area or surface coal area
Comments May require further site investigation
Land instability if no known issues and situated in a low risk development area
Comments
Proximity to dangerous structures not within any HSE consultation zones
Comments

16 August 2018 Page 291 of 1050

Bad neighbour site in residential or retail area
Comments In open countryside adjacent to residential
Constraints due to utilities no known utilities infrastructure on site
Comments
ACHIEVABILITY
Extra costs of development no extra costs to what is normally required (e.g. planning conditions, affordable housing, planning obligations)
Comments
Market are high value market area (£190 to £210/sqm)
Comments Immediately adjacent to Medium value area
CONCLUSION
Availability summary Available in medium to long term
Justification Was a previous indication that the landowner was open to the site being developed
Suitability summary Suitable in medium to long term
Justification The access would need improvement and the site is fairly steep.
Viability and achievability summary Achievable in medium to long term
Justification High value area. Physical and ownership issues
Conclusion Developable in the medium to long term (within 6 to 10 years, or after 10 years)
Justification The site is developable but there would be physical and ownership issues to address
Delivery (next 5 years) 0 Delivery (6 to 10 years) 9 Delivery (11 to 15 years) 0

16 August 2018 Page 292 of 1050

GENERAL INFORMATION

Site Ref SHLAA16337 Most Recent Source NLUDS 2012 Site Gross	s Area (ha)	0.44	A LINE TO THE
Site Name West View, Haslingden			
Greenfield versus Brownfield Greenfield Designations None			中国 中国
Site Location - Urban Area, Countryside or Green Belt			
Current Land Use Grassland and shrub area, small part used as a car park. Previously housing that was cleared.			
Characteristics of the site reducing the development area Steep slope, Footpath through the site but not a PROW			
Area available for development 0.3 Net Development Area (ha) 0.27 Density 30 dwellings per hectare		Crowr	Copyright. Licence no.: 100023294
Yield calculated 8 Yield proposed by applicant Current planning permission			
AVAILABILITY			
Land ownership unknown ownership			
Comments No entry in the Land Registry			
Intentions of landowner intentions unknown or not willing to release the site			
Comments			
Legal constraints / ownership issues no legal or ownership constraints known			
Comments			
SUITABILITY			
Topography gradient present but can be mitigated			
Comments Steep area that would need attention to foundations			
Vehicular access good access or adjacent to road			
Comments Surrounded by roads			
Distance to strategic road network within 1.5km (approximately 1 mile)			
Comments Approx. 1450m			_
Access by public transport high frequency bus service (half hourly or more frequent) within 400m (0.24 miles)			
Comments Less than 100m away from X41 and 464 high frequency services			
Access to primary school access within 500m (0.31 miles)			

16 August 2018 Page 293 of 1050

Comments 125m to St James Primary
Access to secondary school access within 5km (approximately 3 miles)
Comments All Saints (2.4km) and Haslingden High
Access to GP surgery access within 1km (0.6 miles)
Comments 620m to Dr Mannan
Access to a local centre or convenience shop access within 500m (0.31 miles)
Comments 450m to top of Deardengate
Access to a park or play area access within 1.5km (approximately 1 mile)
Comments Worsley Park about 620m
Flood risk flood zone 1 or low surface water flood risk
Comments
Ecological value not located in or adjacent to a Biological Heritage Site, Local Geodiversity Site or Core Area or Stepping Stone areas
Comments In a broader corridor but not a Core Area
Recreational value site within or contains park, play area or playing pitch currently in use
Recreational value comme Informal footpath through the site; planning permission (2011/0301) for a communal mini park and planting area
Heritage assets site contains or adjoins a Listed Building
Comments The development is considered unacceptable as it would have a detrimental impact upon the listing of the Listed Church.
Landscape value low landscape impact
Comments Urban Landscape
Land contamination no known issues
Comments
Mineral sterilisation not within a Mineral Safeguarding Area or surface coal area
Comments
Land instability if no known issues and situated in a low risk development area
Comments
Proximity to dangerous structures not within any HSE consultation zones
Comments

16 August 2018 Page 294 of 1050

Bad neighbour site in residential or retail area
Comments Surrounded by housing
Constraints due to utilities no known utilities infrastructure on site
Comments
ACHIEVABILITY
Extra costs of development if some extra costs required
Comments A relatively steep and narrow site that would have a significant impact on the design. Currently a community Garden
Market are medium value market area (£170/sqm)
Comments Surrounded by Housing Association and Terraced houses
CONCLUSION
Availability summary Available in medium to long term
Justification Creation of community open space (2011/0301) means that the replacement of this facility would be a significant constraint on housing development
Suitability summary Not suitable
Suitable for housing (was previously used for this purpose) However the consent for a park area is a significant issue that would require resolution in an area that is short of recreational facilities, such as provision of alternative provision. The development would also have an unacceptable impact on the setting of the Church.
Viability and achievability summary Achievable in medium to long term
Development is viable and technically achievable though on a steeply sloping site the number of dwellings has been reduced and could be expensive to deliver. There is a significant issue with the Play area being replaced.
Conclusion Not developable or not to be included in the SHLAA
This site could come forward but the gradient and the conflict with the recreational area proposal could be an issue. Also the development would harm the setting of the Church situated to the south.
Delivery (next 5 years) 0 Delivery (6 to 10 years) 0 Delivery (11 to 15 years) 0

16 August 2018 Page 295 of 1050

GENERAL INFORMATION
Site Ref SHLAA16338 Most Recent Source SHLAA 2015 Site Gross Area (ha) 0.28
Site Name Land Off Station Road, Haslingden
Greenfield versus Brownfield Greenfield Designations None
Site Location - Urban Area, Countryside or Green Belt Urban Boundary
Current Land Use Openspace with footpath and seating area
Characteristics of the site reducing the development area Footpath through and substantial tree coverage
Area available for development 0.14 Net Development Area (ha) 0.14 Density 30 dwellings per hectare Crown Copyright. Licence no.: 10002329
Yield calculated 4 Yield proposed by applicant Current planning permission
AVAILABILITY
Land ownership multiple ownership
Comments Part within public ownership and part within private ownership
Intentions of landowner developer/landowner willing to deliver residential units in the short term (next 5 years)
Comments The part within public ownership is available now.
Legal constraints / ownership issues no legal or ownership constraints known
Comments
SUITABILITY
Topography gradient present but can be mitigated to allow develop
Comments Quite steep but developable
Vehicular access good access or adjacent to road
Comments Next to Station Road
Distance to strategic road network within 1.5km (approximately 1 mile)
Comments Rising Bridge Roundabout 1470m all directions or southbound via Station Road/Booth St 190m
Access by public transport high frequency bus service (half hourly or more frequent) within 400m (0.24 miles)
Comments Immediately adjacent to main 464 and X41 corridor
Access to primary school access within 500m (0.31 miles)

16 August 2018 Page 296 of 1050

Comments 430m to St James Primary, Haslingden
Access to secondary school access within 5km (approximately 3 miles)
Comments Just under 3km to All Saints and around 3km for Haslingden High
Access to GP surgery access within 1km (0.6 miles)
Comments 775m to Dr Mannan's in Haslingden Town Centre
Access to a local centre or convenience shop access within 1.5km (approximately 1 mile)
Comments 520 metres to shops on Deardengate
Access to a park or play area access within 1.5km (approximately 1 mile)
Comments Approx. 680m to Worsley Park
Flood risk flood zone 1 or low surface water flood risk
Comments Very small amount of surface water flooding in south of the site
Ecological value not located in or adjacent to a Biological Heritage Site, Local Geodiversity Site or Core Area or Stepping Stone areas
Comments
Recreational value site within or contains park, play area or playing pitch currently in use
Recreational value comme Land is an informal park
Heritage assets site does not contain or adjoin a Listed Building and site is not within or adjoins a Conservation Area
Comments Nearest is Britannia Mill at the bottom of Station Road
Landscape value low landscape impact
Comments Within Urban landscape
Land contamination potential contamination issues or known issues but capable of remediation
Comments Was previously housing on the site but now regenerated
Mineral sterilisation not within a Mineral Safeguarding Area or surface coal area
Comments
Land instability if no known issues and situated in a low risk development area
Comments
Proximity to dangerous structures not within any HSE consultation zones
Comments

16 August 2018 Page 297 of 1050

Bad neighbour site in mixed-use area (employment and residential area)
Comments Employment use to the rear
Constraints due to utilities no known utilities infrastructure on site
Comments
ACHIEVABILITY
Extra costs of development if some extra costs required
Comments Remediation costs may be required-site survey for contaminated land would be needed
Market are medium value market area (£170/sqm)
Comments Not in a high value part of the area
CONCLUSION
Availability summary Available in medium to long term
Justification Would need to have private landowners consent
Suitability summary Suitable in medium to long term
Justification Loss of existing open space area and steep gradient make the site challenging to deliver.
Viability and achievability summary Not achievable
Justification Remediation and park removal costs would significantly impact viability plus the loss of trees
Conclusion Not developable or not to be included in the SHLAA
Justification Challenges of site delivery plus the number of deliverable houses being below the threshold mean this site shouldn't be carried forward in the SHLAA. It may however have potential for a smaller number of dwellings. Potential for smaller number of dwellings.
Delivery (next 5 years) 0 Delivery (6 to 10 years) 0 Delivery (11 to 15 years) 0

16 August 2018 Page 298 of 1050

GENERAL INFORMATION

Site Ref SHLAA16339 Most Recent Source SHLAA 2015	Site Gross Area (ha) 0.36
Site Name Land Off Blackburn Road/Hud Hey, Haslingden	一个一人目前里。
Greenfield versus Brownfield Greenfield Designations None	多公人人名里達DS
Site Location - Urban Area, Countryside or Green Belt	
Current Land Use Grassland with trees and United Utilities structure. Was previously terraced housing	1/28
Characteristics of the site reducing the development area	
Area available for development 0.3 Net Development Area (ha) 0.3 Density 30 dwellings per	hectare Crown Copyright. Licence no.: 1000232
Yield calculated 9 Yield proposed by applicant Current planning permission	
AVAILABILITY	
Land ownership multiple ownership	
Comments Partly in private ownership and partly in public ownership (Rossendale Borough Council)	
Intentions of landowner landowner willing to sell the site or to deliver residential units in the medium to lo	ong term
Comments Land in public ownership is available for development. The private owner expressed an interes developed for mixed-use.	st to develop the land for retail / employment. The land can be
Legal constraints / ownership issues no legal or ownership constraints known	
Comments	
SUITABILITY	
Topography flat site or very gentle slope	
Comments	
Vehicular access good access or adjacent to road	
Comments	
Distance to strategic road network within 1.5km (approximately 1 mile)	
Comments Rising Bridge roundabout- just over 1km	
Access by public transport high frequency bus service (half hourly or more frequent) within 400m (0.24 mile	les)
Comments Adjacent to main 464 and X41 bus route Access to primary school access within 1.5km (approximately 1 mile)	

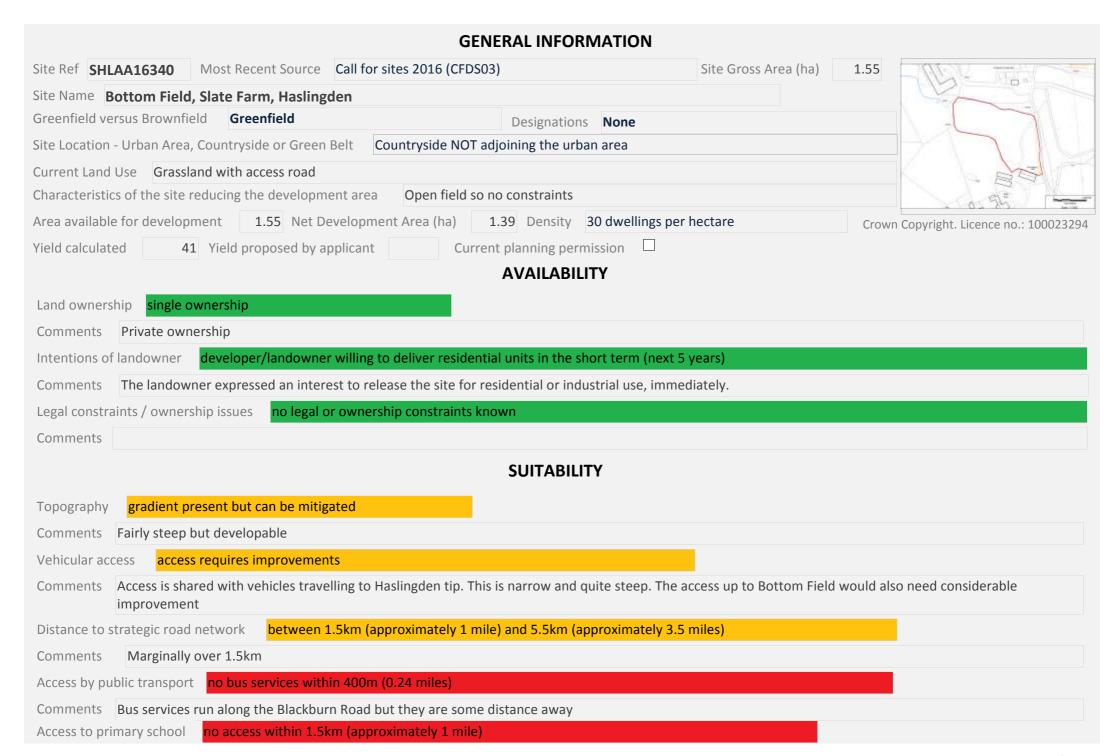
16 August 2018 Page 299 of 1050

Comments 950m to St James, Haslingden; 1270 to Rising Bridge Primary
Access to secondary school access within 5km (approximately 3 miles)
Comments 3.1km to All Saints; 3.3km Haslingden HS and 3.6km to Hollins Technology College
Access to GP surgery access within 3km (1.8 miles)
Comments Dr Moujaes (Mannan)-1.25km
Access to a local centre or convenience shop access within 1.5km (approximately 1 mile)
Comments Haslingden Town Centre
Access to a park or play area access within 300m (0.18 miles)
Comments Worsley Park-170m
Flood risk flood zone 1 or low surface water flood risk
Comments The western edge of the site is adjacent to Flood Zone 2
Ecological value not located in or adjacent to a Biological Heritage Site, Local Geodiversity Site or Core Area or Stepping Stone areas
Comments Grassland corridor runs across bottom of the site but is not a Core Area or Stepping Stone. There a number of semi-mature trees on site.
Recreational value no recreational value
Recreational value comme
Heritage assets site does not contain or adjoin a Listed Building and site is not within or adjoins a Conservation Area
Comments
Landscape value low landscape impact
Comments Within urban area
Land contamination no known issues
Comments Immediately adjacent to contaminated land
Mineral sterilisation not within a Mineral Safeguarding Area or surface coal area
Comments
Land instability if no known issues and situated in a low risk development area
Comments
Proximity to dangerous structures not within any HSE consultation zones

16 August 2018 Page 300 of 1050

Comments
Bad neighbour site in mixed-use area (employment and residential area)
Comments Opposite Hud Hey Business Park
Constraints due to utilities presence of utilities infrastructure on site that can affect development
Comments United Utilities infrastructure (combined sewer) known to be present on site
ACHIEVABILITY
extra costs of development if some extra costs required
Comments Could be extra costs involved with United Utilities infrastructure
Market are medium value market area (£170/sqm)
Comments Location adjacent to industry will not increase value
CONCLUSION
Availability summary Available in medium to long term
Owners have indicated their willingness to develop the site. However one owner would like the site to be developed for employment/retail uses which would conflict with residential use.
Suitability summary Suitable in medium to long term
ustification Work would need to be undertaken to sort out the utilities infrastructure on site. Also the surrounding employment uses tend to mitigate against higher value development. There are a number of semi-mature trees on site.
/iability and achievability summary Achievable in medium to long term
ustification Should be achievable and viable though site is not in the most desirable location
Conclusion Not developable or not to be included in the SHLAA
Overall the site is developable but subject to the resolving of the utilities issues and the retention of the most valuable trees. Location at a busy junction and close to a number of industrial units does not make it the most desirable location. The site is better promoted as part of a broader employment allocation.
Delivery (next 5 years) 0 Delivery (6 to 10 years) 0 Delivery (11 to 15 years) 0

16 August 2018 Page 301 of 1050



16 August 2018 Page 302 of 1050

Comments 1.7km to Rising Bridge; 1.75km to Haslingden St James
Access to secondary school access within 5km (approximately 3 miles)
Comments Hollins Technology College 4km;
Access to GP surgery access within 3km (1.8 miles)
Comments Dr Mannaen in Haslingden is almost exactly 3km
Access to a local centre or convenience shop no access within 1.5km (approximately 1 mile)
Comments Haslingden Town Centre 3km
Access to a park or play area access within 1.5km (approximately 1 mile)
Comments Worsley Park approx. 670m
Flood risk flood zone 1 or low surface water flood risk
Comments Watercourses on the perimeter of the site can be at risk of surface water flooding
Ecological value not located in or adjacent to a Biological Heritage Site, Local Geodiversity Site or Core Area or Stepping Stone areas
Comments Adjacent to Grassland Corridor but not a Core Area or Stepping Stone
Recreational value no recreational value
Recreational value comme PROW along track leading to the site
Heritage assets site does not contain or adjoin a Listed Building and site is not within or adjoins a Conservation Area
Comments
Landscape value high landscape impact
Comments Within enclosed uplands landscape
Land contamination no known issues
Comments
Mineral sterilisation if entirely within or partly within a Mineral Safeguarding Area or surface coal area
Comments May require further site investigation
Land instability if no known issues and situated in a low risk development area
Comments
Proximity to dangerous structures not within any HSE consultation zones

16 August 2018 Page 303 of 1050

Comments	
Bad neighbour site in mixed-use area (employment and residential area)	
Comments Next to a farm and close to access road to Haslingden Tip	
Constraints due to utilities no known utilities infrastructure on site	
Comments Electricity line at very western end of site but wouldn't limit development	
ACHIEVABILITY	
Extra costs of development if some extra costs required	
Comments Road infrastructure improvements to the site could be costly	
Market are high value market area (£190 to £210/sqm)	
Comments High value and would have good views	
CONCLUSION	
Availability summary Available now	
Justification Submitted via Call for Sites 2016 as an available site	
Suitability summary Not suitable	
Planning permission for overhead line approved (2003/657). Poor accessibility to services and busy single track access road each mitigate against development as does location in a High Landscape Impact Area. Would create an isolated development in an elevated location.	
Viability and achievability summary Achievable in medium to long term	
Justification The site is located in a high value area and would be relatively easy to develop. However, the road access is a significant restriction for serving a development of this size which would be extremely challenging to resolve.	
Conclusion Not developable or not to be included in the SHLAA	
Justification The poor access, unsustainable location and landscape impact all mitigate against inclusion of the site in the SHLAA	
Delivery (next 5 years) 0 Delivery (6 to 10 years) 0 Delivery (11 to 15 years) 0	

16 August 2018 Page 304 of 1050

GENERAL INFORMATION

Site Ref SHLAA16341 Most Recent Source Consultation feedback 2015 Site Gross Area (ha) 1.88
Site Name Land to the north of Haslingden Tip and Under Brow farm, Haslingden
Greenfield versus Brownfield Greenfield Designations None
Site Location - Urban Area, Countryside or Green Belt Countryside NOT adjoining the urban area
Current Land Use Grazing land for horses /paddock and grassland
Characteristics of the site reducing the development area Gradient in parts of the site and access
Area available for development 1.6 Net Development Area (ha) 1.44 Density 1 transit pitch for Gypsies and Travellers Crown Copyright. Licence no.: 10002329
Yield calculated 0 Yield proposed by applicant Current planning permission
AVAILABILITY
Land ownership multiple ownership
Comments Private ownership (other ownership unknown).
Intentions of landowner intentions unknown or not willing to release the site
Comments Intentions unknown
Legal constraints / ownership issues no legal or ownership constraints known
Comments
SUITABILITY
Topography flat site or very gentle slope
Comments
Vehicular access access requires improvements
Comments
Distance to strategic road network between 1.5km (approximately 1 mile) and 5.5km (approximately 3.5 miles)
Comments 1.6km but poor access up Duckworth Clough
Access by public transport no bus services within 400m (0.24 miles)
Comments Nearest bus services along the main road
Access to primary school no access within 1.5km (approximately 1 mile)

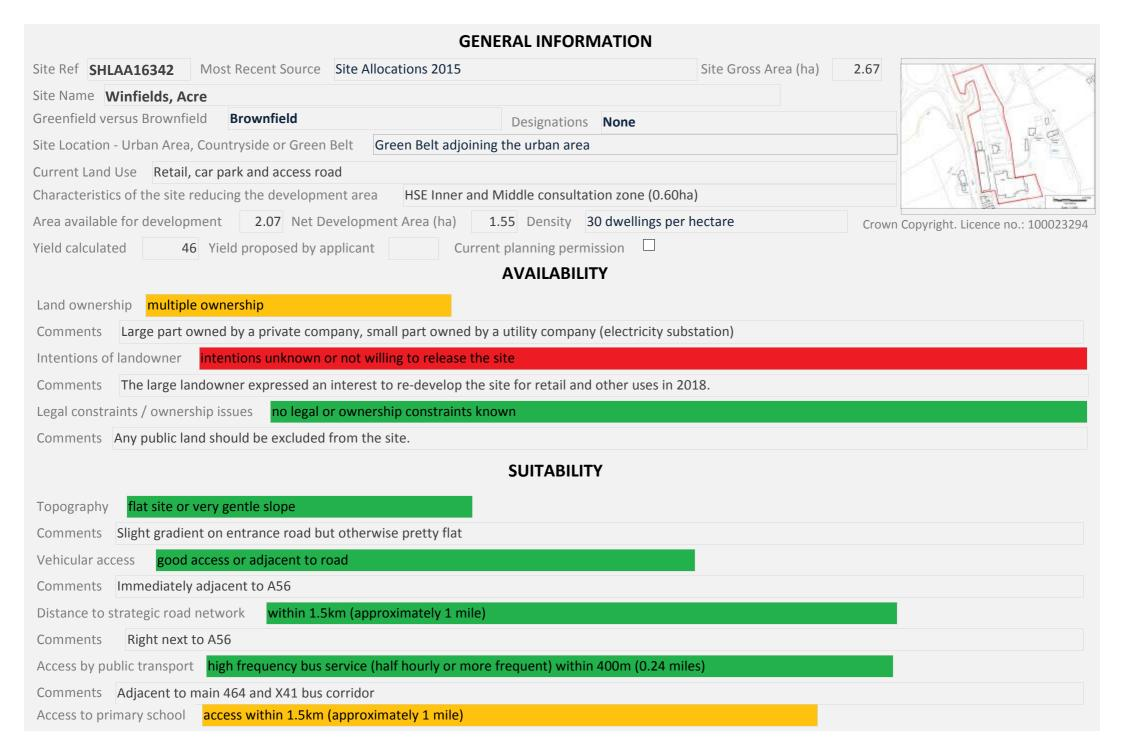
16 August 2018 Page 305 of 1050

Comments 1.75km to St James, Haslingden
Access to secondary school access within 5km (approximately 3 miles)
Comments 4km to All Saints and slightly more to Haslingden High
Access to GP surgery access within 3km (1.8 miles)
Comments Dr Mannaen in Haslingden 2km
Access to a local centre or convenience shop no access within 1.5km (approximately 1 mile)
Comments Haslingden is nearest centre at about 1.8km
Access to a park or play area access within 1.5km (approximately 1 mile)
Comments Worsley Park is about 700m away but very poor road to access it
Flood risk less than 50% in flood zone 2 or affected by medium surface water flood risk
Comments Flood Zone 1 but medium level surface water flood risk down the brook through the middle of the site.
Ecological value not located in or adjacent to a Biological Heritage Site, Local Geodiversity Site or Core Area or Stepping Stone areas
Comments Not in a Core area but adjacent to a 250m-3km corridor
Recreational value presence of Public Rights Of Way or informal use
Recreational value comme Right of Way through the middle of the site
Heritage assets site does not contain or adjoin a Listed Building and site is not within or adjoins a Conservation Area
Comments
Landscape value high landscape impact
Comments Site is within a high impact area
Land contamination potential contamination issues or known issues but capable of remediation
Comments There are contamination issues on the southern part of the site from previous quarrying and tipping. Neighbouring use as a scrapyard
Mineral sterilisation if entirely within or partly within a Mineral Safeguarding Area or surface coal area
Comments May require further site investigation
Land instability if no known issues and situated in a low risk development area
Comments
Proximity to dangerous structures not within any HSE consultation zones
Comments

16 August 2018 Page 306 of 1050

Bad neighbour site in mixed-use area (employment and residential area)
Comments Mixed use of land with a rural character
Constraints due to utilities no known utilities infrastructure on site
Comments
ACHIEVABILITY
Extra costs of development if some extra costs required
Comments Former Quarry area would be difficult to develop
Market are medium value market area (£170/sqm)
Comments Not in a specified area but immediately adjacent to Haslingden
CONCLUSION
Availability summary Available in medium to long term
Justification Landowner intentions are unknown
Suitability summary Not suitable
The site is not suitable for housing because of it's remote location and inadequate access. It may be suitable for a Gypsy transit site because of the mixed nature of the surroundings and proximity to the main strategic road network though immediate access is poor.
Viability and achievability summary Not achievable
Justification The nature of the neighbouring uses and the access would make this a challenging site to viably develop for housing.
Conclusion Not developable or not to be included in the SHLAA
Justification The site may be an appropriate location for a Gypsy and Traveller Transit site.
Delivery (next 5 years) 0 Delivery (6 to 10 years) 0 Delivery (11 to 15 years) 0

16 August 2018 Page 307 of 1050



16 August 2018 Page 308 of 1050

Comments 850m to St John's Primary, Rising Bridge
Access to secondary school access within 5km (approximately 3 miles)
Comments 2.8km to Hollins Technology College; just over 4km to All Saints
Access to GP surgery access within 3km (1.8 miles)
Comments 2.2km to Dr Wallworth, Baxenden and 2.3km to Dr Mannaen, Haslingden
Access to a local centre or convenience shop access within 1.5km (approximately 1 mile)
Comments Shell Petrol Station and Post Office in Rising Bridge
Access to a park or play area access within 1.5km (approximately 1 mile)
Comments Worsely Park approx. 350m
Flood risk more than 50% in flood zone 2 or affected by medium surface water flood risk, or more than 10% in flood zone 3 or affected by high surface water flood risk
Comments Less than 50% of the site is at high risk of surface water flooding(1 in 30 year floods)
Ecological value not located in or adjacent to a Biological Heritage Site, Local Geodiversity Site or Core Area or Stepping Stone areas
Comments Parts of the site are within a 250m to 3km corridor
Recreational value presence of Public Rights Of Way or informal use
Recreational value comme PROW's 52 and 64 go through the site
Heritage assets site does not contain or adjoin a Listed Building and site is not within or adjoins a Conservation Area
Comments There is considerable conservation value in the adjacent Acre Village but this is not formally listed.
Landscape value low landscape impact
Comments Within Settled Valley's Landscape Character Area
Land contamination potential contamination issues or known issues but capable of remediation
Comments Hazel Mill area of site due to historic textile production
Mineral sterilisation if entirely within or partly within a Mineral Safeguarding Area or surface coal area
Comments May require further site investigation
Land instability if no known issues and situated in a low risk development area
Comments
Proximity to dangerous structures within inner or middle HSE consultation zones
Comments High pressure gas pipeline intersects the northern part of the site and about a third of the site is within the HSE middle consultation zone.

16 August 2018 Page 309 of 1050

Bad neighbour site in mixed-use area (employment and residential area)	
Comments Currently retail but largely surrounding area is residential or countryside	
Constraints due to utilities presence of utilities infrastructure on site that can affect development	
Comments UU Wastewater assets on site	
ACHIEVABILITY	
Extra costs of development if some extra costs required	
Comments Some issues with Gas pipeline safety and utilities plus accommodating PROW's and noise from dual carriageway but should be OK	
Market are medium value market area (£170/sqm)	
Comments Very good access to A56	
CONCLUSION	
Availability summary Not available	
Justification The landowners are interested to develop the site for retail and other uses but not including residential use.	
Suitability summary Suitable now	
While there are some extra costs associated with developing the site these are not considered to be significant especially given the owners interest in bringing the site forward. However, a high pressure gas pipeline intersects the northern section of the site and about a third of the site is within the middle consultation zone, so that part of the site has been excluded from the area available for development. Consultation with HSE is required prior to development.	
Viability and achievability summary Achievable now	
Justification The site is considered both viable and achievable	
Conclusion Not developable or not to be included in the SHLAA	
Justification The site is not considered available for residential use as the landowners expressed an interest to develop the site of retail and other uses.	
Delivery (next 5 years) 0 Delivery (6 to 10 years) 0 Delivery (11 to 15 years) 0	

16 August 2018 Page 310 of 1050

GENERAL INFORMATION

Site Ref SHLAA16343 Most Recent Source Call for Sites 2016 (CFDS15) Site Gross Area (ha) 0.56	FA	
Site Name Land south of 51 Rising Bridge Road, Rising Bridge	=	
Greenfield versus Brownfield Greenfield Designations None	E	
Site Location - Urban Area, Countryside or Green Belt Green Belt NOT adjoining the urban area		
Current Land Use Horse grazing-now vacant	D-02-01	
Characteristics of the site reducing the development area HSE Middle consultation zone (0.06ha)	2000	
Area available for development 0.5 Net Development Area (ha) 0.5 Density 30 dwellings per hectare Crown Cop	pyright. Licence no.: 100023294	
Yield calculated 15 Yield proposed by applicant 20 Current planning permission		
AVAILABILITY		
Land ownership multiple ownership		
Comments Private ownerships		
Intentions of landowner developer/landowner willing to deliver residential units in the short term (next 5 years)		
Comments All the landowners are willing to make the land available for residential development immediately (call for sites 2016)		
Legal constraints / ownership issues no legal or ownership constraints known		
Comments		
SUITABILITY		
Topography flat site or very gentle slope		
Comments Very gentle slope		
Vehicular access good access or adjacent to road		
Comments		
Distance to strategic road network within 1.5km (approximately 1 mile)		
Comments 1.2km via Rising Bridge Road		
Access by public transport no bus services within 400m (0.24 miles)		
Comments Nearest bus stop approximately 650m away from the site		
Access to primary school access within 500m (0.31 miles)		

16 August 2018 Page 311 of 1050

Comments Northern end of site within 500m of St John's Primary, Rising Bridge
Access to secondary school access within 5km (approximately 3 miles)
Comments Hollins Technology College, Baxenden is 2.8km and All Saints is 4km
Access to GP surgery access within 3km (1.8 miles)
Comments 1.8km to Dr Mannaen in Haslingden and 2km to Dr Wallworth in Baxenden
Access to a local centre or convenience shop access within 1.5km (approximately 1 mile)
Comments 1km to basic services in Rising Bridge; approximately 1.8km to Haslingden Town centre
Access to a park or play area access within 1.5km (approximately 1 mile)
Comments 700m to Worseley Park
Flood risk flood zone 1 or low surface water flood risk
Comments
Ecological value not located in or adjacent to a Biological Heritage Site, Local Geodiversity Site or Core Area or Stepping Stone areas
Comments Corridor to the north of the site
Recreational value no recreational value
Recreational value comme Public Right of Way immediately to the north of the site
Heritage assets site does not contain or adjoin a Listed Building and site is not within or adjoins a Conservation Area
Comments
Landscape value low landscape impact
Comments Adjacent to A56
Land contamination no known issues
Comments
Mineral sterilisation if entirely within or partly within a Mineral Safeguarding Area or surface coal area
Comments May require further site investigation
Land instability if no known issues and situated in a low risk development area
Comments
Proximity to dangerous structures within inner or middle HSE consultation zones
Comments A small portion of the site is within an HSE middle consultation zone.

16 August 2018 Page 312 of 1050

d neighbour site in residential or retail area
mments Between the A56 and ribbon housing development on the other side of Rising Bridge Road
nstraints due to utilities no known utilities infrastructure on site
mments
ACHIEVABILITY
ra costs of development if some extra costs required
nments The presence of the gas pipeline could require remedial action to be taken.
rket are medium value market area (£170/sqm)
nments Surrounded by bungalows so are likely to be the most appropriate type of development.
CONCLUSION
ilability summary Available now
ification Owner willing to bring forward for development
tability summary Suitable in medium to long term
The gas pipeline issue should be resolvable within the five year period. The lack of access to bus services if the site is brought forward particularly for retirement housing is a concern.
bility and achievability summary Achievable now
Should be viable and achievable
Deliverable in the next 5 years
Site is deliverable provided the issues can be dealt with

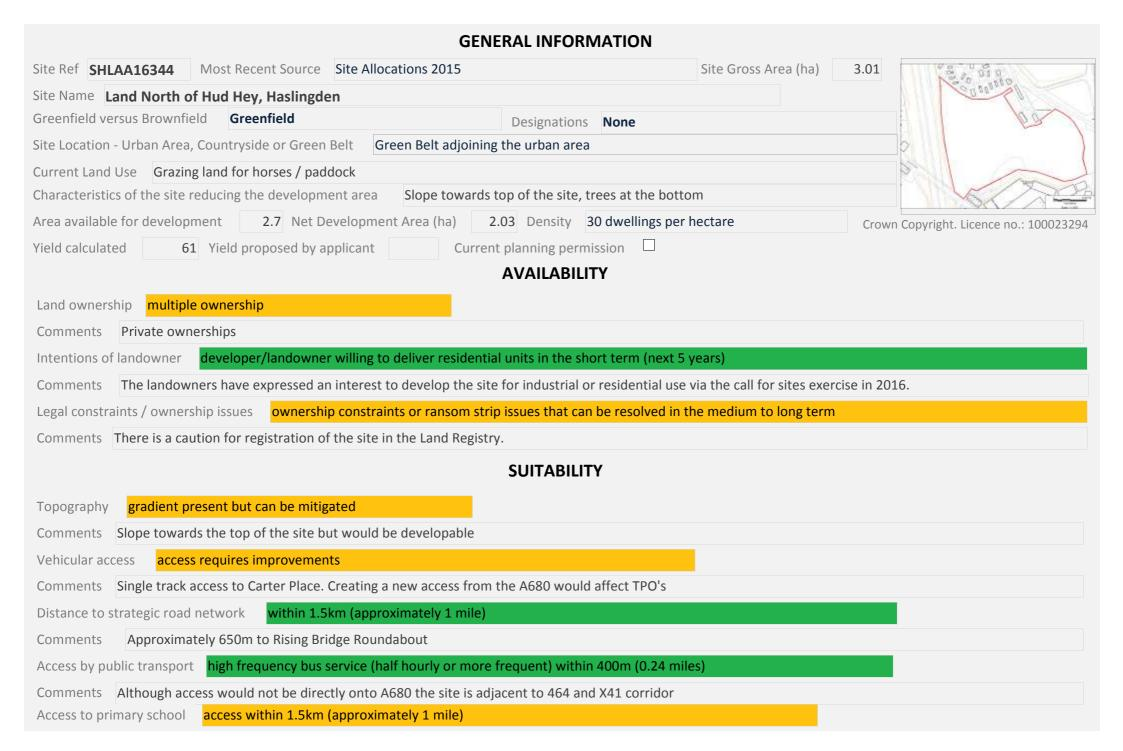
16 August 2018 Page 313 of 1050

0 Delivery (11 to 15 years)

0

Delivery (next 5 years)

20 Delivery (6 to 10 years)



16 August 2018 Page 314 of 1050

Comments 1.4km to St John's C of E, Rising Bridge
Access to secondary school access within 5km (approximately 3 miles)
Comments 3.25km to The Hollins Technical College, Haslingden; around 4km to All Saints
Access to GP surgery access within 3km (1.8 miles)
Comments 1.5km to Dr Mannaen in Haslingden
Access to a local centre or convenience shop access within 1.5km (approximately 1 mile)
Comments 1.5km to Haslingden Town Centre; 600m to Shell Petrol Station
Access to a park or play area access within 300m (0.18 miles)
Comments Worseley Park opposite the site entrance
Flood risk flood zone 1 or low surface water flood risk
Comments No known issues on site
Ecological value not located in or adjacent to a Biological Heritage Site, Local Geodiversity Site or Core Area or Stepping Stone areas
Comments
Recreational value no recreational value
Recreational value comme
Heritage assets site does not contain or adjoin a Listed Building and site is not within or adjoins a Conservation Area
Comments Nearest is within the heart of the Carter Hall Place development-these were once the grounds of an Historic House (now demolished)
Landscape value low landscape impact
Comments Settled Valley landscape
Land contamination no known issues
Comments
Mineral sterilisation if entirely within or partly within a Mineral Safeguarding Area or surface coal area
Comments May require further site investigation
Land instability if no known issues and situated in a low risk development area
Comments
Proximity to dangerous structures not within any HSE consultation zones
Comments

16 August 2018 Page 315 of 1050

Bad neighbour site in mixed-use area (employment and residential area)	
Comments Park homes immediately to the north of the land and stables, employment area to the south, A56 to the west	
Constraints due to utilities no known utilities infrastructure on site	
Comments Would need new infrastructure to be installed	
ACHIEVABILITY	
Extra costs of development no extra costs to what is normally required (e.g. planning conditions, affordable housing, planning obligations)	
Comments	
Market are medium value market area (£170/sqm)	
Comments Surrounded by a range of land-uses	
CONCLUSION	
Availability summary Available in medium to long term	
Justification There is a slight uncertainty about the land ownership but it has been put forward as available through the Call for Sites exercise.	
Suitability summary Suitable in medium to long term	
Justification There has been some interest in the land as a strategic employment site given proximity to an existing employment area and the A56. There are Park Homes to the north. Currently it is an attractive rolling parkland landscape and good design would be an issue as would suitable access.	
Viability and achievability summary Achievable in medium to long term	
Justification The development of the site would be viable and relatively easy to build. The relationship with the existing employment area would require consideration. Land ownership issues require resolution.	
Conclusion Developable in the medium to long term (within 6 to 10 years, or after 10 years)	
Justification Site could be suitable for a range of uses but would need careful design and consideration of the neighbouring uses.	
Delivery (next 5 years) 0 Delivery (6 to 10 years) 60 Delivery (11 to 15 years) 1	

16 August 2018 Page 316 of 1050

GENERAL INFORMATION

Site Ref SHLAA16345 Most Recent Source Call for Sites 2016 (CFDS06) Site Gross Area (ha) 1.97
Site Name No 6570, Roundhill Road, Haslingden
Greenfield versus Brownfield Greenfield Designations None
Site Location - Urban Area, Countryside or Green Belt Countryside NOT adjoining the urban area
Current Land Use Field
Characteristics of the site reducing the development area
Area available for development 1.97 Net Development Area (ha) 1.77 Density 30 dwellings per hectare Crown Copyright. Licence no.: 10002329
Yield calculated 53 Yield proposed by applicant Current planning permission
AVAILABILITY
Land ownership multiple ownership
Comments Private ownership
Intentions of landowner developer/landowner willing to deliver residential units in the short term (next 5 years)
Comments Both owners are willing to release the site for residential use within the next 5 years.
Legal constraints / ownership issues no legal or ownership constraints known
Comments
SUITABILITY
Topography gradient present but can be mitigated
Comments There is a slope on the site but would be capable of development
Vehicular access access is a major constraint and significant new infrastructure is required
Comments Access would need taking through other fields. Traffic on Roundhill Road is quite fast at this point
Distance to strategic road network within 1.5km (approximately 1 mile)
Comments 1.3km to Rising Bridge Roundabout via Roundhill Lane
Access by public transport no bus services within 400m (0.24 miles)
Comments Approx. 1km to nearest bus stop
Access to primary school access within 1.5km (approximately 1 mile)

16 August 2018 Page 317 of 1050

Comments St Johns C of E Primary at Rising Bridge approx. 700m
Access to secondary school access within 5km (approximately 3 miles)
Comments 3.2km to The Hollins Technology College; 4.2km to All Saints
Access to GP surgery access within 3km (1.8 miles)
Comments 2.3km to Dr Mannaen in Haslingden; 2.5km to Baxenden
Access to a local centre or convenience shop access within 1.5km (approximately 1 mile)
Comments Approx. 1.2km to Shell Shop in Rising Bridge
Access to a park or play area access within 1.5km (approximately 1 mile)
Comments Just under 1km to a Play area in Rising Bridge
Flood risk flood zone 1 or low surface water flood risk
Comments
Ecological value not located in or adjacent to a Biological Heritage Site, Local Geodiversity Site or Core Area or Stepping Stone areas
Comments A 250m-3km grassland corridor runs through the middle of the site and the site is 2 fields away from a BHS. A small area of woodland is covered by a TPO.
Recreational value no recreational value
Recreational value comme
Heritage assets site does not contain or adjoin a Listed Building and site is not within or adjoins a Conservation Area
Comments
Landscape value high landscape impact
Comments Within the centre of a moorland fringe landscape
Land contamination no known issues
Comments
Mineral sterilisation if entirely within or partly within a Mineral Safeguarding Area or surface coal area
Comments May require further site investigation
Land instability if no known issues and situated in a low risk development area
Comments
Proximity to dangerous structures not within any HSE consultation zones
Comments

16 August 2018 Page 318 of 1050

Bad neighbour site in residential or retail area	
Comments There is a restaurant in the former Farmers Glory Pub	
Constraints due to utilities no known utilities infrastructure on site	
Comments	
ACHIEVABILITY	
Extra costs of development if some extra costs required	
Comments Significant improvement to the access and dealing with the Quarry will be needed	
Market are medium value market area (£170/sqm)	
Comments Not specifically in a market area but the nearest is medium value	
CONCLUSION	
Availability summary Available now	
Justification Stated as available on Call for Sites submission	
Suitability summary Not suitable	
The site is in the countryside and relatively isolated. Roundhill Lane is a relatively windy unlit country road but forms the main link to the services present in Rising Bridge. There are currently no crossing facilities on Roundhill Road. There are no buses to link to services in Haslingden. Development in the open countryside would be obtrusive and difficult to screen.	
Viability and achievability summary Achievable in medium to long term	
Justification The site is likely to be viable but addressing the issues of contamination and access may take time	
Conclusion Not developable or not to be included in the SHLAA	
Justification The issues with isolation from settlements and it's elevated location plus potential access issues make this an unsuitable site for development.	
Delivery (next 5 years) 0 Delivery (6 to 10 years) 0 Delivery (11 to 15 years) 0	

16 August 2018 Page 319 of 1050

GENERAL INFORMATION	
Site Ref SHLAA16346 Most Recent Source Call for Sites 2016 (CFDS07) Site Gross Area (ha) 1.95	
Site Name No 8476, Roundhill Road, Haslingden	
Greenfield versus Brownfield Greenfield Designations None	
Site Location - Urban Area, Countryside or Green Belt Countryside NOT adjoining the urban area	
Current Land Use Field	
Characteristics of the site reducing the development area Public footpath through the site	
Area available for development 1.75 Net Development Area (ha) 1.57 Density 30 dwellings per hectare Crown Copyright. Licence no.: 100023294	
Yield calculated 47 Yield proposed by applicant Current planning permission	
AVAILABILITY	
Land ownership multiple ownership	
Comments Private ownership-2 owners	
Intentions of landowner developer/landowner willing to deliver residential units in the short term (next 5 years)	
Comments Both owners are willing to release the site for residential use within the next 5 years.	
Legal constraints / ownership issues no legal or ownership constraints known	
Comments	
SUITABILITY	
Topography gradient present but can be mitigated	
Comments Much of the site is relatively flat but there is a slope on other parts	
Vehicular access access is a major constraint and significant new infrastructure is required	
Comments No direct access into field from Roundhill Rd; Road is quite fast at this point	
Distance to strategic road network within 1.5km (approximately 1 mile)	
Comments 1.3km to Rising Bridge roundabout via Roundhill Lane	
Access by public transport no bus services within 400m (0.24 miles)	
Comments Nearest bus service approx. 1km	
Access to primary school access within 1.5km (approximately 1 mile)	

16 August 2018 Page 320 of 1050

Comments St Johns C of E Primary at Rising Bridge approx. 700m
Access to secondary school access within 5km (approximately 3 miles)
Comments 3.2km to The Hollins Technology College; 4.2km to All Saints
Access to GP surgery access within 3km (1.8 miles)
Comments 2.3km to Dr Mannaen in Haslingden; 2.5km to Baxenden
Access to a local centre or convenience shop access within 1.5km (approximately 1 mile)
Comments Approx. 1.2km to Shell Shop in Rising Bridge
Access to a park or play area access within 1.5km (approximately 1 mile)
Comments Just under 1km to a Play area in Rising Bridge
Flood risk flood zone 1 or low surface water flood risk
Comments
Ecological value not located in or adjacent to a Biological Heritage Site, Local Geodiversity Site or Core Area or Stepping Stone areas
Comments A part of the site is within a 250m-3km grassland corridor and is less than 500m from a BHS
Recreational value presence of Public Rights Of Way or informal use
Recreational value comme PROW runs through the field
Heritage assets site does not contain or adjoin a Listed Building and site is not within or adjoins a Conservation Area
Comments
Landscape value high landscape impact
Comments Moorland fringe location isolated from settlements
Land contamination no known issues no known issues
Comments
Mineral sterilisation if entirely within or partly within a Mineral Safeguarding Area or surface coal area
Comments May require further site investigation
Land instability if no known issues and situated in a low risk development area
Comments
Proximity to dangerous structures not within any HSE consultation zones
Comments

16 August 2018 Page 321 of 1050

Bad neighbour site in residential or retail area	
Comments Is close to The Glory restaurant	
Constraints due to utilities presence of utilities infrastructure on site that can affect development	
Comments Electricity pole in centre of site and on boundary	
ACHIEVABILITY	
Extra costs of development if some extra costs required	
Comments Establishing an access and dealing with the overhead power cables	
Market are medium value market area (£170/sqm)	
Comments Not in a defined area but this is nearest area	
CONCLUSION	
Availability summary Available now	
Justification Both owners have indicated the availability of the site	
Suitability summary Not suitable	
The site is in the countryside and relatively isolated. Roundhill Lane, which is the main link to Rising Bridge, is a relatively winding unlit country road but forms the main link to the services present in Rising Bridge. There are currently no crossing facilities on Roundhill Road. There are no buses to link to services in Haslingden. Development in the open countryside would be obtrusive and difficult to screen.	
Viability and achievability summary Achievable in medium to long term	
Justification Creation of a new access and addressing the overhead lines could take time. The site is likely to be viable.	
Conclusion Not developable or not to be included in the SHLAA	
Justification The issues with isolation from settlements and it's elevated location plus potential access/utility issues make this an unsuitable site for development.	
Delivery (next 5 years) 0 Delivery (6 to 10 years) 0 Delivery (11 to 15 years) 0	

16 August 2018 Page 322 of 1050

GENERAL INFORMATION

Site Ref SHLAA16347 Most Recent Source SHLAA 2010	Site Gross Area (ha)	1.3
Site Name Roundhill road/Rising Bridge Road, Rising Bridge		F-m \ 1
Greenfield versus Brownfield Brownfield Designations	None	30
Site Location - Urban Area, Countryside or Green Belt Green Belt NOT adjoining the urban are	ea	
Current Land Use Grassland-previously railway cutting		8 97
Characteristics of the site reducing the development area consultation zone (0.59ha)	nd one stable building (0.15ha), HSE Mido	dle ba 8
Area available for development 0.56 Net Development Area (ha) 0.5 Density 30 o	dwellings per hectare	Crown Copyright. Licence no.: 10002329
Yield calculated 15 Yield proposed by applicant 24 Current planning permiss	ion \square	
AVAILABILITY	,	
Land ownership single ownership		
Comments Private ownership.		
Intentions of landowner developer/landowner willing to deliver residential units in the short	term (next 5 years)	
Comments The landowner / developer expressed an interest to develop the site for 24 house	es during the call for sites 2008.	
Legal constraints / ownership issues no legal or ownership constraints known		
Comments		
SUITABILITY		
Topography flat site or very gentle slope		
Comments Graded former railway embankment		
Vehicular access good access or adjacent to road		
Comments Rising Bridge Road immediately adjacent		
Distance to strategic road network within 1.5km (approximately 1 mile)		
Comments Rising Bridge roundabout 650m at closest point		
Access by public transport high frequency bus service (half hourly or more frequent) within 40	00m (0.24 miles)	
Comments 464 and X41 within 400m of the site		
Access to primary school access within 500m (0.31 miles)		

16 August 2018 Page 323 of 1050

Comments Immediately adjacent to St John's C of E Primary
Access to secondary school access within 5km (approximately 3 miles)
Comments 2.3km to Hollins Technology College, Baxenden
Access to GP surgery access within 3km (1.8 miles)
Comments 1.9km to Dr Wallworth, Baxenden
Access to a local centre or convenience shop access within 1.5km (approximately 1 mile)
Comments Marginally over 500m to Shell Shop
Access to a park or play area access within 300m (0.18 miles)
Comments 300m to play area on Northfield Road
Flood risk flood zone 1 or low surface water flood risk
Comments
Ecological value not located in or adjacent to a Biological Heritage Site, Local Geodiversity Site or Core Area or Stepping Stone areas
Comments 250m-3km grassland corridor runs through part of the site
Recreational value no recreational value
Recreational value comme
Heritage assets site does not contain or adjoin a Listed Building and site is not within or adjoins a Conservation Area
Comments
Landscape value low landscape impact
Comments
Land contamination no known issues
Comments
Mineral sterilisation if entirely within or partly within a Mineral Safeguarding Area or surface coal area
Comments May require further site investigation
Land instability if no known issues and situated in a low risk development area
Comments
Proximity to dangerous structures within inner or middle HSE consultation zones

16 August 2018 Page 324 of 1050

Comments	High pressure gas pipeline intersects the site within its southern section. A third of the site is within the HSE Middle consultation zone and about a quarter of the site is within the HSE Inner consultation zone.
Bad neighbo	our site in residential or retail area
Comments	Village character-adjacent to school, housing and A56
Constraints	due to utilities presence of utilities infrastructure on site that can affect development
Comments	High pressure gas pipeline intersects the site in its southern section
	ACHIEVABILITY
Extra costs o	f development no extra costs to what is normally required (e.g. planning conditions, affordable housing, planning obligations)
Comments	May need consideration of ground conditions
Market are	medium value market area (£170/sqm)
Comments	
	CONCLUSION
Availability s	ummary Available now
lustification	Erection of stables and tack room approved in 2004 (2004/469) and permission for ménage approved in 2009 (but not built). Landowner has previously indicated availability for development.
Suitability su	ımmary Suitable now
Justification	Good access to services and schools in Rising Bridge and Baxenden and close to existing residential development. Parking around school can be an issue. Close to A56-good for accessibility but some traffic noise. It is a long narrow site so would be ribbon development along road frontage. Almost half of the site is within an HSE middle consultation zone. This area has been excluded from the development area an consultation with HSE is required prior to development.
Viability and	achievability summary Achievable now
Justification	Development is within a medium value area but should be relatively simple to accomplish. Care would be needed in the design of the area near the school.
Conclusion	Deliverable in the next 5 years
lustification	This would physically be a relatively easy site to develop though attention would need to be paid to design.
Delivery (ne	xt 5 years) 24 Delivery (6 to 10 years) 0 Delivery (11 to 15 years) 0

16 August 2018 Page 325 of 1050

GENERAL INFORMATION
Site Ref SHLAA16348 Most Recent Source SHLAA 2010 Site Gross Area (ha) 0.57
Site Name Baxenden Chemicals Ltd, Roundhill Lane, Rising Bridge
Greenfield versus Brownfield Greenfield Designations None
Site Location - Urban Area, Countryside or Green Belt Green Belt adjoining the urban area
Current Land Use Woodland and grassland
Characteristics of the site reducing the development area Woodland
Area available for development 0.25 Net Development Area (ha) 0.25 Density 30 dwellings per hectare Crown Copyright. Licence no.: 1000232
Yield calculated 7 Yield proposed by applicant Current planning permission
AVAILABILITY
Land ownership single ownership
Comments Private ownership
Intentions of landowner intentions unknown or not willing to release the site
Comments The landowner wants to develop the site for employment use.
Legal constraints / ownership issues no legal or ownership constraints known
Comments
SUITABILITY
Topography flat site or very gentle slope
Comments Very little slope on site
Vehicular access good access or adjacent to road
Comments Immediately adjacent Roundhill Road
Distance to strategic road network within 1.5km (approximately 1 mile)
Comments 580m to Rising Bridge Roundabout
Access by public transport high frequency bus service (half hourly or more frequent) within 400m (0.24 miles)
Comments Close proximity to 464 and X41 along Blackburn Road
Access to primary school access within 500m (0.31 miles)

16 August 2018 Page 326 of 1050

Comments Opposite St Johns Primary, Rising Bridge	
Access to secondary school access within 5km (approximately 3 miles)	
Comments Hollins Technical College, Baxenden 2.3km	
Access to GP surgery access within 3km (1.8 miles)	
Comments 1.7km to Dr Wallworth, Baxenden	
Access to a local centre or convenience shop access within 500m (0.31 miles)	
Comments Within 500m of Post Office and Shell shop	
Access to a park or play area access within 300m (0.18 miles)	
Comments Northfield Road Play area	
Flood risk flood zone 1 or low surface water flood risk	
Comments	
Ecological value not located in or adjacent to a Biological Heritage Site, Local Geodiversity Site or Core Area or Stepping Stone areas	
Comments In grassland > 5km corridor	
Recreational value no recreational value	
Recreational value comme	
Heritage assets site does not contain or adjoin a Listed Building and site is not within or adjoins a Conservation Area	
Comments	
Landscape value low landscape impact	
Comments Settled Valleys	
Land contamination no known issues	
Comments	
Mineral sterilisation not within a Mineral Safeguarding Area or surface coal area	
Comments	
Land instability if no known issues and situated in a low risk development area	
Comments	
Proximity to dangerous structures not within any HSE consultation zones	
Comments The main factory is within an HSE consultation zone but this is not immediately adjacent to this site	

16 August 2018 Page 327 of 1050

Bad neighbour site in mixed-use area (employment and residential area)
Comments Entrance area to Chemical factory and opposite school
Constraints due to utilities no known utilities infrastructure on site
Comments
ACHIEVABILITY
Extra costs of development if some extra costs required
Comments Development of the site would be restricted by the trees on the site and main road to chemical site
Market are medium value market area (£170/sqm)
Comments
CONCLUSION
Availability summary Not available
Justification The landowner is willing to keep the site for business expansion. Therefore the site is not available for housing development but would be better suited for an employment use.
Suitability summary Suitable in medium to long term
Justification Development of the site would be problematic because of it being adjacent the main entrance road to the Chemical factory. It would also require the removal of a substantial number of trees
Viability and achievability summary Achievable in medium to long term
Justification Development of the site is technically feasible and is in a popular residential area
Conclusion Not developable or not to be included in the SHLAA
Justification The site is not available for a housing development as the landowner is wishing to use the site for business expansion and would like the site to be allocated for
employment use (email received 30.11.2016)

16 August 2018 Page 328 of 1050

GENERAL INFORMATION

Site Ref SHLAA16349 Most Recent Source Officer suggestion Site Gross Area	ea (ha) 2.98
Site Name Hollin Gate Farm, Rising Bridge	- 5 ·
Greenfield versus Brownfield Greenfield Designations None	0 55- 63
Site Location - Urban Area, Countryside or Green Belt Green Belt adjoining the urban area	
Current Land Use Fields	
Characteristics of the site reducing the development area Should be developable with remediation; HSE Middle consultation	tion zone (0.59ha)
Area available for development 2.39 Net Development Area (ha) 1.79 Density 30 dwellings per hectare	Crown Copyright. Licence no.: 1000232
Yield calculated 54 Yield proposed by applicant Current planning permission	
AVAILABILITY	
Land ownership single ownership	
Comments Private ownership.	
Intentions of landowner intentions unknown or not willing to release the site	
Comments Landowner phoned for more information. Intentions are unknown.	
Legal constraints / ownership issues no legal or ownership constraints known	
Comments	
SUITABILITY	
Topography flat site or very gentle slope	
Comments Gently rolling	
Vehicular access good access or adjacent to road	
Comments	
Distance to strategic road network within 1.5km (approximately 1 mile)	
Comments Almost immediately adjacent to Rising Bridge A56 roundabout	
Access by public transport high frequency bus service (half hourly or more frequent) within 400m (0.24 miles)	
Comments X41 and 464 bus corridor immediately adjacent to the site	
Access to primary school access within 500m (0.31 miles)	

16 August 2018 Page 329 of 1050

Comments Immediately adjacent to St John's Primary-500m walk around via road
Access to secondary school access within 5km (approximately 3 miles)
Comments 2.45km to The Hollins Technology College
Access to GP surgery access within 3km (1.8 miles)
Comments 1.95km to Hollins Technology College
Access to a local centre or convenience shop access within 500m (0.31 miles)
Comments 120 metres to Shell Shop
Access to a park or play area access within 1.5km (approximately 1 mile)
Comments 400m to Northfield Rd play area
Flood risk flood zone 1 or low surface water flood risk
Comments Area of surface water flooding in north west and southern corner of the site
Ecological value not located in or adjacent to a Biological Heritage Site, Local Geodiversity Site or Core Area or Stepping Stone areas
Comments In 250m-3km grassland corridor
Recreational value no recreational value
Recreational value comme
Heritage assets site contains or adjoins a Listed Building
Comments Adjoins St John the Evangelist Church
Landscape value low landscape impact
Comments Settled Valleys
Land contamination potential contamination issues or known issues but capable of remediation
Comments Issues concerning gravel extraction and landfill gas from peat extracted from former railway cutting
Mineral sterilisation if entirely within or partly within a Mineral Safeguarding Area or surface coal area
Comments May require further site investigation
Land instability if no known issues and situated in a low risk development area
Comments
Proximity to dangerous structures within inner or middle HSE consultation zones
Comments High pressure gas pipeline along the southern boundary of the site. About a third of the site within the HSE middle consultation zone.

16 August 2018 Page 330 of 1050

Bad neighbour site in mixed-use area (employment and residential area)
Comments Mixed land use with a rural character-A56 to the south and Rising Bridge Business Park to the north
Constraints due to utilities no known utilities infrastructure on site
Comments
ACHIEVABILITY
Extra costs of development if some extra costs required
Comments Extra costs would be involved in remediating ground contamination on parts of the site.
There would be some costs and design issues around surface water flooding
Market are medium value market area (£170/sqm)
Comments May be impacted by the nature of the surrounding uses
CONCLUSION
Availability summary Available in medium to long term
Justification Unclear as to landowners intentions.
Suitability summary Suitable in medium to long term
Mitigation would be required to the land and flooding issues. There would also probably be a need to improve the site entrance to the satisfaction of Highways England. The nature of the surrounding uses and the setting of the listed building would require consideration. A high pressure gas pipeline goes along the southern boundary of the site and a section of the site is within the inner and middle HSE consultation zone (this area has beene xcluded from the area available for development). The site can be suitable for development subject to consultation with HSE.
Viability and achievability summary Achievable in medium to long term
Justification Contaminated land, transport and flood risk assessments are likely to delay implementation of any scheme
Conclusion Developable in the medium to long term (within 6 to 10 years, or after 10 years)
Justification A Scheme is capable of development but would require considerable investigative and design work first. Various constrainst on the site, especially the gas pipeline
Delivery (next 5 years) 0 Delivery (6 to 10 years) 0 Delivery (11 to 15 years) 54

16 August 2018 Page 331 of 1050



16 August 2018 Page 332 of 1050

Comments 485m to St Johns Primary
Access to secondary school access within 5km (approximately 3 miles)
Comments Hollins Technical School 2.3km
Access to GP surgery access within 3km (1.8 miles)
Comments Dr Wallworth, Baxenden 1.8km
Access to a local centre or convenience shop access within 500m (0.31 miles)
Comments Shell shop-500m
Access to a park or play area access within 300m (0.18 miles)
Comments Northfield Road within 160m
Flood risk flood zone 1 or low surface water flood risk
Comments Small part of the site suffers from surface water flood risk
Ecological value not located in or adjacent to a Biological Heritage Site, Local Geodiversity Site or Core Area or Stepping Stone areas
Comments
Recreational value no recreational value
Recreational value comme
Heritage assets site does not contain or adjoin a Listed Building and site is not within or adjoins a Conservation Area
Comments
Landscape value low landscape impact
Comments Settled Valleys
Land contamination no known issues
Comments
Mineral sterilisation not within a Mineral Safeguarding Area or surface coal area
Comments
Land instability if no known issues and situated in a low risk development area
Comments
Proximity to dangerous structures within inner or middle HSE consultation zones
Comments The allotment gardens and a small portion of the site are within the HSE middle consultation zone.

16 August 2018 Page 333 of 1050

Bad neighbour site in residential or retail area
Comments
Constraints due to utilities no known utilities infrastructure on site
Comments
ACHIEVABILITY
Extra costs of development no extra costs to what is normally required (e.g. planning conditions, affordable housing, planning obligations)
Comments Retention or replacement of allotments will need addressing
Market are medium value market area (£170/sqm)
Comments Site on edge of settlement and affected by noise from traffic on A56 embankment
CONCLUSION
Availability summary Available now
Justification Only issue requiring addressing is the allotments.
Suitability summary Suitable now
The allotments should be retained as part of the development (or a replacement site found elsewhere) and a tree survey undertaken to determine which trees should be retained. The HSE should be consulted prior to development as half of the site is within the HSE middle consultation zone. The allotment gardens and the HSE middle consultation zone have been excluded form the area available for development, reducing the potential dwellings on site to 7. The site is considered to be suitable now, subject to approval by the HSE.
Viability and achievability summary Achievable now
Justification It is considered that the necessary mitigation could be achieved within the short term.
Conclusion Deliverable in the next 5 years
Justification Part of the site is available now and suitable for a residential scheme. The development is considered viable and achievable in the short term.
Delivery (next 5 years) 7 Delivery (6 to 10 years) 0 Delivery (11 to 15 years) 0

16 August 2018 Page 334 of 1050

GENERAL INFORMATION

Site Ref SHLAA16351 Most Recent Source SHLAA 2015 Site Gross Area (ha) 0.77
Site Name Hazel Street, Rising Bridge
Greenfield versus Brownfield Greenfield Designations None
Site Location - Urban Area, Countryside or Green Belt Urban Boundary
Current Land Use Shrubs and trees
Characteristics of the site reducing the development area Site covered by trees protected by TPO
Area available for development 0.08 Net Development Area (ha) 0.08 Density 30 dwellings per hectare Crown Copyright. Licence no.: 100023294
Yield calculated 2 Yield proposed by applicant Current planning permission
AVAILABILITY
Land ownership multiple ownership
Comments Private ownership. 3 land titles covering the site
Intentions of landowner developer/landowner willing to deliver residential units in the short term (next 5 years)
Comments A planning application for the erection of 8 dwellings was submitted and then withdrawn (2015/0206)
Legal constraints / ownership issues no legal or ownership constraints known
Comments
SUITABILITY
Topography gradient present but can be mitigated
Comments
Vehicular access access requires improvements
Comments Steep access off Hazel street (narrow and double parked). Investigate potential to create a new access to the western edge of the site off Blackburn Road
Distance to strategic road network within 1.5km (approximately 1 mile)
Comments 0.66km
Access by public transport high frequency bus service (half hourly or more frequent) within 400m (0.24 miles)
Comments Less than 40m to bus stop on Blackburn Road with access to X41 and 464
Access to primary school access within 500m (0.31 miles)

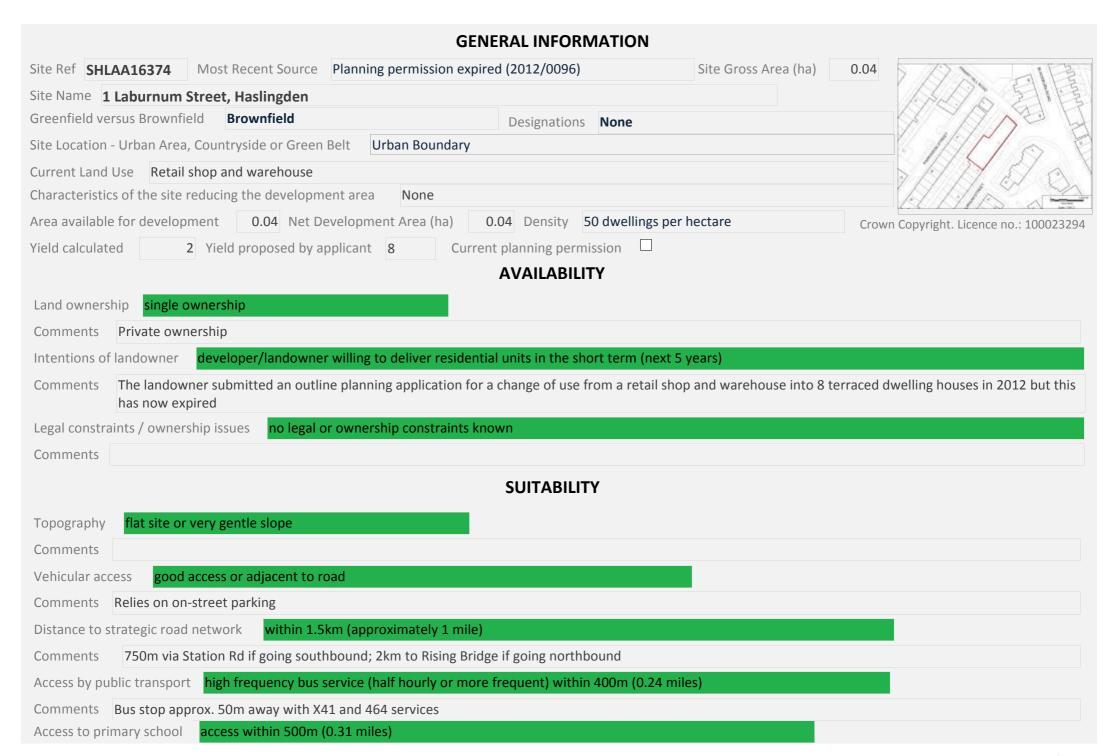
16 August 2018 Page 335 of 1050

Comments St Johns - 0.44km
Access to secondary school access within 5km (approximately 3 miles)
Comments The Hollins - 1.87km
Access to GP surgery access within 3km (1.8 miles)
Comments Dr R A Wallworth - BB5 2PZ - 1.6km
Access to a local centre or convenience shop access within 500m (0.31 miles)
Comments 220m to Post office on Blackburn Road. Haslingden - approx. 3+km
Access to a park or play area access within 1.5km (approximately 1 mile)
Comments Rising Bridge play areas - 365m
Flood risk flood zone 1 or low surface water flood risk
Comments
Ecological value located in a Biological Heritage Site, Local Geodiversity Site or Core Area or Stepping Stone areas
Comments Emergency TPO served on whole site. Grassland stepping stone habitat.
Recreational value no recreational value
Recreational value comme
Heritage assets site does not contain or adjoin a Listed Building and site is not within or adjoins a Conservation Area
Comments
Landscape value high landscape impact
Comments Moorland Fringes / Upland Pastures landscape character
Land contamination no known issues
Comments
Mineral sterilisation if entirely within or partly within a Mineral Safeguarding Area or surface coal area
Comments May require further site investigation
Land instability if no known issues and situated in a low risk development area
Comments
Proximity to dangerous structures not within any HSE consultation zones
Comments Site adjacent to the outer HSE consultation zone (on the other side of the road)

16 August 2018 Page 336 of 1050

Bad neighbour site in mixed-use area (employment and residential area)
Comments Employment area to the south . Baxenden Chemicals Ltd being a major hazard installation
Constraints due to utilities no known utilities infrastructure on site
Comments
ACHIEVABILITY
Extra costs of development if some extra costs required
Comments Improvement to the access. Landscape mitigation
Market are medium value market area (£170/sqm)
Comments
CONCLUSION
Availability summary Available now
The land is in multiple ownership however an outline planning application was submitted in 2015 evidencing an interest to develop the site for 8 dwellings (ref 2015/0206).
Suitability summary Not suitable
The net development area is too small to deliver 5 or more dwellings since all of the trees on the site are protected by a TPO. If the TPO is revoked then the site can become suitable for development.
Viability and achievability summary Not achievable
Justification The site is considered to be viable. However, the site is not achievable due to the area protected by TPO.
Conclusion Not developable or not to be included in the SHLAA
Justification Although the site is available, it is not considered to be suitable for housing development nor achievable.
Delivery (next 5 years) 0 Delivery (6 to 10 years) 0 Delivery (11 to 15 years) 0

16 August 2018 Page 337 of 1050



16 August 2018 Page 338 of 1050

Comments 215m to Haslingden St James Church of England Primary School
Access to secondary school access within 5km (approximately 3 miles)
Comments 2180m to All Saints RC Language College
Access to GP surgery access within 1km (0.6 miles)
Comments 430m to nearest GP
Access to a local centre or convenience shop access within 500m (0.31 miles)
Comments Close to Haslingden Town Centre
Access to a park or play area access within 300m (0.18 miles)
Comments 50m to nearest play area
Flood risk flood zone 1 or low surface water flood risk
Comments No risk identified
Ecological value not located in or adjacent to a Biological Heritage Site, Local Geodiversity Site or Core Area or Stepping Stone areas
Comments
Recreational value no recreational value
Recreational value comme
Heritage assets site does not contain or adjoin a Listed Building and site is not within or adjoins a Conservation Area
Comments
Landscape value low landscape impact
Comments Suburban
Land contamination no known issues
Comments
Mineral sterilisation not within a Mineral Safeguarding Area or surface coal area
Comments
Land instability if no known issues and situated in a low risk development area
Comments
Proximity to dangerous structures not within any HSE consultation zones

16 August 2018 Page 339 of 1050

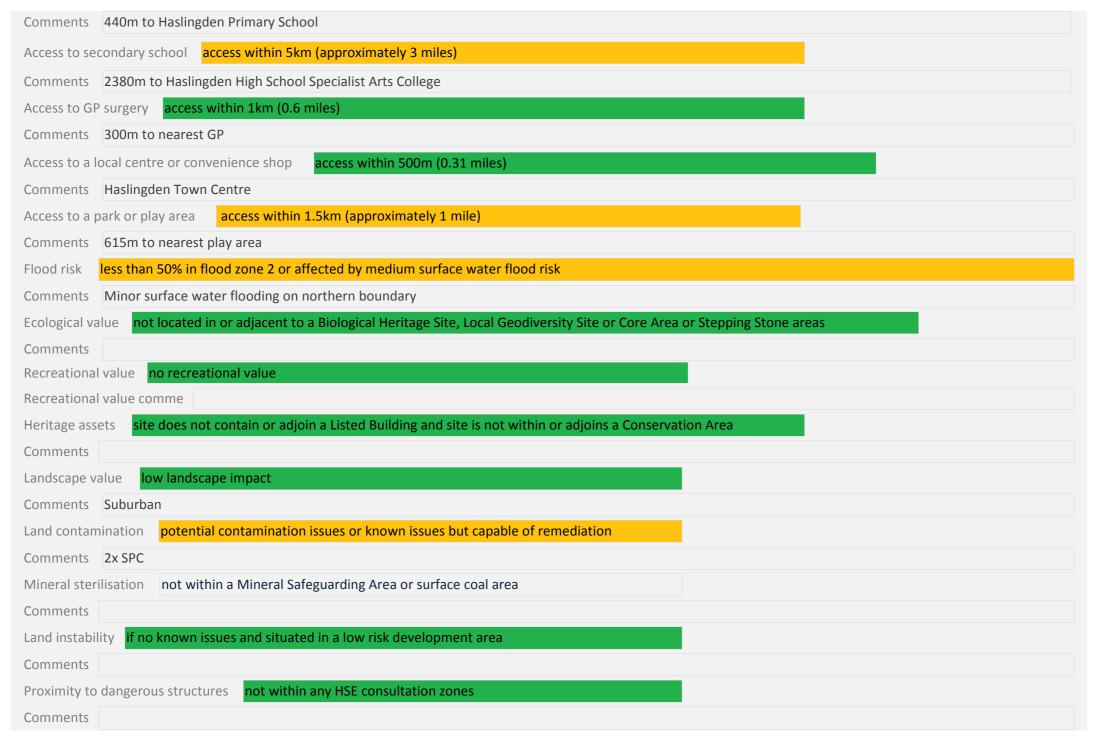
Comments		
Bad neighbour site in residential or retail area		
Comments primarily residential/retail with occasional small industry		
Constraints due to utilities no known utilities infrastructure on site		
Comments		
ACHIEVABILITY		
Extra costs of development no extra costs to what is normally required (e.g. planning conditions, affordable housing, planning obligations)		
Comments		
Market are medium value market area (£170/sqm)		
Comments Terraced area close to the main road		
CONCLUSION		
Availability summary Available now		
Justification Expired outline planning permission for change of use to 8 dwellings so principle of development has been established but needs a fresh application		
Suitability summary Suitable now		
Justification This is primarily a residential area that is close to services so is suitable for residential development		
This is primarily a residential area that is close to services so is saltable for residential development		
Viability and achievability summary Achievable now		
Viability and achievability summary Achievable now Justification It is achievable within a medium market area but questions must exist as to why the existing consent was not built out and why a re-submission has not been		
Viability and achievability summary Achievable now Justification It is achievable within a medium market area but questions must exist as to why the existing consent was not built out and why a re-submission has not been made		

16 August 2018 Page 340 of 1050

GENERAL INFORMATION

Site Ref SHLAA16388 Most Recent Source SHLAA 2010 Site Gross Area (ha) 0.29
Site Name Land adjacent 53 Grane Road, Haslingden
Greenfield versus Brownfield Greenfield Designations None
Site Location - Urban Area, Countryside or Green Belt Urban Boundary
Current Land Use Open space with lots of trees and car park area
Characteristics of the site reducing the development area
Area available for development 0.15 Net Development Area (ha) 0.15 Density 30 dwellings per hectare Crown Copyright. Licence no.: 100023294
Yield calculated 5 Yield proposed by applicant Current planning permission
AVAILABILITY
Land ownership single ownership
Comments Public ownership (Rossendale Borough Council)
Intentions of landowner developer/landowner willing to deliver residential units in the short term (next 5 years)
Comments The landowner is willing to release the site for development.
Legal constraints / ownership issues no legal or ownership constraints known
Comments
SUITABILITY
Topography gradient present but can be mitigated
Comments
Vehicular access good access or adjacent to road
Comments
Distance to strategic road network within 1.5km (approximately 1 mile)
Comments Grane Road junction with A56 -600m
Access by public transport high frequency bus service (half hourly or more frequent) within 400m (0.24 miles)
Comments Both 11 and 481 are within 150m of site, the latter being half hourly or more frequent
Access to primary school access within 500m (0.31 miles)

16 August 2018 Page 341 of 1050



16 August 2018 Page 342 of 1050

Bad neighbou	site in residential or retail area
Comments	
Constraints d	ue to utilities no known utilities infrastructure on site
Comments	
	ACHIEVABILITY
Extra costs of	development no extra costs to what is normally required (e.g. planning conditions, affordable housing, planning obligations)
Comments N	Io significant costs but need to take trees into account
Market are r	medium value market area (£170/sqm)
Comments E	stablished residential area
	CONCLUSION
Availability su	mmary Available now
Justification	Land is shown as available for development.
Suitability sun	nmary Suitable now
Justification	Within a residential location that is close to the town centre and related services.
Viability and a	chievability summary Achievable now
Justification	Subject to agreement on an access and appropriate design the site should be achievable in the short term.
Conclusion I	Deliverable in the next 5 years
Justification	Site is capable of being brought forward expeditiously.

16 August 2018 Page 343 of 1050

O Delivery (11 to 15 years)

Delivery (next 5 years)

5 Delivery (6 to 10 years)

GENERAL INFORMATION
Site Ref SHLAA16391 Most Recent Source Call for Sites 2016 (CFDS91) Site Gross Area (ha) 0.63
Site Name Land / field adjacent to Blackburn Road, Haslingden
Greenfield versus Brownfield Greenfield Designations None
Site Location - Urban Area, Countryside or Green Belt Green Belt adjoining the urban area
Current Land Use Field
Characteristics of the site reducing the development area Virtually all the site is within Flood Zone 2 or 3
Area available for development 0.3 Net Development Area (ha) 0.3 Density 30 dwellings per hectare Crown Copyright. Licence no.: 100023294
Yield calculated 9 Yield proposed by applicant Current planning permission
AVAILABILITY
Land ownership multiple ownership
Comments private ownerships
Intentions of landowner developer/landowner willing to deliver residential units in the short term (next 5 years)
All the landowners have expressed an interest to develop the site for residential use (especially affordable housing) in the short term during the call for sites 2016.
Legal constraints / ownership issues no legal or ownership constraints known
Comments
SUITABILITY
Topography flat site or very gentle slope
Comments Flat, low lying site
Vehicular access good access or adjacent to road
Comments Road access can be created
Distance to strategic road network within 1.5km (approximately 1 mile)
Comments 550m to Rising Bridge roundabout
Access by public transport high frequency bus service (half hourly or more frequent) within 400m (0.24 miles)
Comments Adjacent to main bus route use by X41 and 464
Access to primary school access within 1.5km (approximately 1 mile)

16 August 2018 Page 344 of 1050

Comments 1240m to Haslingden St James Church of England Primary School
Access to secondary school access within 5km (approximately 3 miles)
Comments 3150m to Hollins Technology College, Baxenden
Access to GP surgery access within 3km (1.8 miles)
Comments 1655m to nearest GP
Access to a local centre or convenience shop access within 1.5km (approximately 1 mile)
Comments 680m to Baxenden Shell Garage; 1.4km to Haslingden Town Centre
Access to a park or play area access within 300m (0.18 miles)
Comments Adjacent
Flood risk more than 50% in flood zone 2 or affected by medium surface water flood risk, or more than 10% in flood zone 3 or affected by high surface water flood risk
Comments Significant flood risk issues because of flooding from Swinnel Brook. Nearly half the site is Flood Zone 3 and 90% overall in Flood Zone 2 or 3
Ecological value not located in or adjacent to a Biological Heritage Site, Local Geodiversity Site or Core Area or Stepping Stone areas
Comments
Recreational value no recreational value
Recreational value comme Immediately adjacent to Worsley Park
Heritage assets site does not contain or adjoin a Listed Building and site is not within or adjoins a Conservation Area
Comments
Landscape value low landscape impact
Comments Industrial Age
Land contamination no known issues
Comments Land has been filled with hardcore from Haslingden bypass
Mineral sterilisation if entirely within or partly within a Mineral Safeguarding Area or surface coal area
Comments May require further site investigation
Land instability if no known issues and situated in a low risk development area
Comments
Proximity to dangerous structures not within any HSE consultation zones

16 August 2018 Page 345 of 1050

Comments		
Bad neighbour site in residential or retail area		
Comments In agricultural area next to a park		
Constraints due to utilities presence of utilities infrastructure on site that can affect development		
Comments UU Wastewater pipe affects part of the south west corner of the site		
ACHIEVABILITY		
Extra costs of development if significant extra costs required		
Comments Significant extra costs because of Flood Risk		
Market are medium value market area (£170/sqm)		
Comments Attractive with good access to A56		
CONCLUSION		
Availability summary Available now		
Justification Both landowners are supportive of the site being developed		
Suitability summary Suitable in medium to long term		
Justification The site is in a reasonably sustainable location for development and is adjacent to Acre		
Viability and achievability summary Not achievable		
Justification While the site is in a suitable location the costs of development are considered to be substantial because of Flood Risk		
Conclusion Not developable or not to be included in the SHLAA		
Justification Flood Risk issues are likely to be very challenging to resolve plus there are likely to be issues with establishing firm foundations because of previous tipping		
Delivery (next 5 years) 0 Delivery (6 to 10 years) 0 Delivery (11 to 15 years) 0		

16 August 2018 Page 346 of 1050

GENERAL INFORMATION

Site Ref SHLAA18430 Most Recent Source Landowner proposal May 2018 Site Gross Area (ha)	1.42
Site Name Albert Mill and Britannia Mill, Haslingden	D'alla
Greenfield versus Brownfield Brownfield Designations None	
Site Location - Urban Area, Countryside or Green Belt Urban Boundary	
Current Land Use Employment use	
Characteristics of the site reducing the development area Flood zone 3 (0.47ha), Mill Leat and culverted area (0.04ha)	E 7011103
Area available for development 0.91 Net Development Area (ha) 0.82 Density 50 dwellings per hectare	Crown Copyright. Licence no.: 100023294
Yield calculated 41 Yield proposed by applicant Current planning permission	
AVAILABILITY	
Land ownership single ownership	
Comments Private ownership	
Intentions of landowner developer/landowner willing to deliver residential units in the short term (next 5 years)	
Comments Landowners have expressed an interest to change the use of the site to residential	
Legal constraints / ownership issues no legal or ownership constraints known	
Comments	
SUITABILITY	
Topography flat site or very gentle slope	
Comments	
Vehicular access good access or adjacent to road	
Comments Good access off Vale Street. Access on Mill Street is narrow and consist in cobbles	
Distance to strategic road network within 1.5km (approximately 1 mile)	
Comments 170m from south of the site to A56 sounthbound	
Access by public transport high frequency bus service (half hourly or more frequent) within 400m (0.24 miles)	
Comments Within 300m to bus stop on Blackburn Road with access to quality bus routes (464 and X41)	
Access to primary school access within 1.5km (approximately 1 mile)	

16 August 2018 Page 347 of 1050

Comments Within 700m to Haslingden St James CoE Primary School
Access to secondary school access within 5km (approximately 3 miles)
Comments Within 3.7km to Haslingden High School
Access to GP surgery access within 3km (1.8 miles)
Comments Within 1.4km to Haslingden Health Centre
Access to a local centre or convenience shop access within 1.5km (approximately 1 mile)
Comments 800m to Co-operative store on John Street
Access to a park or play area access within 1.5km (approximately 1 mile)
Comments Within 600m to Worsley Park
Flood risk more than 50% in flood zone 2 or affected by medium surface water flood risk, or more than 10% in flood zone 3 or affected by high surface water flood risk
Comments Britannia Mill is within flood zone 3 and has been excluded form the developable area. Mill Street is within flood zone 2. Small area at high risk of surface water flooding to the south of Albert Mill.
Ecological value not located in or adjacent to a Biological Heritage Site, Local Geodiversity Site or Core Area or Stepping Stone areas
Comments
Recreational value no recreational value
Recreational value comme
Heritage assets site contains or adjoins a Listed Building
Comments Britannia Mill is a grade II listed building
Landscape value low landscape impact
Comments Industrial age. The site has previously been developed.
Land contamination potential contamination issues or known issues but capable of remediation
Comments Potential contamination from current and previous uses.
Mineral sterilisation not within a Mineral Safeguarding Area or surface coal area
Comments
Land instability if no known issues and situated in a low risk development area
Comments
Proximity to dangerous structures not within any HSE consultation zones

16 August 2018 Page 348 of 1050

Comments	
Bad neighbou	site in mixed-use area (employment and residential area)
Comments I	Employment use to the south, brownfield site to the north, A56 trunk road to the west and residnetial properties to the east
Constraints d	ue to utilities no known utilities infrastructure on site
Comments	Utilities infrastructure below Mill Street that are not a constraint to development.
	ACHIEVABILITY
Extra costs of	development if some extra costs required
	Demolition or conversion of Albert Mill. Britannia Mill is not developable for residnetial due to its location within flood zone 3. Heritage impact assessment as the edevelopment of Albert Mill should not impact on the setting of Britannia Mill.
Market are r	medium value market area (£170/sqm)
Comments	
	CONCLUSION
Availability su	mmary Available now
Justification	The landowners have expressed an interest to change the use of the site to residential.
Suitability sun	nmary Not suitable
	Britannia Mill is not suitable for a change of use to residential as the site is within flood zone 3. Albert Mill is more suitable for a conversion to residential use. However, there should be some flood risk mitigation as some parts of the mill have been built over a culvert and adjoin Mill Leat. The re-development of Albert Mill should not impact on the setting of Britannia Mill which a garde II building. Albert Mill also adjoins employment units to the west and south, and therefore the amenity of future residnets should eb considered. The site appears more suited for employment use.
Viability and a	achievability summary Achievable in medium to long term
	Extra costs are associated with the re-development of Albert Mill icnluding demolition costs and floof risk mitigation measures. However, the development is considered viable.
Conclusion	Not developable or not to be included in the SHLAA
	Britannia Mill is not suitable for residential use as it is situated within a flood zone 3. Albert Mill due to its location near employment units and a water feature (Mill Loat) is considered more suitable for employment use.
Delivery (next	Delivery (6 to 10 years) Delivery (11 to 15 years)

16 August 2018 Page 349 of 1050

Rawtenstall, Crawshawbooth, Goodshaw & Loveclough

16 August 2018 Page 350 of 1050

WARD Cribden

16 August 2018 Page 351 of 1050

Site Ref SHLAA16183 Most Recent Source Officer Suggestion	Site Gross Area (ha) 6.34
Site Name Land to the east of Alder Grange School, Rawtenstall	TO COPPUT
Greenfield versus Brownfield Greenfield Designations None	0.1
Site Location - Urban Area, Countryside or Green Belt Countryside adjoining the urban area	
Current Land Use Fields and woodland area	
Characteristics of the site reducing the development area Woodland area to the east of Hurst Lane ((1.08ha). Intentions unknown (3.31ha)
Area available for development 1.95 Net Development Area (ha) 1.75 Density 30 dwellings	rs per hectare Crown Copyright. Licence no.: 100023294
Yield calculated 52 Yield proposed by applicant Current planning permission	
AVAILABILITY	
Land ownership multiple ownership	
Comments The site is in public ownership (Rossendale Borough Council owns one third and Lancashir	re County Council owns two thirds of the site).
Intentions of landowner developer/landowner willing to deliver residential units in the short term (no	ext 5 years)
Comments Rossendale Borough Council is willing to release the site for development (1.92ha). LCC in	ntentions are unknown.
Legal constraints / ownership issues no legal or ownership constraints known	
Comments	
SUITABILITY	
Topography gradient present but can be mitigated	
Comments There is a gentle slope on site.	
Vehicular access a major constraint and significant new infrastructure is required	
Access is poor as Hurst lane is a narrow lane and is accessed by Union Street which is narrow	<u> </u>
Distance to strategic road network between 1.5km (approximately 1 mile) and 5.5km (approximately	ly 3.5 miles)
Comments 2.1km / 1.3 miles to A56/ A682 junction	
Access by public transport no bus services within 400m (0.24 miles)	
Comments 530m to bus stop with an hourly service (10)	
Access to primary school access within 500m (0.31 miles)	

16 August 2018 Page 352 of 1050

Comments 445m St Paul's Constable Lee School via footpath and 1.5km by road
Access to secondary school access within 1.5km (approximately 1 mile)
Comments 1670m to Alder Grange Community and Technology school but 445m via footpath
Access to GP surgery access within 1km (0.6 miles)
Comments 970m to nearest GP
Access to a local centre or convenience shop access within 1.5km (approximately 1 mile)
Comments 900m to ASDA
Access to a park or play area access within 1.5km (approximately 1 mile)
Comments 1100m to nearest playing area
Flood risk less than 50% in flood zone 2 or affected by medium surface water flood risk
Comments Less than 10% of the site is at high, medium and low risk of surface water flooding
Ecological value located in a Biological Heritage Site, Local Geodiversity Site or Core Area or Stepping Stone areas
Comments Less than 10% of the site is within a woodland stepping stone area as identified on the Lancashire Ecological network map
Recreational value presence of Public Rights Of Way or informal use
Recreational value comme Public rights of way along the southern, eastern and northern boundaries of the site
Heritage assets site contains or adjoins a Listed Building
Comments Lower Chapel Hill farm (grade II) adjoins the site. Other listed buildings are located in the vicinity.
Landscape value high landscape impact
Comments Enclosed Uplands & Settled Valleys. The landscape assessment concluded in 2015, that a large part of the site is not suitable for development on landscape ground.
Land contamination no known issues
Comments
Mineral sterilisation if entirely within or partly within a Mineral Safeguarding Area or surface coal area
Comments May require further site investigation
Land instability if no known issues and situated in a low risk development area
Comments
Proximity to dangerous structures not within any HSE consultation zones

16 August 2018 Page 353 of 1050

Comments	
Bad neighbou	site in residential or retail area
Comments	
Constraints d	ue to utilities no known utilities infrastructure on site
Comments	
	ACHIEVABILITY
Extra costs of	development if some extra costs required
Comments V	ehicular access infrastructure improvements. Flood risk assessment. Ecological, heritage and landscape assessments and potential mitigation.
Market are h	nigh value market area (£190 to £210/sqm)
Comments	
	CONCLUSION
Availability sur	mmary Available now
Justification	The site is in public ownership. The intentions of LCC are unknown. The site in RBC ownership is available (1.95ha).
Suitability sum	nmary Not suitable
	Access is poor and a new road is likely to be required to enable the development. The site is situated 1.3 miles from a strategic road and more than 400m away from a bus stop. The primary school and secondary school are within walking distances via a footpath. However other services such as GP surgery, local shop and play area situated further away and are accessible by private cars. Less than 10% of the site is at high, medium and low risk of surface water flooding. Also, less than 10% of the site is within a woodland Stepping Stone. This area is within LCC ownership and is outside the area available for development, however, development should minimise any negative effects. The public rights of way should be maintained. A heritage assessment is required to ensure the development protect the local character of the area and the setting of the listed buildings. The site is in a prominent location and partly within the enclosed uplands character type, therefore a landscape assessment is recommended. The site is not considered to be in a sustainable location as future residents will be relying on the use of private cars to commute and access services. The site is not suitable for residential development.
Viability and a	chievability summary Achievable in medium to long term
	There are extra costs associated with the development, however the site is within a high value market area, therefore the development is considered viable. No developer has expressed an interest in developing the site, thus the site is not currently achievable but can be achieved in the medium to long term.
Conclusion N	Not developable or not to be included in the SHLAA
	The site in RBC ownership is available now. The site is not considered suitable for a housing development due to a significant vehicular access constraint and landscape impact.
Delivery (next	5 years) 0 Delivery (6 to 10 years) 0 Delivery (11 to 15 years) 0

16 August 2018 Page 354 of 1050

16 August 2018 Page 355 of 1050

Site Ref SHLAA16184 Most Recent Source SHLAA 2015 Site Gro	ss Area (ha)	1.27	E 80 E
Site Name Land south of Hollin Lane, Rawtenstall			CONTRACTOR SOLVER
Greenfield versus Brownfield Greenfield Designations None			Bland
Site Location - Urban Area, Countryside or Green Belt Countryside adjoining the urban area			DETER STATE
Current Land Use Grassland			The State of the S
Characteristics of the site reducing the development area	oping stone h	abitat	SOUTH OF THE
Area available for development 0.9 Net Development Area (ha) 0.81 Density 30 dwellings per hectare		Crowr	n Copyright. Licence no.: 100023294
Yield calculated 24 Yield proposed by applicant Current planning permission			
AVAILABILITY			
Land ownership single ownership			
Comments Private ownership			
Intentions of landowner developer/landowner willing to deliver residential units in the short term (next 5 years)			
Comments The landowner is willing to develop the site for residential use (letter received 07.09.2015)			
Legal constraints / ownership issues no legal or ownership constraints known			
Comments			
SUITABILITY			
Topography flat site or very gentle slope			
Comments			
Vehicular access a major constraint and significant new infrastructure is required			
Comments Via Hollin Lane which is a long narrow lane. Major improvements are needed to improve the access.			
Distance to strategic road network between 1.5km (approximately 1 mile) and 5.5km (approximately 3.5 miles)			
Comments 3.6km /2.2 miles to A56/A682 junction			
Access by public transport no bus services within 400m (0.24 miles)			
Comments 510m to bus stop with frequent bus services (X43)			
Access to primary school access within 500m (0.31 miles)			

16 August 2018 Page 356 of 1050

Comments 300m to St Paul's Constablee Church of England Primary School
Access to secondary school access within 1.5km (approximately 1 mile)
Comments 300m to Alder Grange Community and Technology School
Access to GP surgery access within 1km (0.6 miles)
Comments 665m to nearest GP
Access to a local centre or convenience shop access within 1.5km (approximately 1 mile)
Comments 750m to Spar at petrol station on Burnley Road
Access to a park or play area no access within 1.5km (approximately 1 mile)
Comments 1885m to nearest play area
Flood risk less than 50% in flood zone 2 or affected by medium surface water flood risk
Comments Less than 10% of the site is at high and medium risk of surface water flooding. More than 10% of the site is at low risk of surface water flooding.
Ecological value located in a Biological Heritage Site, Local Geodiversity Site or Core Area or Stepping Stone areas
Comments The southern part of the site (about 10%) is within a woodland stepping stone area as identified on the Lancashire ecological network maps. There is an Important Wildlife Site to the south of the site.
Recreational value presence of Public Rights Of Way or informal use
Recreational value comme A public right of way goes along Hollin Lane and through the northern part of the site.
Heritage assets site does not contain or adjoin a Listed Building and site is not within or adjoins a Conservation Area
Comments No listed building adjoins the site, however 3 listed buildings (grade II) are located on the hill surrounding the site.
Landscape value low landscape impact
Comments
Land contamination no known issues
Comments
Mineral sterilisation if entirely within or partly within a Mineral Safeguarding Area or surface coal area
Comments May require further site investigation
Land instability if no known issues and situated in a low risk development area
Comments
Proximity to dangerous structures not within any HSE consultation zones

16 August 2018 Page 357 of 1050

Comments	
Bad neighbo	our site in residential or retail area
Comments	
Constraints	due to utilities no known utilities infrastructure on site
Comments	
	ACHIEVABILITY
Extra costs o	f development if some extra costs required
Comments	Vehicular access improvement. Flood risk, ecological and heritage assets assessment.
Market are	high value market area (£190 to £210/sqm)
Comments	
	CONCLUSION
Availability s	ummary Available now
Justification	The landowner is willing to develop the site for residential use. The site is available now.
Suitability su	mmary Suitable in medium to long term
Justification	The land is flat but the vehicular access is an issue that requires significant improvements. The site is situated close (2.2 miles) to a strategic road but further than 400m from a bus stop (510m). Most local services are available within walking distances, except for a play area. A small part of the site is at high and medium risk of surface water flooding, while a larger part of the site is at low risk of surface water flooding. A flood risk assessment would be required prior to development. The southern strip of the site is within a woodland Stepping Stone. This habitat should be protected and has therefore been excluded from the area available for development. The public rights of way would need to be retained. Although no listed buildings adjoin the site, 3 heritage assets are located on the hill surrounding the site, thus the view from those properties might be affected by the development (Higher and Lower Chapel Hill Farm, Friends Burial Ground). A heritage impact assessment is recommended. The site is considered suitable in the future provided that the access is improved, the woodland habitat is protected and that the development does not affect the setting of the listed buildings.
Viability and	achievability summary Achievable now
Justification	There are extra cost associated with the development (i.e. making the vehicular access suitable for a housing scheme), however the site is within a high value market area, therefore the development is considered viable. Once the barriers to development have been addressed, the site could be delivered in the short term.
Conclusion	Developable in the medium to long term (within 6 to 10 years, or after 10 years)
Justification	The site is available now. However it is not currently suitable due to vehicular access issues (narrow lane). The site can become suitable if the access is improved, if the woodland habitat situated along the southern boundary of the site is protected and if the development does not affect the settings of the listed properties.

16 August 2018 Page 358 of 1050

situated further up the hill. The development is considered viable and achievable within the medium to long term.

Delivery (next 5 years) 0 Delivery (6 to 10 years) 24 Delivery (11 to 15 years) 0

16 August 2018 Page 359 of 1050

Site Ref SHLAA16187 Most Recent Source SHLAA 2015	Site Gross Area (ha)	0.35	(und shell
Site Name Willow Avenue Off Lime Tree Grove, Rawtenstall			
Greenfield versus Brownfield Greenfield Designations Non	ne		
Site Location - Urban Area, Countryside or Green Belt			
Current Land Use Grassland area with trees			
Characteristics of the site reducing the development area None			CONSTABLELEE
Area available for development 0.35 Net Development Area (ha) 0.35 Density 30 dwe	ellings per hectare	Crown	Copyright. Licence no.: 100023294
Yield calculated 10 Yield proposed by applicant 4 Current planning permission			
AVAILABILITY			
Land ownership single ownership			
Comments Private ownership.			
Intentions of landowner developer/landowner willing to deliver residential units in the short ter	rm (next 5 years)		
Comments The developer expressed an intention to develop the site for 3 houses in the call for consultation, the developer expressed the potential to deliver 4 dwelling (email 28.0)	, ,	ents durin	g the summer 2015
Legal constraints / ownership issues no legal or ownership constraints known			
Comments			
SUITABILITY			
Topography gradient present but can be mitigated			
Comments Steep slope present on site			
Vehicular access access requires improvements			
Comments Access via a narrow lane (Lime Tree Grove) leading to Willow Avenue or via Cribden S	Street restricted by street parking.		
Distance to strategic road network between 1.5km (approximately 1 mile) and 5.5km (approximately 1 mile)	mately 3.5 miles)		
Comments 3.4km / 2.1 miles to A56/A682 junction			
Access by public transport high frequency bus service (half hourly or more frequent) within 400m	n (0.24 miles)		
Comments 165m to bus stop with 30 min service (X43)			
Access to primary school access within 1.5km (approximately 1 mile)			

16 August 2018 Page 360 of 1050

Comments 510m to St Paul's Constable Lee Church of England Primary School
Access to secondary school access within 1.5km (approximately 1 mile)
Comments 510m to Alder Grange Community and Technology school
Access to GP surgery access within 1km (0.6 miles)
Comments 475m to nearest GP
Access to a local centre or convenience shop access within 1.5km (approximately 1 mile)
Comments 550m to Spar on Burnley Road
Access to a park or play area no access within 1.5km (approximately 1 mile)
Comments 1690m to nearest play area
Flood risk flood zone 1 or low surface water flood risk
Comments Less than 10% of the site affected by low risk of surface water flooding
Ecological value not located in or adjacent to a Biological Heritage Site, Local Geodiversity Site or Core Area or Stepping Stone areas
Comments
Recreational value no recreational value
Recreational value comme
Heritage assets site contains or adjoins a Listed Building
Comments St Paul's Church is a listed building adjoining the site. A heritage impact assessment will be needed.
Landscape value low landscape impact
Comments Industrial Age & Suburban
Land contamination no known issues
Comments
Mineral sterilisation not within a Mineral Safeguarding Area or surface coal area
Comments
Land instability if no known issues and situated in a low risk development area
Comments
Proximity to dangerous structures not within any HSE consultation zones

16 August 2018 Page 361 of 1050

Comments		
Bad neighbour site in res	sidential or retail area	
Comments Surrounding b	by residential properties and a Church	
Constraints due to utilities	no known utilities infrastructure on site	
Comments		

ACHIEVABILITY

Extra costs of development if some extra costs required

Comments Access improvements. Land engineering works due to steep slope on part of the site. Heritage impact assessment and high quality design and materials.

Market are medium value market area (£170/sqm)

Comments

CONCLUSION

Availability summary Available now

The site is owned by a developer wishing to develop 4 houses on site. However, based on a 30 dwellings per hectare density, there is potential for 10 dwellings on the site.

Suitability summary Suitable now

There is a steep slope on site, however the section to the west is relatively flat. Some land engineering works would be required to develop on the whole site. Access via Cribden Street would need to be improved. There is also a potential access via Willow Avenue, however, this street is accessed via Lime Tree Grove which is a narrow steep lane. The site is situated 2.1 miles from a strategic road, so within approximately 15 mins drive. There is good access to a frequent bus route to Burnley and Manchester (X43). Most local services are accessible within walking distance, except the GP surgery which can be accessed by public transport. The site adjoins St Paul's Church which is a listed building, therefore a heritage impact assessment would be required prior to development. The site is considered suitable now for a residential development provided that the access is improved and approved by LCC highways and an heritage impact assessment is carried out.

Viability and achievability summary Achievable in medium to long term

Although there are extra costs involved, the site is situated in a medium value market area and therefore the development is considered viable. The agent representing the landowner commented during the summer 2015 consultation that the site is unlikely to be completed within the next five years. The development is therefore achievable in the medium term.

Conclusion Developable in the medium to long term (within 6 to 10 years, or after 10 years)

The site is available now and is considered suitable provided that the access is approved and that the development does not affect the setting of the listed building or the character of the local area. The development is considered suitable, however the developer stated that the development will not be achievable in the next five years, but rather in the medium term. Overall, the site is developable in the medium term.

16 August 2018 Page 362 of 1050

Delivery (next 5 years) 0 Delivery (6 to 10 years) 10 Delivery (11 to 15 years) 0

16 August 2018 Page 363 of 1050

Site Ref SHLAA16188 Most Recent Source SHLAA 2015	Site Gross Area (ha)	1.71
Site Name Land North of Lime Tree Grove, Rawtenstall		O O B THE
Greenfield versus Brownfield Greenfield Designations None		
Site Location - Urban Area, Countryside or Green Belt		0
Current Land Use Vacant land		B A D
Characteristics of the site reducing the development area None		and the anata of
Area available for development 1.71 Net Development Area (ha) 1.53 Density 30 dwelli	ings per hectare	Crown Copyright. Licence no.: 100023294
Yield calculated 46 Yield proposed by applicant 35 Current planning permission		
AVAILABILITY		
Land ownership single ownership		
Comments Private ownership (owned by a developer)		
Intentions of landowner developer/landowner willing to deliver residential units in the short term	(next 5 years)	
Comments The landowner expressed an interest to develop the site for housing during the 2008 can to deliver 35 dwellings on site during the consultation in summer 2015. Part of the site		
Legal constraints / ownership issues no legal or ownership constraints known		
Comments		
SUITABILITY		
Topography flat site or very gentle slope		
Comments		
Vehicular access good access or adjacent to road		
Comments Good access off Hollingreave Drive and Greengate Close		
Distance to strategic road network between 1.5km (approximately 1 mile) and 5.5km (approximately 1 mile)	tely 3.5 miles)	
Comments 4.9km / 3 miles to A56 / A682 junction		
Access by public transport high frequency bus service (half hourly or more frequent) within 400m (0		
Comments If pedestrian access to Lime Tree Grove than bus stop accessible within 200m to a half h	hourly service (X43)	
Access to primary school access within 1.5km (approximately 1 mile)		

16 August 2018 Page 364 of 1050

Comments 820m to St Paul's Constable Lee Church of England Primary School
Access to secondary school access within 1.5km (approximately 1 mile)
Comments 820m to Alder Grange Community and Technology School
Access to GP surgery access within 1km (0.6 miles)
Comments 610m to nearest GP
Access to a local centre or convenience shop access within 1.5km (approximately 1 mile)
Comments If pedestrianl access to Lime Tree Grove then 800m to Spar on Burnley Road
Access to a park or play area no access within 1.5km (approximately 1 mile)
Comments If pedestrian access from Lime Tree Grove- 800m to recreational ground and play area
Flood risk less than 50% in flood zone 2 or affected by medium surface water flood risk
Comments Less than 10% of the site affected by medium and low surface water flood risk
Ecological value not located in or adjacent to a Biological Heritage Site, Local Geodiversity Site or Core Area or Stepping Stone areas
Comments
Recreational value presence of Public Rights Of Way or informal use
Recreational value comme Public right of way going through the site
Heritage assets site contains or adjoins a Listed Building
Comments no. 2 and no. 4 Higher Constablelee on Lime Tree Grove adjoins the site
Landscape value low landscape impact
Comments
Land contamination no known issues
Comments
Mineral sterilisation if entirely within or partly within a Mineral Safeguarding Area or surface coal area
Comments May require further site investigation
Land instability if no known issues and situated in a low risk development area
Comments
Proximity to dangerous structures not within any HSE consultation zones

16 August 2018 Page 365 of 1050

Comments	
Bad neighbo	site in residential or retail area
Comments	
Constraints	due to utilities no known utilities infrastructure on site
Comments	
	ACHIEVABILITY
Extra costs o	f development if some extra costs required
Comments	Flood risk assessment and heritage impact assessment.
Market are	high value market area (£190 to £210/sqm)
Comments	
	CONCLUSION
Availability s	ummary Available now
Justification	The site is owned by a developer wishing to develop the land for housing. A recent planning permisison was granted for 9 dwellings on the northern part of the site (2016/0295).
Suitability su	mmary Suitable now
Justification	The site is situated 3 miles away from a strategic road and it has access to frequent bus service. Most services are within walking distances except the play area which is situated 1800m away. Less than 10% of the site is at medium risk of surface water flooding, however a flood risk assessment is recommended. The public right of way going through the site should be maintained. The site adjoins two listed buildings, therefore an heritage impact assessment is required. The development should not affect the setting of those properties. Subject to the issues identified being adequately addressed, the site is suitable for development.
Viability and	achievability summary Achievable in medium to long term
Justification	There are extra costs associated with the development (e.g. flood risk and heritage asset assessment), however the site is situated in a high value market area, therefore the development is considered viable. The agent representing the landowner commented during the summer 2015 consultation stating that the site is unlikely to be completed within the next five years. The site is therefore achievable in the medium term.
Conclusion	Developable in the medium to long term (within 6 to 10 years, or after 10 years)
Justification	The site is available and suitable within the short term. The development is considered viable, although the agent stated the site will not be completed within the short term, it is assumed that delivery could start in the next five years, with completion in the medium term. According to the history of delivery by the developer, 5 dwellings per year are likely to be built instead of the average of 20 (considering past delivery). Also, part of the site was granted planning permisison for 9 dwellings (reference 2016/0295), therefore these 9 dwellings are deduced from the total number of dwellings to avoid double counting, as

16 August 2018 Page 366 of 1050

these dwellings will figure within the planning commitments (37 dwellings considered).

Delivery (next 5 years) 15 Delivery (6 to 10 years) 22 Delivery (11 to 15 years) 0

16 August 2018 Page 367 of 1050

Site Ref SHLAA16189 Most Recent Source SHLAA 2015 Site Gross Area (ha)	0.68	
Site Name Land East of Acrefield Drive (Hollin Way), Reedsholme		CO GO FAIR OF
Greenfield versus Brownfield Greenfield Designations None		OCON E P
Site Location - Urban Area, Countryside or Green Belt Countryside adjoining the urban area		200夏人
Current Land Use Grassland		
Characteristics of the site reducing the development area None		
Area available for development 0.68 Net Development Area (ha) 0.61 Density 30 dwellings per hectare	Crown (Copyright. Licence no.: 100023294
Yield calculated 18 Yield proposed by applicant 10 Current planning permission		
AVAILABILITY		
Land ownership single ownership		
Comments Private ownership (owned by a developer)		
Intentions of landowner developer/landowner willing to deliver residential units in the short term (next 5 years)		
Comments The landowner has expressed an interest in developing the site in 2008 via the call for sites, and reiterated the potential	ial to deliver	10 dwellings on site.
Legal constraints / ownership issues no legal or ownership constraints known		
Comments		
SUITABILITY		
Topography flat site or very gentle slope		
Comments		
Vehicular access good access or adjacent to road Comments Good access off Acrefield Drive		
Distance to strategic road network between 1.5km (approximately 1 mile) and 5.5km (approximately 3.5 miles)		
Comments 4km / 2.4miles to A56/A682 junction		
Access by public transport no bus services within 400m (0.24 miles)		
Comments 570m to bus stop on Burnley Road with an half-hourly service		
Access to primary school no access within 1.5km (approximately 1 mile)		

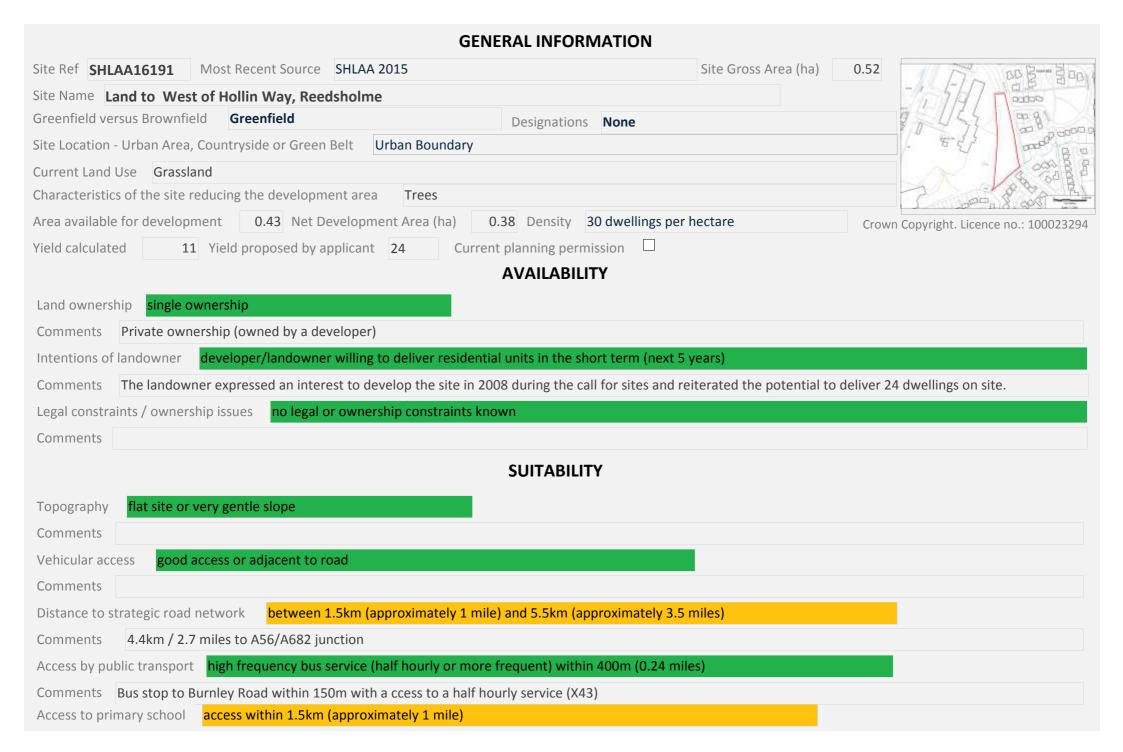
16 August 2018 Page 368 of 1050

Comments 1600m to Crawshawbooth Primary
Access to secondary school access within 5km (approximately 3 miles)
Comments 2020m to Alder Grange Community and Technology School
Access to GP surgery access within 3km (1.8 miles)
Comments 1800m to nearest GP
Access to a local centre or convenience shop access within 1.5km (approximately 1 mile)
Comments 1km to Premier convenience store on Burnley Road
Access to a park or play area access within 1.5km (approximately 1 mile)
Comments 500m to recreation ground and play area via footpaths
Flood risk less than 50% in flood zone 2 or affected by medium surface water flood risk
Comments There is an area at high, medium and low risk of surface water flooding along the northern boundary of the site.
Ecological value not located in or adjacent to a Biological Heritage Site, Local Geodiversity Site or Core Area or Stepping Stone areas
Comments
Recreational value no recreational value
Recreational value comme
Heritage assets site does not contain or adjoin a Listed Building and site is not within or adjoins a Conservation Area
Comments
Landscape value low landscape impact
Comments Landscape study (2015) concluded that the site is suitable for development on landscape grounds
Land contamination no known issues
Comments
Mineral sterilisation if entirely within or partly within a Mineral Safeguarding Area or surface coal area
Comments May require further site investigation
Land instability if no known issues and situated in a low risk development area
Comments
Proximity to dangerous structures not within any HSE consultation zones
Comments

16 August 2018 Page 369 of 1050

Bad neighbour site in residential or retail area
Comments
Constraints due to utilities no known utilities infrastructure on site
Comments
ACHIEVABILITY
Extra costs of development if some extra costs required
Comments Flood risk assessment
Market are high value market area (£190 to £210/sqm)
Comments
CONCLUSION
Availability summary Available now
Justification The site is owned by a developer wishing to develop the site for housing. The site is available now.
Suitability summary Suitable now
The site is situated 2.4 miles away from a strategic road but is situated more than 500m away from a bus stop. Local services are situated within the medium range, except the primary school which is situated furtehr away. A small area along the northern boundary where Edge End Clough runs, is at high, medium and low risk of surface water flood risk. The site is considered suitable for housing development as it forms part of an existing residential area.
Viability and achievability summary Achievable in medium to long term
The development is considered viable as the site is within a high value market area. The agent representing the landowner commented during the summer 2015 consultation that the site is unlikely to be completed within the next five years.
Conclusion Developable in the medium to long term (within 6 to 10 years, or after 10 years)
The site is available and suitable now for housing. The development is viable but no achievable in the short term. Overall, the site is developable in the medium term.
Delivery (next 5 years) 0 Delivery (6 to 10 years) 18 Delivery (11 to 15 years) 0

16 August 2018 Page 370 of 1050



16 August 2018 Page 371 of 1050

Comments 1220m to Crawshawbooth Primary School
Access to secondary school access within 1.5km (approximately 1 mile)
Comments 1375m to Alder Grange Community and Technology School
Access to GP surgery access within 3km (1.8 miles)
Comments 1235m to nearest GP
Access to a local centre or convenience shop access within 1.5km (approximately 1 mile)
Comments 810m to Premier convenience shop on Burnley Road
Access to a park or play area access within 1.5km (approximately 1 mile)
Comments 500m to nearest play area using footpaths
Flood risk less than 50% in flood zone 2 or affected by medium surface water flood risk
Comments Less than 10% of the site is at high and medium risk of surface water flooding. About 25% of the site is at low risk of surface water flooding.
Ecological value not located in or adjacent to a Biological Heritage Site, Local Geodiversity Site or Core Area or Stepping Stone areas
Comments
Recreational value presence of Public Rights Of Way or informal use
Recreational value comme Public right of way along the northern boundary
Heritage assets site does not contain or adjoin a Listed Building and site is not within or adjoins a Conservation Area
Comments
Landscape value low landscape impact
Comments Industrial age and Settled Valleys
Land contamination potential contamination issues or known issues but capable of remediation
Comments 25% of the site had potential land contamination
Mineral sterilisation not within a Mineral Safeguarding Area or surface coal area
Comments
Land instability if no known issues and situated in a low risk development area
Comments
Proximity to dangerous structures not within any HSE consultation zones
Comments

16 August 2018 Page 372 of 1050

Bad neighbour site in residential or retail area
Comments
Constraints due to utilities no known utilities infrastructure on site
Comments
ACHIEVABILITY
Extra costs of development if some extra costs required
Comments Flood risk and land contamination assessment
Market are high value market area (£190 to £210/sqm)
Comments
CONCLUSION
Availability summary Available now
Justification The site is owned by a developer willing to develop the site for housing.
Suitability summary Suitable now
About 25% of the site has potential land contamination, therefore a land contamination survey would be required prior to development and if contamination is found the land should be adequately remediated. Less than 10% of the site is at high and medium risk of surface water flooding, however a flood risk assessment is still recommended prior to development. The site is considered suitable for development provided that those constraints are adequately addressed.
Viability and achievability summary Achievable in medium to long term
There are extra costs associated with the development but since the site is within a high value market area, the development is considered viable. The agent representing the landowner commented during the draft Site Allocation and Development Management Policies consultation in summer 2015 that the site is unlikely to be completed within the next five years. Other sites owned by the developer are expected to be delivered first, therefore development on this site is expected in the medium to long term.
Conclusion Developable in the medium to long term (within 6 to 10 years, or after 10 years)
Justification The site is available now and suitable provided that the flood risk and potential land contamination issues are adequately addressed. The development is viable but not achievable in the short term according to the agent comment. The site is developable in the medium term.
Delivery (next 5 years) 0 Delivery (6 to 10 years) 24 Delivery (11 to 15 years) 0

16 August 2018 Page 373 of 1050

Site Ref SHLAA16221 Most Recent Source Call for Sites 2016 (CFDS93)	Site Gross Area (ha) 2.73
Site Name Laund Bank Barn 2, Rawtenstall	1 1 1 1 1 1 1 1 1 1 1 1 1 1 1 1 1 1 1
Greenfield versus Brownfield Greenfield Designations No	one
Site Location - Urban Area, Countryside or Green Belt Countryside adjoining the urban area	
Current Land Use Grassland, woodland and river	0 5 5 5 5 6
Characteristics of the site reducing the development area Partly in Biological Heritage Site, World Habitat (0.03 ha)	podland Core Area and Stepping Stone
Area available for development 2.7 Net Development Area (ha) 2.02 Density 30 dw	vellings per hectare Crown Copyright. Licence no.: 10002329
Yield calculated 60 Yield proposed by applicant Current planning permission	n 🗆
AVAILABILITY	
Land ownership single ownership	
Comments 2 private landowners both willing to develop the site for housing	
Intentions of landowner developer/landowner willing to deliver residential units in the short te	erm (next 5 years)
Comments The landowners have expressed an interest to develop the site within the next 5 ye	ears (call for sites)
Legal constraints / ownership issues no legal or ownership constraints known	
Comments	
SUITABILITY	
Topography gradient present but can be mitigated	
Comments	
Vehicular access access requires improvements	
Comments Access off Burnley Road, via a bridge over the river (flood zone 2).	
Distance to strategic road network between 1.5km (approximately 1 mile) and 5.5km (approximately 1 mile)	imately 3.5 miles)
Comments 3.4km / 2.1 miles to A56/A682 junction	
Access by public transport high frequency bus service (half hourly or more frequent) within 400	m (0.24 miles)
Comments 190m to bus stop with an half-hourly service (X43)	
Access to primary school access within 1.5km (approximately 1 mile)	

16 August 2018 Page 374 of 1050

Comments 845m to St Paul's Constable Lee Church of England School
Access to secondary school access within 1.5km (approximately 1 mile)
Comments 844m to Alder Grange Technology and Community School
Access to GP surgery access within 1km (0.6 miles)
Comments 635m to nearest GP
Access to a local centre or convenience shop access within 1.5km (approximately 1 mile)
Comments 620m to Spar on Burnley Road
Access to a park or play area access within 300m (0.18 miles)
Comments 130m to nearest play area
Flood risk flood zone 1 or low surface water flood risk
Comments Site adjoins a flood zone 3 and the access from Burnley Road is within a flood zone 2.
Ecological value located in a Biological Heritage Site, Local Geodiversity Site or Core Area or Stepping Stone areas
Comments Partly located in a Biological Site (less than 5%), Woodland Core Area and Stepping Stone Habitat (0.03 ha)
Recreational value presence of Public Rights Of Way or informal use
Recreational value comme Public right of way along the southern boundary
Heritage assets site does not contain or adjoin a Listed Building and site is not within or adjoins a Conservation Area
Comments
Landscape value low landscape impact
Comments
Land contamination no known issues
Comments
Mineral sterilisation if entirely within or partly within a Mineral Safeguarding Area or surface coal area
Comments May require further site investigation
Land instability if severe instability issues or entirely or partly within a high risk development area
Comments May require further site investigation or a coal mining risk assessment
Proximity to dangerous structures not within any HSE consultation zones

16 August 2018 Page 375 of 1050

Comments
Bad neighbour site in residential or retail area
Comments
Constraints due to utilities no known utilities infrastructure on site
Comments
ACHIEVABILITY
Extra costs of development if some extra costs required
Comments Coal mining risk assessment. Land engineering works to flatten the site. Flood risk assessment (site over 1ha)
Market are high value market area (£190 to £210/sqm)
Comments
CONCLUSION
Availability summary Available now
Justification The landowner has expressed an interest to develop the land during the call for sites in 2016.
Suitability summary Suitable in medium to long term
The site has a pronounced slope but development can still be undertaken provided that land engineering works are carried out. There is fair vehicular access from Burnley Road via a bridge over the river and the site is situated 2.1 miles from a strategic road. The site has also good access to an half-hourly bus service. All local services are within walking distance. The site is not at risk of flooding but the access via Burnley Road is within a flood zone 2. Less than 10% of the site is within Laund Banks Biological Heritage Site and a woodland Core Area and Stanning Stane, however these areas have been excluded from the not

The site has a pronounced slope but development can still be undertaken provided that land engineering works are carried out. There is fair vehicular access from Burnley Road via a bridge over the river and the site is situated 2.1 miles from a strategic road. The site has also good access to an half-hourly bus service. All local services are within walking distance. The site is not at risk of flooding but the access via Burnley Road is within a flood zone 2. Less than 10% of the site is within Laund Banks Biological Heritage Site and a woodland Core Area and Stepping Stone, however those areas have been excluded from the net development area. The development should provide a buffer to avoid any negative impact on the adjoining site of high biological and ecological importance. About 25% of the site is within a Coal Authority high risk development area, therefore a coal mining risk assessment is required to understand the risk to development from the coal mining legacy. The site is considered suitable in the medium term provided that the coal mining risk assessment demonstrates that there are no issues or that they can be mitigated. Also, particular attention to the vehicular access should be given as the bridge over the river is within a flood zone 2. The development should also protect Laund Banks Biological Heritage Site and the woodland Core Area and Stepping Stone habitat. The development is considered suitable in the medium to long term provided that those constraints are adequately addressed.

Viability and achievability summary Achievable in medium to long term

Justification Extra costs are likely occur, however the site is within a high value market area, therefore the development is considered viable. No developer has expressed an interest, therefore the deliverability is likely to be in the medium to long term.

interest, therefore the deliverability is likely to be in the mediani to long term.

Conclusion Developable in the medium to long term (within 6 to 10 years, or after 10 years)

Justification The site is available now and can become suitable in the medium term provided that the constraints identified are adequately addressed (e.g. coal mining

16 August 2018 Page 376 of 1050

legacy, high biodiversity and ecological value on adjoining site, flood risk regarding the vehicular access). The development is considered viable and achievable in the medium to long term. Overall, the site is developable in the medium term.

Delivery (next 5 years)

O Delivery (6 to 10 years)

60 Delivery (11 to 15 years)

0

16 August 2018 Page 377 of 1050

Site Ref SHLAA16222 Most Recent Source Call for Sites 2016	Site Gross Area (ha) 0.88
Site Name Land off Lee Brook Road and Collinge Fold Lane, Rawtenstall	
Greenfield versus Brownfield Greenfield Designation	s None
Site Location - Urban Area, Countryside or Green Belt Countryside adjoining the urban ar	rea
Current Land Use Agricultural sheds and storage yard, grassland	
Characteristics of the site reducing the development area Woodland to the east partly p Habitat. Single TPO trees to the	protected by TPO and identified as Stepping Stone ne south.
Area available for development 0.71 Net Development Area (ha) 0.63 Density	30 dwellings per hectare Crown Copyright. Licence no.: 10002329
Yield calculated 19 Yield proposed by applicant Current planning perm	mission
AVAILABIL	ITY
Land ownership multiple ownership	
Comments Private ownership (family ownership)	
Intentions of landowner developer/landowner willing to deliver residential units in the sl	hort term (next 5 years)
Comments All landowners are willing to release the site for residential use immediately ((call for sites 2016)
Legal constraints / ownership issues no legal or ownership constraints known	
Comments	
SUITABILI	TY
Topography flat site or very gentle slope	
Comments Relatively flat, slopes towards the east	
Vehicular access access requires improvements	
Comments Access from Holland Avenue via steep Prospect Road or via Haslingden Old Ro	oad (difficult access). Site also adjoins Collinge Fold Lane but this is a narrow lane.
Distance to strategic road network between 1.5km (approximately 1 mile) and 5.5km (a	pproximately 3.5 miles)
Comments 3.1km / 1.9 miles to A56/A682 junction	
Access by public transport high frequency bus service (half hourly or more frequent) with	in 400m (0.24 miles)
Comments Bus stop on Burnley Road within 200m (Via Collinge Fold Lane) with access to	an half hourly bus service
Access to primary school access within 1.5km (approximately 1 mile)	

16 August 2018 Page 378 of 1050

Comments 580m to St Paul's Constable Lee Church of England School
Access to secondary school access within 1.5km (approximately 1 mile)
Comments 580m to Alder Grange Technology and Community School
Access to GP surgery access within 1km (0.6 miles)
Comments 260m to nearest GP
Access to a local centre or convenience shop access within 500m (0.31 miles)
Comments 400m to Spar on Burnley Road
Access to a park or play area access within 1.5km (approximately 1 mile)
Comments 630m to nearest play area
Flood risk flood zone 1 or low surface water flood risk
Comments Site adjoins flood zone 3 and 2 and the stream to the north is surrounded by an area at high risk of surface water flooding
Ecological value located in a Biological Heritage Site, Local Geodiversity Site or Core Area or Stepping Stone areas
Comments The woodland area within the site is identified as a Stepping Stone habitat on the Lancashire ecological network map. This area has been excluded form the area available for development.
Recreational value no recreational value
Recreational value comme Public right of way along Collinge Fold Lane unlikely to be affected by the development
Heritage assets site does not contain or adjoin a Listed Building and site is not within or adjoins a Conservation Area
Comments Lower Laund Mill is a listed building grade II situated 60m away to the north east. The woodland area to the east act as a screening.
Landscape value low landscape impact
Comments
Land contamination no known issues
Comments
Mineral sterilisation not within a Mineral Safeguarding Area or surface coal area
Comments
Land instability if no known issues and situated in a low risk development area
Comments
Proximity to dangerous structures not within any HSE consultation zones

16 August 2018 Page 379 of 1050

Comments	
Bad neighbou	r site in mixed-use area (employment and residential area)
Comments E	Businesses, residential properties and grassland
Constraints d	ue to utilities no known utilities infrastructure on site
Comments	
	ACHIEVABILITY
Extra costs of	development if some extra costs required
Comments E	cological assessment. Heritage statement.
Market are	nigh value market area (£190 to £210/sqm)
Comments	
	CONCLUSION
Availability su	mmary Available now
lustification	The landowners have promoted the site for a housing development during the call for sites received in 2016. The site is available now.
Suitability sun	nmary Suitable now
	The vehicular access has some constraints and should eb improved. The woodland area to the east is steep and the habitat has an important ecological value as it is identified as a Stepping Stone on the Lancashire ecological network map. This area has been excluded from the area available for development. There is a Mill Shop situated to the south east of the site, with various retail units and a garage. The trees to the east and along the southern boundary of the site should be maintained to protect the visual amenity of future residents. Lower Laund Mill is a listed building situated 60m away to the north east. It is considered that the woodland area acts as an efficient screening and that the development is unlikely to affect the setting of the Listed Building, however an heritage statement is recommended. The site is considered suitable for development provided that the scheme protects the woodland and the single TPO trees on the site and that the access is approved by LCC highways.
Viability and a	chievability summary Achievable now
	Some extra costs have been identified, but since the site is situated in high value market area, it is considered viable. The development is considered achievable in the short term.
Conclusion [Deliverable in the next 5 years
	The site is available now and is considered suitable provided that the scheme protects the woodland and the single TPO trees on the site, and that the access is approved by LCC highways. The development is viable and achievable in the short term.
Delivery (next	5 years) 19 Delivery (6 to 10 years) 0 Delivery (11 to 15 years) 0

16 August 2018 Page 380 of 1050

GENERAL INFORMATION				
Site Ref SHLAA16224 Most Recent Source SHLAA 2015 Site Gross Area (ha) 0.95				
Site Name Land To Rear Of Holland Avenue, Rawtenstall				
Greenfield versus Brownfield Greenfield Designations None				
Site Location - Urban Area, Countryside or Green Belt Countryside adjoining the urban area				
Current Land Use Woodland				
Characteristics of the site reducing the development area Woodland				
Area available for development 0.06 Net Development Area (ha) 0.06 Density 30 dwellings per hectare Crown Copyright. Licence no.: 100023294				
Yield calculated 2 Yield proposed by applicant Current planning permission				
AVAILABILITY				
Land ownership single ownership				
Comments Public ownership (Rossendale Borough Council)				
Intentions of landowner developer/landowner willing to deliver residential units in the short term (next 5 years)				
Comments The landowner is willing to release the site for development.				
Legal constraints / ownership issues no legal or ownership constraints known				
Comments				
SUITABILITY				
Topography gradient present but can be mitigated				
Comments				
Vehicular access access requires improvements				
Comments Access off Holland Avenue, however via prospect Road which is very steep or via dffficult access off Halsingden Old Road				
Distance to strategic road network between 1.5km (approximately 1 mile) and 5.5km (approximately 3.5 miles)				
Comments Approximately 3km / 1.9 miles to A56/A682 junction				
Access by public transport high frequency bus service (half hourly or more frequent) within 400m (0.24 miles)				
Comments Bus stop on Burnley Road within 300m (Via steep Collinge Fold Lane) with access to an half hourly bus service				
Access to primary school access within 1.5km (approximately 1 mile)				

16 August 2018 Page 381 of 1050

Comments 900m to St Paul's Constable Lee Church of England School				
Access to secondary school access within 1.5km (approximately 1 mile)				
Comments 900m to Alder Grange Technology and Community School				
Access to GP surgery access within 1km (0.6 miles)				
Comments 230m to nearest GP				
Access to a local centre or convenience shop access within 500m (0.31 miles)				
Comments 500m to Spar on Burnley Road (via steep Collinge Fold Lane)				
Access to a park or play area access within 1.5km (approximately 1 mile)				
Comments 960m to nearest play area				
Flood risk flood zone 1 or low surface water flood risk				
Comments				
Ecological value not located in or adjacent to a Biological Heritage Site, Local Geodiversity Site or Core Area or Stepping Stone areas				
Comments Site covered by trees				
Recreational value no recreational value				
Recreational value comme Public right of way along the southern and northern site's boundaries unlikey to be affected by potential development				
Heritage assets site does not contain or adjoin a Listed Building and site is not within or adjoins a Conservation Area				
Comments				
Landscape value low landscape impact				
Comments				
Land contamination no known issues				
Comments				
Mineral sterilisation not within a Mineral Safeguarding Area or surface coal area				
Comments				
Land instability if no known issues and situated in a low risk development area				
Comments				
Proximity to dangerous structures not within any HSE consultation zones				
Comments				

16 August 2018 Page 382 of 1050

Bad neighbour site in residential or retail area				
Comments				
Constraints due to utilities presence of utilities infrastructure on site that can affect development				
Comments Waste water infrastrcuture within the northern section of the site				
ACHIEVABILITY				
Extra costs of development if some extra costs required				
Comments Vehicular access improvements, land engineering works to flatten the site, ecologial impact assessment and potential mitigation / compensation				
Market are high value market area (£190 to £210/sqm)				
Comments				
CONCLUSION				
Availability summary Available now				
Justification The site is in public ownership and is available now for development.				
Suitability summary Not suitable				
Justification The site is largely covered by a woodland area and only 0.06ha is available for development. The estimated yield of the site is 2 houses, therefore the site should not be included in the SHLAA.				
Viability and achievability summary Achievable in medium to long term				
Justification				
Conclusion Not developable or not to be included in the SHLAA				
Justification The site is largely covered by a woodland area and only 0.06ha is available for development. The estimated yield of the site is 2 houses, therefore the site should not be included in the SHLAA.				
Delivery (next 5 years) 0 Delivery (6 to 10 years) 0 Delivery (11 to 15 years) 0				

16 August 2018 Page 383 of 1050

Site Ref SHLAA16226 Most Recent Source SHLAA 2015	Site Gross Area (ha)	2.05		
Site Name Oakenhead/Holland Avenue, Rawtenstall				
Greenfield versus Brownfield Split greenfield and brownfield Designations None				
Site Location - Urban Area, Countryside or Green Belt Countryside adjoining the urban area		23		
Current Land Use Garage colony, grassland and footpaths		0 10		
Characteristics of the site reducing the development area None				
Area available for development 2.05 Net Development Area (ha) 1.53 Density 30 dwellings per he	ectare	Crown Copyright. Licence no.: 100023294		
Yield calculated 46 Yield proposed by applicant Current planning permission				
AVAILABILITY				
Land ownership single ownership				
Comments Public ownership (Lancashire County Council)				
Intentions of landowner intentions unknown or not willing to release the site				
Comments The land is required for future expansion of the schools.				
Legal constraints / ownership issues ownership constraints or ransom strip issues that can be resolved in the	e medium to long term			
Comments Possible restricting covenants (protected for educational purposes)				
SUITABILITY				
Topography gradient present but can be mitigated				
Comments				
Vehicular access access requires improvements				
Comments Access via the track lane to the garage colony at the end of Prospect Road. Potential access from	Unity Waybut issues w	vith school traffic.		
Distance to strategic road network between 1.5km (approximately 1 mile) and 5.5km (approximately 3.5 m	niles)			
Comments 2.9km / 1.8 miles to A56/A682 junction				
Access by public transport high frequency bus service (half hourly or more frequent) within 400m (0.24 miles	s)			
Comments 230m to bus stop with an half-hourly service (X43)				
Access to primary school access within 500m (0.31 miles)				

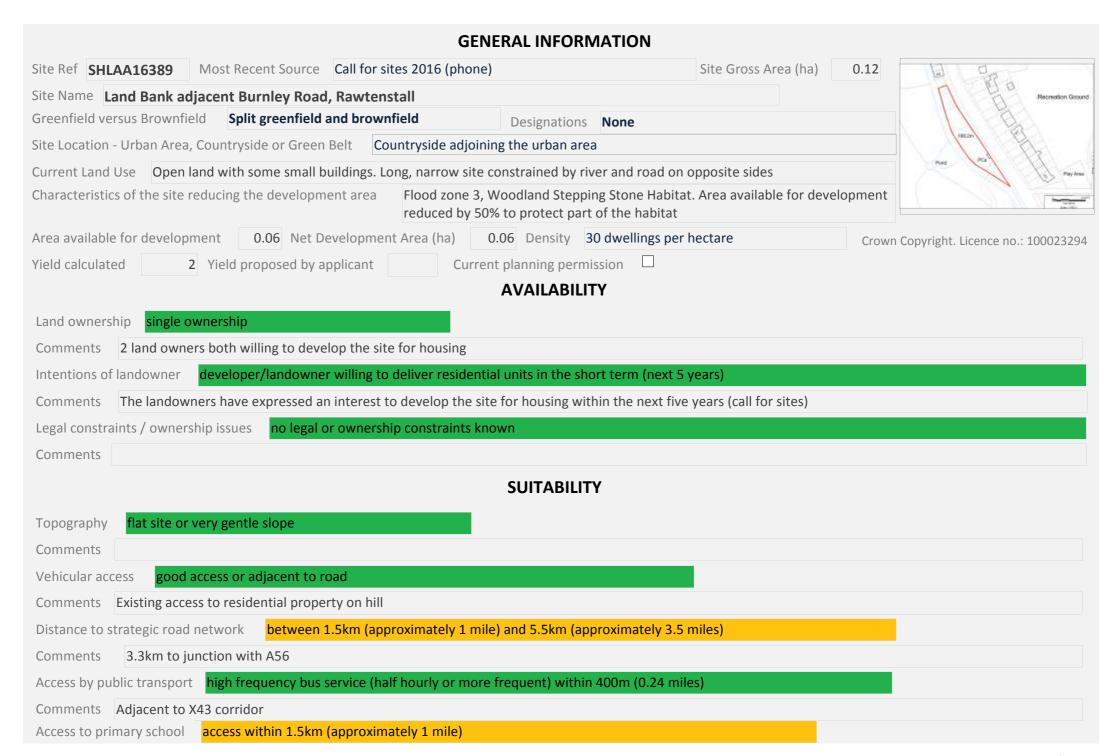
16 August 2018 Page 384 of 1050

Comments Adjacent to St James The Less primary school, 150m to St Mary's Rawtenstall Church of England School
Access to secondary school access within 1.5km (approximately 1 mile)
Comments 900m to Alder Grange Technology and Community School
Access to GP surgery access within 1km (0.6 miles)
Comments 230m to nearest GP
Access to a local centre or convenience shop access within 500m (0.31 miles)
Comments 290m to Spar on Burnley Road
Access to a park or play area access within 1.5km (approximately 1 mile)
Comments 960m to nearest play area
Flood risk flood zone 1 or low surface water flood risk
Comments
Ecological value not located in or adjacent to a Biological Heritage Site, Local Geodiversity Site or Core Area or Stepping Stone areas
Comments
Recreational value presence of Public Rights Of Way or informal use
Recreational value comme Public right of way going through the site and other footpaths leading to the hills
Heritage assets site does not contain or adjoin a Listed Building and site is not within or adjoins a Conservation Area
Comments The independent landscape assessment concluded in 2015 that the site is suitable for development with mitigation.
Landscape value low landscape impact
Comments Industrial Age & Settled Valleys
Land contamination no known issues
Comments
Mineral sterilisation not within a Mineral Safeguarding Area or surface coal area
Comments
Land instability if no known issues and situated in a low risk development area
Comments
Proximity to dangerous structures not within any HSE consultation zones
Comments

16 August 2018 Page 385 of 1050

Bad neighbour site in residential or retail area
Comments Residential properties, children nursery, primary schools and grassland
Constraints due to utilities no known utilities infrastructure on site
Comments
ACHIEVABILITY
Extra costs of development if some extra costs required
Comments Access improvement.
Market are high value market area (£190 to £210/sqm)
Comments
CONCLUSION
Availability summary Not available
Justification The site is in public ownership (LCC) and the land is intended for future expansion of the schools. The site is not available for a housing development.
Suitability summary Suitable now
The site slopes towards the south - east and there is a potential vehicular access via the track leading to the garage colony and possibly from Unity Way. The access would need to be improved, onward access from Holland Avenue is poor. The site is situated 1.8 miles to a strategic road, which is approximately a 15 mins drive. It has also a good access to an half-hourly bus service albeit via Prospect Road which is quite steep. Most services are within walking distance. Even the play area located 960m can be reached by foot within 15 mins. There is a public right of way going through the site that should be retained as part of the development. The site is considered suitable, provide that the access is improved and approved by LCC Highways.
Viability and achievability summary Achievable in medium to long term
The vehicular access requires improvements and this will incur extra costs. However, the site is within a high value market area and therefore the development is considered viable. No developer has expressed an interest therefore the deliverability is likely to be in the medium to long term.
Conclusion Not developable or not to be included in the SHLAA
The site is suitable for a residential development provided that the access is improved, and then approved by LCC Highways. The site is in public ownership (LCC) and is required for future schools expansion, therefore the site is not available for a housing development.
Delivery (next 5 years) 0 Delivery (6 to 10 years) 0 Delivery (11 to 15 years) 0

16 August 2018 Page 386 of 1050



16 August 2018 Page 387 of 1050

Comments 860m to St Paul's Constable Lee Church of England School
Access to secondary school access within 1.5km (approximately 1 mile)
Comments 860m to Alder Grange Community and Technology School
Access to GP surgery access within 1km (0.6 miles)
Comments 695m to nearest GP
Access to a local centre or convenience shop access within 1.5km (approximately 1 mile)
Comments 770m to Spar at Shell Garage; 1.3km to Rawtenstall Town Centre
Access to a park or play area access within 300m (0.18 miles)
Comments Adjacent on opposite side of road
Flood risk more than 50% in flood zone 2 or affected by medium surface water flood risk, or more than 10% in flood zone 3 or affected by high surface water flood risk
Comments At least 50% in Flood Zone 2 plus strip of Flood Zone 3 along the river
Ecological value located in a Biological Heritage Site, Local Geodiversity Site or Core Area or Stepping Stone areas
Comments Whole site sithin a Stepping Stone Habitat for woodland
Recreational value no recreational value
Recreational value comme
Heritage assets site does not contain or adjoin a Listed Building and site is not within or adjoins a Conservation Area
Comments
Landscape value low landscape impact
Comments Settled Valleys
Land contamination no known issues
Comments
Mineral sterilisation not within a Mineral Safeguarding Area or surface coal area
Comments
Land instability if no known issues and situated in a low risk development area
Comments
Proximity to dangerous structures not within any HSE consultation zones

16 August 2018 Page 388 of 1050

Comments
Bad neighbour site in residential or retail area
Comments Adjacent to Garden centre
Constraints due to utilities no known utilities infrastructure on site
Comments
ACHIEVABILITY
Extra costs of development if significant extra costs required
Comments Significant extra costs related to flood risk though site is in a high value area. Access to Burnley Road also needs consideration
Market are high value market area (£190 to £210/sqm)
Comments
CONCLUSION
Availability summary Available now
Justification The landowner has expressed an interest to develop the site for residential use.
Suitability summary Not suitable
Justification Flood risk and location in Stepping Stone habitat make an unsuitable site. Also because of size it would need to be developed at a high density to meet SHLAA minimum threshold and because of it's narrowness would be very difficult to provide for gardens.
Viability and achievability summary Not achievable
Justification While within a high value area the flooding, ecological and highway constraints make this a challenging site to develop.
Conclusion Not developable or not to be included in the SHLAA
Justification It would be challenging to develop this site because of the physical constraints and still provide 5 houses or more.
Delivery (next 5 years) 0 Delivery (6 to 10 years) 0 Delivery (11 to 15 years) 0

16 August 2018 Page 389 of 1050

GENERAL INFORMATION

Site Ref SHLAA16392 Most Recent Source Draft Site Allocation 2015 (H7) Site Gross Area (ha)	1.24
Site Name Land North of Hollin Lane, Rawtenstall	
Greenfield versus Brownfield Greenfield Designations None	- COL
Site Location - Urban Area, Countryside or Green Belt Countryside adjoining the urban area	80 80 80
Current Land Use Underused grassland	and the second
Characteristics of the site reducing the development area Steeper slopes towards the top of the site	四月 日
Area available for development 1 Net Development Area (ha) 0.9 Density 30 dwellings per hectare	Crown Copyright. Licence no.: 100023294
Yield calculated 27 Yield proposed by applicant Current planning permission	
AVAILABILITY	
Land ownership multiple ownership	
Comments Private ownership	
Intentions of landowner developer/landowner willing to deliver residential units in the short term (next 5 years)	
Comments All the landowners are willing to release the site for housing development (comments received in summer 2015)	
Legal constraints / ownership issues no legal or ownership constraints known	
Comments	
SUITABILITY	
Topography gradient present but can be mitigated	
Comments Slope at the top of the hill is less developable	
Vehicular access a major constraint and significant new infrastructure is required	
Comments Access would need to be via Hollin Lane which is single track and problematic to widen	
Distance to strategic road network between 1.5km (approximately 1 mile) and 5.5km (approximately 3.5 miles)	
Comments 3.5km to junction with A56	
Access by public transport no bus services within 400m (0.24 miles)	
Comments Nearest bus stops are on Burnley Road which is 600m distance	
Access to primary school access within 500m (0.31 miles)	

16 August 2018 Page 390 of 1050

Comments 430m to St Paul's Constable Lee Church of England School
Access to secondary school access within 1.5km (approximately 1 mile)
Comments 430m to Alder Grange Technology and Community School
Access to GP surgery access within 1km (0.6 miles)
Comments 850m to nearest GP (St James medical centre)
Access to a local centre or convenience shop access within 1.5km (approximately 1 mile)
Comments 900m to Spar at Shell Garage
Access to a park or play area access within 1.5km (approximately 1 mile)
Comments 1040m to nearest play area
Flood risk less than 50% in flood zone 2 or affected by medium surface water flood risk
Comments Very small amount of surface water flooding (Zone 2/3) on south western border of site
Ecological value not located in or adjacent to a Biological Heritage Site, Local Geodiversity Site or Core Area or Stepping Stone areas
Comments
Recreational value presence of Public Rights Of Way or informal use
Recreational value comme PROW's along southern and western boundaries of site
Heritage assets site does not contain or adjoin a Listed Building and site is not within or adjoins a Conservation Area
Comments
Landscape value low landscape impact
Comments Settled Valleys
Land contamination no known issues
Comments
Mineral sterilisation not within a Mineral Safeguarding Area or surface coal area
Comments
Land instability if no known issues and situated in a low risk development area
Comments
Proximity to dangerous structures not within any HSE consultation zones
Comments

16 August 2018 Page 391 of 1050

Dad naighbour	site in residential or retail eres
Bad neighbour	
Comments Ag	gricultural land and residential
Constraints due	e to utilities no known utilities infrastructure on site
Comments	
	ACHIEVABILITY
Extra costs of de	evelopment if some extra costs required
	llin Lane is a single track road tightly constrained on either side that needs significant improvements to enable this number of houses to be accommodated. uld be jointly funded with SHLAA site 16184
Market are hig	gh value market area (£190 to £210/sqm)
Comments Ne	arby housing is very popular
	CONCLUSION
Availability sum	mary Available now
Justification La	andowners are supportive of land being released for development
Suitability sumn	mary Suitable in medium to long term
	he developability of the site is dependent on access issues being resolved to the satisfaction of the Highway Authority. This may take some time to resolve. The and is distant from public transport services.
Viability and acl	hievability summary Achievable in medium to long term
Justification Th	he site is in a high value area with proven demand. The road improvement is considered financially feasible especially if shared costs with SHLAA site 16184
Conclusion De	evelopable in the medium to long term (within 6 to 10 years, or after 10 years)
Justification Th	he deliverability of this site is dependent on an acceptable solution being found to the highway issue.

16 August 2018 Page 392 of 1050

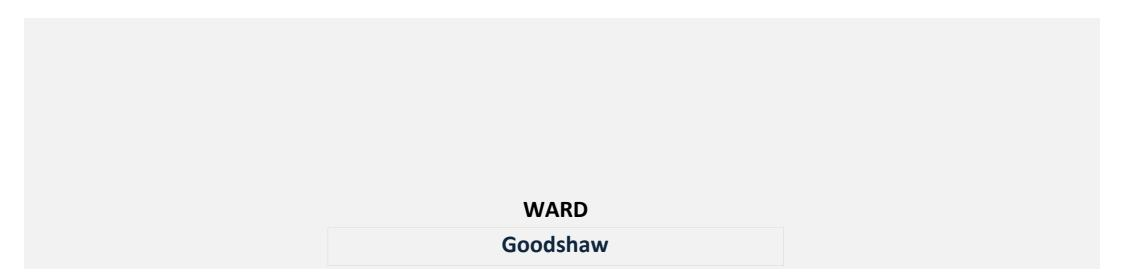
0

27 Delivery (11 to 15 years)

Delivery (next 5 years)

O Delivery (6 to 10 years)

16 August 2018 Page 393 of 1050



16 August 2018 Page 394 of 1050

GENERAL INFORMATION

Site Ref SHLAA16192 Most Recent Source SHLAA 2015 Site Gross Area (ha) 0.49
Site Name Land To Rear Of Lyndale Scout Hut, Crawshawbooth
Greenfield versus Brownfield Greenfield Designations None
Site Location - Urban Area, Countryside or Green Belt Urban Boundary
Current Land Use Small holding / keeping of farm animals
Characteristics of the site reducing the development area None
Area available for development 0.49 Net Development Area (ha) 0.44 Density 30 dwellings per hectare Crown Copyright. Licence no.: 10002329
Yield calculated 13 Yield proposed by applicant Current planning permission
AVAILABILITY
Land ownership single ownership
Comments Private ownership
Intentions of landowner intentions unknown or not willing to release the site
Comments Intentions unknown
Legal constraints / ownership issues no legal or ownership constraints known
Comments
SUITABILITY
Topography gradient present but can be mitigated
Comments Site sloping westwards with a flat section to the west
Vehicular access good access or adjacent to road
Comments
Distance to strategic road network between 1.5km (approximately 1 mile) and 5.5km (approximately 3.5 miles)
Comments 4.6km to A56/A682 junction
Access by public transport high frequency bus service (half hourly or more frequent) within 400m (0.24 miles)
Comments 215m to bus stop with half-hourly service (X43)
Access to primary school access within 1.5km (approximately 1 mile)

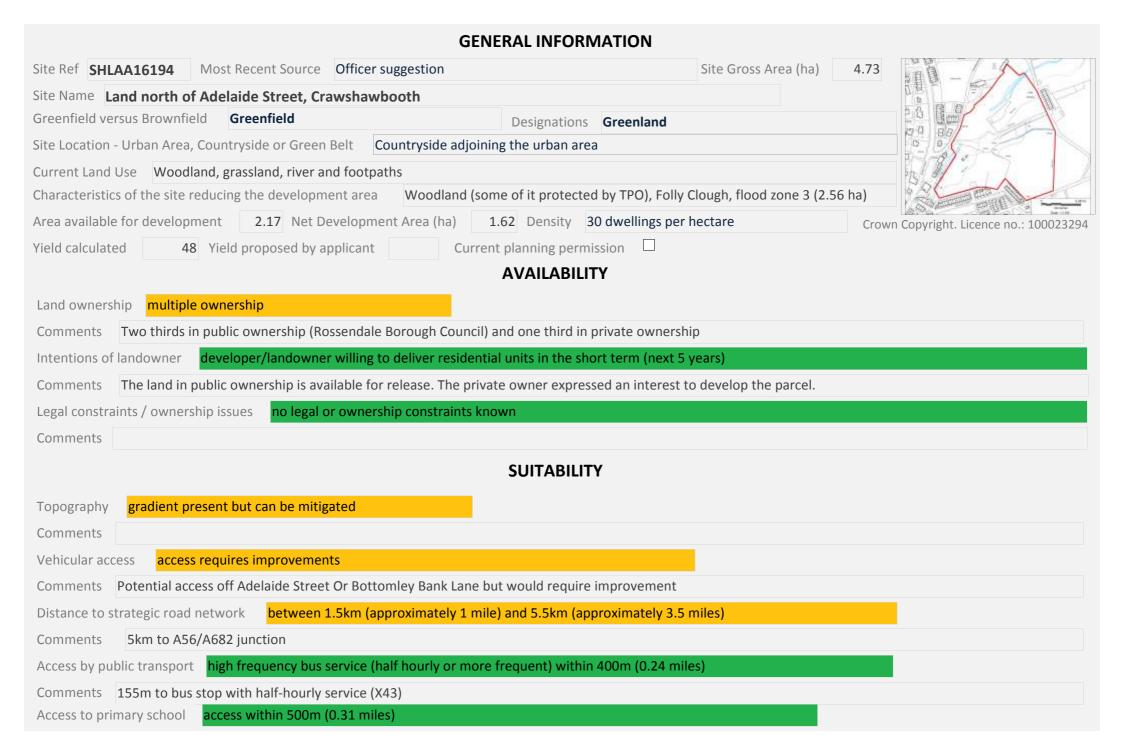
16 August 2018 Page 395 of 1050

Comments 690m to Crawshawbooth Primary
Access to secondary school access within 5km (approximately 3 miles)
Comments 2km to nearest GP at St James Medical centre
Access to GP surgery access within 3km (1.8 miles)
Comments 1.9km to nearest GP
Access to a local centre or convenience shop access within 500m (0.31 miles)
Comments 255m to Premier convenience store
Access to a park or play area access within 300m (0.18 miles)
Comments 145m to playground on Hill Street
Flood risk flood zone 1 or low surface water flood risk
Comments Flood zone 1
Ecological value not located in or adjacent to a Biological Heritage Site, Local Geodiversity Site or Core Area or Stepping Stone areas
Comments
Recreational value presence of Public Rights Of Way or informal use
Recreational value comme Public right of way along the southern boundary of the site
Heritage assets site does not contain or adjoin a Listed Building and site is not within or adjoins a Conservation Area
Comments Rakefoot Methodist Church is in the vicinity but not adjoining the site
Landscape value low landscape impact
Comments Settled Valleys and Industrial Age
Land contamination no known issues
Comments
Mineral sterilisation if entirely within or partly within a Mineral Safeguarding Area or surface coal area
Comments May require further site investigation
Land instability if no known issues and situated in a low risk development area
Comments
Proximity to dangerous structures not within any HSE consultation zones
Comments

16 August 2018 Page 396 of 1050

Bad neighbour site in residential or retail area
Comments
Constraints due to utilities no known utilities infrastructure on site
Comments
ACHIEVABILITY
Extra costs of development no extra costs to what is normally required (e.g. planning conditions, affordable housing, planning obligations)
Comments No extra costs identified
Market are high value market area (£190 to £210/sqm)
Comments
CONCLUSION
Availability summary Available in medium to long term
Justification The intentions of the landowner are unknown, therefore the site is not currently available, but can become available in the future.
Suitability summary Suitable now
Justification No major constraints have been identified on site therefore the site is considered suitable for a housing development.
Viability and achievability summary Achievable in medium to long term
The development is considered viable as no extra costs have been identified, plus the site is within a high value market area. No developer has come forward therefore the site is likely to be achieved in the medium term.
Conclusion Developable in the medium to long term (within 6 to 10 years, or after 10 years)
The site is suitable in the short term, however the intentions of the landowner are unknown therefore the site is not currently available but can become available in the future. The development is considered viable but it islikely to be achievable in the medium to long term.
Delivery (next 5 years) 0 Delivery (6 to 10 years) 0 Delivery (11 to 15 years) 13

16 August 2018 Page 397 of 1050



16 August 2018 Page 398 of 1050

Comments 380m to Crawshawbooth Primary
Access to secondary school access within 5km (approximately 3 miles)
Comments 2350m to Alder Grange School
Access to GP surgery access within 3km (1.8 miles)
Comments 1950m to nearest GP
Access to a local centre or convenience shop access within 500m (0.31 miles)
Comments 425 to Pleasant View convenience store
Access to a park or play area access within 1.5km (approximately 1 mile)
Comments 385m to play area on Hill Street
Flood risk more than 50% in flood zone 2 or affected by medium surface water flood risk, or more than 10% in flood zone 3 or affected by high surface water flood risk
Comments Parts of the site are within flood zone 3 and 2 and also at high and medium risk, but those areas have been excluded from the development area.
Ecological value located in a Biological Heritage Site, Local Geodiversity Site or Core Area or Stepping Stone areas
Comments Grassland and Woodland Stepping Stone and Stepping Stone Habitat
Recreational value presence of Public Rights Of Way or informal use
Recreational value comme Public right of way along the southern and eastern boundaries and informal footpaths through the site
Heritage assets site does not contain or adjoin a Listed Building and site is not within or adjoins a Conservation Area
Comments
Landscape value low landscape impact
Comments Settled Valleys and Industrial Age
Land contamination potential contamination issues or known issues but capable of remediation
Comments The wooded area of the site has potential land contamination.
Mineral sterilisation if entirely within or partly within a Mineral Safeguarding Area or surface coal area
Comments May require further site investigation
Land instability if no known issues and situated in a low risk development area
Comments
Proximity to dangerous structures not within any HSE consultation zones
Comments

16 August 2018 Page 399 of 1050

Bad neighbour site in residential or retail area
Comments Residential properties, fields and school playing field
Constraints due to utilities no known utilities infrastructure on site
Comments
ACHIEVABILITY
Extra costs of development if some extra costs required
Comments Ecological assessment and access improvements.
Market are high value market area (£190 to £210/sqm)
Comments
CONCLUSION
Availability summary Available now
Justification 40% of the site within RBC ownership is available for development, the landowner owning the remaining 60% of the developable area expressed an interest to develop the site. The whole developable area can become available in the short term.
Suitability summary Suitable in medium to long term
The site is within a grassland and woodland stepping stone habitat, therefore those habitats should be protected and have been excluded from the area available for development. The grassland area to the east is a corridor. Access via Bottomley Bank Lane is poor and requires improvement. Some constraints are associated with the site however, part of the site (the grassland area to the east) can become suitable for housing development if the issues identified (e.g. vehicular access, ecological value) are adequately addressed.
Viability and achievability summary Achievable in medium to long term
Justification Extra costs have been identified, however the site is within a high value market area, therefore the development is considered viable. No developers have expressed an interest to develop the site, therefore the development is likely to be achievable in the medium term rather than the short term.
Conclusion Developable in the medium to long term (within 6 to 10 years, or after 10 years)
Justification The developable area (grassland area to the east) is considered available now, and can become suitable if the vehicular access is improved. The development is considered achievable in the medium term.
Delivery (next 5 years) 0 Delivery (6 to 10 years) 48 Delivery (11 to 15 years) 0

16 August 2018 Page 400 of 1050

GENERAL INFORMATION

Site Ref SHLAA16195 Most Recent Source Call for sites 2016 (CFDS11) Site Gross Area (ha) 0.77
Site Name Site of former Hawthorn Mill, Folly Clough, Crawshawbooth
Greenfield versus Brownfield Greenfield Designations None
Site Location - Urban Area, Countryside or Green Belt Countryside NOT adjoining the urban area
Current Land Use Grassland and wooded area with an access road. Former Hawthorn Mill demolished and area naturally regenerated.
Characteristics of the site reducing the development area Woodland and partly protected by TPO
Area available for development 0.23 Net Development Area (ha) 0.23 Density 30 dwellings per hectare Crown Copyright. Licence no.: 100023294
Yield calculated 7 Yield proposed by applicant Current planning permission
AVAILABILITY
Land ownership single ownership
Comments Private ownership
Intentions of landowner developer/landowner willing to deliver residential units in the short term (next 5 years)
Comments The site owner commented that the site can be made immediately available for development during the Call for Site 2016.
Legal constraints / ownership issues no legal or ownership constraints known
Comments
SUITABILITY
Topography gradient present but can be mitigated
Comments
Vehicular access access requires improvements
Comments Poor access via a narrow lane off Goodshaw Lane
Distance to strategic road network between 1.5km (approximately 1 mile) and 5.5km (approximately 3.5 miles)
Comments 5.5km to A56/A682 junction
Access by public transport no bus services within 400m (0.24 miles)
Comments 640m to bus stop on Burnley Road with an half-hourly service (X43)
Access to primary school access within 500m (0.31 miles)

16 August 2018 Page 401 of 1050

Comments	210m to Crawshawbooth Primary
Access to se	condary school access within 5km (approximately 3 miles)
Comments	2560m to Alder Grange School
Access to GF	surgery access within 3km (1.8 miles)
Comments	2420m to nearest GP
Access to a l	ocal centre or convenience shop access within 1.5km (approximately 1 mile)
Comments	750m to "Premier" convenience store on Burnley Road
Access to a p	ark or play area access within 300m (0.18 miles)
Comments	220m to play area at Crawshawbooth Primary School
Flood risk	less than 50% in flood zone 2 or affected by medium surface water flood risk
Comments	Less than 50% is at medium risk of surface water flooding. The site also adjoins Folly Clough and more than 50% of the site is at low risk of surface water flooding.
Ecological va	lue located in a Biological Heritage Site, Local Geodiversity Site or Core Area or Stepping Stone areas
Comments	75% of the site is within a Woodland Stepping Stone Habitat and 25% is within a Grassland Stepping Stone. An Important Wildlife Site is situated to the south the site.
Recreationa	value presence of Public Rights Of Way or informal use
Recreationa	value comme A public right of way goes through the site
Heritage ass	site does not contain or adjoin a Listed Building and site is not within or adjoins a Conservation Area
Comments	St Mary and All Saints is a listed building on Goodshaw Lane and the Old Baptist Church also on Goodshaw Lane is listed grade II* building. There are not adjoining the site.
Landscape v	alue medium landscape impact
Comments	Enclosed Uplands and Settled Valleys
Land contan	ination potential contamination issues or known issues but capable of remediation
Comments	About 50% of the site has potential land contamination
Mineral ster	lisation if entirely within or partly within a Mineral Safeguarding Area or surface coal area
Comments	May require further site investigation
Land instabi	if no known issues and situated in a low risk development area
Comments	

16 August 2018 Page 402 of 1050

Proximity to	dangerous structures not within any HSE consultation zones
Comments	
Bad neighbo	ur site in residential or retail area
Comments	
Constraints	due to utilities no known utilities infrastructure on site
Comments	
	ACHIEVABILITY
Extra costs of	development if some extra costs required
Comments	Access improvement. Ecological, landscape and flood risk assessment. Land contamination survey.
Market are	high value market area (£190 to £210/sqm)
Comments	
	CONCLUSION
Availability su	ummary Available now
Justification	The landowner has submitted the site via the Call for Sites (March 2016) for a housing development. The site is immediately available.
Suitability su	mmary Not suitable
Justification	The vehicular access is poor, as it is via track off Goodshaw Lane. The site is situated more than 3.5 miles from a strategic road and is more than 600m away from a bus stop. However the bus stop is still accessible within walking distance. The primary school, play area and village store are accessible within walking distances. However, the doctor surgery and secondary school are not accessible within walking distances but can be accessed by public transport. About 10% of the site is at medium risk of surface water flooding and the site adjoins Folly Clough that runs along its southern boundary. A flood risk assessment would be required. The site has ecological value of county importance as it is located within a woodland and grassland stepping stone areas (respectively 75% and 25% of the site) identified on the lancashire ecological network maps. A public right of way runs through the site. The site is partly within Enclosed Uplands, therefore a landscape assessment is recommended. Also, about 50% of the site (the footprint of the former Hawthorn mill) has potential land contamination issues and therefore a land contamination survey is required. In relation to the above, the site is not considered suitable for housing development.
Viability and	achievability summary Achievable now
Justification	There are extra costs associated with the development, but the site is within a high value market assessment, so the development is considered viable. The landowner is willing to develop the site, therefore the site is achievable in the short term.
Conclusion	Not developable or not to be included in the SHLAA
Justification	The site is available now and the development is considered viable and achievable in the short term. However, the site is not considered suitable for a housing

16 August 2018 Page 403 of 1050

development, in particular due to its ecological value.

Delivery (next 5 years) 0 Delivery (6 to 10 years) 0 Delivery (11 to 15 years) 0

16 August 2018 Page 404 of 1050

GENERAL INFORMATION

Site Ref SHLAA16196 Most Recent Source Officer suggestion	Site Gross Area (ha) 1.86
Site Name Land east of Goodshaw Lane, Crawshawbooth	
Greenfield versus Brownfield Greenfield Designations None	Constitution of Constitution o
Site Location - Urban Area, Countryside or Green Belt Countryside adjoining the urban area	
Current Land Use Grassland, grazing fields, houses and access roads to properties further up the hil	
Characteristics of the site reducing the development area Intentions of the landowners unknown Exclusion of dwellings and private gardeness.	
Area available for development 0.61 Net Development Area (ha) 0.54 Density 30 dwelli	lings per hectare Crown Copyright. Licence no.: 10002329
Yield calculated 16 Yield proposed by applicant Current planning permission	
AVAILABILITY	
Land ownership multiple ownership	
Comments Partly public (30%) and partly unknown ownership	
Intentions of landowner developer/landowner willing to deliver residential units in the short term	n (next 5 years)
Comments Northern part in public ownership can be released for development. The intentions of	f the landowner are unknown regarding the privately owned parcels.
Legal constraints / ownership issues no legal or ownership constraints known	
Comments	
SUITABILITY	
Topography flat site or very gentle slope	
Comments	
Vehicular access access requires improvements	
Comments Moderate access off Goodshaw Lane which is a narrow lane	
Distance to strategic road network greater than 5.5km (approximately 3.5 miles)	
Comments 6.1km / 3.7 miles to A56/A682 junction	
Access by public transport high frequency bus service (half hourly or more frequent) within 400m ((0.24 miles)
Comments 390m to bus stop on Burnley Road with an half-hourly service (X43)	
Access to primary school access within 500m (0.31 miles)	

16 August 2018 Page 405 of 1050

Comments 400m to Crawshawbooth Primary
Access to secondary school access within 5km (approximately 3 miles)
Comments 2360m to Alder Grange School
Access to GP surgery access within 3km (1.8 miles)
Comments 2220m to nearest GP
Access to a local centre or convenience shop access within 1.5km (approximately 1 mile)
Comments 1.2km to Premier village store on Burnley Road
Access to a park or play area access within 1.5km (approximately 1 mile)
Comments 400m to play area at Crawshawbooth Primary School
Flood risk flood zone 1 or low surface water flood risk
Comments Goodshaw Lane is at high and medium risk of surface water flood risk
Ecological value adjacent to a SSSI, LNR, Biological Heritage Site, Local Geodiversity Site or Core Area or Stepping Stone areas
Comments Site adjoins Goodshaw Baptist Chapel Grounds which is a Biological Heritage Site and also a grassland Core Area.
Recreational value presence of Public Rights Of Way or informal use
Recreational value comme Various public rights of way going through the site
Heritage assets site contains or adjoins a Listed Building
Comments The site adjoins two Listed Buildings: Old Baptist Church (grade II*) and St Mary's and All Saints
Landscape value medium landscape impact
Comments Enclosed uplands and Settled Valleys
Land contamination no known issues
Comments
Mineral sterilisation if entirely within or partly within a Mineral Safeguarding Area or surface coal area
Comments May require further site investigation
Land instability if severe instability issues or entirely or partly within a high risk development area
Comments May require further site investigation or a coal mining risk assessment
Proximity to dangerous structures not within any HSE consultation zones

16 August 2018 Page 406 of 1050

Comments		
Bad neighbo	site in residential or retail area	
Comments		
Constraints	due to utilities no known utilities infrastructure on site	
Comments	Waste water structures underneath the roads, therefore not a constraint for development	
ACHIEVADILITY		

ACHIEVABILITY

Extra costs of development if some extra costs required Comments Coal risk assessment. Heritage impact assessment. Landscape assessment. high value market area (£190 to £210/sqm) Market are Comments

CONCLUSION

Availability summary Available now

Justification The northern part of the site is in public ownership and is available for development.

Suitability summary Suitable in medium to long term

Justification The vehicular access off Goodshaw Lane is poor as it is a narrow lane. It will require approval from LCC Highways. The site is situated 3.7 miles away from a strategic road but has good access to an half-hourly bus service. The nearest primary school and play area are within walking distances while the other locla services are situated further away. The site adjoins a Biological Heritage Site, and the development should not have any negative effect on this protected site. Various public right of way are going through the site and should be maintained as far as possible. The site adjoins two Listed Buildings, one of them being of grade II*, so a Heritage Impact Assessment is required to ensure the development does not negatively affect the setting of the listed buildings and the character of the local area. Part of the site is within Enclosed Uplands, therefore a landscape assessment is recommended. The northern part of the site is within a high risk development area, so a coal mining risk assessment will be thought after. Several constraints have been identified, however depending on the scheme

proposed and the findings of the assessments, there is a potential for the constraints to be overcome in the future.

Viability and achievability summary Achievable now

Justification There are extra costs identified with the development, however the site is within a high value development area, therefore the development is considered viable. A developer has expressed an interest in developing part of the site, so development can be achieved in the short term.

Developable in the medium to long term (within 6 to 10 years, or after 10 years) Conclusion

Justification 30% of the site is available for development. Several constraints have been identified (e.g. high risk development area for coal, landscape value, heritage assets and biological heritage site adjoining the land) but the constraints can be overcome in the future and the site can become suitable in the long term. The development is considered viable now and achievable in the short term, as a developer has expressed an interest. Overall, the site is developable in the medium

Page 407 of 1050 16 August 2018

to long term.

Delivery (next 5 years) 0 Delivery (6 to 10 years) 16 Delivery (11 to 15 years) 0

16 August 2018 Page 408 of 1050

GENERAL INFORMATION

Site Ref SHLAA16197 Most Recent Source SHLAA 2015	Site Gross Area (ha)	0.86
Site Name Land Adjacent Laburnum Cottages, Crawshawbooth		GIOCHIA GOODSHAW D
Greenfield versus Brownfield Greenfield Des	gnations Greenland	S SCHOOL CHAPEL ()
Site Location - Urban Area, Countryside or Green Belt		
Current Land Use Grassland and footpaths		3 3 3 3 3 3 3 3 3
Characteristics of the site reducing the development area None		
Area available for development 0.86 Net Development Area (ha) 0.77	ensity 30 dwellings per hectare	Crown Copyright. Licence no.: 10002329
Yield calculated 23 Yield proposed by applicant Current plant	ing permission \Box	
AVA	ILABILITY	
Land ownership single ownership		
Comments Public ownership (RBC)		
Intentions of landowner developer/landowner willing to deliver residential units	in the short term (next 5 years)	
Comments The landowner is willing to release the site for development.		
Legal constraints / ownership issues no legal or ownership constraints known		
Comments		
SUI	TABILITY	
Topography gradient present but can be mitigated		
Comments Western part of the site is flat while eastern part slopes upward from	west to east	
Vehicular access access requires improvements		
Comments Average access via Church Street (on street parking)		
Distance to strategic road network between 1.5km (approximately 1 mile) and	.5km (approximately 3.5 miles)	
Comments 5.5km / 3.5 miles to A56/A682 junction		
Access by public transport high frequency bus service (half hourly or more frequency	nt) within 400m (0.24 miles)	
Comments 335m to bus stope with half-hourly service (X43)		
Access to primary school access within 500m (0.31 miles)		

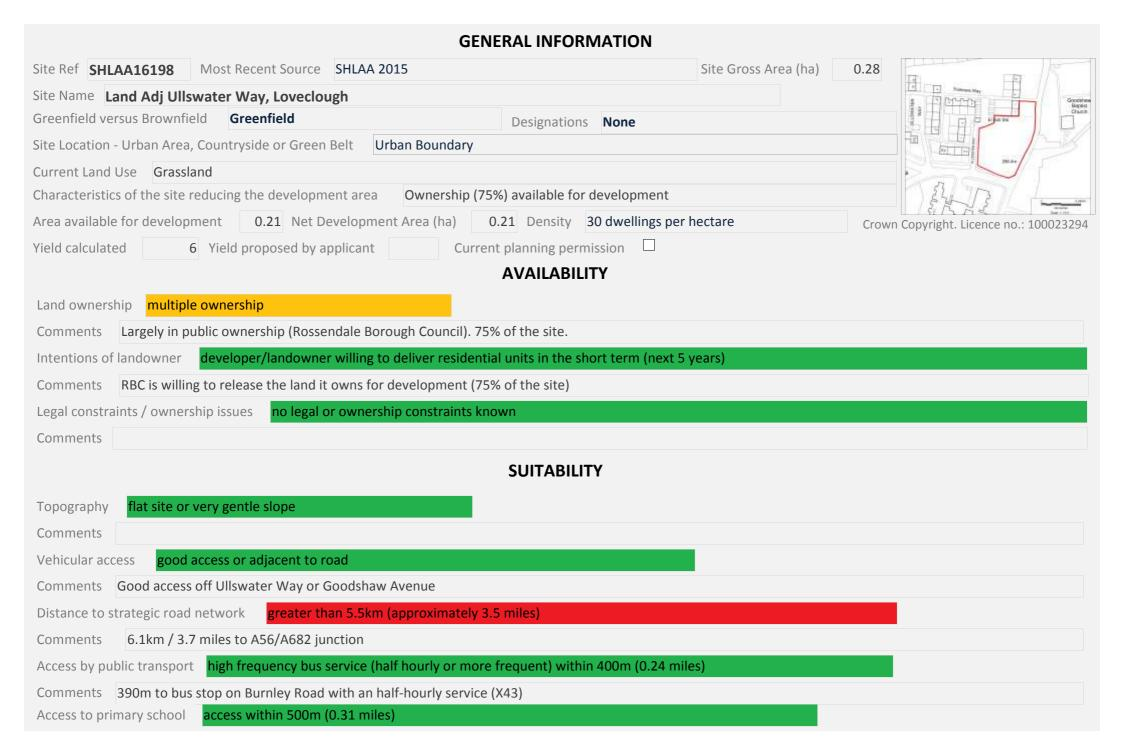
16 August 2018 Page 409 of 1050

Comments 200m to Crawshawbooth Primary School
Access to secondary school access within 5km (approximately 3 miles)
Comments 2550m to Alder Grange School
Access to GP surgery access within 3km (1.8 miles)
Comments 2410m to nearest GP
Access to a local centre or convenience shop access within 500m (0.31 miles)
Comments 150m to Pleasant View convenience store on Burnley Road (in front of Spring Street)
Access to a park or play area access within 1.5km (approximately 1 mile)
Comments 800m to play area on Hamer Avenue
Flood risk flood zone 1 or low surface water flood risk
Comments
Ecological value not located in or adjacent to a Biological Heritage Site, Local Geodiversity Site or Core Area or Stepping Stone areas
Comments
Recreational value presence of Public Rights Of Way or informal use
Recreational value comme
Heritage assets site contains or adjoins a Listed Building
Comments The site is 60m away from St Mary's and All Saints Church which is a listed building
Landscape value low landscape impact
Comments
Land contamination potential contamination issues or known issues but capable of remediation
Comments Eastern part of the site has potential land contamination issues
Mineral sterilisation not within a Mineral Safeguarding Area or surface coal area
Comments
Land instability if no known issues and situated in a low risk development area
Comments
Proximity to dangerous structures not within any HSE consultation zones
Comments

16 August 2018 Page 410 of 1050

Bad neighbour site in residential or retail area
Comments
Constraints due to utilities no known utilities infrastructure on site
Comments Waste water structure beneath Church Street
ACHIEVABILITY
Extra costs of development if some extra costs required
Comments Heritage impact assessment. Land contamination survey.
Market are high value market area (£190 to £210/sqm)
Comments
CONCLUSION
Availability summary Available now
Justification The site is in public ownership and is available for development.
Suitability summary Suitable now
The site slopes westwards to a flat area behind Laburnum Cottages. The site is accessible via Church Street, however, the street is congested due to on-street parking. The site has good access to public transport and to local services either by foot or by bus. The site is informally used as a recreational area, however a play area situated on Hamer Avenue is situated within 800m. The site is situated 60m away from St Mary's and All Saints Church, therefore an heritage impact assessment will be required to ensure the scheme does not alter the setting of the listed building and the character of the local area. There is potential land contamination on the eastern part of the site, so a land contamination survey is needed prior to development. The site is considered suitable in the short term, provided that it does not affect the setting of St Mary's and All Saints Church and that adequate land remediation is undertaken if land contamination is found.
Viability and achievability summary Achievable now
Justification There are extra costs associated with the development, but since the site is situated in a high value market area, the development is considered viable. The developemnt is considered achievable in the short term.
Conclusion Deliverable in the next 5 years
The site is available now and is considered suitable for a housing development in the short term provided that the scheme does not affect the setting of St Mary's and All Saints Church situated in the vicinity and adequate land remediation is carried out if land contamination is found during the land contamination survey. The development is viable and achievable in the short term.
Delivery (next 5 years) 23 Delivery (6 to 10 years) 0 Delivery (11 to 15 years) 0

16 August 2018 Page 411 of 1050



16 August 2018 Page 412 of 1050

Comments 415m to Crawshawbooth Primary
Access to secondary school access within 5km (approximately 3 miles)
Comments 2980m to Alder Grange School
Access to GP surgery access within 3km (1.8 miles)
Comments 2840m to nearest GP
Access to a local centre or convenience shop access within 1.5km (approximately 1 mile)
Comments 1.2km to Premier village store on Burnley Road
Access to a park or play area access within 1.5km (approximately 1 mile)
Comments 415m to nearest play area
Flood risk flood zone 1 or low surface water flood risk
Comments Goodshaw Lane at high risk of surface water flooding
Ecological value adjacent to a SSSI, LNR, Biological Heritage Site, Local Geodiversity Site or Core Area or Stepping Stone areas
Comments Site adjoins (on the other side of Goodshaw Lane) Goodshaw Baptist Chapel Grounds which is a Biological Heritage Site and also a grassland Core Area.
Recreational value no recreational value
Recreational value comme
Heritage assets site contains or adjoins a Listed Building
Comments The site adjoins the Old Baptist Church (grade II*) and is situated in the vicinity of St Mary's and All Saints Church
Landscape value low landscape impact
Comments
Land contamination no known issues
Comments
Mineral sterilisation if entirely within or partly within a Mineral Safeguarding Area or surface coal area
Comments May require further site investigation
Land instability if severe instability issues or entirely or partly within a high risk development area
Comments May require further site investigation or a coal mining risk assessment
Proximity to dangerous structures not within any HSE consultation zones
Comments

16 August 2018 Page 413 of 1050

Bad neighbour site in residential or retail area
Comments
Constraints due to utilities no known utilities infrastructure on site
Comments
ACHIEVABILITY
Extra costs of development if some extra costs required
Comments Heritage Impact Assessment. Coal risk assessment.
Market are high value market area (£190 to £210/sqm)
Comments
CONCLUSION
Availability summary Available now
Justification 75% of the site is in public ownership and is available for development.
Suitability summary Suitable now
The site is relatively flat and has good vehicular access. It is situated 3.7 miles away from a strategic road but it has good access to public transport. The primary school and play area are accessible within walking distance, while the other services can be accessed by bus. The site adjoins a Biological Heritage Site which is also a grassland Core Area on the lancashire ecological network map. The development should not affect the ecological value of this site. The is also adjoining a listed building grade II* (Old Baptist Church), therefore an heritage impact assessment is needed to ensure the setting of the listed building and the character of the local area are protected. A small strip of land is within the Coal Authority high development risk area, therefore a coal risk assessment is recommended. The site is considered suitable in the short term, provided that the heritage impact assessment shows that the development will not affect the setting of the Old Baptist Church and that the coal risk assessment shows there is no issues in terms of coal sterilisation.
Viability and achievability summary Achievable now
Justification There are extra costs associated with a potential development, however, since the site is within a high value market area, the development is considered viable. A developer has expressed an interest in developing the site, therefore the development is considered achievable in the short term.
Conclusion Deliverable in the next 5 years
75% of the site is available now, and the site is considered suitable in the short term provided the development does not affect the setting of the Old Baptist Church (listed building grade II*) and does not sterilise potential coal resource. The development is viable and can be achieved in the short term as a developer has expressed interest.
Delivery (next 5 years) 6 Delivery (6 to 10 years) 0 Delivery (11 to 15 years) 0

16 August 2018 Page 414 of 1050

GENERAL INFORMATION

Site Ref SHLAA16199 Most Recent Source SHLAA 2015 Site Gross Area (h	
Site Name Thirlmere Way, Goodshaw Chapel	Biagon and Biagon
Greenfield versus Brownfield Greenfield Designations None	
Site Location - Urban Area, Countryside or Green Belt	D D DOWN
Current Land Use Grassland / open space	Dan Dan
Characteristics of the site reducing the development area None	
Area available for development 0.4 Net Development Area (ha) 0.36 Density 30 dwellings per hectare	Crown Copyright. Licence no.: 100023294
Yield calculated 11 Yield proposed by applicant Current planning permission	
AVAILABILITY	
Land ownership single ownership	
Comments Private ownership (Housing Association)	
Intentions of landowner landowner willing to sell the site or to deliver residential units in the medium to long term	
Comments	
Legal constraints / ownership issues ownership constraints or ransom strip issues that can be resolved in the medium to long	g term
Comments Rights granted and leases associated with the land title	
SUITABILITY	
Topography flat site or very gentle slope	
Comments	
Vehicular access good access or adjacent to road	
Comments Access off Ullswater Way and Goodshaw Lane	
Distance to strategic road network greater than 5.5km (approximately 3.5 miles)	
Comments 5.8km / 3.6 miles to A56/A682 junction	
Access by public transport no bus services within 400m (0.24 miles)	
Comments 450m to bus stop with an half-hourly service (X43)	
Access to primary school access within 1.5km (approximately 1 mile)	

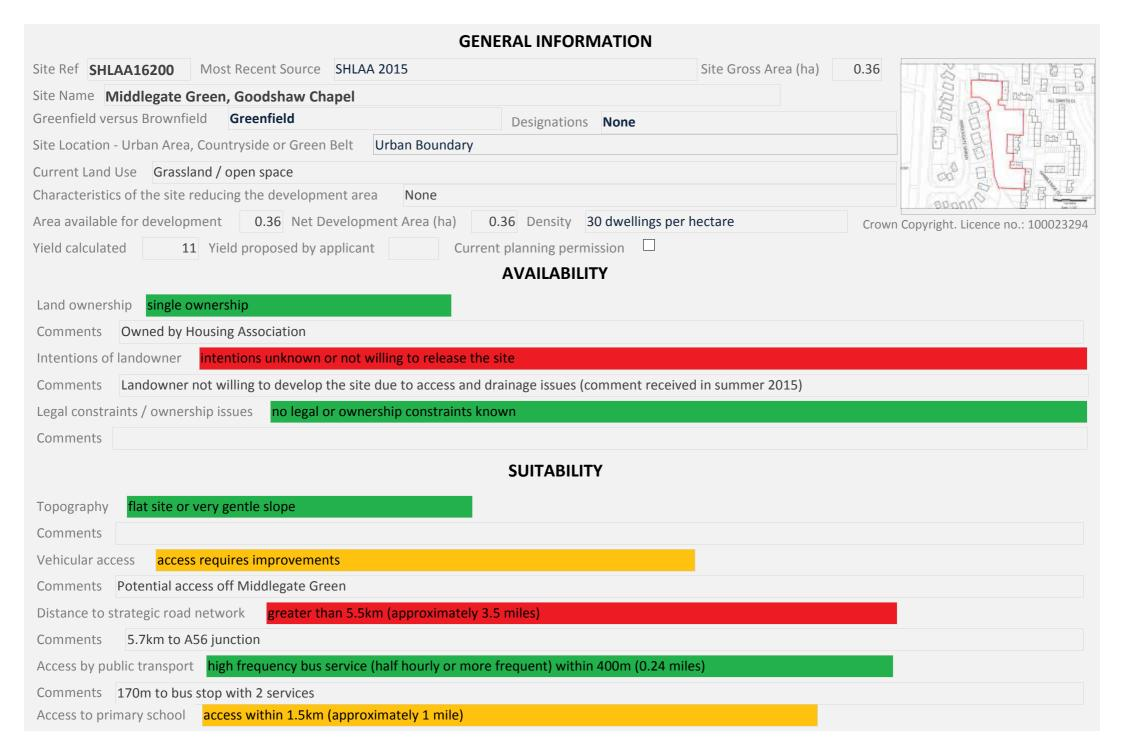
16 August 2018 Page 415 of 1050

Comments 515m to Crawshawbooth Primary		
Access to secondary school access within 5km (approximately 3 miles)		
Comments 3080m to Alder Grange School		
Access to GP surgery access within 3km (1.8 miles)		
Comments 2940m to nearest GP		
Access to a local centre or convenience shop access within 1.5km (approximately 1 mile)		
Comments 620m to Pleasant View store on Burnley Road		
Access to a park or play area access within 1.5km (approximately 1 mile)		
Comments 515m to play area at Crawshawbooth primary school		
Flood risk flood zone 1 or low surface water flood risk		
Comments Goodshaw Lane is at high and medium risk of surface water flooding		
Ecological value adjacent to a SSSI, LNR, Biological Heritage Site, Local Geodiversity Site or Core Area or Stepping Stone areas		
Comments Site adjoins (on the other side of Goodshaw Lane) Goodshaw Baptist Chapel Grounds which is a Biological Heritage Site and also a grassland Core Area.		
Recreational value presence of Public Rights Of Way or informal use		
Recreational value comme Informal use by residents		
Heritage assets site contains or adjoins a Listed Building		
Comments The site adjoins the Old Baptist Church (grade II*) and is situated in the vicinity of St Mary's and All Saints Church		
Landscape value low landscape impact		
Comments		
Land contamination no known issues		
Comments		
Mineral sterilisation if entirely within or partly within a Mineral Safeguarding Area or surface coal area		
Comments May require further site investigation		
Land instability if no known issues and situated in a low risk development area		
Comments		
Proximity to dangerous structures not within any HSE consultation zones		
Comments		

16 August 2018 Page 416 of 1050

Bad neighbo	ur site in residential or retail area
Comments	
Constraints	due to utilities no known utilities infrastructure on site
Comments	Waste water infrastructure beneath Ullswater Way and Goodshaw Lane
	ACHIEVABILITY
Extra costs of	development if some extra costs required
Comments	Heritage impact assessment
Market are	high value market area (£190 to £210/sqm)
Comments	
	CONCLUSION
Availability su	ummary Available now
Justification	The site is owned by a housing association and is considered available for development.
Suitability sui	mmary Suitable now
Justification	The site slopes gently westwards and has a fair vehicular access from Ullswater Way and Goodshaw Lane. It is situated 3.6 miles away from a strategic road and more than 400m form a bus stop. However the bus stop on Burnley Road is still within walking distance (450m) and provides access to a half-hourly service. A primary school, play area and local store are available within walking distance while the secondary school and GP surgery can be accessed by bus. The site adjoins (on the other side of Goodshaw Lane) a Biological Heritage Site. The site is thought to be informally used for recreation purposes by local residents, however, other amenity grassland spaces are available in the vicinity and the play area at Crawshawbooth Primary School is within walking distance. The site adjoins the Old Baptist Church which is a listed building grade II*, thus an heritage impact assessment is needed to ensure the development has no negative impact on the setting of the listed building. The site is considered suitable in the short term provided that the development scheme does not negatively affect the setting of the Old Baptist Church and the ecological value of the Biological Heritage Site.
Viability and	achievability summary Achievable now
Justification	An heritage impact assessment is required prior to development, but no other extra costs have been identified. The site is within a high value market area and is therefore considered viable. The developer owns the site therefore the site is considered achievable in the short term.
Conclusion	Deliverable in the next 5 years
Justification	The site is available now and suitable in the short term provided that the scheme does not affect the setting of the Old Baptist Church and does not affect the ecological value of the Biological Heritage Site situated on the other side of Goodshaw Lane. The development is viable and can be achieved in the short term since it is owned by a Housing Association. The site is considered suitable in the short term.
Delivery (nex	t 5 years) 11 Delivery (6 to 10 years) 0 Delivery (11 to 15 years) 0

16 August 2018 Page 417 of 1050



16 August 2018 Page 418 of 1050

Comments 590m to Crawshawbooth primary School
Access to secondary school access within 5km (approximately 3 miles)
Comments 3.2km to Alder Grange secondary school
Access to GP surgery access within 3km (1.8 miles)
Comments 2.8km to St James Medical Centre
Access to a local centre or convenience shop access within 500m (0.31 miles)
Comments 500m to convenience store (Pleasant View)
Access to a park or play area access within 1.5km (approximately 1 mile)
Comments 600m to Hamer Avenue play area
Flood risk less than 50% in flood zone 2 or affected by medium surface water flood risk
Comments Known drainage issues on site
Ecological value not located in or adjacent to a Biological Heritage Site, Local Geodiversity Site or Core Area or Stepping Stone areas
Comments
Recreational value presence of Public Rights Of Way or informal use
Recreational value comme
Heritage assets site does not contain or adjoin a Listed Building and site is not within or adjoins a Conservation Area
Comments Within 500m from St Mary and All Saints' Church and Goodshaw Chapel
Landscape value low landscape impact
Comments
Land contamination no known issues
Comments
Mineral sterilisation if entirely within or partly within a Mineral Safeguarding Area or surface coal area
Comments May require further site investigation
Land instability issues or entirely or partly within a high risk development area
Comments May require further site investigation or a coal mining risk assessment
Proximity to dangerous structures not within any HSE consultation zones
Comments

16 August 2018 Page 419 of 1050

Bad neighbour site in residential or retail area
Comments
Constraints due to utilities presence of utilities infrastructure on site that can affect development
Comments Presence of sewers on site
ACHIEVABILITY
Extra costs of development if some extra costs required
Comments Vehicular access improvements. Coal Mining Risk Assessment.
Market are high value market area (£190 to £210/sqm)
Comments
CONCLUSION
Availability summary Not available
Justification The landowner is not willing to develop the site due to access and drainage issues.
Suitability summary Suitable in medium to long term
Justification There is a risk of flooding associated with surface water especially to the north and centre of the site. Access is also an issue, although there is a potential to access the site via Middlegate Green.
Viability and achievability summary Achievable in medium to long term
Justification The site is considered to be viable as it is situated in a high market area, however it is not considered achievable in the next 5 years as the landowner is not willing to develop the land in the short term.
Conclusion Not developable or not to be included in the SHLAA
Justification The site is not considered developable as it is not currently available for development.
Delivery (next 5 years) 0 Delivery (6 to 10 years) 0 Delivery (11 to 15 years) 0

16 August 2018 Page 420 of 1050

GENERAL INFORMATION

Site Ref SHLAA16201 Most Recent Source SHLAA 2015	Site Gross Area (ha)	1.69
Site Name Field Adjacent Goodshaw Lane/Gibhill Lane, Waterfoot		8 44
Greenfield versus Brownfield Greenfield Designations None		1 to 00 to 0
Site Location - Urban Area, Countryside or Green Belt Countryside adjoining the urban area		है है जाए
Current Land Use Field		ON THE REAL PROPERTY.
Characteristics of the site reducing the development area None		000 g mm
Area available for development 1.69 Net Development Area (ha) 1.52 Density 30 dwelling	gs per hectare	Crown Copyright. Licence no.: 100023294
Yield calculated 46 Yield proposed by applicant Current planning permission		
AVAILABILITY		
Land ownership multiple ownership		
Comments The site is divided in more than 20 plots on the Land Registry. Very unlikely to come forw	ward as a development site.	
Intentions of landowner intentions unknown or not willing to release the site		
Comments Intentions unknown.		
Legal constraints / ownership issues ownership constraints or ransom strip issues that can be resolved.	ed in the medium to long term	ı.
Comments The high number of landowners registered on the Land Registry (more than 20) reduces g	reatly the chance for the site t	o become available for development.
SUITABILITY		
Topography flat site or very gentle slope		
Comments		
Vehicular access access requires improvements		
Comments Access off Goodshaw Lane which is a single lane		
Distance to strategic road network greater than 5.5km (approximately 3.5 miles)		
Comments 6.2km /3.8 miles to A56/A682 junction		
Access by public transport no bus services within 400m (0.24 miles)		
Comments Approximately 550m to bus stop on Burnley Road with an half-hourly service (X43) via a s	steep hill	
Access to primary school access within 1.5km (approximately 1 mile)		

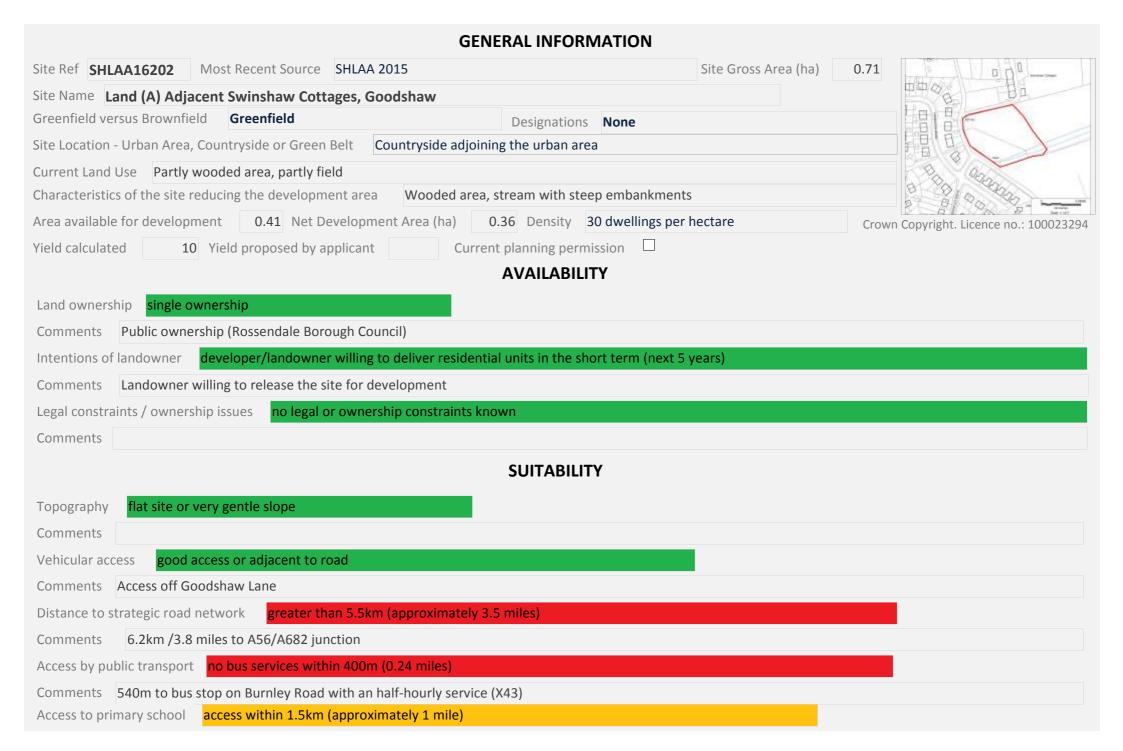
16 August 2018 Page 421 of 1050

Comments 720m to Crawshawbooth Primary School
Access to secondary school access within 5km (approximately 3 miles)
Comments 3280m to Alder Grange School
Access to GP surgery no access within 3km (1.8 miles)
Comments 3140m to nearest GP
Access to a local centre or convenience shop access within 1.5km (approximately 1 mile)
Comments 1km to Pleasant View local store (via a steep hill)
Access to a park or play area access within 1.5km (approximately 1 mile)
Comments 680m to nearest play area
Flood risk flood zone 1 or low surface water flood risk
Comments
Ecological value not located in or adjacent to a Biological Heritage Site, Local Geodiversity Site or Core Area or Stepping Stone areas
Comments Grassland Corridor
Recreational value no recreational value
Recreational value comme Public rights of way along the site's north and south boundaries but unlikely to eb affected by a development
Heritage assets site does not contain or adjoin a Listed Building and site is not within or adjoins a Conservation Area
Comments Old Baptist Church is a garde II* listed building situated 115m to the south but not directly adjoining the site
Landscape value medium landscape impact
Comments 50% in Enclosed Uplands & 50% in Settled Valleys
Land contamination no known issues
Comments
Mineral sterilisation if entirely within or partly within a Mineral Safeguarding Area or surface coal area
Comments May require further site investigation
Land instability if severe instability issues or entirely or partly within a high risk development area
Comments May require further site investigation or a coal mining risk assessment
Proximity to dangerous structures not within any HSE consultation zones
Comments

16 August 2018 Page 422 of 1050

Bad neighbor	ur site in residential or retail area
Comments	Residnetial properties to the west, fields to the north, east and south
Constraints of	lue to utilities no known utilities infrastructure on site
Comments	
	ACHIEVABILITY
Extra costs of	development if some extra costs required
Comments (Coal risk assessment, vehicular access improvements, landscape assessment
Market are	high value market area (£190 to £210/sqm)
Comments	
	CONCLUSION
Availability su	ımmary Not available
Justification	The site is divided in more than 20 plots, therefore the likeliness of this site to be available for development is very low. The site is not considered available.
Suitability sur	mmary Suitable in medium to long term
Justification	The site is relatively isolated from local services and has not a good access to bus services. Future residents are likely to rely on the use of private cars toc ommute and access services. The vehicualr access needs to be impoved as Goodshaw lane is a narrow lane. A landscape assessment is recommended as half of the site is situated in the Enclosed Uplands character type and has significant landscape value. Coal is present at the surface within the site and approximately half of the site is within the Coal Authority high development risk area, therefore a coal mining risk assessment is required. The site is not considred suitable now for residential use, but can be made suitable in the medium to long term if the constraints identified are adequaltely addressed.
Viability and a	achievability summary Achievable in medium to long term
Justification	Extra costs have ben identified in association with the development (e.g. vehicular improvement), however, since the site is within a high value market area, the development is considered viable. No developer has expressed an interest, so the delievrability is likely to be within the medium term.
Conclusion	Not developable or not to be included in the SHLAA
	The site is not available for decvelopment due to the fact that the site is divided in more than 20 plots with different ownerships. The site is not currently suitable due to constraints (e.g. vehicular access, relatively isolated from services, landscape value, Coal Auhoritry high risk development area). The site is not considered developable.
Delivery (next	t 5 years) 0 Delivery (6 to 10 years) 0 Delivery (11 to 15 years) 0

16 August 2018 Page 423 of 1050



16 August 2018 Page 424 of 1050

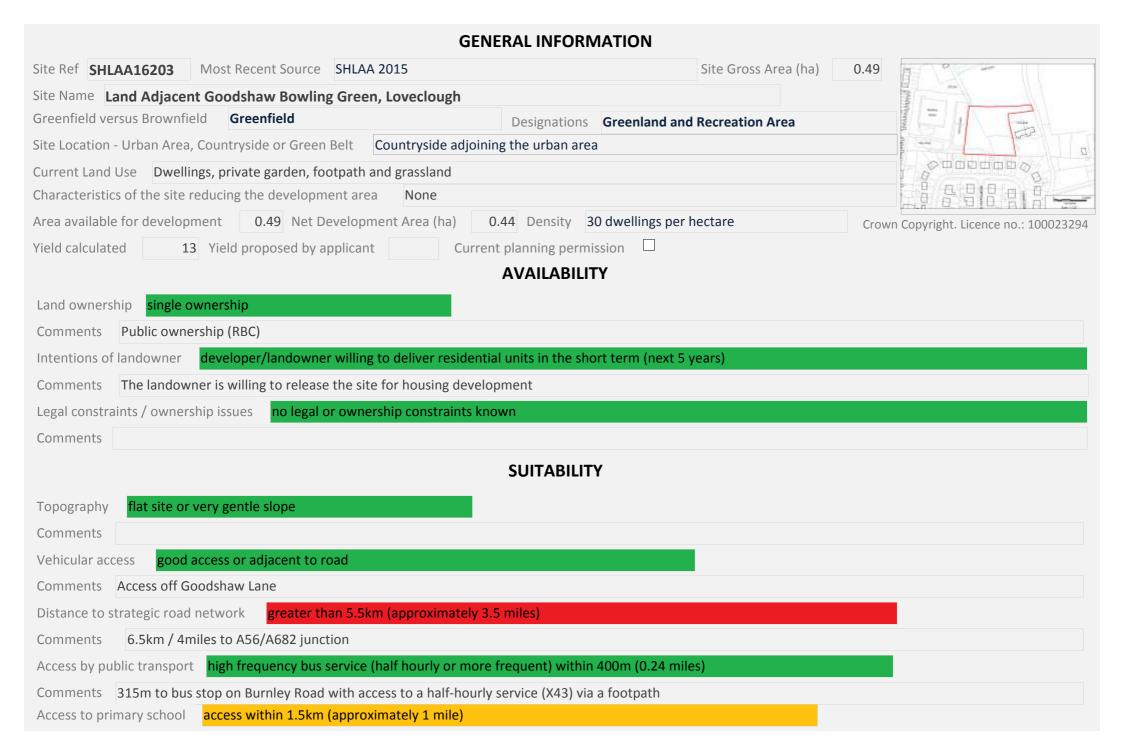
Comments 1000m to Crawshawbooth Primary School
Access to secondary school access within 5km (approximately 3 miles)
Comments 3280m to Alder Grange School
Access to GP surgery no access within 3km (1.8 miles)
Comments 3140m to nearest GP
Access to a local centre or convenience shop access within 1.5km (approximately 1 mile)
Comments 1km to Pleasant View local store
Access to a park or play area access within 1.5km (approximately 1 mile)
Comments 630m to Loveclough Park
Flood risk less than 50% in flood zone 2 or affected by medium surface water flood risk
Comments A stream goes through the site near the southern boundary. The area surrounding the stream is at medium risk of surface water flooding. The area has been excluded from the net developable area.
Ecological value not located in or adjacent to a Biological Heritage Site, Local Geodiversity Site or Core Area or Stepping Stone areas
Comments Grassland ecological corridor
Recreational value presence of Public Rights Of Way or informal use
Recreational value comme A public right of way goes through the site along the stream
Heritage assets site does not contain or adjoin a Listed Building and site is not within or adjoins a Conservation Area
Comments
Landscape value low landscape impact
Comments
Land contamination no known issues
Comments
Mineral sterilisation if entirely within or partly within a Mineral Safeguarding Area or surface coal area
Comments May require further site investigation
Land instability if severe instability issues or entirely or partly within a high risk development area
Comments May require further site investigation or a coal mining risk assessment
Proximity to dangerous structures not within any HSE consultation zones

16 August 2018 Page 425 of 1050

Comments	
Bad neighbour site in residential or retail area	
Comments	
Constraints due to utilities no known utilities infrastructure on site	
Comments	
ACHIEVABILITY	
Extra costs of development if some extra costs required	
Comments Coal risk assessment. Flood risk assessment.	
Market are high value market area (£190 to £210/sqm)	
Comments	
CONCLUSION	
Availability summary Available now	
Justification The site is in public ownership (RBC) and is currently available for development.	
Suitability summary Suitable in medium to long term	
The site slopes gently westwards and is accessible from Goodshaw Lane. It is situated 3.8 miles away from a strategic road and f stop. However, the bus stop is still within walking distance (540m) but via a steep path. Only Loveclough Park is within walking distance services are accessible by public transport. However, since the bus stop is situated 540m away via a steep path, future residents. The site is not in a sustainable location. A stream goes through the site therefore a flood risk assessment is recommended. The maintained. About 50% of the site is within a Coal Authority high risk development area, therefore a coal risk assessment is need Several constraints have been identified for the site (surface water flood risk and risk of coal sterilisation), however he site is conterm provided that those constraints can be adequately addressed.	distance from the site, other local sare likely to rely on private cars. public right of way should be ded to avoid coal sterilisation.
Viability and achievability summary Achievable in medium to long term	
Justification Some extra costs are identified with the development, but since the site is within a high value market assessment, the development developer has expressed an interest for the site, so it is likely to be achieved within the medium to long term.	nent is considered viable. No
Conclusion Developable in the medium to long term (within 6 to 10 years, or after 10 years)	
The site is in public ownership (RBC) and is available now. Some constraints have been identified (e.g. presence of coal undergroup the site with potential surface water flooding), however if the constraints can be overcome in the medium term. The development achievable in the medium to long term, once a developer comes forward.	
Delivery (next 5 years) 0 Delivery (6 to 10 years) 10 Delivery (11 to 15 years) 0	

16 August 2018 Page 426 of 1050

16 August 2018 Page 427 of 1050



16 August 2018 Page 428 of 1050

Comments 950m to Crawshawbooth Primary School
Access to secondary school access within 5km (approximately 3 miles)
Comments 3510m to Alder Grange School
Access to GP surgery no access within 3km (1.8 miles)
Comments 3370m to nearest GP
Access to a local centre or convenience shop access within 1.5km (approximately 1 mile)
Comments 1km to Pleasant View store on Burnley road east (near Edward St)
Access to a park or play area access within 300m (0.18 miles)
Comments Adjacent to Loveclough Park
Flood risk flood zone 1 or low surface water flood risk
Comments
Ecological value not located in or adjacent to a Biological Heritage Site, Local Geodiversity Site or Core Area or Stepping Stone areas
Comments
Recreational value presence of Public Rights Of Way or informal use
Recreational value comme Several public rights of way going through the site
Heritage assets site does not contain or adjoin a Listed Building and site is not within or adjoins a Conservation Area
Comments
Landscape value low landscape impact
Comments The independent landscape study (2015) concluded that the site is suitable for development with mitigation.
Land contamination no known issues
Comments
Mineral sterilisation if entirely within or partly within a Mineral Safeguarding Area or surface coal area
Comments May require further site investigation
Land instability if no known issues and situated in a low risk development area
Comments
Proximity to dangerous structures not within any HSE consultation zones
Comments

16 August 2018 Page 429 of 1050

Bad neighbour site in residential or retail area
Comments
Constraints due to utilities no known utilities infrastructure on site
Comments
ACHIEVABILITY
Extra costs of development no extra costs to what is normally required (e.g. planning conditions, affordable housing, planning obligations)
Comments No extra costs identified
Market are high value market area (£190 to £210/sqm)
Comments
CONCLUSION
Availability summary Available now
Justification The site is in public ownership and is available for development.
Suitability summary Suitable now
Justification No significant constraints have been identified for this site. The site is situated far away from a strategic road but has good access to public transport. The site is considered suitable in the short term for a housing development. The public rights of way should be maintained as far as possible.
Viability and achievability summary Achievable now
Justification No extra costs have been identified for the development of this site which is situated in high value market area. The development is considered viable and achievable in the short term.
Conclusion Deliverable in the next 5 years
Justification The site is available and suitable now for residential use. The development is also considered viable and achievable in the short term.
Delivery (next 5 years) 13 Delivery (6 to 10 years) 0 Delivery (11 to 15 years) 0

16 August 2018 Page 430 of 1050

GENERAL INFORMATION

Site Ref SHLAA16205 Most Recent Source Call for Sites 2016 (CFDS09)	Site Gross Area (ha)	0.53	1//2
Site Name Cornfield, off Goodshaw Lane adj to Swinshaw Hall, Loveclough		- 1	27.00
Greenfield versus Brownfield Greenfield Designations None			
Site Location - Urban Area, Countryside or Green Belt Countryside NOT adjoining the urban area			
Current Land Use Field			Tarelan
Characteristics of the site reducing the development area None		Penins	
Area available for development 0.53 Net Development Area (ha) 0.47 Density 30 dwellings per	hectare	Crown Copyright. Licen	ce no.: 100023294
Yield calculated 14 Yield proposed by applicant Current planning permission			
AVAILABILITY			
Land ownership single ownership			
Comments Family ownership but both owners willing to release the site			
Intentions of landowner developer/landowner willing to deliver residential units in the short term (next 5	years)		
Comments The landowners wrote that the site is available now for development and that their preferred	use is residential (call for	development sites 2016)	
Legal constraints / ownership issues no legal or ownership constraints known			
Comments Some rights associated with the land title			
SUITABILITY			
Topography flat site or very gentle slope			
Comments			
Vehicular access access requires improvements			
Comments Access off Goodshaw Lane (narrow lane)			
Distance to strategic road network greater than 5.5km (approximately 3.5 miles)			
Comments 6.5km / 4 miles to A56/A682 junction			
Access by public transport high frequency bus service (half hourly or more frequent) within 400m (0.24 mil	es)		
Comments 180m to bus stop on Burnley Road via footpath (half hourly service X43)			
Access to primary school access within 1.5km (approximately 1 mile)			

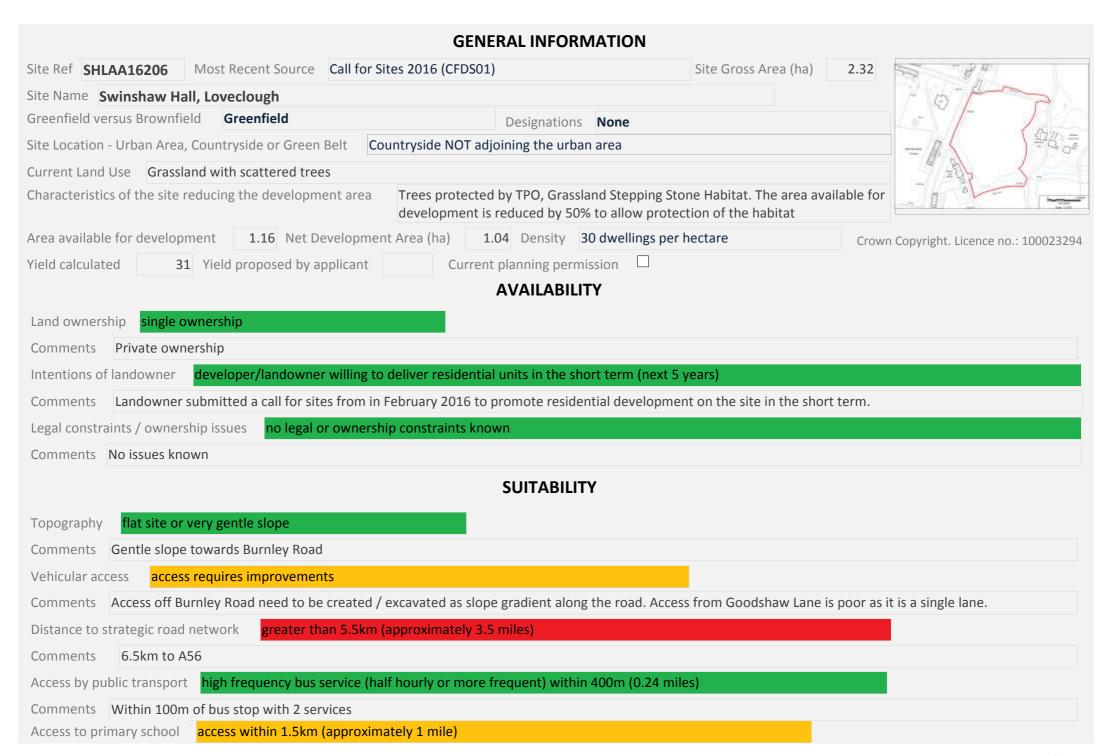
16 August 2018 Page 431 of 1050

Comments 1080m to Crawshawbooth Primary School
Access to secondary school access within 5km (approximately 3 miles)
Comments 3640m to Alder Grange School
Access to GP surgery no access within 3km (1.8 miles)
Comments 3500m to nearest GP
Access to a local centre or convenience shop access within 1.5km (approximately 1 mile)
Comments 1.1km to Premier convenience shop on Burnley Road
Access to a park or play area access within 300m (0.18 miles)
Comments Adjacent Loveclough Park
Flood risk flood zone 1 or low surface water flood risk
Comments Flood zone 1 and small pockets at low risk of surface water flooding.
Ecological value not located in or adjacent to a Biological Heritage Site, Local Geodiversity Site or Core Area or Stepping Stone areas
Comments
Recreational value presence of Public Rights Of Way or informal use
Recreational value comme Public right of way along the northern boundary of the site and to the west
Heritage assets site does not contain or adjoin a Listed Building and site is not within or adjoins a Conservation Area
Comments
Landscape value low landscape impact
Comments The independent landscape study (2015) concluded that the site is suitable for development with mitigation.
Land contamination no known issues
Comments Site to the north has potential land contamination issues
Mineral sterilisation if entirely within or partly within a Mineral Safeguarding Area or surface coal area
Comments May require further site investigation
Land instability if no known issues and situated in a low risk development area
Comments
Proximity to dangerous structures not within any HSE consultation zones
Comments

16 August 2018 Page 432 of 1050

Bad neighbour site in residential or retail area
Comments
Constraints due to utilities no known utilities infrastructure on site
Comments
ACHIEVABILITY
Extra costs of development if some extra costs required
Comments Access improvements (widening of the lane)
Market are high value market area (£190 to £210/sqm)
Comments
CONCLUSION
Availability summary Available now
The landowners have expressed an interest to develop the site for housing in the call for sites exercise (2016 and 2003). A planning application was submitted in 1976 and refused. The site is considered to be available in the short term for residential development.
Suitability summary Suitable now
The site is relatively flat and is accessible from Goodshaw Lane. The lane would need improvements as it is narrow in parts. The site is situated 4 miles away from a strategic road but is easily accessible via an half-hourly bus service. The site adjoins Loveclough Park and Crawshawbooth primary school, Alder grange secondary school, the Premier convenience store are situated further away but accessible via bus. The public rights of way along the northern boundary and to the east of the site should be maintained. The site is considered suitable for housing development provided that the access is approved by LCC Highways.
Viability and achievability summary Achievable now
The development is in a high value market area and apart from improving the vehicular access, no extra costs to what is normally required have been identified. The development is considered viable and achievable in the short term.
Conclusion Deliverable in the next 5 years
Justification The site is available now and is suitable for development based on the criteria used (policy "off" assessment). The development is also considered viable and achievable in the short term.
Delivery (next 5 years) 14 Delivery (6 to 10 years) 0 Delivery (11 to 15 years) 0

16 August 2018 Page 433 of 1050



16 August 2018 Page 434 of 1050

Comments 1.2km to Crawshawbooth Primary School
Access to secondary school access within 5km (approximately 3 miles)
Comments 3.9km to Alder Grange Community and Technology School
Access to GP surgery no access within 3km (1.8 miles)
Comments 3.5km to St James Medical Centre
Access to a local centre or convenience shop access within 1.5km (approximately 1 mile)
Comments 1.1km to Pleasant View convenience store
Access to a park or play area access within 1.5km (approximately 1 mile)
Comments 320m to Loveclough Park
Flood risk flood zone 1 or low surface water flood risk
Comments
Ecological value located in a Biological Heritage Site, Local Geodiversity Site or Core Area or Stepping Stone areas
Comments Large part of the site is identified as Stepping Stone habitat for the grassland ecological network, therefore the area available for development has been reduced by 50% to allow protection of the habitat.
Recreational value presence of Public Rights Of Way or informal use
Recreational value comme Public Rights of Way (FP29)
Heritage assets site does not contain or adjoin a Listed Building and site is not within or adjoins a Conservation Area
Comments Loveclough Fold Conservation Area within 500m however Swinshaw Hall is a heritage asset and its grounds shoul dbe protected.
Landscape value medium landscape impact
Comments The site is within the Settled Valleys landscape character type, and the landscape assessment study concluded that the site is suitable for development with mitigation.
Land contamination potential contamination issues or known issues but capable of remediation
Comments Small area of potential contamination issue to the south east of the site.
Mineral sterilisation if entirely within or partly within a Mineral Safeguarding Area or surface coal area
Comments May require further site investigation
Land instability if no known issues and situated in a low risk development area
Comments

16 August 2018 Page 435 of 1050

Proximity to dangerous structures not within any HSE consultation zones
Comments
Bad neighbour site in residential or retail area
Comments
Constraints due to utilities no known utilities infrastructure on site
Comments
ACHIEVABILITY
Extra costs of development if some extra costs required
Comments Affordable housing required. Access needs to be created off Burnley Road East.
Market are high value market area (£190 to £210/sqm)
Comments
CONCLUSION
Availability summary Available now
Justification The site available now for development as the landowner expressed an interest to develop the site in the short term.
Suitability summary Not suitable
The site can be accessed from Burnley Road. Access from Goodshaw Lane is not considered appropriate as it is a single lane. The site is situated far from the A56. In terms of access to local services, the site is more than 3km for a GP surgery and more than 1km to a local shop. However the site is not considered isolated and there is a good bus service enabling residents to access services. The site is also situated in a Stepping Stone Habitat for grassland identified on the Lancashire ecological network map. It is thought that development on the site can be mitigated by keeping a grassland area on the site to protect this important habitat, thus the area available for development has been reduced by 50% to keep a parcel of the grassland habitat. The land is within the Settled Valleys landscape character type and the site specific landscape assessment concluded that the site is suitable for development within mitigation. However, the site constitutes the grounds of Swinshaw Hall which is a heriatge asset and development on the site will have an harmful impact on its setting. The site should not be developed.
Viability and achievability summary Achievable now
The development is situated in a high value market area. Overall, it is considered that a housing development on this site can be viable and achievable in the short term.
Conclusion Not developable or not to be included in the SHLAA
Justification The site is available now as the landowner expressed an interest to develop the site in the short term via a call for sites. The site is not suitable for development as it is likely to have an harmful impact on Swinshaw Hall which is a local heritage asset. The site is tehrefore not considered developable.

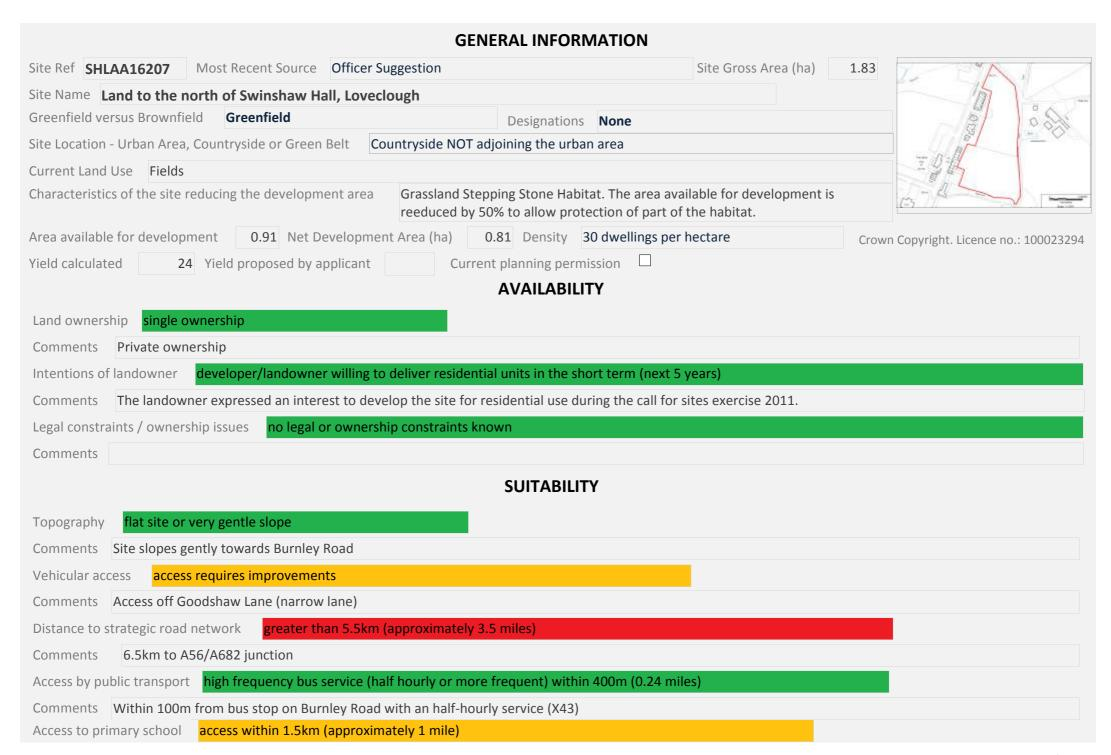
16 August 2018 Page 436 of 1050

Delivery (next 5 years) 0 Delivery (6 to 10 years

0 Delivery (6 to 10 years) 0 Delivery (11 to 15 years)

0

16 August 2018 Page 437 of 1050



16 August 2018 Page 438 of 1050

Comments 1300m to Crawshawbooth Primary School
Access to secondary school access within 5km (approximately 3 miles)
Comments 4020m to Alder Grange School
Access to GP surgery no access within 3km (1.8 miles)
Comments 3780m to nearest GP
Access to a local centre or convenience shop access within 1.5km (approximately 1 mile)
Comments 1.1km to Pleasant View convenience store
Access to a park or play area access within 300m (0.18 miles)
Comments 190m to nearest play area
Flood risk less than 50% in flood zone 2 or affected by medium surface water flood risk
Comments Small part of the site at medium and low risk of surface water flooding (near the pond at Swinshaw Farm)
Ecological value located in a Biological Heritage Site, Local Geodiversity Site or Core Area or Stepping Stone areas
Comments Majority of the site is identified as Grassland Stepping Stone Habitat, therefore the area available for development is reduced by 50% to allow protection of part of the habitat
Recreational value no recreational value
Recreational value comme
Heritage assets site does not contain or adjoin a Listed Building and site is not within or adjoins a Conservation Area
Comments Loveclough Fold Conservation Area is situated 200m to the west of the site.
Landscape value high landscape impact
Comments The site is within the Settled Valley landscape character type, however the independent landscape study concluded that the site is not suitable on landscape grounds.
Land contamination no known issues
Comments
Mineral sterilisation if entirely within or partly within a Mineral Safeguarding Area or surface coal area
Comments May require further site investigation
Land instability if no known issues and situated in a low risk development area
Comments

16 August 2018 Page 439 of 1050

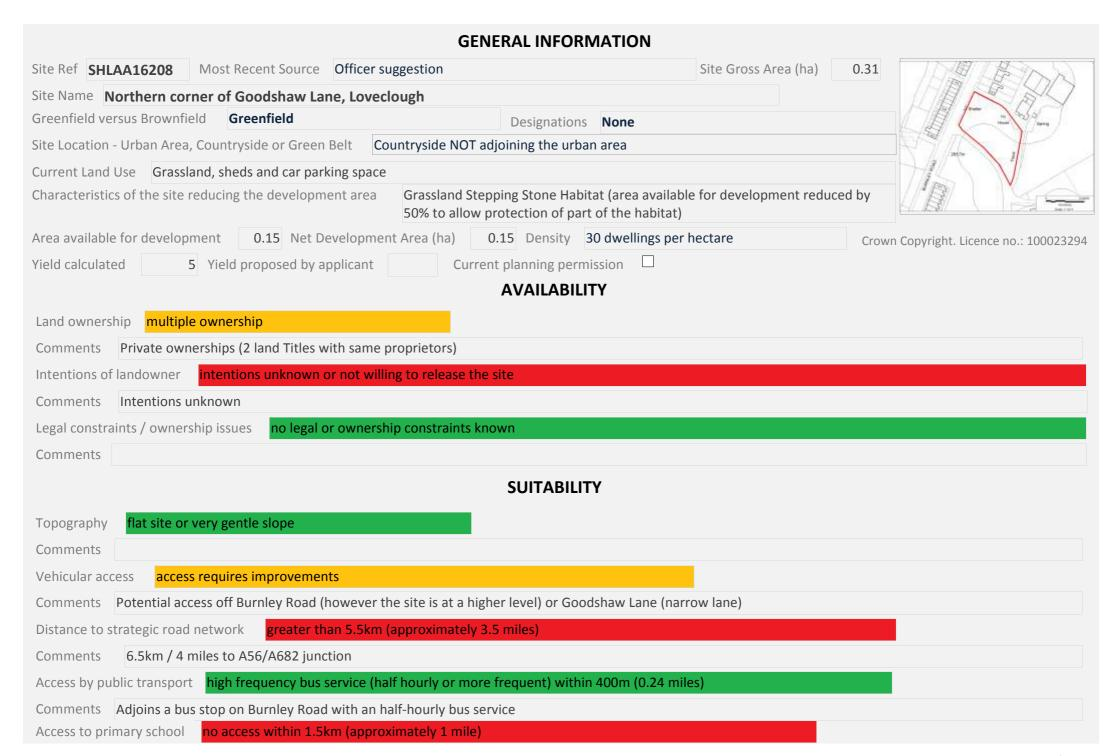
Proximity to	dangerous structures not within any HSE consultation zones
Comments	
Bad neighbo	ur site in residential or retail area
Comments	
Constraints of	due to utilities presence of utilities infrastructure on site that can affect development
Comments	Waste water infrastructure going through the site that can restrain development layout. Also, utilities constraints in the vicinity of the site.
	ACHIEVABILITY
Extra costs of	development if some extra costs required
Comments I	Flood risk, ecological and landscape assessment. Access improvements.
Market are	high value market area (£190 to £210/sqm)
Comments	
	CONCLUSION
Availability su	ımmary Available now
Justification	The landowner put the site forward for development during the call for sites 2011, therefore the site is considered available for development.
Suitability sui	mmary Suitable in medium to long term
Justification	The site slopes gently towards Burnley Road and is accessible via Goodshaw Lane. The site is situated 6.5km from a strategic road but has good access to an half-hourly bus service on Burnley Road. Loveclough Park is accessible by walk, however other services such as the primary school, secondary school, local store and doctor surgery are not within walking distances but can be accessed by bus. About 10% of the site is at medium risk of surface water flooding, therefore a flood risk a assessment is recommended. The site has ecological value as it is identified as a grassland Stepping Stone Habitat on the lancashire ecological network map. The site is within the Settled Valleys landscape character type, however an independent landscape study concluded that the site is not suitable on landscape grounds. The site is not considered to be suitable now for housing development, due to its ecological and landscape value. However, if some ecological and landscape value can be maintained with appropriate mitigation, then the part of the site can become suitable in the future.
Viability and	achievability summary Achievable in medium to long term
Justification	The site is in a high value market area. Some extra costs to the development have been identified, but the development is still considered viable. Once the constraints have been addressed the site can be delievered in the short to medium term.
Conclusion	Developable in the medium to long term (within 6 to 10 years, or after 10 years)
Justification	The site is currently available but not suitable due to its important ecological and landscape value. The site can become suitable in the long term, if it can be demonstrated that a scheme can retain the ecological value of the grassland habitat (e.g. via a corridor) and landscape value of the land (via low density and high quality design development). The development is viable and likely to be achieved in the medium to long term. Overall, the site can be developable in the

16 August 2018 Page 440 of 1050

long term.

Delivery (next 5 years) 0 Delivery (6 to 10 years) 0 Delivery (11 to 15 years) 24

16 August 2018 Page 441 of 1050



16 August 2018 Page 442 of 1050

Comments 1580m to Crawshawbooth Primary School
Access to secondary school access within 5km (approximately 3 miles)
Comments 4300m to Alder Grange School
Access to GP surgery no access within 3km (1.8 miles)
Comments 3960m to nearest GP
Access to a local centre or convenience shop access within 1.5km (approximately 1 mile)
Comments 1.1km to Pleasant View convenience store
Access to a park or play area access within 1.5km (approximately 1 mile)
Comments 500m to nearest play area
Flood risk flood zone 1 or low surface water flood risk
Comments
Ecological value located in a Biological Heritage Site, Local Geodiversity Site or Core Area or Stepping Stone areas
Comments Majority of the site identified as Grassland Stepping Stone Habitat, therefore the area available for development is divided by 50% to allow protection of part of the habitat
Recreational value no recreational value
Recreational value comme
Heritage assets site does not contain or adjoin a Listed Building and site is not within or adjoins a Conservation Area
Comments 260m away from Loveclough Conservation Area (does not adjoin the Conservation Area)
Landscape value low landscape impact
Comments
Land contamination no known issues
Comments
Mineral sterilisation if entirely within or partly within a Mineral Safeguarding Area or surface coal area
Comments May require further site investigation
Land instability if no known issues and situated in a low risk development area
Comments
Proximity to dangerous structures not within any HSE consultation zones

16 August 2018 Page 443 of 1050

Comments	
Bad neighbour site in residential or retail area	
Comments Residential properties, farms, grassland and grazing land	
Constraints due to utilities presence of utilities infrastructure on site that can affect development	
Comments Utilities constraints in the vicinity of the site.	
ACHIEVABILITY	
Extra costs of development if some extra costs required	
Comments Access improvements. Ecological assessment.	
Market are high value market area (£190 to £210/sqm)	
Comments	
CONCLUSION	
Availability summary Available in medium to long term	
Justification The intentions of the landowners are unknown, therefore the site is not considered available now, but can become available in the long term.	
Suitability summary Suitable in medium to long term	
The site is relatively flat and can be accessed via Goodshaw Lane which is a narrow lane especially at this location. The site is situated 4 miles from a strategic road but has good access to an half-hourly bus service. The primary school is situated more than a mile away and is not accessible by walking. Only Loveclough Park is within walking distance, all the other local services are situated further away but can be accessed by public transport. The site has important ecological value as it is identified as a grassland stepping stone habitat on the lancashire ecological network map. The area available for devlopment has been reduced by 50% to allow protection of part of the habitat. The site can become suitable in the future if part of the grassland habitat can be preserved or if it can be demonstrated that the stepping stone function can be transferable to another local site.	
Viability and achievability summary Achievable in medium to long term	
Extra costs have been identified for development, however since the site is within a high value market area the development is considered viable. No developer has come forward to develop the site, therefore the deliverability is likely to be in the medium to long term.	
Conclusion Developable in the medium to long term (within 6 to 10 years, or after 10 years)	
The site is not currently available but can become available in the future. The site not considered suitable now due to its important ecological function as a grassland stepping stone habitat. However, the site can become suitable if the ecological function can be maintained or transferred to another local site. The development is considered viable, but since no developer came forward, it is likely to be achievable in the medium to long term. Overall, the site is developable in the long term.	
Delivery (next 5 years) 0 Delivery (6 to 10 years) 0 Delivery (11 to 15 years) 5	

16 August 2018 Page 444 of 1050

16 August 2018 Page 445 of 1050

GENERAL INFORMATION
Site Ref SHLAA16209 Most Recent Source SHLAA 2010 Site Gross Area (ha) 0.19
Site Name Land south of 1293 Burnley Road, Loveclough
Greenfield versus Brownfield Greenfield Designations None
Site Location - Urban Area, Countryside or Green Belt Countryside NOT adjoining the urban area
Current Land Use Grassland (grazing land)
Characteristics of the site reducing the development area None
Area available for development 0.19 Net Development Area (ha) 0.19 Density 30 dwellings per hectare Crown Copyright. Licence no.: 100023294
Yield calculated 5 Yield proposed by applicant Current planning permission
AVAILABILITY
Land ownership single ownership
Comments Public ownership (Rossendale Borough Council)
Intentions of landowner developer/landowner willing to deliver residential units in the short term (next 5 years)
Comments The landowner is willing to release the site for development
Legal constraints / ownership issues no legal or ownership constraints known
Comments
SUITABILITY
Topography flat site or very gentle slope
Comments
Vehicular access access requires improvements
Comments Adjacent to Burnley Road however the site is at a higher level and separated by a retaining wall
Distance to strategic road network greater than 5.5km (approximately 3.5 miles)
Comments 6.6km / 4.1 miles to A56/A682 junction
Access by public transport high frequency bus service (half hourly or more frequent) within 400m (0.24 miles)
Comments 140m to bus stop on Burnley Road with access to an half-hourly service
Access to primary school no access within 1.5km (approximately 1 mile)

16 August 2018 Page 446 of 1050

Comments 1720m to Crawshawbooth Primary School
Access to secondary school access within 5km (approximately 3 miles)
Comments 4440m to Alder Grange School
Access to GP surgery no access within 3km (1.8 miles)
Comments
Access to a local centre or convenience shop access within 1.5km (approximately 1 mile)
Comments 1.2km to Pleasant View convenience store
Access to a park or play area access within 1.5km (approximately 1 mile)
Comments 640m to nearest play area
Flood risk flood zone 1 or low surface water flood risk
Comments Burnley Road adjoining the site is at high risk of surface water flooding in that section
Ecological value not located in or adjacent to a Biological Heritage Site, Local Geodiversity Site or Core Area or Stepping Stone areas
Comments
Recreational value presence of Public Rights Of Way or informal use
Recreational value comme Public right of way going through the site
Heritage assets site does not contain or adjoin a Listed Building and site is not within or adjoins a Conservation Area
Comments War Memorial and graveyard on the other side of Burnley Road but not listed as heritage assets
Landscape value low landscape impact
Comments Site is within the Settled Valley landscape character type, although it provides views to the moors
Land contamination no known issues
Comments
Mineral sterilisation if entirely within or partly within a Mineral Safeguarding Area or surface coal area
Comments May require further site investigation
Land instability if no known issues and situated in a low risk development area
Comments
Proximity to dangerous structures not within any HSE consultation zones
Comments

16 August 2018 Page 447 of 1050

Bad neighbour site in residential or retail area
Comments Residential properties, graveyard and grassland
Constraints due to utilities no known utilities infrastructure on site
Comments Small section of waste water infrastructure on site unlikely to constrain the development
ACHIEVABILITY
Extra costs of development if some extra costs required
Comments Access improvements
Market are high value market area (£190 to £210/sqm)
Comments
CONCLUSION
Availability summary Available now
Justification The site is in public ownership (RBC) and is available for development
Suitability summary Suitable now
The site is relatively flat but situated at a higher level than Burnley Road, therefore vehicular access would require demolition of the retaining wall. The site is situated further than 4 miles away from a strategic road but has good access to public transport. The site is relatively isolated from local services. Only the local park is within walking distance, the other local services are situated further away. However, residents can have access to a good bus service. There is a public right of way going through the site that would need to be retained. The development would constitute a ribbon development along Burnley Road. The site is considered suitable for a housing development provided that the access to the site is approved by Lancashire CC Highway.
Viability and achievability summary Achievable now
An extra cost has been identified (e.g. the demolition of part the retaining wall for vehicular access), however the site is within a high value market area, so the development is considered viable. The site can be achieved in the short term.
Conclusion Deliverable in the next 5 years
Justification The site is currently available and suitable for housing development based on the above criteria and a policy "off" approach. The development is considered viable and achievable in the short term.
Delivery (next 5 years) 5 Delivery (6 to 10 years) 0 Delivery (11 to 15 years) 0

16 August 2018 Page 448 of 1050

GENERAL INFORMATION

Site Ref SHLAA16211 Most Recent Source Officer suggestion	Site Gross Area (ha) 0.71		
Site Name Land north of Commercial Street, Loveclough			
Greenfield versus Brownfield Split greenfield and brownfield Designations None			
Site Location - Urban Area, Countryside or Green Belt Countryside NOT adjoining the urban area			
Current Land Use Private gardens/allotments, garage colony and grassland	Z- 157 + A		
Characteristics of the site reducing the development area 67% of site owned by a willing owner, allot	tments/private gardens		
Area available for development 0.33 Net Development Area (ha) 0.33 Density 30 dwellings	s per hectare Crown Copyright. Licence no.: 100023294		
Yield calculated 10 Yield proposed by applicant 2 Current planning permission			
AVAILABILITY			
Land ownership multiple ownership			
Comments Private ownership and ownership unknown			
Intentions of landowner landowner willing to sell the site or to deliver residential units in the medium	n to long term		
Comments A small parcel of land was proposed for housing development (2 houses) in the call for site to release the site for development in the future (letter received 12.02.2017).	es exercise 2011. The landowner owning 67% of the site is interested		
Legal constraints / ownership issues no legal or ownership constraints known			
Comments			
SUITABILITY			
Topography flat site or very gentle slope			
Comments The site gently slopes westward			
Vehicular access good access or adjacent to road			
Comments Access off Burnley Road			
Distance to strategic road network greater than 5.5km (approximately 3.5 miles)			
Comments 6.5km / 4 miles to A56/A682 junction			
Access by public transport high frequency bus service (half hourly or more frequent) within 400m (0.24)	4 miles)		
Comments 50m to bus stop on Burnley Road with access to a half-hourly bus service			
Access to primary school no access within 1.5km (approximately 1 mile)			

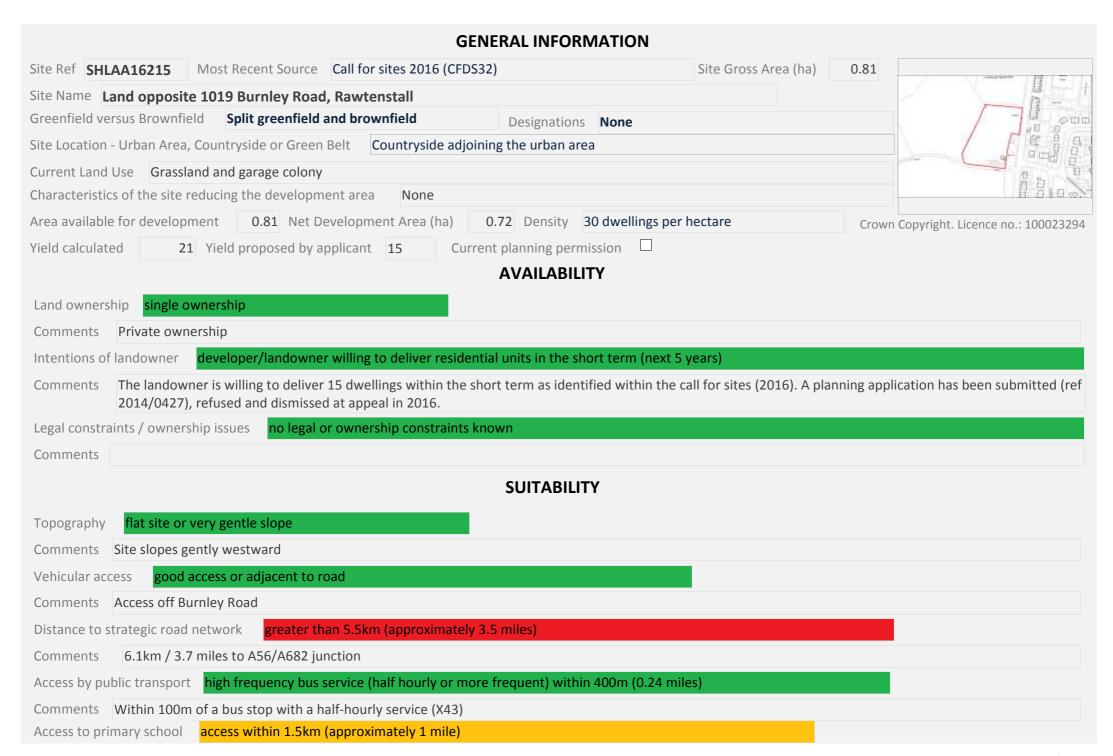
16 August 2018 Page 449 of 1050

Comments 1580m to Crawshawbooth Primary School
Access to secondary school access within 5km (approximately 3 miles)
Comments 4300m to Alder Grange School
Access to GP surgery no access within 3km (1.8 miles)
Comments 3960m to nearest GP
Access to a local centre or convenience shop access within 1.5km (approximately 1 mile)
Comments 1.1km to Pleasant View convenience store
Access to a park or play area access within 1.5km (approximately 1 mile)
Comments 500m to nearest play area
Flood risk flood zone 1 or low surface water flood risk
Comments
Ecological value not located in or adjacent to a Biological Heritage Site, Local Geodiversity Site or Core Area or Stepping Stone areas
Comments Grassland and Wetland and Heath Corridor
Recreational value presence of Public Rights Of Way or informal use
Recreational value comme Public right of way going through the site
Heritage assets site does not contain or adjoin a Listed Building and site is not within or adjoins a Conservation Area
Comments Not adjoining Loveclough Conservation Area but situated within 160m
Landscape value low landscape impact
Comments
Land contamination no known issues
Comments
Mineral sterilisation if entirely within or partly within a Mineral Safeguarding Area or surface coal area
Comments May require further site investigation
Land instability if no known issues and situated in a low risk development area
Comments
Proximity to dangerous structures not within any HSE consultation zones

16 August 2018 Page 450 of 1050

Comments	
Bad neighbo	ur site in residential or retail area
Comments	Residential properties, public house, grassland and pond
Constraints	due to utilities presence of utilities infrastructure on site that can affect development
Comments	Waste water infrastructure present underneath the site that can affect the development layout.
	ACHIEVABILITY
Extra costs of	f development no extra costs to what is normally required (e.g. planning conditions, affordable housing, planning obligations)
Comments	No extra costs to what is normally required identified.
Market are	high value market area (£190 to £210/sqm)
Comments	
	CONCLUSION
Availability su	ummary Available in medium to long term
Justification	A small parcel of land was proposed for housing development (2 houses) in the call for sites exercise 2011. The landowner owing 67% of the site (southern section) is interested to release the site for development in the future. After exclusion of the land used as private gardens /small holdings /allotments, 0.33ha of land is available for development.
Suitability su	mmary Suitable now
Justification	The site gently slopes westward and is accessible from Burnley Road. It is situated further than 4 miles from a strategic road, but has good access to a half-hourly bus service. The local park is accessible by walk. The other local services are not within walking distance but can be accessed by bus. The public right of way will need to be maintained. Also, the presence of waste water infrastructure beneath the site can constrain the development layout. Overall, the site is considered suitable based on the above criteria.
Viability and	achievability summary Achievable now
Justification	The development is considered viable and could be delivered in the short term.
Conclusion	Developable in the medium to long term (within 6 to 10 years, or after 10 years)
Justification	46% of the site (0.33 ha) is available for development in the future. The site is also considered suitable for development based on the above criteria. The development is viable and is likely to be achieved in the short term. Overall, the site is considered developable in the medium term.
Delivery (nex	t 5 years) 0 Delivery (6 to 10 years) 10 Delivery (11 to 15 years) 0

16 August 2018 Page 451 of 1050



16 August 2018 Page 452 of 1050

Comments 970m to Crawshawbooth Primary School
Access to secondary school access within 5km (approximately 3 miles)
Comments 3600m to Alder Grange Community and Technology School
Access to GP surgery no access within 3km (1.8 miles)
Comments 3405m to nearest GP
Access to a local centre or convenience shop access within 1.5km (approximately 1 mile)
Comments 800m to Pleasant View local store
Access to a park or play area access within 300m (0.18 miles)
Comments Adjoins Loveclough Playing Field
Flood risk flood zone 1 or low surface water flood risk
Comments
Ecological value not located in or adjacent to a Biological Heritage Site, Local Geodiversity Site or Core Area or Stepping Stone areas
Comments
Recreational value no recreational value
Recreational value comme Public right of way along the lane leading to Badgercote allotment
Heritage assets site does not contain or adjoin a Listed Building and site is not within or adjoins a Conservation Area
Comments 250m to Goodshawfold Conservation Area and to a listed barn (grade II) to the North East of Goodshawfold
Landscape value high landscape impact
Comments The site is within the Settled Valleys landscape character type, however an independent landscape assessment concluded that the site is not suitable for development on landscape grounds
Land contamination potential contamination issues or known issues but capable of remediation
Comments Potential land contamination along the western boundary
Mineral sterilisation if entirely within or partly within a Mineral Safeguarding Area or surface coal area
Comments May require further site investigation
Land instability if severe instability issues or entirely or partly within a high risk development area
Comments May require further site investigation or a coal mining risk assessment
Proximity to dangerous structures not within any HSE consultation zones

16 August 2018 Page 453 of 1050

Comments
Bad neighbour site in residential or retail area
Comments
Constraints due to utilities no known utilities infrastructure on site
Comments
ACHIEVABILITY
Extra costs of development no extra costs to what is normally required (e.g. planning conditions, affordable housing, planning obligations)
Comments A land contamination report has been undertaken as part of the planning application. No coal risk assessment is recommended as less than 10% of the site is within a Coal Authority high risk development area.
Market are high value market area (£190 to £210/sqm)
Comments
CONCLUSION
Availability summary Available now
Justification The landowner has submitted a planning application for the erection of 15 dwellings in 2014. The site is available for development.
Suitability summary Suitable in medium to long term
Planning application for 15 dwellings has been refused and the appeal dismissed in 2015. Less than 10% of the site is within the Coal Authority high risk development area therefore the impact is minimal. The site is situated within the Settled Valleys landscape character type however a independent landscape assessment concluded that the site is not suitable for development on landscape grounds. The site is not suitable now but can become suitable in the medium to long term provided that the landscape issues are adequately addressed.
Viability and achievability summary Achievable now Achievable now
Viability and achievability summary Achievable now Justification No extra costs have been identified as a land contamination report has already been submitted during the application 2014/0427. The site is located in a high value market area, therefore the development is considered viable. The site is likely to be delivered in the short term.
Justification No extra costs have been identified as a land contamination report has already been submitted during the application 2014/0427. The site is located in a high
Justification No extra costs have been identified as a land contamination report has already been submitted during the application 2014/0427. The site is located in a high value market area, therefore the development is considered viable. The site is likely to be delivered in the short term.

16 August 2018 Page 454 of 1050

GENERAL INFORMATION

Site Ref SHLAA16216 Most Recent Source Officer Suggestion Site Gross Area (ha) 1.13
Site Name Land off Burnley Road, Loveclough
Greenfield versus Brownfield Greenfield Designations None
Site Location - Urban Area, Countryside or Green Belt Countryside adjoining the urban area
Current Land Use Grazing land
Characteristics of the site reducing the development area High risk of surface water flooding
Area available for development 1.03 Net Development Area (ha) 0.92 Density 30 dwellings per hectare Crown Copyright. Licence no.: 10002329
Yield calculated 28 Yield proposed by applicant Current planning permission
AVAILABILITY
Land ownership multiple ownership
Comments Private ownerships (3 Land Titles with various owners)
Intentions of landowner intentions unknown or not willing to release the site
Comments One of the landowner expressed an interest in releasing the site for residential development (phone call received 09.12.2016)
Legal constraints / ownership issues no legal or ownership constraints known
Comments
SUITABILITY
Topography flat site or very gentle slope
Comments The site slopes gently westward.
Vehicular access good access or adjacent to road
Comments Access off Burnley Road
Distance to strategic road network greater than 5.5km (approximately 3.5 miles)
Comments 6.1km / 3.7 miles to A56/A682 junction
Access by public transport high frequency bus service (half hourly or more frequent) within 400m (0.24 miles)
Comments Within 100m of a bus stop with a half-hourly service (X43)
Access to primary school access within 1.5km (approximately 1 mile)

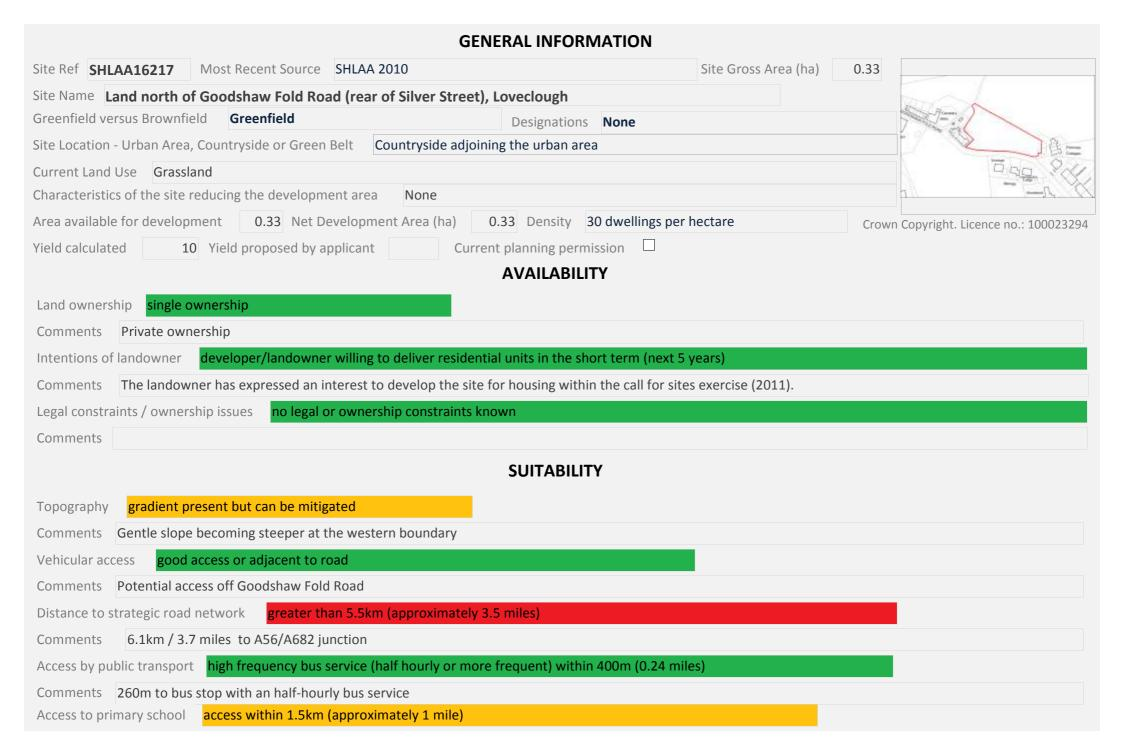
16 August 2018 Page 455 of 1050

Comments 870m to Crawshawbooth Primary School
Access to secondary school access within 5km (approximately 3 miles)
Comments 3500m to Alder Grange Technology and Community School
Access to GP surgery no access within 3km (1.8 miles)
Comments 3305m to nearest GP
Access to a local centre or convenience shop access within 1.5km (approximately 1 mile)
Comments 800m to Pleasant View local store
Access to a park or play area access within 300m (0.18 miles)
Comments 160m to nearest play area
Flood risk more than 50% in flood zone 2 or affected by medium surface water flood risk, or more than 10% in flood zone 3 or affected by high surface water flood risk
Comments About 10% of the site is at high risk of surface water flooding and less than 50% is at medium and low risk of surface water flooding
Ecological value not located in or adjacent to a Biological Heritage Site, Local Geodiversity Site or Core Area or Stepping Stone areas
Comments
Recreational value no recreational value
Recreational value comme Public right of way along the lane leading to Badgercote Allotment (not within the site)
Heritage assets site does not contain or adjoin a Listed Building and site is not within or adjoins a Conservation Area
Comments 130m to Goodshawfold Conservation Area and 255m to Barn to the north east of Goodshawfold Farm
Landscape value low landscape impact
Comments
Land contamination no known issues
Comments
Mineral sterilisation if entirely within or partly within a Mineral Safeguarding Area or surface coal area
Comments May require further site investigation
Land instability if no known issues and situated in a low risk development area
Comments
Proximity to dangerous structures not within any HSE consultation zones
Comments

16 August 2018 Page 456 of 1050

Bad neighbour	site in residential or retail area
Comments	
Constraints du	ne to utilities no known utilities infrastructure on site
Comments	
	ACHIEVABILITY
Extra costs of d	development if some extra costs required
Comments Flo	ood risk assessment.
Market are hi	igh value market area (£190 to £210/sqm)
Comments	
	CONCLUSION
Availability sun	nmary Available in medium to long term
	One of the land owner expressed an interest to release the site for development during a phone conversation, however the intentions of the remaining andowners are unknown. The site is considered available in the long term.
Suitability sum	mary Suitable now
L s ic	The site slopes gently westward and is accessible via Burnley Road. It is situated 4.1 miles to a strategic road but has good access to a half-hourly bus service. oveclough playing field and a convenience store are situated within walking distance. Other local services such as the primary school, secondary school, and GP surgery are situated further away but can be accessed by bus. The area at high and medium risk of surface water flooding (situated to the west near the Sinks dentified on the OS map) has been excluded from the area available for development. However adequate drainage system is needed as the site contains a stream and a sink area as identified on the OS map. No other constraints have been identified, therefore the site is considered suitable for residential use.
Viability and ac	chievability summary Achievable in medium to long term
	The site is situated within a high value market area. Extra costs have been identified (e.g. flood risk assessment) but the development is still considered viable. No developer has expressed an interest to develop the site therefore the deliverability is likely to be within the medium to long term.
Conclusion D	evelopable in the medium to long term (within 6 to 10 years, or after 10 years)
d	The site is not considered available now as not all the landowners have expressed an interest. The site is considered suitable and the development viable. The delivery is likely to be within the medium to long term as no developer has yet expressed an interest. Overall, the site is considered to be developable in the long term.
Delivery (next 5	5 years) 0 Delivery (6 to 10 years) 0 Delivery (11 to 15 years) 28

16 August 2018 Page 457 of 1050



16 August 2018 Page 458 of 1050

Comments 975m to Crawshawbooth Primary School
Access to secondary school access within 5km (approximately 3 miles)
Comments 3692m to Alder Grange Community and Technology School
Access to GP surgery no access within 3km (1.8 miles)
Comments 3460m to nearest GP
Access to a local centre or convenience shop access within 1.5km (approximately 1 mile)
Comments 760m to Pleasant View convenience store
Access to a park or play area access within 1.5km (approximately 1 mile)
Comments 350m to Hamer Avenue playground
Flood risk flood zone 1 or low surface water flood risk
Comments An area at high risk of surface water flooding adjoins the north-west corner of the site
Ecological value not located in or adjacent to a Biological Heritage Site, Local Geodiversity Site or Core Area or Stepping Stone areas
Comments
Recreational value presence of Public Rights Of Way or informal use
Recreational value comme Public right of way along the northern boundary of the site
Heritage assets site within or adjoins a Conservation Area
Comments Site adjoins Goodshawfold Conservation Area
Landscape value medium landscape impact
Comments Settled Vallyes landscape character type but open views to the moors
Land contamination no known issues
Comments
Mineral sterilisation if entirely within or partly within a Mineral Safeguarding Area or surface coal area
Comments May require further site investigation
Land instability if no known issues and situated in a low risk development area
Comments
Proximity to dangerous structures not within any HSE consultation zones
Comments

16 August 2018 Page 459 of 1050

Bad neighbour site in residential or retail area
Comments Residential properties, grassland and cemetery
Constraints due to utilities no known utilities infrastructure on site
Comments
ACHIEVABILITY
Extra costs of development if some extra costs required
Comments Heritage impact assessment. High quality design and materials.
Market are high value market area (£190 to £210/sqm)
Comments
CONCLUSION
Availability summary Available now
Justification The landowner expressed an interest to develop the site during a call for sites in 2011. The site is considered available for development.
Suitability summary Suitable in medium to long term
The site is situated 3.7 miles from a strategic road. The local services are within the medium range in term of accessibility, except the GP surgery which is situated further away. However future residents can access an half-hourly bus service on Burnley Road within 400m. The public right of way to the north of the site should be retained. The site adjoins Goodshawfold Conservation Area, therefore particular attention to the design and construction materials is expected as well as a heritage impact assessment. The site is within the Settled Valleys Landscape Character Type, however if has open views to the moors that would be lost as a cosnequence of development. The potential impacts on the landscape and conservation area need to be addressed prior to development in order to retain the character of the local area.
Viability and achievability summary Achievable now
Justification Extra costs have been identified (e.g. heritage impact assessment), however the site is within a high market value area, so the development is considered viable.
Conclusion Developable in the medium to long term (within 6 to 10 years, or after 10 years)
The site is available now (subject to the landowner renewing its interest to develop the site) but issues regarding the impact on the landscape and loal character of the area (i.e. Goodshawfold Conservation Area) will need to be addressed prior to development. The development is considered viable, but overall the site is considered developable in the medium term.
Delivery (next 5 years) 0 Delivery (6 to 10 years) 10 Delivery (11 to 15 years) 0

16 August 2018 Page 460 of 1050

GENERAL INFORMATION

Site Ref SHLAA16218 Most Recent Source Officer suggestion	Site Gross Area (ha)	4.78
Site Name Land south of Goodshaw Fold Road, loveclough		Tag & cap
Greenfield versus Brownfield Split greenfield and brownfield Designations None		
Site Location - Urban Area, Countryside or Green Belt Countryside adjoining the urban area		4
Current Land Use Employment site in current use (industrial use) and grassland		-01
Characteristics of the site reducing the development area Wooded area partly protected by TPO plus TPO	s other scattered trees protec	cted by
Area available for development 4.2 Net Development Area (ha) 3.15 Density 30 dwellings	s per hectare	Crown Copyright. Licence no.: 100023294
Yield calculated 94 Yield proposed by applicant Current planning permission		
AVAILABILITY		
Land ownership single ownership		
Comments Private ownership		
Intentions of landowner developer/landowner willing to deliver residential units in the short term (no	ext 5 years)	
Comments The landowner is willing to release the site for housing (phone call received 28.11.2016 at	nd email received 01.12.2016))
Legal constraints / ownership issues no legal or ownership constraints known		
Comments		
SUITABILITY		
Topography gradient present but can be mitigated		
Comments		
Vehicular access good access or adjacent to road		
Comments Access off Goodshaw Fold Road		
Distance to strategic road network greater than 5.5km (approximately 3.5 miles)		
Comments 6.1km / 3.7 miles to A56/A682 junction		
Access by public transport high frequency bus service (half hourly or more frequent) within 400m (0.2	24 miles)	
Comments 290m to bus stop with an half-hourly bus service		
Access to primary school access within 1.5km (approximately 1 mile)		

16 August 2018 Page 461 of 1050

Comments 975m to Crawshawbooth Primary School
Access to secondary school access within 5km (approximately 3 miles)
Comments 3692m to Alder Grange Community and Technology School
Access to GP surgery no access within 3km (1.8 miles)
Comments 3460m to nearest GP
Access to a local centre or convenience shop access within 1.5km (approximately 1 mile)
Comments 790m to Pleasant View convenience store
Access to a park or play area access within 1.5km (approximately 1 mile)
Comments 380m to Hamer Avenue playground
Flood risk more than 50% in flood zone 2 or affected by medium surface water flood risk, or more than 10% in flood zone 3 or affected by high surface water flood risk
More than 10% of the site is at high risk of surface water flooding (in an area to the east of the building). If the mill is demolished it will no longer act as a barrier to the flow of surface water towards Limy Water.
Ecological value not located in or adjacent to a Biological Heritage Site, Local Geodiversity Site or Core Area or Stepping Stone areas
Comments
Recreational value presence of Public Rights Of Way or informal use
Recreational value comme Public right of way going through the site and along the southern boundary
Heritage assets site contains or adjoins a Listed Building
The site is partly contained within Goodshawfold Conservation Area. A listed barn situated to the north east of Goodshaw Fold Barn is located 160m away.
Landscape value low landscape impact
Comments
Land contamination no known issues
Comments
Mineral sterilisation if entirely within or partly within a Mineral Safeguarding Area or surface coal area
Comments May require further site investigation
Land instability if severe instability issues or entirely or partly within a high risk development area
Comments May require further site investigation or a coal mining risk assessment
Proximity to dangerous structures not within any HSE consultation zones

16 August 2018 Page 462 of 1050

Comments		
Bad neighbo	site in mixed-use area (employment and residential area)	
Comments	Residential properties situated to the north and east of the site. Kippax Mill is on the other side	e of the lane Limy Water and is occupied by offices
Constraints	due to utilities no known utilities infrastructure on site	
Comments		

ACHIEVABILITY

Extra costs of development if some extra costs required Comments Coal mining risk and flood risk assessment. high value market area (£190 to £210/sqm) Market are Comments

CONCLUSION

Availability summary Available now Justification The landowner expressed an interest to release the site for housing development during an email received in December 2016. The site is available now.

Suitability summary Suitable in medium to long term

Justification There is a pronounced slope on the site, however it does not prohibit development. The site is situated 3.7 miles away from a strategic road but has good access to an half-hourly bus service. The local store and playground are situated within 800m and are accessible by walking. The primary school, secondary school and doctor surgery are situated further away and can be accessed by public transport. More than 10% of the site is at high risk of surface water flooding especially along Limy Water, therefore a flood risk assessment is required. The public right of ways should be retained as part of the development. The site adjoins Goodshawfold Conservation Area, therefore a high quality design and natural materials are expected to contribute positively to the local character of the area. About a third of the site is within a Coal Authority high risk development area, therefore a coal mining risk assessment is recommended. Overall, the site is not currently suitable for a housing development but can become suitable in the future provided that the constraints such as surface water flooding and coal mining legacy are adequately addressed. Also, the scheme should be of high design and proposing to use high quality material to enhance the local character of the adjoining Conservation Area.

Viability and achievability summary Achievable in medium to long term

Justification Extra costs have been identified, however the site is within a high value market area, so the development is considered viable. No developer has expressed an interest. Due to the size of the development, the the delivery is likely to be within the medium to long term.

Developable in the medium to long term (within 6 to 10 years, or after 10 years) Conclusion

Justification The site is available now, however it is not currently suitable for housing development. Indeed, the surface water flooding issues and the coal mining legacy need to be adequately addressed. Also, since the site adjoins Goodshawfold Conservation a high quality design scheme is requested to enhance the character of

16 August 2018 Page 463 of 1050 the local area. The site can become suitable in the medium to long term. The development is considered viable as it is situated in high value market area. However, no developer has expressed an interest, so the site is likely to be achievable in the medium to long term.

Delivery (next 5 years)

O Delivery (6 to 10 years)

60 Delivery (11 to 15 years)

34

16 August 2018 Page 464 of 1050

GENERAL INFORMATION

Site Ref SHLAA16219 Most Recent Source Officer suggestion	Site Gross Area (ha)	1.9
Site Name Land north of The Jester, Burnley Road, Rawtenstall		1 2 9 9000
Greenfield versus Brownfield Greenfield Designations None		To an
Site Location - Urban Area, Countryside or Green Belt Countryside adjoining the urban area		
Current Land Use Grassland		
Characteristics of the site reducing the development area High risk of surface water flooding (2% of	of the site)	O Hall
Area available for development 1.86 Net Development Area (ha) 1.67 Density 30 dwelling	ngs per hectare	Crown Copyright. Licence no.: 100023294
Yield calculated 50 Yield proposed by applicant Current planning permission		
AVAILABILITY		
Land ownership multiple ownership		
Comments The northern parcel is in private ownership. The other parcels are in unknown ownersh	nip.	
Intentions of landowner intentions unknown or not willing to release the site		
Comments The landowners of the northern parcel (12% of the site) expressed an interest to develope the other landowners are unknown.	op the site for housing (email rece	eived september 2017).The intentions of
Legal constraints / ownership issues no legal or ownership constraints known		
Comments		
SUITABILITY		
Topography flat site or very gentle slope		
Comments		
Vehicular access good access or adjacent to road		
Comments Access of Burnley Road or off Goodshaw Fold Road		
-		
Comments 5.6km / 3.4 miles to A56/A682 junction		
Access by public transport high frequency bus service (half hourly or more frequent) within 400m (0		
Comments Site adjoins Burnley Road. Several bus stops provide access to an half-hourly service (X4	1 3)	
Access to primary school access within 500m (0.31 miles)		

16 August 2018 Page 465 of 1050

Comments 365m to Crawshawbooth Primary School
Access to secondary school access within 5km (approximately 3 miles)
Comments 3035m to Alder Grange Community and Technology School
Access to GP surgery access within 3km (1.8 miles)
Comments 2.9km to nearest GP
Access to a local centre or convenience shop access within 500m (0.31 miles)
Comments 320m to Premier convenience store
Access to a park or play area access within 1.5km (approximately 1 mile)
Comments 410m to nearest play area
Flood risk less than 50% in flood zone 2 or affected by medium surface water flood risk
Comments Less than 10% at high risk of medium surface water flooding (area excluded from the net developable area). Less than 50% of the site at medium and low risk of surface water flooding
Ecological value not located in or adjacent to a Biological Heritage Site, Local Geodiversity Site or Core Area or Stepping Stone areas
Comments
Recreational value presence of Public Rights Of Way or informal use
Recreational value comme Public rights of way going through the site
Heritage assets site does not contain or adjoin a Listed Building and site is not within or adjoins a Conservation Area
Comments
Landscape value low landscape impact
Comments The northern parcel adjoining Goodshaw Fold Road is suitable for development on landscape grounds according to the landscape assessment study of 2015.
Land contamination no known issues
Comments
Mineral sterilisation if entirely within or partly within a Mineral Safeguarding Area or surface coal area
Comments May require further site investigation
Land instability if severe instability issues or entirely or partly within a high risk development area
Comments May require further site investigation or a coal mining risk assessment
Proximity to dangerous structures not within any HSE consultation zones

16 August 2018 Page 466 of 1050

Comments	
Bad neighbour site in resi	dential or retail area
Comments Residential pro	perties, public houses and grassland
Constraints due to utilities	presence of utilities infrastructure on site that can affect development
Comments Presence of ut	ilities structure on site (gas governor)

ACHIEVABILITY

Extra costs of	of development <mark>if some extra costs required</mark>
Comments	Flood risk assessment (site over 1ha). Coal mining risk assessment.
Market are	high value market area (£190 to £210/sqm)
Comments	

CONCLUSION

Availability 3	sullillal y	Available in medium to long term	
Justification	The land	owners of 12% of the site expressed an interest to develop the site for houses (email received september 2017). The la	andowners owning the remaining
	nart of th	e site are unknown. The northern part of the site is cospidere dayailable now but the remaining part is not considered	available in the short term

Suitability summary Suitable in medium to long term

Availability cummary

Available in medium to long term

The site is relatively flat and can be accessed from Burnley Road or Goodshaw Fold Road. It is situated far away from a strategic road (3.4 miles), however, it has good access to an half-hourly bus service. The primary school, convenience store and play area are available within walking distance. The secondary school and GP surgery are situated further away but can be accessed by bus. Less than 10% of the site is at high risk of surface water flooding. This area has been excluded from the net developable area. Less than 50% of the site is at medium and low risk of surface water flooding. A flood risk assessment will be required and particular attention should be given to drainage. Several public rights of way cross the site and should be retained as part of the development. Approximately 25% of the site is within a Coal Authority high risk development area, therefore a coal mining risk assessment is anticipated to understand the coal mining legacy risk. A gas governor is situated on the site and can constrain development. Overall, the site can become suitable for a housing development in the medium term, provided that the flood risk and coal mining assessment do not highlight any particular risks, or if they do, that those can be adequately mitigated.

provided that the flood risk and coal mining assessment do not nightlight any particular risks, or it they do, that those can be adequately mitigated.				
Viability and	achievability summary	Achievable in medium to long term		
Justification	Some extra costs have	peen identified, however the site is within a high value market area, therefore the development is considered	dered viable. No developer has	
	expressed an interest, s	o the delivery is likely to be within the medium to long term.		

Conclusion Developable in the medium to long term (within 6 to 10 years, or after 10 years)

The site is not considered available now as the landowner owning 12% of the site expressed an interest to develop the site for 10 houses in 2008 but the interest has not been renewed since. Also, the intentions of the other landowners are unknown. However the site can become available in the long term. The site can become suitable for a housing development in the medium term, provided that the flood risk and coal mining assessment do not highlight any particular risks, or

16 August 2018 Page 467 of 1050

if they do, that those can be adequately mitigated. Also, the development is considered viable and deliverable in the medium to long term. Overall, the site is developable in the long term.

Delivery (next 5 years)

0 Delivery (6 to 10 years)

0 Delivery (11 to 15 years)

50

16 August 2018 Page 468 of 1050

GENERAL INFORMATION

Site Ref SHLAA16220 Most Recent Source SHLAA 2010	Site Gross Area (ha)	1.59
Site Name Turton Hollow, Goodshaw		THE STATE OF THE S
Greenfield versus Brownfield Split greenfield and brownfield Designations None		LA VA
Site Location - Urban Area, Countryside or Green Belt		cooper to the
Current Land Use Grassland and treed area. Presence of sheds / buillings.		
Characteristics of the site reducing the development area Ownership unknown (30%)		A
Area available for development 1.12 Net Development Area (ha) 1 Density 30 dwellings per	hectare	Crown Copyright. Licence no.: 100023294
Yield calculated 30 Yield proposed by applicant Current planning permission		
AVAILABILITY		
Land ownership multiple ownership		
Comments Public ownership for a large part of the site and private ownership for a small parts of the site	to the north and south e	ast corner.
Intentions of landowner developer/landowner willing to deliver residential units in the short term (next 5	years)	
Comments The intentions of the private landowner are unknown. The part in public ownership is available	e for development.	
Legal constraints / ownership issues no legal or ownership constraints known		
Comments		
SUITABILITY		
Topography gradient present but can be mitigated		
Comments North west part is steep		
Vehicular access good access or adjacent to road		
Comments Access from Edward Street or Lawson street		
Distance to strategic road network between 1.5km (approximately 1 mile) and 5.5km (approximately 3.5	miles)	
Comments 5.1km / 3.1 miles to A56/A682 junction		
Access by public transport high frequency bus service (half hourly or more frequent) within 400m (0.24 mil	es)	
Comments 140m to bus stop with an half-hourly service (X43)		
Access to primary school access within 500m (0.31 miles)		

16 August 2018 Page 469 of 1050

Comments 180m to Crawshawbooth Primary School
Access to secondary school access within 5km (approximately 3 miles)
Comments 2720m to Alder Grange Community and Technology School
Access to GP surgery access within 3km (1.8 miles)
Comments 2530m to nearest GP
Access to a local centre or convenience shop access within 500m (0.31 miles)
Comments 85m to Premier convenience store
Access to a park or play area access within 1.5km (approximately 1 mile)
Comments 330m to Crawshawbooth Primary School play area
Flood risk flood zone 1 or low surface water flood risk
Comments Within 10m from flood zone 2 and adjoins an area at high risk of surface water flooding
Ecological value not located in or adjacent to a Biological Heritage Site, Local Geodiversity Site or Core Area or Stepping Stone areas
Comments Some tree planting on the south of the site.
Recreational value no recreational value
Recreational value comme
Heritage assets site does not contain or adjoin a Listed Building and site is not within or adjoins a Conservation Area
Comments
Landscape value low landscape impact
Comments
Land contamination no known issues
Comments
Mineral sterilisation not within a Mineral Safeguarding Area or surface coal area
Comments
Land instability if no known issues and situated in a low risk development area
Comments
Proximity to dangerous structures not within any HSE consultation zones
Comments

16 August 2018 Page 470 of 1050

Bad neighbo	site in mixed-use area (employment and residential area)
Comments	idential properties, businesses and woodland
Constraints of	to utilities presence of utilities infrastructure on site that can affect development
Comments	ste water infrastructure going through the site
	ACHIEVABILITY
Extra costs of	velopment if some extra costs required
Comments I	stability assessment.
Market are	n value market area (£190 to £210/sqm)
Comments	
	CONCLUSION
Availability su	nary Available now
Justification	% of the site in public ownership is available for development.
Suitability sui	Suitable now
Justification	ere is a pronounced slope on the western part of the site and known land stability issues. A land stability report would be recommended. The site can be tessed via Edward Street or Lawson Street. The site is situated 3.1 miles away from strategic road but it has good access to an half-hourly bus service. The mary school, convenience store and play area are within walking distance, while the secondary school and GP surgery are not within walking distance but can accessed by bus. The site adjoins an active employment site that can affect the amenity of future residents. However, appropriate landscaping along the stern boundary can reduce the noise and visual impact. The site is considered suitable for a housing development provided that the land stability report monstrates that there are no issues or if it does that can be adequately addressed.
Viability and	evability summary Achievable now
Justification	me extra costs have been identified, however since the site is within a high value market area, it is considered viable. The site can be achievable in the short m.
Conclusion	verable in the next 5 years
Justification	% of the site is available now and is suitable for development subject to a land stability study. The development is viable and is likely to be achievable in the ort to medium term. Overall, the site is developable in the short term.
Delivery (nex	vears) 30 Delivery (6 to 10 years) 0 Delivery (11 to 15 years) 0

16 August 2018 Page 471 of 1050

GENERAL INFORMATION
Site Ref SHLAA16382 Most Recent Source Call for Sites 2016 (CFDS87) Site Gross Area (ha) 2.32
Site Name Land to rear of the former Glory public house, Burnley Road, Loveclough
Greenfield versus Brownfield Greenfield Designations None
Site Location - Urban Area, Countryside or Green Belt Countryside NOT adjoining the urban area
Current Land Use Field
Characteristics of the site reducing the development area Some areas of surface water flooding plus gradients
Area available for development 2 Net Development Area (ha) 1.5 Density 30 dwellings per hectare Crown Copyright. Licence no.: 10002329
Yield calculated 45 Yield proposed by applicant Current planning permission
AVAILABILITY
Land ownership single ownership
Comments Private ownership
Intentions of landowner developer/landowner willing to deliver residential units in the short term (next 5 years)
Comments The landowner expressed an interest to develop the site for housing in the short term (call for sites 2016)
Legal constraints / ownership issues no legal or ownership constraints known
Comments
SUITABILITY
Topography gradient present but can be mitigated
Comments Gradient is fairly steep but is developable
Vehicular access good access or adjacent to road
Access could be taken off Burnley Road or Commercial Street though Commercial Street would be very difficult because of topography and narrowness of Commercial Street at this point
Distance to strategic road network greater than 5.5km (approximately 3.5 miles)
Comments 6.6km to junction with A56
Access by public transport high frequency bus service (half hourly or more frequent) within 400m (0.24 miles)
Comments Adjacent to X43 corridor along Burnley Road with access to Manchester and Burnley
Access to primary school access within 1.5km (approximately 1 mile)

16 August 2018 Page 472 of 1050

Comments 1405m to Crawshawbooth Primary School but near capacity
Access to secondary school access within 5km (approximately 3 miles)
Comments 4020m to Alder Grange Community and Technology School
Access to GP surgery no access within 3km (1.8 miles)
Comments 3870m to nearest GP
Access to a local centre or convenience shop access within 1.5km (approximately 1 mile)
Comments 1.4km to Pleasant View Convenience Store opposite Crawshawbooth School
Access to a park or play area access within 1.5km (approximately 1 mile)
Comments 345m to nearest play area
Flood risk less than 50% in flood zone 2 or affected by medium surface water flood risk
Comments There is some surface water flood risk which is at greatest extreme in vicinity of terrace on Commercial Street
Ecological value not located in or adjacent to a Biological Heritage Site, Local Geodiversity Site or Core Area or Stepping Stone areas
Comments A 3-5km Grassland corridor traverses the northern part of the site
Recreational value presence of Public Rights Of Way or informal use
Recreational value comme Footpath 4 touches the north western boundary of the site
Heritage assets site within or adjoins a Conservation Area
Comments Not directly adjacent but the bottom of the site is within a few metres of Loveclough Fold Conservation area are CPA Club (listed Grade 2)
Landscape value low landscape impact
Comments Settled Valleys
Land contamination no known issues
Comments
Mineral sterilisation if entirely within or partly within a Mineral Safeguarding Area or surface coal area
Comments May require further site investigation
Land instability if severe instability issues or entirely or partly within a high risk development area
Comments May require further site investigation or a coal mining risk assessment
Proximity to dangerous structures not within any HSE consultation zones

16 August 2018 Page 473 of 1050

Comments
Bad neighbour site in residential or retail area
Comments
Constraints due to utilities no known utilities infrastructure on site
Comments
ACHIEVABILITY
Extra costs of development no extra costs to what is normally required (e.g. planning conditions, affordable housing, planning obligations)
Comments Major costs would be access and building into the slope
Market are high value market area (£190 to £210/sqm)
Comments
CONCLUSION
Availability summary Available now
Justification Landowner has shown willingness via the "Call for Sites"
Suitability summary Suitable in medium to long term
Justification The site could be suitable subject to access issues being resolved and sufficient capacity being available at the local Primary School. Design would need careful consideration both with respect to the slope and the setting of the Conservation Area.
Viability and achievability summary Achievable in medium to long term
Justification The site may be achievable in the shorter term and there is substantial value in the site but issues with access, design and coal may take some time to resolve
Conclusion Developable in the medium to long term (within 6 to 10 years, or after 10 years)
Justification The site would be attractive to the market and has good bus access. However it is relatively remote from services and has a number of on-site issues that require attention
Delivery (next 5 years) 0 Delivery (6 to 10 years) 45 Delivery (11 to 15 years) 0

16 August 2018 Page 474 of 1050

GENERAL INFORMATION

Site Ref SHLAA18213 Most Recent Source Landowner proposal May 2018	Site Gross Area (ha)	3.81
Site Name Land south of Commercial Street, Loveclough		2 18 B
Greenfield versus Brownfield Split greenfield and brownfield Designations None		A Baconto - No a
Site Location - Urban Area, Countryside or Green Belt Countryside NOT adjoining the urban area		-/A.
Current Land Use Grassland, farm building, treed area and ruin. Part of the site has planning permission	n for 2 dwellings.	200
Characteristics of the site reducing the development area Approximately 0.21ha is designated as Gras	ssland Stepping Stone area	
Area available for development 3.6 Net Development Area (ha) 2.7 Density 30 dwellings	per hectare	Crown Copyright. Licence no.: 100023294
Yield calculated 81 Yield proposed by applicant 82 Current planning permission		
AVAILABILITY		
Land ownership multiple ownership		
Comments Private ownerships.		
Intentions of landowner landowner willing to sell the site or to deliver residential units in the medium	to long term	
Comments Part of the site to the north, behind the Working Men's Club, has planning permission for 2 site has expressed an interest for residential development.	2 dwellings (2016/0478). The	landowner owning a large part of the
Legal constraints / ownership issues no legal or ownership constraints known		
Comments		
SUITABILITY		
Topography gradient present but can be mitigated		
Comments Site slopes westwards		
Vehicular access good access or adjacent to road		
Comments Access off Burnley Road		
Distance to strategic road network greater than 5.5km (approximately 3.5 miles)		
Comments 6.6km / 4.1 miles to A56/A682 junction		
Access by public transport high frequency bus service (half hourly or more frequent) within 400m (0.24	l miles)	
Comments 125m to bus stop with half-hourly service (X43)		
Access to primary school access within 1.5km (approximately 1 mile)		

16 August 2018 Page 475 of 1050

Comments 1050m to Crawshawbooth Primary School Access to secondary school access within 5km (approximately 3 miles) Comments 3750m to Alder Grange Community and Technology School Access to GP surgery no access within 3km (1.8 miles) Comments 3485m to nearest GP Access to a local centre or convenience shop access within 1.5km (approximately 1 mile) Comments 1.3km to Pleasant View convenience store Access to a park or play area access within 300m (0.18 miles) Comments Adjacent to Loveclough Sports Pitch less than 50% in flood zone 2 or affected by medium surface water flood risk Flood risk Comments Less than 10% of the site is at high risk of surface water flooding and medium risk of surface water flooding. Ecological value located in a Biological Heritage Site, Local Geodiversity Site or Core Area or Stepping Stone areas Comments About 20% of the site (0.21ha) is identified as a Grassland Stepping Stone Habitat and has been excluded form the area available for development. Recreational value no recreational value Recreational value comme PROW along the north-western boundary of the site site does not contain or adjoin a Listed Building and site is not within or adjoins a Conservation Area Heritage assets Comments Within 60m to Loveclough Fold Conservation area and no. 11 and 12 Loveclough Fold and the Barn South of Loveclough Farm which are listed building grade II. Landscape value high landscape impact Comments The site is within the Setlled Valley Landscape character type. However the site provides long views to the west part of the Valley from Burnley Road. The landscape assessment of the site situated to the south concluded that development was unsuitable. Land contamination no known issues Comments if entirely within or partly within a Mineral Safeguarding Area or surface coal area Mineral sterilisation Comments May require further site investigation Land instability if severe instability issues or entirely or partly within a high risk development area Comments May require further site investigation or a coal mining risk assessment not within any HSE consultation zones Proximity to dangerous structures

16 August 2018 Page 476 of 1050

Comments		
Bad neighbo	our site in resid	lential or retail area
Comments	Residential pro	perties, former Social Club, Playing Pitch and grassland
Constraints	due to utilities	no known utilities infrastructure on site
Comments		

ACHIEVABILITY

Extra costs of development if some extra costs required

Comments Coal risk assessment. Ecological and flood risk assessment.

Market are high value market area (£190 to £210/sqm)

Comments

CONCLUSION

Availability summary Available now

Justification The site is considered available as it has a planning permission for 2 dwellings for a small area to the north and the other landowner expressed an interest to develop the site for residential use.

Suitability summary Suitable in medium to long term

The site slopes westwards and is accessible via Burnley Road. A small part of the site (less than 10%) is at high risk of surface water flooding, it is therefore recommended to undertake a flood risk assessment. 20% of the site has important ecological value as it is identified as a grassland Stepping Stone Habitat on the Lancashire Ecological Network map. This habitat should be maintained and enhanced and therefore has been excluded from the area available for development. Part of the site, towards Burnley Road, is within a Coal Authority high risk development area, therefore a coal mining risk assessment should be carried out. Also, a large part of the site is identified within the Lancashire Mineral and Waste Plan as a mineral safeguarding area, meaning consultation with Lancashire County Council will be necessary. Development of the site is likely to have significant landscape impact anf to change the locla character of the area. The site is considered suitable for residential use, subject to appropriate assessment regarding landscape, flood risk, ecology, coal legacy and mineral sterilisation.

Viability and achievability summary Achievable in medium to long term

Justification Some extra costs have been identified, however the site is within a high value market area, so the development is considered viable. Part of the site has planning permission for 2 dwellings (2016/0478) therefore those dwellings are achievable in the short term. For the remaining part of the site, the development is considered achievable in the medium to long term.

Conclusion Developable in the medium to long term (within 6 to 10 years, or after 10 years)

Justification 2 dwellings were granted planning permission in February 2017 and are excluded from the yield to avoid double counting from planning commitments. The site can become suitable in the future provided that the constraints are adequately addressed.

16 August 2018 Page 477 of 1050

Delivery (next 5 years) 2 Delivery (6 to 10 years) 82 Delivery (11 to 15 years) 0

16 August 2018 Page 478 of 1050

WARD Hareholme

16 August 2018 Page 479 of 1050

GENERAL INFORMATION

Site Ref SHLAA16170 Most Recent Source Call for sites 2016 (CFDS33) Site Gross Area (ha) 0.25
Site Name Land at Conway Road, Higher Cloughfold
Greenfield versus Brownfield Greenfield Designations None
Site Location - Urban Area, Countryside or Green Belt Countryside adjoining the urban area
Current Land Use Private garden
Characteristics of the site reducing the development area
Area available for development 0.16 Net Development Area (ha) 0.16 Density 30 dwellings per hectare Crown Copyright. Licence no.: 10002329
Yield calculated 5 Yield proposed by applicant Current planning permission
AVAILABILITY
Land ownership single ownership
Comments Private ownership
Intentions of landowner developer/landowner willing to deliver residential units in the short term (next 5 years)
Comments The landowner has expressed an interest to develop the garden for residential use in the short term during the call for sites 2016.
Legal constraints / ownership issues no legal or ownership constraints known
Comments
SUITABILITY
Topography flat site or very gentle slope
Comments
Vehicular access access requires improvements
Comments Access via a single narrow lane (Conway Road)
Distance to strategic road network between 1.5km (approximately 1 mile) and 5.5km (approximately 3.5 miles)
Comments 3.9km to A56 junction
Access by public transport high frequency bus service (half hourly or more frequent) within 400m (0.24 miles)
Comments bus stop within 250m with 2 services (10A and 482)
Access to primary school access within 1.5km (approximately 1 mile)

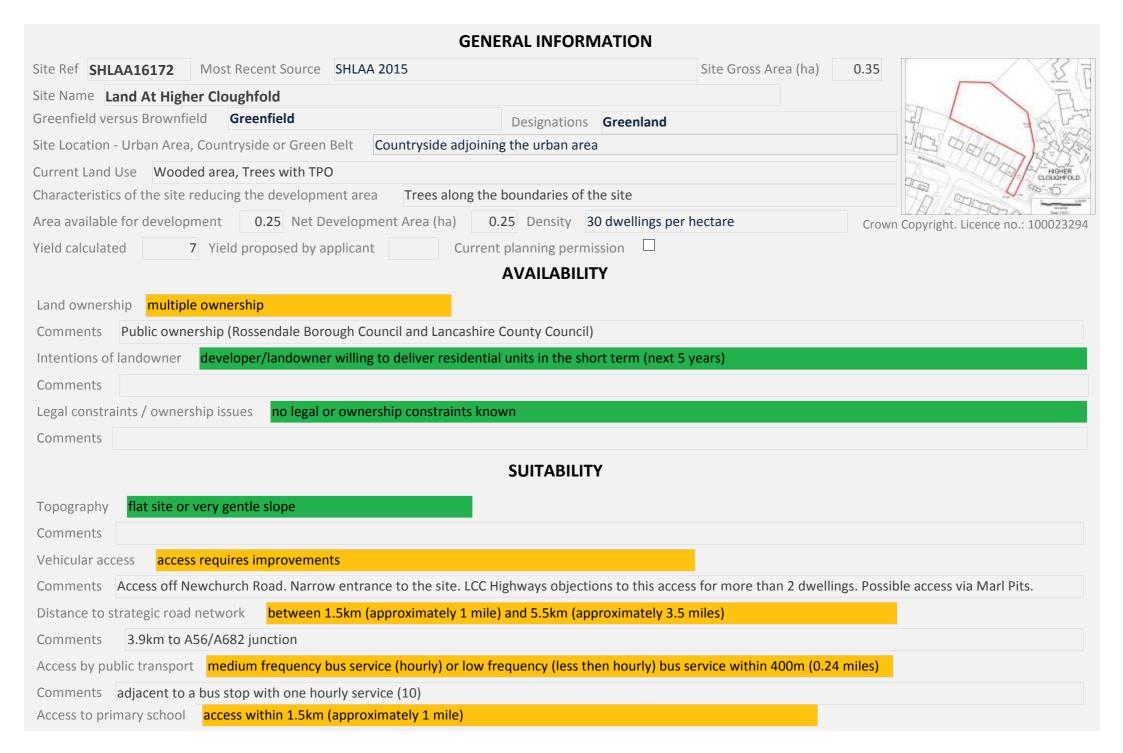
16 August 2018 Page 480 of 1050

Comments 1.1km to St Peter's Roman Catholic Primary School
Access to secondary school access within 5km (approximately 3 miles)
Comments 2.1km to Bacup and Rawtenstall Grammar School
Access to GP surgery access within 3km (1.8 miles)
Comments 1.3km to Rossendale Primary Health Care Centre
Access to a local centre or convenience shop access within 500m (0.31 miles)
Comments 240m to Vintage news and booze convenience store on newchurch Road
Access to a park or play area access within 1.5km (approximately 1 mile)
Comments 500m to Cloughfold play area and 610m to Marl Pits Sports Complex
Flood risk flood zone 1 or low surface water flood risk
Comments Small pockets of land are affected by low risk of surface water flooding
Ecological value located in a Biological Heritage Site, Local Geodiversity Site or Core Area or Stepping Stone areas
Comments 10% of the site within a woodland Steeping stone habitat as identified on the Lancashire ecological network map, however this area has been excluded from the development area
Recreational value no recreational value
Recreational value comme
Heritage assets site within or adjoins a Conservation Area
Comments Adjacent to Cloughfold Conservation Area
Landscape value medium landscape impact
Comments Enclosed Uplands
Land contamination no known issues
Comments
Mineral sterilisation not within a Mineral Safeguarding Area or surface coal area
Comments
Land instability if no known issues and situated in a low risk development area
Comments

16 August 2018 Page 481 of 1050

Comments
Bad neighbour site in residential or retail area
Comments Residential area, playing fields and grassland
Constraints due to utilities no known utilities infrastructure on site
Comments
ACHIEVABILITY
Extra costs of development if some extra costs required
Comments Access improvement.
Market are high value market area (£190 to £210/sqm)
Comments
CONCLUSION
Availability summary Available now
Justification The landowner has expressed an interest to develop the site for residential use within the next 5 years via the call for sites exercise in March 2016.
Suitability summary Suitable now
The site is considered suitable for housing development, subject to agreement by Lancashire County Council highways in terms of accessibility. Potential impacts to the landscape will need to be appropriately mitigated.
Viability and achievability summary Achievable now
Justification The development is considered viable as it is in high value market area, and achievable in the next five years.
Conclusion Deliverable in the next 5 years
Justification The site is considered to be deliverable in the short term.
Delivery (next 5 years) 5 Delivery (6 to 10 years) 0 Delivery (11 to 15 years) 0

16 August 2018 Page 482 of 1050



16 August 2018 Page 483 of 1050

Comments 1100m to St Peter's Roman Catholic Primary School
Access to secondary school access within 5km (approximately 3 miles)
Comments 2240m to Alder Grange Community and Technology College
Access to GP surgery access within 3km (1.8 miles)
Comments 1150m to nearest GP
Access to a local centre or convenience shop access within 500m (0.31 miles)
Comments Within 50m from Higher Cloughfold convenience shop
Access to a park or play area access within 1.5km (approximately 1 mile)
Comments 350m to nearest play area
Flood risk less than 50% in flood zone 2 or affected by medium surface water flood risk
Comments Less than 10% of the site at medium risk of surface water flooding. There is an area at high risk of surface water flooding to the north of the site.
Ecological value not located in or adjacent to a Biological Heritage Site, Local Geodiversity Site or Core Area or Stepping Stone areas
Comments Woodland ecological corridor. Site has a number of mature trees and some trees have a TPO (near Newchurch Road)
Recreational value no recreational value
Recreational value comme
Heritage assets site within or adjoins a Conservation Area
Comments The western part of the site is within Cloughfold Conservation Area
Landscape value low landscape impact
Comments Settled Valleys & Historic Core
Land contamination no known issues
Comments
Mineral sterilisation if entirely within or partly within a Mineral Safeguarding Area or surface coal area
Comments May require further site investigation
Land instability if no known issues and situated in a low risk development area
Comments
Proximity to dangerous structures not within any HSE consultation zones
Comments

16 August 2018 Page 484 of 1050

Bad neighbour site in residential or retail area
Comments Residential properties and leisure centre with playing fields
Constraints due to utilities no known utilities infrastructure on site
Comments
ACHIEVABILITY
Extra costs of development if some extra costs required
Comments Improvement of the access, although there is no potential to widen the access due to the location of the adjoining properties. Flood risk assessment or mitigation against surface water flood risk. High quality design and materials.
Market are high value market area (£190 to £210/sqm)
Comments
CONCLUSION
Availability summary Available now
Justification The site is in public ownership and is available for development.
Suitability summary Suitable in medium to long term
Access onto the site is narrow and there is no possibility to widen the access due to the location of the adjoining properties. The suitability of the access for residential development of 7 dwellings should be assessed by LCC Highways. The mature trees and TPO should be protected and retained. The development should have a high quality design and propose the use of high quality materials to preserve the character of Cloughfold Conservation Area. The site is considered suitable provided that the access is approved by LCC Highways and the design is validated by the Conservation Officer.
Viability and achievability summary Achievable now
Justification There are extra costs associated with the development but since it is situated in a high value market assessment, the development is considered viable. The development can be achieved in the short term.
Conclusion Developable in the medium to long term (within 6 to 10 years, or after 10 years)
The site is available now. It can become suitable for a housing development subject to the vehicular access being approved by LCC highways and subject to the design and materials to be used being approved by the Conservation Officer. The development is viable and can be achieved in the short term once the constraints have been adressed.
Delivery (next 5 years) 0 Delivery (6 to 10 years) 7 Delivery (11 to 15 years) 0

16 August 2018 Page 485 of 1050

GENERAL INFORMATION

Site Ref SHLAA16174 Most Recent Source SHLAA 2015 Site Gross Area (ha) 4.91
Site Name Land Between newchurch Road and Bacup Road, Higher Cloughfold
Greenfield versus Brownfield Greenfield Designations Greenland
Site Location - Urban Area, Countryside or Green Belt Urban Boundary
Current Land Use Open space: grassland, shrub and treed area
Characteristics of the site reducing the development area 75% identified as Woodland Stepping Stone Habitat therefore area reduced by 50% to protect part of the habitat
Area available for development 2.45 Net Development Area (ha) 1.83 Density 30 dwellings per hectare Crown Copyright. Licence no.: 10002329
Yield calculated 55 Yield proposed by applicant Current planning permission
AVAILABILITY
Land ownership single ownership
Comments Public ownership (Rossendale Borough Council)
Intentions of landowner developer/landowner willing to deliver residential units in the short term (next 5 years)
Comments
Legal constraints / ownership issues no legal or ownership constraints known
Comments
SUITABILITY
Topography gradient present but can be mitigated
Comments There is a pronounced slope, however development can still be envisaged.
Vehicular access access requires improvements
Comments Off Co-operation Street or Lambton Gates or new access via potential demolition of a property on Newchurch Road
Distance to strategic road network between 1.5km (approximately 1 mile) and 5.5km (approximately 3.5 miles)
Comments 2.9km / 1.8 miles to A56/ A682 junction
Access by public transport high frequency bus service (half hourly or more frequent) within 400m (0.24 miles)
Comments 200m to bus stop various services, including a quality bus route (464)
Access to primary school access within 1.5km (approximately 1 mile)

16 August 2018 Page 486 of 1050

Comments 1340m to St Peter's Roman Catholic Primary School
Access to secondary school access within 5km (approximately 3 miles)
Comments 2890m to Alder Grange Community & Technology School
Access to GP surgery access within 1km (0.6 miles)
Comments 515m to nearest GP
Access to a local centre or convenience shop access within 500m (0.31 miles)
Comments 500m to Singh convenience store on Bacup Road, 690m to LIDL
Access to a park or play area access within 1.5km (approximately 1 mile)
Comments 400m to playing field behind houses on Bacup Road and 470m to Cloughfold Park and playing field
Flood risk flood zone 1 or low surface water flood risk
Comments Less than 10% of the site at low risk of surface water flooding. The southern boundary of the site, near St John's Court adjoins a flood zone 2.
Ecological value located in a Biological Heritage Site, Local Geodiversity Site or Core Area or Stepping Stone areas
Comments More than 75% part of the site is within a woodland stepping stone habitat. The area available for development has been reduced by 50% to ensure protection of part of the habitat.
Recreational value presence of Public Rights Of Way or informal use
Recreational value comme The site is informally used for recreation. There is a public right of way along the southern of the site
Heritage assets site contains or adjoins a Listed Building
Comments The site adjoins the former Church of St John which is a listed building grade II. The site does not adjoin but is situated 50m away from Cloughfold Conservation Area.
Landscape value low landscape impact
Comments
Land contamination potential contamination issues or known issues but capable of remediation
Comments Less than 10% of the site has potential land contamination issues & the site adjoining a site with contamination issues.
Mineral sterilisation not within a Mineral Safeguarding Area or surface coal area
Comments
Land instability if known issues and land engineering works required or adjoining a high risk development ar
Comments Some comments were received regarding the instability of the land due to its geological nature.

16 August 2018 Page 487 of 1050

Proximity to dangerous structures not within any HSE consultation zones
Comments
Bad neighbour site in residential or retail area
Comments Site surrounded by residential use and allotments garden
Constraints due to utilities no known utilities infrastructure on site
Comments
ACHIEVABILITY

Extra costs of development if some extra costs required Comments Land engineering to flatten the site. Access improvements. Ecological and historical heritage assessment. Land contamination and stability survey. medium value market area (£170/sgm) Market are Comments

CONCLUSION

Available now Availability summary

Justification The site is in public ownership and is available for development.

Suitable now Suitability summary

Justification There is a pronounced slope on site, but it can be mitigated to allow development. There are potential vehicular access from Co-operation Street and Lambton Gates. The site is situated 1.8 miles from a strategic road and has good access to public transport. A GP surgery, play area and local convenience store are available within walking distances, but other local services such as a primary and secondary school are situated further away and residents will be reliant on public or private transport to access them. Three quarters of the site are identified as woodland Stepping Stone Habitat, therefore the development should aim to preserve or mitigate the site's important ecological value. The area available for development has been reduced by 50% to allow for protection of part of the habitat. The public right of way along the southern boundary should be retained. The site adjoins the former St John's Church which is a Listed Building Grade II, therefore an heritage impact assessment will be required. The site is also situated 50m away from Cloughfold Conservation Area, therefore high quality design and materials are expected to preserve the character of the local area. Small pockets of land have potential land contamination issues thus a land contamination survey is recommended. Also, some comments were received regarding the land stability of the site, therefore a land stability investigation is likely to be needed. The site has some constraints, however the site is considered suitable provided that the issues are adequately addressed.

Viability and achievability summary Achievable now

Justification There are extra costs associated with a housing development on the site, however the site is within a medium value market area thus the development is considered viable. The development is considered achievable on this site in the short term.

Conclusion Deliverable in the next 5 years

16 August 2018 Page 488 of 1050 The site is available and suitable for a housing development provided that the constraints have been addressed (i.e. topography, ecological value, heritage assessment, potential land contamination and instability). The development is considered viable and can be achieved in the medium to long term.

Delivery (next 5 years)

55 Delivery (6 to 10 years)

0 Delivery (11 to 15 years)

16 August 2018 Page 489 of 1050

GENERAL INFORMATION

Site Ref SHLAA16179 Most Recent Source SHLAA 2015 Site Gross Area (ha)	0.66
Site Name Rear Of Union Street, Hurst Crescent, Rawtenstall	D D OUT
Greenfield versus Brownfield Greenfield Designations None	A SUPPLY
Site Location - Urban Area, Countryside or Green Belt Countryside adjoining the urban area	
Current Land Use Wooded area	D.S. II FOLL
Characteristics of the site reducing the development area Ownership with intentions unknown for a third of the site	my a
Area available for development 0.44 Net Development Area (ha) 0.44 Density 30 dwellings per hectare	Crown Copyright. Licence no.: 100023294
Yield calculated 13 Yield proposed by applicant Current planning permission	
AVAILABILITY	
Land ownership multiple ownership	
Comments Private and public ownership. Two thirds of the site are in public ownership.	
Intentions of landowner developer/landowner willing to deliver residential units in the short term (next 5 years)	
Comments The part in public ownership (three quarters) is available for development, The part in private ownership is not currently	available for development.
Legal constraints / ownership issues no legal or ownership constraints known	
Comments	
SUITABILITY	
Topography gradient present but can be mitigated	
Comments	
Vehicular access access requires improvements	
Comments Access via Waingate Road which is a narrow lane leading to a track	
Distance to strategic road network between 1.5km (approximately 1 mile) and 5.5km (approximately 3.5 miles)	
Comments 2.9km to A56 /A682 junction	
Access by public transport medium frequency bus service (hourly) or low frequency (less then hourly) bus service within 400m (0.24	miles)
Comments 100m to bus stop with hourly service (10)	
Access to primary school access within 1.5km (approximately 1 mile)	

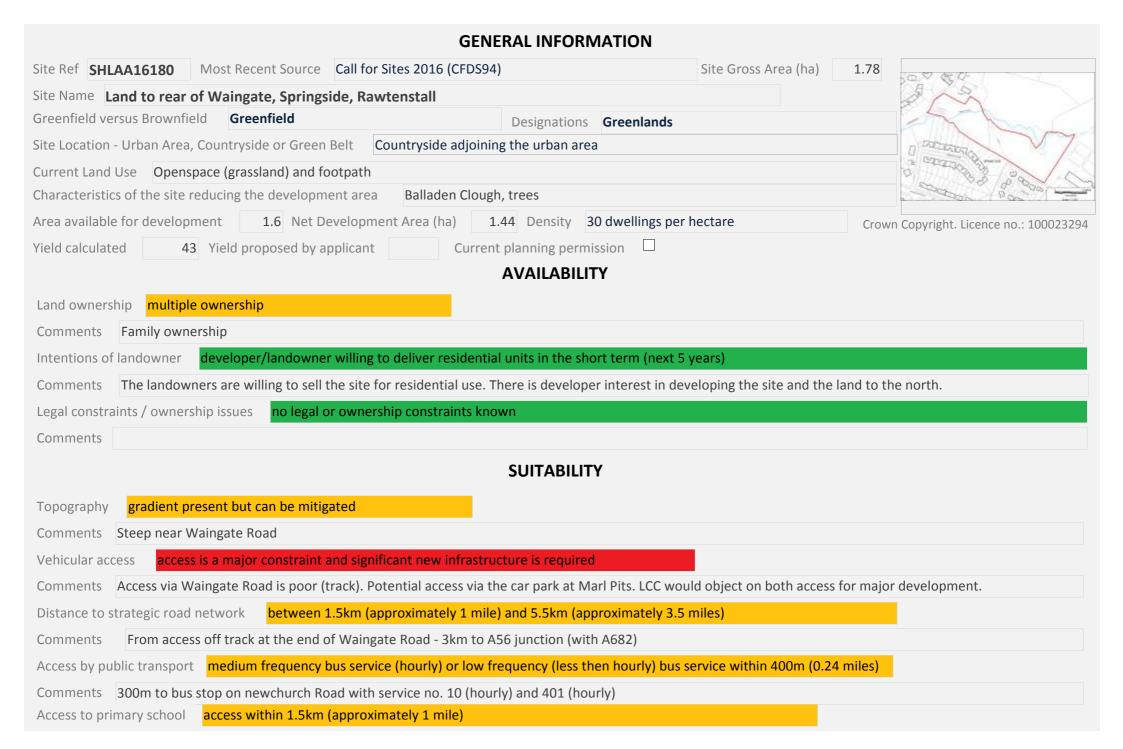
16 August 2018 Page 490 of 1050

Comments 700m to St Mary's Rawtenstall Church of England Primary School
Access to secondary school access within 1.5km (approximately 1 mile)
Comments 1500m to Alder Grange Community and Technology School
Access to GP surgery access within 1km (0.6 miles)
Comments 750m to nearest GP
Access to a local centre or convenience shop access within 1.5km (approximately 1 mile)
Comments 700m to ASDA
Access to a park or play area access within 1.5km (approximately 1 mile)
Comments 550m to nearest play area
Flood risk flood zone 1 or low surface water flood risk
Comments Waingate Road is at high risk of surface water flooding
Ecological value not located in or adjacent to a Biological Heritage Site, Local Geodiversity Site or Core Area or Stepping Stone areas
Comments Considerable semi-mature woodland on the site
Recreational value presence of Public Rights Of Way or informal use
Recreational value comme Public right of way going through the site and along Waingate Road
Heritage assets site does not contain or adjoin a Listed Building and site is not within or adjoins a Conservation Area
Comments Several listed buildings are present in the vicinity but none is adjoining the site.
Landscape value low landscape impact
Comments Suburban and Historic Core landscape character type
Land contamination no known issues
Comments SPC South West
Mineral sterilisation not within a Mineral Safeguarding Area or surface coal area
Comments
Land instability if severe instability issues or entirely or partly within a high risk development area
Comments May require further site investigation or a coal mining risk assessment
Proximity to dangerous structures not within any HSE consultation zones
Comments

16 August 2018 Page 491 of 1050

Bad neighbour site in residential or retail area
Comments
Constraints due to utilities no known utilities infrastructure on site
Comments
ACHIEVABILITY
Extra costs of development if some extra costs required
Comments Land engineering works to stabilise the site and enable development. Access improvements.
Market are medium value market area (£170/sqm)
Comments
CONCLUSION
Availability summary Available now
Justification The two thirds of the site in public ownership is available for development.
Suitability summary Not suitable
There is a significant slope and potential land stability issues. Thus land engineering works are likely to be required prior to development. The access via Waingate Road is poor, as it is a narrow lane, and would benefit from improvements (e.g. widening of the road). The road is also an area of high flood risk. The public right of way would need to be maintained. The site is not considered suitable.
Viability and achievability summary Achievable in medium to long term
There are extra costs associated with the development of the site, however the site is within a medium value market area and is therefore considered viable. No developer has expressed an interest for the site, however there are new houses being built to the south of the site, so the area is attractive to developers. The site is considered to be achievable in the medium to long term.
Conclusion Not developable or not to be included in the SHLAA
Justification The site is available now, but not considered suitable due to access, land topography and stability issues. T
Delivery (next 5 years) 0 Delivery (6 to 10 years) 0 Delivery (11 to 15 years) 0

16 August 2018 Page 492 of 1050



16 August 2018 Page 493 of 1050

Comments 880m to St Mary's Rawtenstall Church of England Primary School
Access to secondary school access within 1.5km (approximately 1 mile)
Comments Alder Grange High school within 600 via footpath, 1.5km by road
Access to GP surgery access within 1km (0.6 miles)
Comments 930m to St Jame's Medical centre
Access to a local centre or convenience shop access within 500m (0.31 miles)
Comments within 300m to convenience shop on Newchurch Road
Access to a park or play area access within 1.5km (approximately 1 mile)
Comments Within 650m to playing field off Greenbank Park
Flood risk flood zone 1 or low surface water flood risk
Comments Small parts of the site are at high, medium and low risk of surface water flooding, especially around balladen Clough. The zone has been excluded from the area available for development.
Ecological value not located in or adjacent to a Biological Heritage Site, Local Geodiversity Site or Core Area or Stepping Stone areas
Comments
Recreational value presence of Public Rights Of Way or informal use
Recreational value comme Footpath going through the site
Heritage assets site does not contain or adjoin a Listed Building and site is not within or adjoins a Conservation Area
Comments Waingate Farmhouse LB within 30m
Landscape value low landscape impact
Comments Settled Valley landscape character type. The landscape assessment of the site concluded in 2015 that the eastern part of the site is suitable for development with mitigation.
Land contamination no known issues
Comments
Mineral sterilisation if entirely within or partly within a Mineral Safeguarding Area or surface coal area
Comments May require further site investigation
Land instability if no known issues and situated in a low risk development area
Comments

16 August 2018 Page 494 of 1050

Proximity to dangerous structures not within any HSE consultation zones
Comments
Bad neighbour site in residential or retail area
Comments
Constraints due to utilities no known utilities infrastructure on site
Comments
ACHIEVABILITY
Extra costs of development if some extra costs required
Comments New access to be created from Marl Pits car park (need approval from Lancashire County Council Highways)
Market are high value market area (£190 to £210/sqm)
Comments
CONCLUSION
Availability summary Available now
Justification The site is available in the short term as the landowners have expressed the interest to sell the site for housing development and a developer has shown interest.
Suitability summary Suitable in medium to long term
Justification Access is a constraint. If a new access is created off the car park at Marl Pits and approved by Lancashire County Council highway then the site will become suitable. It is considered that the site is suitable in the medium to long term.
Viability and achievability summary Achievable now
Justification There are some costs associated with the creation of a new access, however, the site is situated in a high value market area, so the development is considered to be viable. A developer has expressed an interest in developing the site, therefore the site is considered to be deliverable in the short term.
Conclusion Developable in the medium to long term (within 6 to 10 years, or after 10 years)
The site is available now, however it is not currently suitable due mainly to the vehicular access. If the access can be improved and approved by LCC Highways then the site can become suitable for a housing development. The development is considered suitable and achievable in the short term. Overall, the site is developable in the medium term.
Delivery (next 5 years) 0 Delivery (6 to 10 years) 43 Delivery (11 to 15 years) 0

16 August 2018 Page 495 of 1050

GENERAL INFORMATION

Site Ref SHLAA16181 Most Recent Source Call for sites 2016 (CFDS53) Site Gross Area (ha) 6.15	a la 1
Site Name Land off Waingate Lane, Rawtenstall	100/
Greenfield versus Brownfield Greenfield Designations None	
Site Location - Urban Area, Countryside or Green Belt Countryside adjoining the urban area	- F 700
Current Land Use Fields	or o
Characteristics of the site reducing the development area None	ON DESCRIPTION
Area available for development 6.15 Net Development Area (ha) 4.6 Density 30 dwellings per hectare	vn Copyright. Licence no.: 100023294
Yield calculated 138 Yield proposed by applicant Current planning permission	
AVAILABILITY	
Land ownership single ownership	
Comments private ownership (owned by a developer)	
Intentions of landowner developer/landowner willing to deliver residential units in the short term (next 5 years)	
Comments The developer expressed an interest to develop the site for housing during the call for sites exercise in March 2016.	
Legal constraints / ownership issues no legal or ownership constraints known	
Comments	
SUITABILITY	
Topography gradient present but can be mitigated	
Comments Mixed slopes	
Vehicular access access is a major constraint and significant new infrastructure is required	
Comments Poor access from Waingate Lane which is a narrow track. Possible access from Hurst Lane or via Marl Pits car park.	
Distance to strategic road network between 1.5km (approximately 1 mile) and 5.5km (approximately 3.5 miles)	
Comments 3km / 1.8miles to A56/A682 junction	
Access by public transport no bus services within 400m (0.24 miles)	
Comments 450m to bus stop with an hourly service (10)	
Access to primary school access within 1.5km (approximately 1 mile)	

16 August 2018 Page 496 of 1050

Comments 600m to St Paul's Constable primary school via footpath and 1.7km by road
Access to secondary school access within 1.5km (approximately 1 mile)
Comments 1670m to Alder Grange Community and Technology school by road, 600m via footpath
Access to GP surgery access within 1km (0.6 miles)
Comments 970m to nearest GP
Access to a local centre or convenience shop access within 1.5km (approximately 1 mile)
Comments ASDA superstore within 1km
Access to a park or play area access within 1.5km (approximately 1 mile)
Comments 1100m to nearest playing area
Flood risk less than 50% in flood zone 2 or affected by medium surface water flood risk
Comments Less than 10% of the site affected by medium risk of surface water flooding (especially Waingate Lane)
Ecological value not located in or adjacent to a Biological Heritage Site, Local Geodiversity Site or Core Area or Stepping Stone areas
Comments
Recreational value presence of Public Rights Of Way or informal use
Recreational value comme Public rights of way across the site
Heritage assets site contains or adjoins a Listed Building
Comments Waingate Farm is a listed building (grade II) adjoining the site. Other listed buildings are situated in the vicinity.
Landscape value high landscape impact
Comments Enclosed Uplands & Settled Valleys. An independent landscape assessment concluded, in 2015, that the site is not suitable for development on landscape grounds.
Land contamination no known issues
Comments
Mineral sterilisation if entirely within or partly within a Mineral Safeguarding Area or surface coal area
Comments May require further site investigation
Land instability if no known issues and situated in a low risk development area
Comments
Proximity to dangerous structures not within any HSE consultation zones

16 August 2018 Page 497 of 1050

Comments
Bad neighbour site in residential or retail area
Comments
Constraints due to utilities no known utilities infrastructure on site
Comments
ACHIEVABILITY
Extra costs of development if some extra costs required
Comments Access improvements or new access required. Flood risk, heritage and landscape assessment.
Market are high value market area (£190 to £210/sqm)
Comments
CONCLUSION
Availability summary Available now
ustification The site is owned by a developer who has expressed an interest to develop the site. It is available for a housing development.
Suitability summary Suitable in medium to long term
Vehicular access to the site is a significant constraint. Hurst Lane is a narrow lane that is accessed from Union Street which is narrow and steep. Another potential access is from the car park at Marl Pits via another development site to the south, but it requires approval from LCC Highways. The site is situated 1.8 miles away from a strategic road network and more than 400m from a bus stop with an hourly bus service. The primary and secondary schools are accessible by walk. Other local services are situated further away. Since the site is situated more than 400m to an hourly bus service, future residents are likely to rely on private cars. Less than 10% is affected by medium risk of surface water flooding but since the site is over 1ha, a flood risk assessment would be required. The public rights of way should be maintained. A heritage assessment is needed as Waingate Farm (listed building grade II) adjoins the site. It is to be noted that a landscape assessment undertook in 2015 concluded that the site is not suitable for development. The site is not considered suitable now, due to the constraints identified (e.g. access, heritage and landscape impact). However, the site can become suitable in the long term provided that those constraints are adequately addressed.
Viability and achievability summary Achievable in medium to long term
ustification There are extra costs associated with the development (e.g. access infrastructure improvements, flood risk, heritage and landscape assessment), however the

There are extra costs associated with the development (e.g. access infrastructure improvements, flood risk, heritage and landscape assessment), however the site is situated in a high value market area, therefore the development is considered viable. The land is owned by a developer who has expressed an interest to develop the site, thus part of the site is achievable in the short term (first 60 dwellings) and the remaining part is achievable in the medium term (78 dwellings) taking into consideration a 2 year leading time period and a build out rate of 20 dwellings a year.

Conclusion Developable in the medium to long term (within 6 to 10 years, or after 10 years)

16 August 2018 Page 498 of 1050

The site is available now, however it is not currently suitable. Indeed, significant constraints such as poor vehicular access, potential impacts on heritage asset and on the landscape have been identified. The site can however become suitable in the long term provided that those constraints are adequately addressed. The development is considered viable and the developer has expressed an interest to develop the site. The site is developable in the long term.

Delivery (next 5 years)

O Delivery (6 to 10 years)

O Delivery (11 to 15 years)

16 August 2018 Page 499 of 1050

GENERAL INFORMATION

Site Ref SHLAA16393 Most Recent Source Draft Site Allocations 2015 Site Gross Area (ha) 5.94
Site Name Land off Newchurch Road, east of Johnny Barn, Rawtenstall
Greenfield versus Brownfield Greenfield Designations None
Site Location - Urban Area, Countryside or Green Belt Countryside adjoining the urban area
Current Land Use Fields
Characteristics of the site reducing the development area TPO's and easements
Area available for development 4.67 Net Development Area (ha) 3.5 Density 30 dwellings per hectare Crown Copyright. Licence no.: 100023294
Yield calculated 105 Yield proposed by applicant Current planning permission
AVAILABILITY
Land ownership single ownership
Comments Private ownership
Intentions of landowner developer/landowner willing to deliver residential units in the short term (next 5 years)
Comments The landowner supports the development of housing on this land in the short or medium term. Also a developer has expressed an interest.
Legal constraints / ownership issues no legal or ownership constraints known
Comments
SUITABILITY
Topography gradient present but can be mitigated
Comments Pretty level but slight gradient up hill
Vehicular access access requires improvements
Comments There is an existing paved single track access up to Far Heightside from Newchurch Road but this should be capable of improvement
Distance to strategic road network between 1.5km (approximately 1 mile) and 5.5km (approximately 3.5 miles)
Comments 3.9km to A56
Access by public transport medium frequency bus service (hourly) or low frequency (less then hourly) bus service within 400m (0.24 miles)
Comments Hourly No.10
Access to primary school access within 500m (0.31 miles)

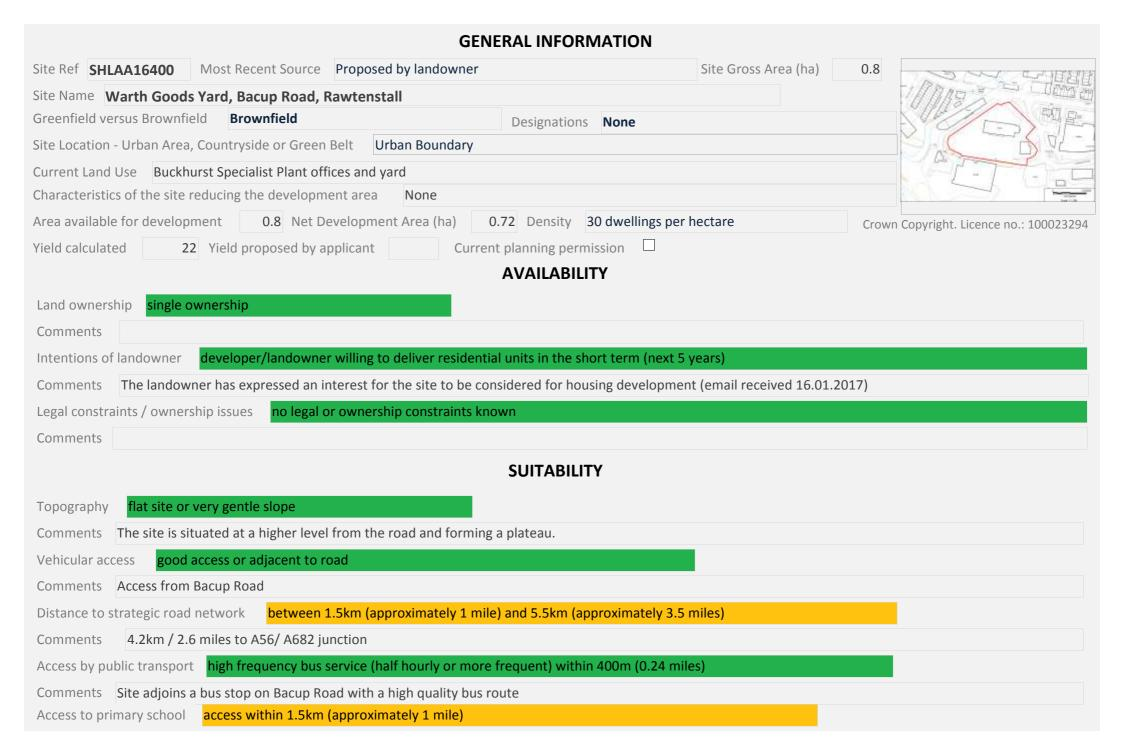
16 August 2018 Page 500 of 1050

Comments 500m to St Peter's Roman Catholic Primary School
Access to secondary school access within 1.5km (approximately 1 mile)
Comments 1342m to Bacup and Rawtenstall Grammar School; 1.9km to Alder Grange
Access to GP surgery access within 3km (1.8 miles)
Comments 1730m to nearest GP
Access to a local centre or convenience shop access within 500m (0.31 miles)
Comments 275 m to Corner Shop at the top of Dobbin Lane
Access to a park or play area access within 1.5km (approximately 1 mile)
Comments 360m to nearest play area
Flood risk less than 50% in flood zone 2 or affected by medium surface water flood risk
Comments There is a small area of Level 3 Surface Water flood risk by the site entrance and at the top centre of the site from a stream
Ecological value not located in or adjacent to a Biological Heritage Site, Local Geodiversity Site or Core Area or Stepping Stone areas
Comments There are two TPO's within the site plus immediately outside the site. One TPO blocks access to the eastern area of the land near Heightside.
Recreational value presence of Public Rights Of Way or informal use
Recreational value comme Public Right of Way down main access track
Heritage assets site contains or adjoins a Listed Building
Comments Far corner of site adjoins Heightside but this is largely screened by extensive planting
Landscape value medium landscape impact
Comments Majority in Settled Valleys but small part of upper element within Enclosed Uplands
Land contamination potential contamination issues or known issues but capable of remediation
Comments A small area with potential contamination within the north of site.
Mineral sterilisation if entirely within or partly within a Mineral Safeguarding Area or surface coal area
Comments May require further site investigation
Land instability if no known issues and situated in a low risk development area
Comments
Proximity to dangerous structures not within any HSE consultation zones
Comments

16 August 2018 Page 501 of 1050

Bad neighb	
Comments	Residential and agricultural area
Constraints	s due to utilities presence of utilities infrastructure on site that can affect development
Comments	Very minor part of east of site has a UU easement through it
	ACHIEVABILITY
Extra costs (of development no extra costs to what is normally required (e.g. planning conditions, affordable housing, planning obligations)
Comments	No great abnormal costs
Market are	high value market area (£190 to £210/sqm)
Comments	Some high value properties along Newchurch Road
	CONCLUSION
Availability s	summary Available now
Justification	Landowner supports development
Suitability su	summary Suitable now
Justification	The site is suitable for development subject to consideration of access; setting of Heightside; TPO's and flood risk. Upper area of site within "enclose should be protected from development while the very eastern part of the land west of the wooded stream has not been included in the developable because of impact on TPO; Heightside setting and presence of utility easement.
Viability and	d achievability summary Achievable now
Justification	The site is in a highly viable location quite close to Rawtenstall with only limited constraints to development.
Conclusion	Deliverable in the next 5 years
Justification	Site is attractive for development and is reasonably sustainable. Attention would need to be paid to overall setting and design should be of a high st Construction is likely to start within the next 5 years with completion expected in the medium term. The eastern area beyond the wooded clough ha excluded.
D.1 /	ext 5 years) 60 Delivery (6 to 10 years) 45 Delivery (11 to 15 years) 0

16 August 2018 Page 502 of 1050



16 August 2018 Page 503 of 1050

Comments 525m to Newchurch St Nicholas Church school via a footpath
Access to secondary school access within 1.5km (approximately 1 mile)
Comments 750m to Bacup and Rawtenstall Grammar School
Access to GP surgery access within 1km (0.6 miles)
Comments 525m to Waterfoot Health Centre
Access to a local centre or convenience shop access within 500m (0.31 miles)
Comments 185m to Waterfoot Local Centre
Access to a park or play area access within 1.5km (approximately 1 mile)
Comments 875m to Playing field near Hugh Mill
Flood risk flood zone 1 or low surface water flood risk
Comments The site adjoins a flood zone 2
Ecological value not located in or adjacent to a Biological Heritage Site, Local Geodiversity Site or Core Area or Stepping Stone areas
Comments
Recreational value no recreational value
Recreational value comme
Heritage assets site does not contain or adjoin a Listed Building and site is not within or adjoins a Conservation Area
Lower Lench Farm situated 200m to the south and St James the Great situated 140m to the east but none adjoining the site. The old railway warehouse is not listed but does have some historic interest.
Landscape value low landscape impact
Comments Mainly within Industrial Age landscape character and a third is within Settled Valleys character area.
Land contamination potential contamination issues or known issues but capable of remediation
Comments Potential land contamination issues on most of the site
Mineral sterilisation not within a Mineral Safeguarding Area or surface coal area
Comments
Land instability if no known issues and situated in a low risk development area
Comments
Proximity to dangerous structures not within any HSE consultation zones

16 August 2018 Page 504 of 1050

Comments
Bad neighbour site in an industrial or employment area
Comments Concrete batching plant in the surrounding area generating noise
Constraints due to utilities no known utilities infrastructure on site
Comments
ACHIEVABILITY
Extra costs of development if some extra costs required
Comments Demolition of existing building or conversion into apartments. Land contamination survey and potential land remediation.
Market are medium value market area (£170/sqm)
Comments
CONCLUSION
Availability summary Available now
Justification The landowner put the site forward to be considered within the SHLAA for a residential development. The site is considered available for development in the short term.
Suitability summary Not suitable
The site has potential land contamination issues therefore a land contamination survey is recommended. If land contamination is found it should be adequately remediated. The site is part of a larger employment area with a concrete batching site in the proximity, generating some noise. Although there are some residential properties along Bacup Road, the site does not appear to be in a suitable place for a residential scheme.
Viability and achievability summary Achievable in medium to long term
Justification Extra costs have been identified (e.g. land contamination survey and potential remediation), however the site is within a medium market value area, therefore a residential development is considered viable. No developer has expressed an interest in developing the site, therefore the achievability is likely to be within the medium to long term.
Conclusion Not developable or not to be included in the SHLAA
Justification The site is available now, however it does not appear to be a suitable location for a residential scheme due to the proximity to industrial activities (e.g. concrete batching plant). The site is not considered developable.
Delivery (next 5 years) 0 Delivery (6 to 10 years) 0 Delivery (11 to 15 years) 0

16 August 2018 Page 505 of 1050

16 August 2018 Page 506 of 1050

WARD Longholme

16 August 2018 Page 507 of 1050

GENERAL INFORMATION

Site Ref SHLAA16227 Most Recent Source Officer suggestion	Site Gross Area (ha)	0.51	X (1)
Site Name Land behind no. 173 to 187 Haslingden Old Road, Rawtenstall			
Greenfield versus Brownfield Greenfield Designations None			
Site Location - Urban Area, Countryside or Green Belt Countryside adjoining the urban area			
Current Land Use Grassland		CIVITY OF T	
Characteristics of the site reducing the development area None		ффффф	on dang <u>+ ac</u>
Area available for development 0.51 Net Development Area (ha) 0.45 Density 30 dwelling	ings per hectare	Crown Copyright. L	icence no.: 100023294
Yield calculated 13 Yield proposed by applicant Current planning permission			
AVAILABILITY			
Land ownership multiple ownership			
Comments Private ownership (1 Land Title with 2 landowners)			
Intentions of landowner developer/landowner willing to deliver residential units in the short term	(next 5 years)		
Comments The landowners are interested in releasing the site for development (phone call receive	ed 28.11.2016)		
Legal constraints / ownership issues no legal or ownership constraints known			
Comments			
SUITABILITY			
Topography gradient present but can be mitigated			
Comments Site slopes gently toward the south-east			
Vehicular access access requires improvements			
Potential access via the single track lane leading to Spring Bank Farm and Cribden View Haslingden Old Road which is in the same ownership as the field.	but subject to a ransom strip. Or	access from Spring Ba	ank Barn on
Distance to strategic road network between 1.5km (approximately 1 mile) and 5.5km (approximately 1 mile)	tely 3.5 miles)		
Comments 3.1km / 1.9 miles to A56/A682 junction			
Access by public transport medium frequency bus service (hourly) or low frequency (less then hourly	ly) bus service within 400m (0.24	l miles)	
Comments 60m to a bus stop on Hasligden Old Road with access to an hourly bus service (11)			
Access to primary school access within 500m (0.31 miles)			

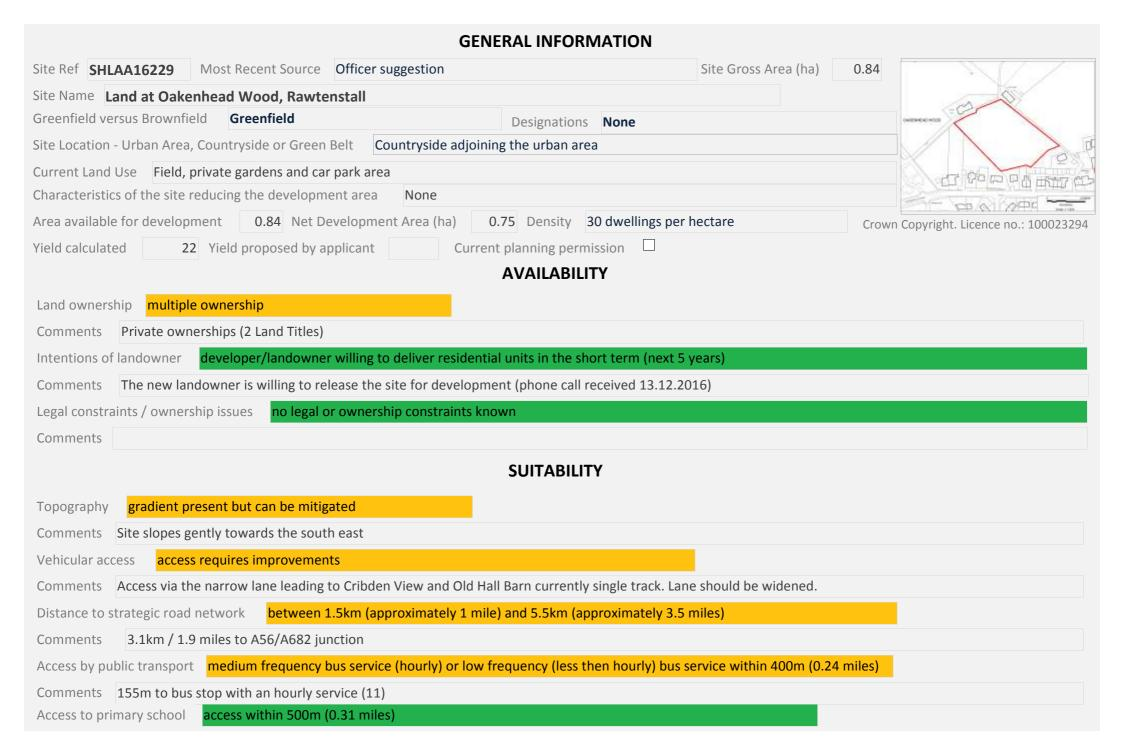
16 August 2018 Page 508 of 1050

Comments 415m to St James The-Less Primary School
Access to secondary school access within 5km (approximately 3 miles)
Comments 1745m to Alder Grange Technology and Community School
Access to GP surgery access within 3km (1.8 miles)
Comments 1075m to nearest GP
Access to a local centre or convenience shop access within 1.5km (approximately 1 mile)
Comments 1km to ASDA superstore
Access to a park or play area access within 300m (0.18 miles)
Comments 270m to nearest play area
Flood risk flood zone 1 or low surface water flood risk
Comments
Ecological value not located in or adjacent to a Biological Heritage Site, Local Geodiversity Site or Core Area or Stepping Stone areas
Comments
Recreational value no recreational value
Recreational value comme
Heritage assets site does not contain or adjoin a Listed Building and site is not within or adjoins a Conservation Area
Comments
Landscape value medium landscape impact
Comments The landscape assessment concluded in 2015 that the site is suitable for development with mitigation.
Land contamination no known issues
Comments
Mineral sterilisation not within a Mineral Safeguarding Area or surface coal area
Comments
Land instability if no known issues and situated in a low risk development area
Comments
Proximity to dangerous structures not within any HSE consultation zones

16 August 2018 Page 509 of 1050

Comments	
Bad neighbou	site in residential or retail area
Comments F	arm, residential properties, children's centre and fields
Constraints du	ue to utilities no known utilities infrastructure on site
Comments	
	ACHIEVABILITY
Extra costs of	development if some extra costs required
Comments Vo	ehicular access improvements
Market are h	igh value market area (£190 to £210/sqm)
Comments	
	CONCLUSION
Availability sur	mmary Available now
	The landowner has responded to a letter sent on 15th November 2016 via a phone call, stating his interest in releasing the site for a housing development. The site is considered available in the short term.
Suitability sum	mary Suitable in medium to long term
i i s	The vehicular access to the site requires improvements. The access can either be via a lane to the east of Spring Bank Barn situated on Haslingden Old Road which is a narrow lane or via the lane leading to Cribden View and Spring Bank Farm but likely to be subject to a ransom strip. The access will need to be approved by LCC Highways. Traffic around the schools is severe at school time. The site is situated 1.9 miles away from a strategic road and has access to an nourly bus service. The primary school and local park are within walking distances. Other services such as the secondary school, GP surgery and local store are situated further away, although there is an hourly bus service to Rawtenstall and Haslingden. The site is in proximity to Rawtenstall Town Centre and is considered to be in a sustainable location. The site is considered suitable for a housing development, provided that the current single track vehicular access is mproved and approved by LCC Highways.
Viability and a	chievability summary Achievable now
	The vehicular access requires improvement and this will incur extra costs. However, since the site is within a high value market area, the development is considered viable. The development is achievable in the short term.
Conclusion D	peliverable in the next 5 years
	The site is likely to be available in the short term, and is considered suitable for development provided that the vehicular access is improved and then approved by LCC Highways. The development is viable and considered achievable in the short term.
Delivery (next	5 years) 13 Delivery (6 to 10 years) 0 Delivery (11 to 15 years) 0

16 August 2018 Page 510 of 1050



16 August 2018 Page 511 of 1050

Comments 375m to St James The-Less Roman Catholic Primary School
Access to secondary school access within 5km (approximately 3 miles)
Comments 1815m to Alder Grange Technology and Community School
Access to GP surgery access within 3km (1.8 miles)
Comments 1140m to nearest GP
Access to a local centre or convenience shop access within 1.5km (approximately 1 mile)
Comments 1km to ASDA superstore
Access to a park or play area access within 300m (0.18 miles)
Comments 70m to nearest play area
Flood risk flood zone 1 or low surface water flood risk
Comments
Ecological value not located in or adjacent to a Biological Heritage Site, Local Geodiversity Site or Core Area or Stepping Stone areas
Comments
Recreational value presence of Public Rights Of Way or informal use
Recreational value comme Public right of way along the access land and the northern boundary.
Heritage assets site does not contain or adjoin a Listed Building and site is not within or adjoins a Conservation Area
Comments
Landscape value medium landscape impact
Comments Industrial age and settled valleys but prominent location.
Land contamination no known issues
Comments
Mineral sterilisation not within a Mineral Safeguarding Area or surface coal area
Comments
Land instability if no known issues and situated in a low risk development area
Comments
Proximity to dangerous structures not within any HSE consultation zones
Comments

16 August 2018 Page 512 of 1050

Bad neighbour site in residential or retail area
Comments Residential properties and fields
Constraints due to utilities no known utilities infrastructure on site
Comments
ACHIEVABILITY
Extra costs of development if some extra costs required
Comments Vehicular access improvements
Market are high value market area (£190 to £210/sqm)
Comments
CONCLUSION
Availability summary Available now
Justification The new landowner has expressed an interest in developing the site.
Suitability summary Suitable now
The site is accessible via a narrow lane off Haslingden Old Road. If the lane can be widened, this would greatly improve the access. Future residents will be able to access an hourly bus service for commuting and to access local services situated further away (e.g. secondary school, GP surgery and local store). However, residents are likely to rely on private car if the frequency of the bus service is not increased. The site is considered suitable for a housing development provided that the access can be improved and is then approved by LCC Highways.
Viability and achievability summary Achievable now
Justification The vehicular access is via a narrow lane and would require improvements. The site is within a high value market area, so the development is considered viable. The development can be achieved in the short term.
Conclusion Deliverable in the next 5 years
Justification The site is available now and is considered suitable for a housing development provided that the access can be improved and then approved by LCC Highways. The development is viable and can be achieved in the short term.
Delivery (next 5 years) 22 Delivery (6 to 10 years) 0 Delivery (11 to 15 years) 0

16 August 2018 Page 513 of 1050

GENERAL INFORMATION

Site Ref SHLAA16232 Mo	ost Recent Source Call for Sit	es 2016 (CFDS02)			Site Gross Area (ha)	0.7	HELLE DE LA STONE
Site Name Land adjacent 13	0 Haslingden Road, Rawte	nstall					H 130 00
Greenfield versus Brownfield	Greenfield		Designations	None			Ammenda Salan
Site Location - Urban Area, Cou	intryside or Green Belt Gre	en Belt adjoining	the urban area				
Current Land Use Grassland a	and treed area						
Characteristics of the site reduc	cing the development area	•	•	,	woodland Stepping Sto I by 50% to protect par		
Area available for development	t 0.35 Net Development	Area (ha) 0.	35 Density 3	0 dwellings per h	ectare	Crowi	n Copyright. Licence no.: 100023294
Yield calculated 10 Yi	eld proposed by applicant	Current	planning permi	ssion			
			AVAILABILI	ΓΥ			
Land ownership single owne	rship						
Comments Private ownersh	ip						
Intentions of landowner dev	veloper/landowner willing to	deliver residential	l units in the sho	ort term (next 5 y	ears)		
	expressed the willingness to re						
Legal constraints / ownership i				<u>'</u>	,		
Comments							
			CLUTABULT	· · · · · · · · · · · · · · · · · · ·			
			SUITABILIT	Y			
Topography steep slope gra	dient prohibiting developmer	it					
Comments The sites slopes s	significantly towards the A682						
Vehicular access access is a	major constraint and significa	ant new infrastruc	cture is required	l			
Comments There is no acces	s from the A682 and the acce	ss from Halsingde	en Old Road will	incur the felling o	down of trees protected	d by TPO.	
Distance to strategic road netv	work within 1.5km (approx	imately 1 mile)					
Comments 2.3km / 1.4 mile	es from the A56/A682 junctio	n					
Access by public transport hi	gh frequency bus service (hal	hourly or more f	requent) within	400m (0.24 miles	s)		
Comments Adjacent to a bus	s stop with access to 2 bus ser	vices include the	quality route 46	54			

16 August 2018 Page 514 of 1050

Access to primary school access within 1.5km (approximately 1 mile)
Comments 1265m to St Mary's Rawtenstall Church of England School
Access to secondary school access within 5km (approximately 3 miles)
Comments 2095m to Alder Grange Technology and Community School
Access to GP surgery access within 3km (1.8 miles)
Comments 1300m to nearest GP
Access to a local centre or convenience shop access within 500m (0.31 miles)
Comments Within 400m to Tesco superstore via footpath
Access to a park or play area access within 300m (0.18 miles)
Comments 7m to nearest play area
Flood risk flood zone 1 or low surface water flood risk
Comments Adjacent to areas at high risk of surface water flooding
Ecological value located in a Biological Heritage Site, Local Geodiversity Site or Core Area or Stepping Stone areas
Comments Whole site within woodland stepping stone habitat as identified on the lancashire ecological network map
Recreational value presence of Public Rights Of Way or informal use
Recreational value comme Public right of way along the southern boundary of the site
Heritage assets site does not contain or adjoin a Listed Building and site is not within or adjoins a Conservation Area
The site is within 100m to Rawtenstall Town Centre Conservation Area and the Former United Methodist Church and Hardman's Mill are two listed buildings situated within a 200m radius
Landscape value low landscape impact
Comments Industrial Age and Settled Valleys
Land contamination no known issues
Comments
Mineral sterilisation if entirely within or partly within a Mineral Safeguarding Area or surface coal area
Comments May require further site investigation
Land instability if no known issues and situated in a low risk development area
Comments

16 August 2018 Page 515 of 1050

Proximity to dangerous structures not within any HSE consultation zones
Comments
Bad neighbour site in residential or retail area
Comments Residential properties and retail area on the other side of A682
Constraints due to utilities no known utilities infrastructure on site
Comments Waste water infrastructure adjacent to the site on halsingden Old Road
ACHIEVABILITY
Extra costs of development if some extra costs required
Comments Land engineering works. Access improvements. Ecological assessment and tree surveys.
Market are high value market area (£190 to £210/sqm)
Comments
CONCLUSION
Availability summary Available now
Justification The landowner expressed the willingness to release the site for housing development immediately. The site is available now.
Suitability summary Not suitable
There is a strong slope on site which significantly restrain development. The vehicular access is also a major constraint as there is no access from the double carriage way (A682) and the access from Haslingden Old Road will incur the fell down of trees protected by a Tree Preservation Order. The site has also an important ecological function as the woodland habitat is identified as a stepping stone on the Lancashire ecological network maps (the area available for development has been reduced by 50% to protect the habitat). The site is not considered suitable for a housing development.
Viability and achievability summary Achievable in medium to long term
Extra costs are identified with the development (e.g. land engineering works, new vehicular access, ecological assessment and tree survey). However, the site is within a high value market area, therefore the development can still be viable. No developer has expressed an interest, so the deliverability is likely to be a medium to long term prospect.
Conclusion Not developable or not to be included in the SHLAA
The site is available now and the development is considered viable and can be achieved in the medium to long term. However, the site is not considered suitable for a housing development due to its pronounced slope gradient, its absence of a suitable vehicular access, and the high ecological value of the site,
Delivery (next 5 years) 0 Delivery (6 to 10 years) 0 Delivery (11 to 15 years) 0

16 August 2018 Page 516 of 1050

GENERAL INFORMATION
Site Ref SHLAA16233 Most Recent Source SHLAA 2015 Site Gross Area (ha) 3.1
Site Name Land Off Fallbarn Crescent, Rawtenstall
Greenfield versus Brownfield Greenfield Designations Greenland
Site Location - Urban Area, Countryside or Green Belt Urban Boundary
Current Land Use Woodland and play area
Characteristics of the site reducing the development area Woodland area and play area in active use
Area available for development 0 Net Development Area (ha) 0 Density 30 dwellings per hectare Crown Copyright. Licence no.: 100023294
Yield calculated 0 Yield proposed by applicant Current planning permission
AVAILABILITY
Land ownership single ownership
Comments Public ownership (Rossendale Borough Council)
Intentions of landowner developer/landowner willing to deliver residential units in the short term (next 5 years)
Comments The landowner is willing to release the site for housing development
Legal constraints / ownership issues no legal or ownership constraints known
Comments
SUITABILITY
Topography steep slope gradient prohibiting development
Comments
Vehicular access access requires improvements
Comments Possible access via the garage colony off Hall Carr Road (but the site is also consider for a residential use)
Distance to strategic road network between 1.5km (approximately 1 mile) and 5.5km (approximately 3.5 miles)
Comments Approximately 2.2km to A56
Access by public transport medium frequency bus service (hourly) or low frequency (less then hourly) bus service within 400m (0.24 miles)
Comments Access to hourly bus service (no. 12)
Access to primary school access within 1.5km (approximately 1 mile)

16 August 2018 Page 517 of 1050

Comments 1200m to St Mary's Rawtenstall Church of England School
Access to secondary school access within 5km (approximately 3 miles)
Comments 2090m to Alder Grange Technology and Community School
Access to GP surgery access within 1km (0.6 miles)
Comments 900m to nearest GP
Access to a local centre or convenience shop access within 500m (0.31 miles)
Comments Adjoins Tesco superstore
Access to a park or play area access within 1.5km (approximately 1 mile)
Comments 1000m to nearest play area
Flood risk less than 50% in flood zone 2 or affected by medium surface water flood risk
Comments Less than 10% of the site at high and medium risk of surface water flooding
Ecological value not located in or adjacent to a Biological Heritage Site, Local Geodiversity Site or Core Area or Stepping Stone areas
Comments
Recreational value site within or contains park, play area or playing pitch currently in use
Recreational value comme Footpaths but no designated as public right of way. Play area in active use.
Heritage assets site contains or adjoins a Listed Building
Comments Adjoins Ilex Mill and Rawtenstall Town Centre Conservation Area
Landscape value low landscape impact
Comments Historic Core
Land contamination potential contamination issues or known issues but capable of remediation
Comments Potential land contamination - SE & SW
Mineral sterilisation not within a Mineral Safeguarding Area or surface coal area
Comments
Land instability if no known issues and situated in a low risk development area
Comments
Proximity to dangerous structures not within any HSE consultation zones
Comments

16 August 2018 Page 518 of 1050

Bad neighbour site in residential or retail area
Comments
Constraints due to utilities no known utilities infrastructure on site
Comments
ACHIEVABILITY
Extra costs of development no extra costs to what is normally required (e.g. planning conditions, affordable housing, planning obligations)
Comments Steep slopes potentially requiring land engineering works
Market are high value market area (£190 to £210/sqm)
Comments
CONCLUSION
Availability summary Available now
Justification The site is in public ownership (RBC) and is available for development.
Suitability summary Not suitable
Justification The site is mainly covered by a woodland area except from the paly area which is in active use. The site is not suitable for a housing development due to its current use.
Viability and achievability summary Achievable in medium to long term
The development is cosnidered viable as it is in a high market value and no significant costs have been identified. No developer has expressed an interest, therefore the devlopment is likely to be within the medium to long term.
Conclusion Not developable or not to be included in the SHLAA
The site is mainly covered by a woodland area, except from the play area which is in active use. The site is not suitable for a housing development due to its current use.
Delivery (next 5 years) 0 Delivery (6 to 10 years) 0 Delivery (11 to 15 years) 0

16 August 2018 Page 519 of 1050

GENERAL INFORMATION

Site Ref SHLAA16234 Most Recent Source Proposed New Sites Site Gross Area (ha) 0.3
Site Name Land to the north side of Hall Carr Road, Rawtenstall
Greenfield versus Brownfield Split greenfield and brownfield Designations Greenland
Site Location - Urban Area, Countryside or Green Belt Urban Boundary
Current Land Use Garage, grassland and woodland
Characteristics of the site reducing the development area None
Area available for development 0.3 Net Development Area (ha) 0.3 Density 30 dwellings per hectare Crown Copyright. Licence no.: 10002
Yield calculated 9 Yield proposed by applicant 1 Current planning permission
AVAILABILITY
Land ownership single ownership
Comments Site is in public ownership, though it was advertised for sale in 2016.
Intentions of landowner developer/landowner willing to deliver residential units in the short term (next 5 years)
Comments An application has been submitted (2018/0281) for the erection of one dwelling - self-build. Currently under consideration.
Legal constraints / ownership issues no legal or ownership constraints known
Comments
SUITABILITY
Topography gradient present but can be mitigated
Comments Land engineering works likely to be required
Vehicular access good access or adjacent to road
Comments Access off Hall carr Road
Distance to strategic road network between 1.5km (approximately 1 mile) and 5.5km (approximately 3.5 miles)
Comments 2.2km / 1.3 miles to A56/A682 junction
Access by public transport medium frequency bus service (hourly) or low frequency (less then hourly) bus service within 400m (0.24 miles)
Comments Adjacent to a bus stop with an hourly bus service (12)
Access to primary school access within 1.5km (approximately 1 mile)

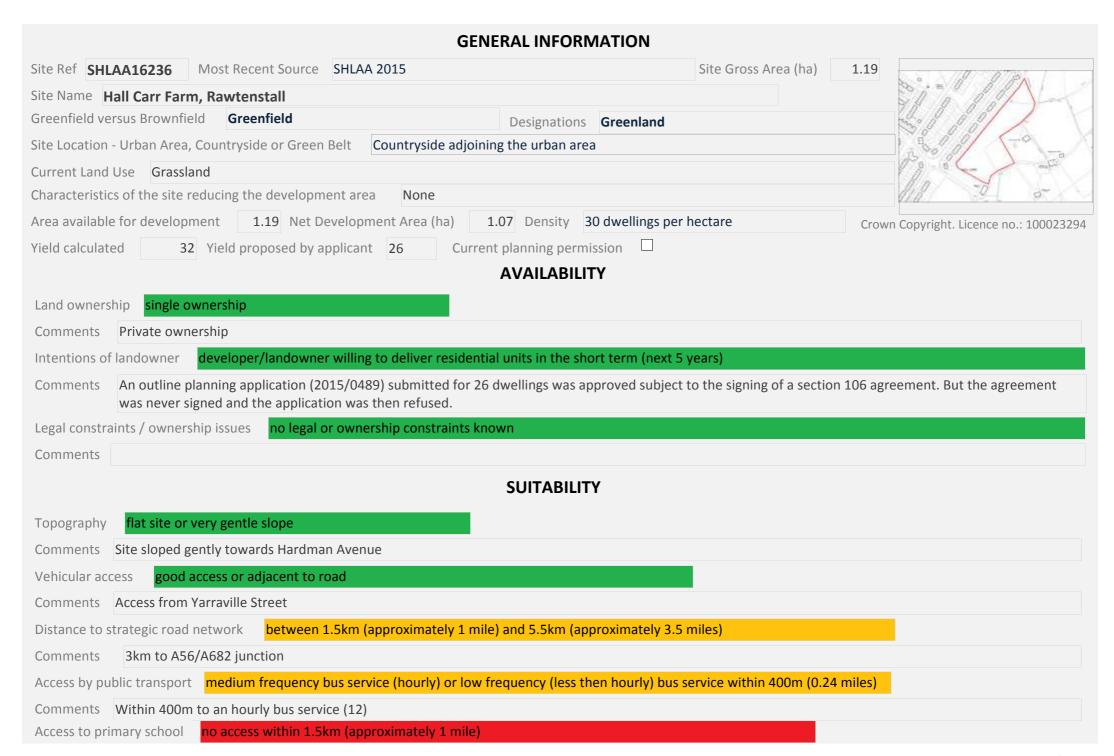
16 August 2018 Page 520 of 1050

Comments 1500m to St Mary's Rawtenstall Church of England School
Access to secondary school access within 5km (approximately 3 miles)
Comments 2150m to Alder Grange Technology and Community School
Access to GP surgery access within 1km (0.6 miles)
Comments 580m to Rawtenstall Primary Health Care via footpaths
Access to a local centre or convenience shop access within 500m (0.31 miles)
Comments 100m to Tesco superstore via footpath
Access to a park or play area access within 1.5km (approximately 1 mile)
Comments 995m to nearest play area
Flood risk flood zone 1 or low surface water flood risk
Comments
Ecological value not located in or adjacent to a Biological Heritage Site, Local Geodiversity Site or Core Area or Stepping Stone areas
Comments
Recreational value no recreational value
Recreational value comme
Heritage assets site does not contain or adjoin a Listed Building and site is not within or adjoins a Conservation Area
Comments Within 125m from Rawtenstall Town centre Conservation Area and Packhorse Bridge which is listed (grade II)
Landscape value low landscape impact
Comments Historic Core
Land contamination no known issues
Comments Potential land contamination to the north of the site
Mineral sterilisation not within a Mineral Safeguarding Area or surface coal area
Comments
Land instability if no known issues and situated in a low risk development area
Comments
Proximity to dangerous structures not within any HSE consultation zones
Comments

16 August 2018 Page 521 of 1050

Bad neighbo	ur site in residential or retail area
Comments	
Constraints	due to utilities no known utilities infrastructure on site
Comments	
	ACHIEVABILITY
Extra costs of	development if some extra costs required
Comments	and engineering works to flatten the site
Market are	high value market area (£190 to £210/sqm)
Comments	
	CONCLUSION
Availability su	ummary Available now
Justification	The site is in public ownership but a request to buy the land came forward and a consultation notice was published on the Council's website. The site is considered available for development.
Suitability su	mmary Suitable now
Justification	There are various slopes on the site and there is likely to be a need for land engineering works to flatten the site prior to development. The site is within 1.3 miles from a strategic road and there is a good access to an hourly bus service. Tesco superstore, Hall Carr play area and Rawtenstall NHS Primary Health Care are within walking distance, whilst other service such as the primary school and secondary school are situated further away and can be accessed by bus or private cars. No significant constraints have been identified, therefore the site is considered suitable for a housing development.
Viability and	achievability summary Achievable now
Justification	Land engineering works are likely to be needed to flatten the site, resulting in extra costs, however the site is situated within a high value market area, so the development is considered viable. No developer has expressed an interest, however there is an interest for self-build on the site.
Conclusion	Deliverable in the next 5 years
Justification	The site is available and suitable, and the development is considered viable and achievable in the short term. However, it would appear the intention of the interested applicant is to self-build one dwelling as opposed to multiple dwellings.
Delivery (nex	t 5 years) 9 Delivery (6 to 10 years) 0 Delivery (11 to 15 years) 0

16 August 2018 Page 522 of 1050



16 August 2018 Page 523 of 1050

Comments 1615m to St Mary's Rawtenstall Church of England School
Access to secondary school access within 5km (approximately 3 miles)
Comments 2320m to Alder Grange Technology and Community School
Access to GP surgery access within 3km (1.8 miles)
Comments 1320m to nearest GP
Access to a local centre or convenience shop access within 500m (0.31 miles)
Comments Within 400m to Tesco superstore
Access to a park or play area access within 1.5km (approximately 1 mile)
Comments 1450m to nearest play area
Flood risk flood zone 1 or low surface water flood risk
Comments Historic surface water run -off issues
Ecological value not located in or adjacent to a Biological Heritage Site, Local Geodiversity Site or Core Area or Stepping Stone areas
Comments
Recreational value presence of Public Rights Of Way or informal use
Recreational value comme
Heritage assets site contains or adjoins a Listed Building
Comments Site adjoins no. 2 to 8 Middle Carr Farm listed buildings (grade II)
Landscape value low landscape impact
Comments Suburban and Settled Valleys. The independent landscape assessment carried out in 2015 concluded that a large part of the site is suitable for development with mitigation.
Land contamination no known issues
Comments
Mineral sterilisation if entirely within or partly within a Mineral Safeguarding Area or surface coal area
Comments May require further site investigation
Land instability if no known issues and situated in a low risk development area
Comments
Proximity to dangerous structures not within any HSE consultation zones

16 August 2018 Page 524 of 1050

Comments
Bad neighbour site in residential or retail area
Comments
Constraints due to utilities no known utilities infrastructure on site
Comments National Grid apparatus in proximity
ACHIEVABILITY
Extra costs of development if some extra costs required
Comments Heritage statement. Flood risk assessment (site over 1ha)
Market are high value market area (£190 to £210/sqm)
Comments
CONCLUSION
Availability summary Available now
Justification Although the application submitted was eventually rejected because the s106 was not agreed in time, the site is still considered available for development.
Suitability summary Suitable now
Justification The outline planning application was approved at Development Committee subject to the signing of a legal agreement. Therefore, the site is considered suitable for a housing development.
Viability and achievability summary Achievable in medium to long term
Justification The development is considered viable as although some extra cost have been identified, the site is located within a high value market area.
Conclusion Developable in the medium to long term (within 6 to 10 years, or after 10 years)
The site is available now and is considered suitable for a housing development as the outline planning application for 26 dwellings has been approved at Committee, in June 2016, subject to the signing of a section 106 agreement. The development is considered viable, however issues regarding the legal agreement id delaying the delivery of housing on site. The site is therefore considered developable in the medium term.
Delivery (next 5 years) 0 Delivery (6 to 10 years) 26 Delivery (11 to 15 years) 0

16 August 2018 Page 525 of 1050

GENERAL INFORMATION

Site Ref SHLAA16237 Most Recent Source SHLAA 2015 Site Gross Area (ha) 0.35
Site Name Hall Carr Road, Rawtenstall
Greenfield versus Brownfield Greenfield Designations None
Site Location - Urban Area, Countryside or Green Belt Urban Boundary
Current Land Use Wooded area
Characteristics of the site reducing the development area Wooded area and steep slope
Area available for development 0.03 Net Development Area (ha) 0.03 Density 30 dwellings per hectare Crown Copyright. Licence no.: 100023294
Yield calculated 1 Yield proposed by applicant Current planning permission
AVAILABILITY
Land ownership single ownership
Comments Public ownership (Rossendale Borough Council)
Intentions of landowner developer/landowner willing to deliver residential units in the short term (next 5 years)
Comments The landowner is willing to release the site for housing development.
Legal constraints / ownership issues no legal or ownership constraints known
Comments
SUITABILITY
Topography gradient present but can be mitigated
Comments Part of the site is flat and could be suitable for development while the eastern area of the site is too steep to be developed.
Vehicular access good access or adjacent to road
Comments Access off Bury Road
Distance to strategic road network between 1.5km (approximately 1 mile) and 5.5km (approximately 3.5 miles)
Comments 2km to A56/A682 junction
Access by public transport high frequency bus service (half hourly or more frequent) within 400m (0.24 miles)
Comments 65m to bus stop with four bus services
Access to primary school access within 1.5km (approximately 1 mile)

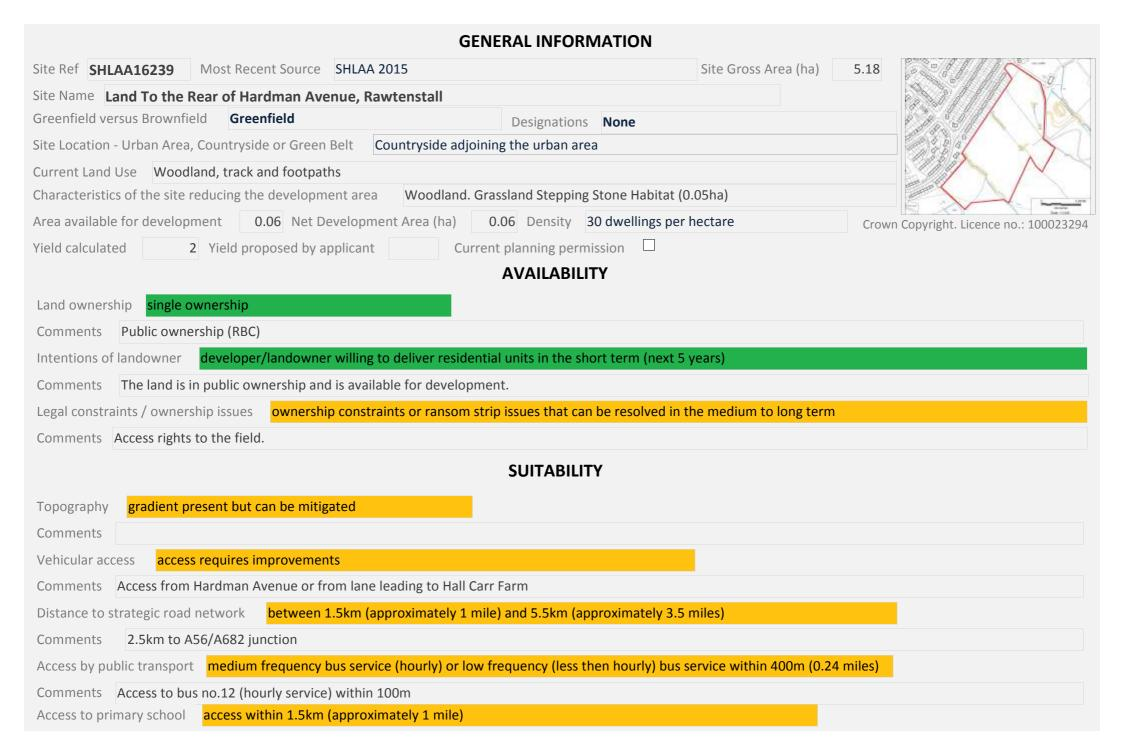
16 August 2018 Page 526 of 1050

Comments 512m to Balladen Community Primary School
Access to secondary school access within 1.5km (approximately 1 mile)
Comments 1420m to All Saints Catholic Language College
Access to GP surgery access within 1km (0.6 miles)
Comments 956m to nearest GP
Access to a local centre or convenience shop access within 500m (0.31 miles)
Comments Adjoins Tesco superstore
Access to a park or play area access within 300m (0.18 miles)
Comments 244m to nearest play area
Flood risk flood zone 1 or low surface water flood risk
Comments
Ecological value not located in or adjacent to a Biological Heritage Site, Local Geodiversity Site or Core Area or Stepping Stone areas
Comments Treed area
Recreational value no recreational value
Recreational value comme
Heritage assets site does not contain or adjoin a Listed Building and site is not within or adjoins a Conservation Area
Comments Within 75m to Rawtenstall Town Centre Conservation Area but not directly adjoining it
Landscape value low landscape impact
Comments Suburban and Historic Core
Land contamination no known issues
Comments
Mineral sterilisation not within a Mineral Safeguarding Area or surface coal area
Comments
Land instability if no known issues and situated in a low risk development area
Comments
Proximity to dangerous structures not within any HSE consultation zones
Comments

16 August 2018 Page 527 of 1050

Bad neighbour site in residential or retail area	
Residential properties to the south and east, public house and open space to the west, supermarket to the north	
Constraints due to utilities presence of utilities infrastructure on site that can affect development	
Comments Waste water infrastructure within the southern section fo the site that can affect the layout of a potential development	
ACHIEVABILITY	
extra costs of development no extra costs to what is normally required (e.g. planning conditions, affordable housing, planning obligations)	
Comments NO extra costs indetified (the steep slopes have been excluded from the area available for development)	
Market are high value market area (£190 to £210/sqm)	
Comments	
CONCLUSION	
availability summary Available now	
ustification The site is in public ownership and is available for development.	
uitability summary Not suitable	
ustification The site is mainly covered by trees and shrub. There is also a steep slope along Hall Carr Road and in the eastern part of the site. Only a small area is flat and covered by grassland (0.03ha). This area could host 1 dwelling. The yield is too small for the site to be included in the SHLAA.	
/iability and achievability summary Achievable in medium to long term	
ustification The developemnt is considered viable. No developer has expressed an interest, therefore the development is likely to be deliverable within the medium term.	
Conclusion Not developable or not to be included in the SHLAA	
The site is mainly covered by trees and shrub. There is also a steep slope along Hall Carr Road and in the eastern part of the site. Only a small area is flat and covered by grassland (0.03ha). This area could host 1 dwelling. However the yield is too small for the site to be included in the SHLAA.	
Delivery (next 5 years) 0 Delivery (6 to 10 years) 0 Delivery (11 to 15 years) 0	

16 August 2018 Page 528 of 1050



16 August 2018 Page 529 of 1050

Comments 538m to Balladen Community Primary School
Access to secondary school access within 5km (approximately 3 miles)
Comments 1850m to All Saints Catholic Language College
Access to GP surgery access within 3km (1.8 miles)
Comments 1590m to nearest GP
Access to a local centre or convenience shop access within 1.5km (approximately 1 mile)
Comments Supermarket within 800m
Access to a park or play area access within 1.5km (approximately 1 mile)
Comments 630m to nearest play area
Flood risk flood zone 1 or low surface water flood risk
Comments No flood risk but presence of springs running down the hill
Ecological value located in a Biological Heritage Site, Local Geodiversity Site or Core Area or Stepping Stone areas
Comments Intensive tree cover. Small part of the site is identified as a Grassland Stepping Stone Habitat.
Recreational value presence of Public Rights Of Way or informal use
Recreational value comme Public rights of way go though the site
Heritage assets site does not contain or adjoin a Listed Building and site is not within or adjoins a Conservation Area
Comments Middle Carr farm and Carr Farm, Lomas Lane are listed properties within a 200m buffer but not directly adjoining the site
Landscape value low landscape impact
Comments Settled Valleys & Suburban. The landscape assess concludes that most of the site is suitable for development with mitigation
Land contamination no known issues
Comments
Mineral sterilisation if entirely within or partly within a Mineral Safeguarding Area or surface coal area
Comments May require further site investigation
Land instability if no known issues and situated in a low risk development area
Comments
Proximity to dangerous structures not within any HSE consultation zones
Comments

16 August 2018 Page 530 of 1050

Bad neighbour site in residential or retail area	
Comments	
Constraints due to utilities no known utilities infrastructure on site	
Comments	
ACHIEVABILITY	
Extra costs of development if some extra costs required	
Comments Vehicular access improvements. Ecological Impact Assessment	
Market are high value market area (£190 to £210/sqm)	
Comments	
CONCLUSION	
Availability summary Available now	
Justification The site is in public ownership and is available for development.	
Suitability summary Not suitable	
The site is covered by woodland with the exception of 3 areas of grassland totaling 0.43ha. The woodland area should be retained. One grassland area is accessible via Hardman Avenue while the other 2 area situated to the south of the site are not accessible. Only the grassland area at the north west corner of the site is suitable for development, but it is too small to be included within the SHLAA (0.06ha which could provide 2 houses).	
Viability and achievability summary Achievable in medium to long term	
Justification Marginally viable buit costs apply.	
Conclusion Not developable or not to be included in the SHLAA	
The site is covered by woodland with the exception of 3 areas of grassland totaling0.43ha. One grassland area is accessible via Hardman Avenue while the other 2 area situated to the south of the site are not accessible. Only the grassland area at the north west corner of the site is suitable for development, but it is too small to be included within the SHLAA (0.06 ha which could provide 2 houses).	
Delivery (next 5 years) 0 Delivery (6 to 10 years) 0 Delivery (11 to 15 years) 0	

16 August 2018 Page 531 of 1050

GENERAL INFORMATION

Site Ref SHLAA16240 Most Recent Source SHLAA 2015	Site Gross Area (ha)	0.78	
Site Name Carr Farm, Lomas Lane, Rawtenstall		6 0	-
Greenfield versus Brownfield Greenfield Designations None	2	OF THE OF	
Site Location - Urban Area, Countryside or Green Belt Countryside adjoining the urban area		E 67/7	
Current Land Use Grassland and access road		=9/-	
Characteristics of the site reducing the development area None (but TPO trees should be retained)	ed)		
Area available for development 0.78 Net Development Area (ha) 0.7 Density 30 dwell	llings per hectare	Crown Copyright. Licence no.: 1000232	294
Yield calculated 21 Yield proposed by applicant Current planning permission			
AVAILABILITY			
Land ownership single ownership			
Comments			
Intentions of landowner developer/landowner willing to deliver residential units in the short term	n (next 5 years)		
Comments The current landowner supports the allocation of the site for housing development (le	etter received in August 2015)		
Legal constraints / ownership issues no legal or ownership constraints known			
Comments			
SUITABILITY			
Topography flat site or very gentle slope			
Comments			
Vehicular access access requires improvements			
Comments Access of Lomas Lane - widening required to make suitable for more vehicles but space	e is limited		
Distance to strategic road network between 1.5km (approximately 1 mile) and 5.5km (approximately 1 mile)	ately 3.5 miles)		
Comments 2.7km / 1.6 miles to A56/A682 junction			
Access by public transport medium frequency bus service (hourly) or low frequency (less then hour	urly) bus service within 400m (0.24	4 miles)	
Comments 350m to bus stop with hourly service (12)		-	
Access to primary school access within 500m (0.31 miles)			

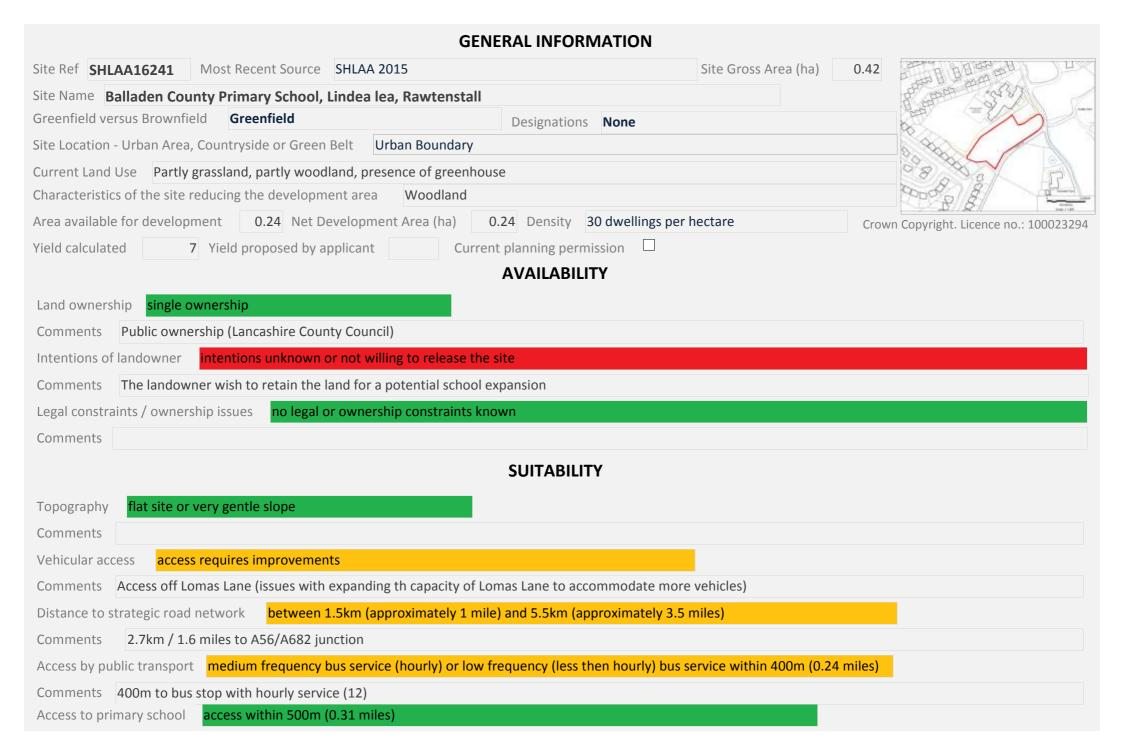
16 August 2018 Page 532 of 1050

Comments Adjacent to Balladen Community Primary School
Access to secondary school access within 5km (approximately 3 miles)
Comments 2070m to All Saints Catholic Language College
Access to GP surgery access within 3km (1.8 miles)
Comments 1385m to nearest GP
Access to a local centre or convenience shop access within 500m (0.31 miles)
Comments 430m to Premier convenience store
Access to a park or play area access within 1.5km (approximately 1 mile)
Comments 770m to nearest play area
Flood risk flood zone 1 or low surface water flood risk
Comments
Ecological value not located in or adjacent to a Biological Heritage Site, Local Geodiversity Site or Core Area or Stepping Stone areas
Comments Three TPO trees along the site's boundaries
Recreational value presence of Public Rights Of Way or informal use
Recreational value comme Public right of way along the northern boundary
Heritage assets site contains or adjoins a Listed Building
Comments The site adjoins 2 listed buildings: Carr Farm and Gravestone in grounds of Carr House (both grade II)
Landscape value low landscape impact
Comments Settled Valleys and Suburban. The landscape study (2015) concluded that the site is suitable for development with mitigation.
Land contamination no known issues
Comments
Mineral sterilisation if entirely within or partly within a Mineral Safeguarding Area or surface coal area
Comments May require further site investigation
Land instability if no known issues and situated in a low risk development area
Comments
Proximity to dangerous structures not within any HSE consultation zones
Comments

16 August 2018 Page 533 of 1050

Bad neighbour si	ite in residential or retail area
Comments	
Constraints due to	utilities no known utilities infrastructure on site
Comments	
	ACHIEVABILITY
Extra costs of deve	lopment if some extra costs required
Comments Access	s improvement. Heritage impact assessment.
Market are high v	value market area (£190 to £210/sqm)
Comments	
	CONCLUSION
Availability summa	ry Available now
Justification The s	site is owned by a developer and is available for development.
Suitability summar	y Suitable in medium to long term
10 m secon deve	Lomas Lane access requires improvement to accommodate the number of extra vehicles. The site is situated 1.6 miles from a strategic road (approximately sins drive) and 350m to a bus stop with an hourly service. The primary school, play area and convenience store are within walking distances, whilst the indary school and GP surgery can be accessed via public transport. The site contains trees protected by TPO that should be preserved as part of the lopment. The site also adjoins two grade II listed buildings, therefore a heritage impact assessment is recommended and a high quality design is expected. Site is considered suitable for housing development in the medium term provided that the constraints identified are adequately addressed.
Viability and achiev	vability summary Achievable in medium to long term
consi	site is situated in high value market area and some extra costs have been identified (e.g. vehicular access improvement). The development is therefore idered viable. The site is owned by a developer who support the allocation of the site for housing, however no intentions to develop the site in the short came forward, therefore the delivery is likely to be within the medium to long term.
Conclusion Devel	opable in the medium to long term (within 6 to 10 years, or after 10 years)
impro	site is available in the short term for a housing development. The site can be made suitable for residnetial use provided that the vehicular access is oved, the TPO trees are preserved and that the scheme enhance the setting of the adjoining listed buildings. The development is considered viable and evable in the medium to long term.
Delivery (next 5 years	ars) 0 Delivery (6 to 10 years) 21 Delivery (11 to 15 years) 0

16 August 2018 Page 534 of 1050



16 August 2018 Page 535 of 1050

Comments Adjacent to Balladen Community Primary School
Access to secondary school access within 5km (approximately 3 miles)
Comments 2070m to All Saints Catholic Language College
Access to GP surgery access within 3km (1.8 miles)
Comments 1385m to nearest GP
Access to a local centre or convenience shop access within 500m (0.31 miles)
Comments 480m to Premier convenience store
Access to a park or play area access within 1.5km (approximately 1 mile)
Comments 770m to nearest play area
Flood risk flood zone 1 or low surface water flood risk
Comments
Ecological value not located in or adjacent to a Biological Heritage Site, Local Geodiversity Site or Core Area or Stepping Stone areas
Comments
Recreational value no recreational value
Recreational value comme
Heritage assets site does not contain or adjoin a Listed Building and site is not within or adjoins a Conservation Area
Comments 2 listed buildings: Carr Farm and Gravestone in grounds of Carr House (both grade II) are situated 100m to the north east but their curtilages are not adjoining the site
Landscape value low landscape impact
Comments Settled Valleys
Land contamination potential contamination issues or known issues but capable of remediation
Comments All of the site has potential contamination issues
Mineral sterilisation if entirely within or partly within a Mineral Safeguarding Area or surface coal area
Comments May require further site investigation
Land instability if no known issues and situated in a low risk development area
Comments
Proximity to dangerous structures and within any HSE consultation zones

16 August 2018 Page 536 of 1050

omments
ad neighbour site in residential or retail area
omments
onstraints due to utilities no known utilities infrastructure on site
omments
ACHIEVABILITY
tra costs of development if some extra costs required
mments Land contamination survey.
arket are high value market area (£190 to £210/sqm)
mments
CONCLUSION
ailability summary Not available
The site is in public ownership (LCC) and the landowner wishes to retain the land for a potential school expansion. The site is not available for a housing development.
itability summary Suitable in medium to long term
The site is relatively flat and can be accessed via Lomas Lane. It is situated within 15mins drive from a strategic road and within 400m from an hourly bus service. Lomas lane is a narrow road with issues due to school traffic. The lane would require improvements to accommodate additional traffic. Most local services are within walking distances apart from the secondary school and GP surgery which can be accessed by bus. The site has potential land contamination, therefore a land contamination survey is required. The site can become suitable for housing provided that the vehicular access is improved and the land contamination survey does not reveal any contamination issues or if it does, that it can be adequately remediated.
ability and achievability summary Achievable in medium to long term
The site is in a high market value area and some extra costs are associated (e.g. land contamination survey), however the development is still considered viable. No developer has expressed an interest, therefore the deliverability of the site is likely to be within the medium to long term.
nclusion Not developable or not to be included in the SHLAA
The site is not available for a housing development as the landowner wants to retain the land for a future school expansion. The site is not developable for residential use.
livery (next 5 years) 0 Delivery (6 to 10 years) 0 Delivery (11 to 15 years) 0

16 August 2018 Page 537 of 1050

GENERAL INFORMATION

Site Ref SHLAA16242 Most Recent Source SHLAA 2015	Site Gross Area (ha) 2.9	
Site Name Land Off Cherry Tree Lane/Lower Clowes Road, Rawtenstall		
Greenfield versus Brownfield Greenfield Design	nations Greenland and Recreation Area	
Site Location - Urban Area, Countryside or Green Belt Countryside adjoining the u	ban area	The state of the s
Current Land Use Playing pitch and woodland		of 9
Characteristics of the site reducing the development area Playing pitch in active u	se and woodland area	6000
Area available for development 0 Net Development Area (ha) 0 De	nsity 30 dwellings per hectare Cro	own Copyright. Licence no.: 100023294
Yield calculated 0 Yield proposed by applicant Current planni	ng permission \Box	
AVAI	LABILITY	
Land ownership single ownership		
Comments Public ownership (Rossendale Borough Council)		
Intentions of landowner developer/landowner willing to deliver residential units i	n the short term (next 5 years)	
Comments The landowner is willing to release the site for development.		
Legal constraints / ownership issues no legal or ownership constraints known		
Comments		
SUIT	ABILITY	
Topography gradient present but can be mitigated		
Comments Playing field is flat, but the woodland area has steep slopes		
Vehicular access good access or adjacent to road		
Comments		
Distance to strategic road network between 1.5km (approximately 1 mile) and 5.	5km (approximately 3.5 miles)	
Comments 2.7km to A56/A682 junction		
Access by public transport high frequency bus service (half hourly or more frequency	t) within 400m (0.24 miles)	
Comments Access to bus 483 on Bury Road and bus 12 on Cherry Crescent		
Access to primary school access within 1.5km (approximately 1 mile)		

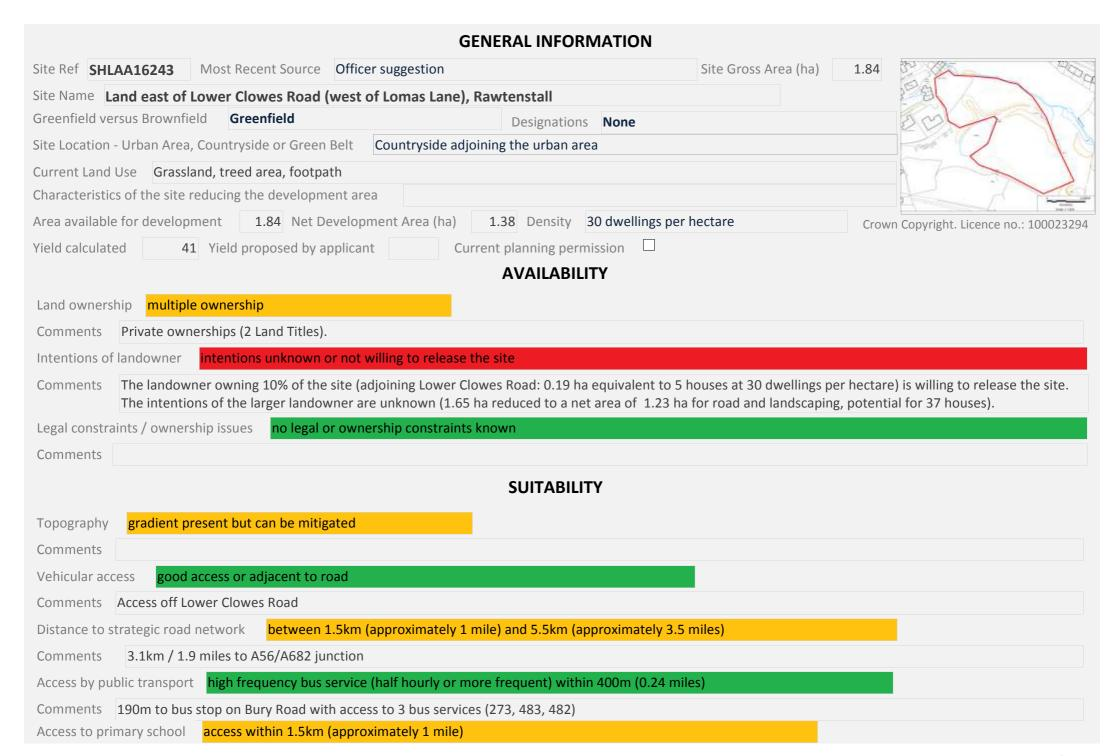
16 August 2018 Page 538 of 1050

Comments 595m to Balladen Community Primary School
Access to secondary school access within 5km (approximately 3 miles)
Comments 2175m to All Saints Catholic Language College
Access to GP surgery access within 3km (1.8 miles)
Comments 1510m to nearest GP
Access to a local centre or convenience shop access within 500m (0.31 miles)
Comments 500m to Premier convenience store
Access to a park or play area access within 1.5km (approximately 1 mile)
Comments 900m to nearest play area
Flood risk flood zone 1 or low surface water flood risk
Comments Adjoins Balladen Brook
Ecological value located in a Biological Heritage Site, Local Geodiversity Site or Core Area or Stepping Stone areas
Comments The wooded area is identified as a woodland stepping stone habitat on the lancashire ecological network map
Recreational value site within or contains park, play area or playing pitch currently in use
Recreational value comme Cherry Tree Playing Pitch - Playing Pitch Assessment indicates this should be maintained
Heritage assets site does not contain or adjoin a Listed Building and site is not within or adjoins a Conservation Area
Comments
Landscape value low landscape impact
Comments Settled Valleys
Land contamination potential contamination issues or known issues but capable of remediation
Comments Multiple SPCs
Mineral sterilisation if entirely within or partly within a Mineral Safeguarding Area or surface coal area
Comments May require further site investigation
Land instability if no known issues and situated in a low risk development area
Comments
Proximity to dangerous structures not within any HSE consultation zones
Comments

16 August 2018 Page 539 of 1050

Bad neighbour site in residential or retail area
Comments
Constraints due to utilities presence of utilities infrastructure on site that can affect development
Comments
ACHIEVABILITY
Extra costs of development if some extra costs required
Comments Ecological assessment. Provision of new playing pitch of equal or better quality.
Market are high value market area (£190 to £210/sqm)
Comments
CONCLUSION
Availability summary Available now
Justification The site is in public ownership (RBC) and is available for development.
Suitability summary Not suitable
Justification The site is partly a playing field in active use and partly woodland. It is not suitable for a housing development.
Viability and achievability summary Achievable in medium to long term
Justification The development can be viable. Since no developer has shown an interest the development is likely to be achieved in the medium to long term.
Conclusion Not developable or not to be included in the SHLAA
Justification The site is available and the development is viable, however the site is not suitable for a residential development as the playing field is in active use and the rest of the site is covered by a woodland.
Delivery (next 5 years) 0 Delivery (6 to 10 years) 0 Delivery (11 to 15 years) 0

16 August 2018 Page 540 of 1050



16 August 2018 Page 541 of 1050

Comments 1120m to Balladen Community Primary School
Access to secondary school access within 5km (approximately 3 miles)
Comments 2650m to All Saints Catholic Language College
Access to GP surgery access within 3km (1.8 miles)
Comments 1910m to nearest GP
Access to a local centre or convenience shop access within 1.5km (approximately 1 mile)
Comments 900m to Premier convenience store
Access to a park or play area access within 1.5km (approximately 1 mile)
Comments 506m to nearest play area
Flood risk less than 50% in flood zone 2 or affected by medium surface water flood risk
Comments The site adjoins Balladen Brook and there is a narrow buffer zone of high and medium risk of surface water flooding along the brook.
Ecological value located in a Biological Heritage Site, Local Geodiversity Site or Core Area or Stepping Stone areas
Comments The majority of the site is identified as a Grassland Stepping Stone Habitat. Woodland Corridor
Recreational value no recreational value
Recreational value comme
Heritage assets site does not contain or adjoin a Listed Building and site is not within or adjoins a Conservation Area
Comments
Landscape value low landscape impact
Comments Settled Valleys
Land contamination potential contamination issues or known issues but capable of remediation
Comments Potential land contamination issues in the part not available for development.
Mineral sterilisation if entirely within or partly within a Mineral Safeguarding Area or surface coal area
Comments May require further site investigation
Land instability if no known issues and situated in a low risk development area
Comments
Proximity to dangerous structures not within any HSE consultation zones

16 August 2018 Page 542 of 1050

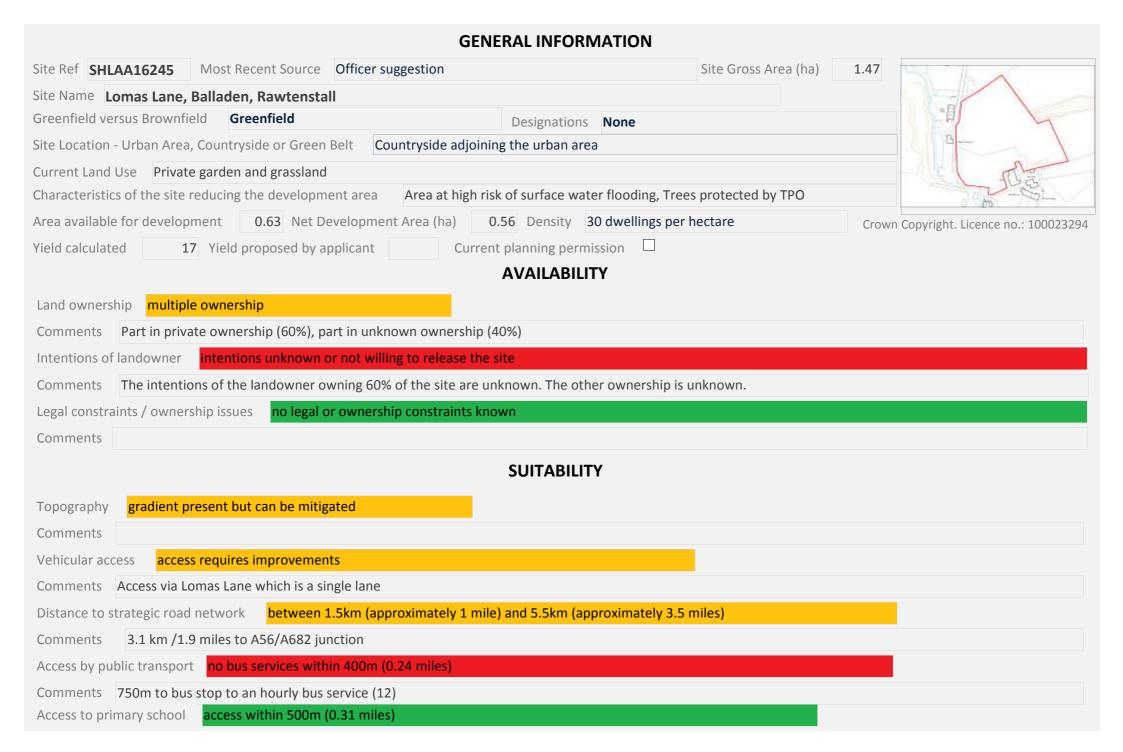
Comments	
Bad neighbo	ur site in residential or retail area
Comments	
Constraints	due to utilities no known utilities infrastructure on site
Comments	
	ACHIEVABILITY
Extra costs o	f development if some extra costs required
Comments	Ecological assessment. Flood risk assessment as the site adjoins Balladen Brook.
Market are	high value market area (£190 to £210/sqm)
Comments	
	CONCLUSION
Availability s	ummary Available now
Justification	The parcel of land in the north west part of the site is available for development (0.19 ha), while the remaining part of the site is not currently available. The estimated yield has been reduced to consider only the north west section of the site.
Suitability su	mmary Suitable in medium to long term
Justification	The site has an important ecological function as it is identified as a grassland stepping stone on the Lancashire ecological network map. The grassland area continues to the south. An ecological impact assessment is needed to understand whether development can occur on the north western part only preserving the grassland habitat on the rest of the site. There is potential land contamination but situated in the part of the site that is not currently available for development. The site adjoins Balladen Brook and there is a narrow strip of land at high and medium risk of surface water flood risk along the brook. A Flood Risk Assessment is recommended. The small part of the site available for development is considered suitable, while development of the larger remaining part would be subject to an ecological impact assessment and flood risk assessment.
Viability and	achievability summary Achievable in medium to long term
Justification	Although, some extra costs have been identified, especially regarding the development of the larger part of the site (e.g. a flood risk assessment and ecological impact assessment), the development is considered viable as the site is situated in a high value market area. The small area available for development is considered achievable in the short term, while the remining part of the site is likely to be achieved in the medium to long term.
Conclusion	Developable in the medium to long term (within 6 to 10 years, or after 10 years)
Justification	10% of the site is available now. This parcel can be suitable for housing development. The development is considered viable and achievable in the short term. However, the remianing larger part of the site is not currenlty available and can become suitable provided that the constraints (e.g. flood risk and ecological impact) are adequately addressed. This remaining part is likely to be achieved within the medium to long term.

16 August 2018 Page 543 of 1050

Delivery (next 5 years) 5 Delivery (6 to 10 years) 0 Delivery (11 to 15 years)

16 August 2018 Page 544 of 1050

37



16 August 2018 Page 545 of 1050

Comments 345m to Balladen Community Primary School
Access to secondary school access within 5km (approximately 3 miles)
Comments 2620m to All Saints Catholic Language College
Access to GP surgery access within 3km (1.8 miles)
Comments 1900m to nearest GP
Access to a local centre or convenience shop access within 1.5km (approximately 1 mile)
Comments 875 to Premier convenience store
Access to a park or play area access within 1.5km (approximately 1 mile)
Comments 600m to Cherry Tree Lane playing field via footpath
Flood risk less than 50% in flood zone 2 or affected by medium surface water flood risk
Comments About 10% of the site is at high, medium and low risk of surface water flooding, however this area has been excluded from the area available for development.
Ecological value not located in or adjacent to a Biological Heritage Site, Local Geodiversity Site or Core Area or Stepping Stone areas
Comments Trees protected by TPO have been excluded from the area available for development
Recreational value no recreational value
Recreational value comme Public right of way just outside of the southern boundary
Heritage assets site does not contain or adjoin a Listed Building and site is not within or adjoins a Conservation Area
Comments
Landscape value medium landscape impact
Comments Mainly within Settled Valleys and less than 25% in Moorland Fringe. The landscape assessment concluded in 2015 that the site is suitable for a low density development with mitigation.
Land contamination potential contamination issues or known issues but capable of remediation
Comments Part of the site to the north west of the site has potential land contamination issues. This area overlays the area at risk of surface water flooding that has been excluded from the development area.
Mineral sterilisation if entirely within or partly within a Mineral Safeguarding Area or surface coal area
Comments May require further site investigation
Land instability if no known issues and situated in a low risk development area
Comments

16 August 2018 Page 546 of 1050

Proximity to dangerous structures not within any HSE consultation zones
Comments
Bad neighbour site in residential or retail area
Comments
Constraints due to utilities no known utilities infrastructure on site
Comments
ACHIEVABILITY
Extra costs of development if some extra costs required
Comments Vehicular access improvements. Flood risk assessment. Landscape impact assessment. Contaminated land report.
Market are high value market area (£190 to £210/sqm)
Comments
CONCLUSION
Availability summary Available in medium to long term
Justification The intentions of the landowner owning 60% of the site are unknown. The remaining ownership is unknown. 60% of the site is not available now, but can become available in the future.
Suitability summary Suitable in medium to long term
The vehicular access is via Lomas lane which is a narrow single lane which would require substantial improvement. The site is situated 750m away from a bus stop with an hourly service, therefore future residents are likely to rely on private cars to commute and access local services. However, Balladen Primary school, the playing field at Cherry Tree Lane and a convenience store are within walking distances. The area at high, medium and low risk of surface water flooding has been excluded from the area available for development together with the area protected by TPO in the southern section of the site. The area at risk of surface water flooding has also potential land contamination. A small part of the site is within the Moorland Fringe landscape character type. However, this area is of unknown ownership, therefore it has been excluded from the area available for development. The site is not situated in a sustainable location as future residents are likely to rely largely on the use of private cars for commuting. However, some local services are accessible by foot. The site can become suitable if the public transport network in the local area is improved.
Viability and achievability summary Achievable in medium to long term
Some extra costs have been identified (e.g. vehicular improvements, flood risk assessment, land contamination report, landscape assessment), however the site is within a high value market area, therefore the development is considered viable. No developer has come forward, so the deliverability is likely to be a medium to long term prospect.
Conclusion Developable in the medium to long term (within 6 to 10 years, or after 10 years)

16 August 2018 Page 547 of 1050

The site is not currently available but can become available in the future. The site is not situated in a sustainable location as future residents are likely to rely heavily on the private car to commute and reach local services such as the secondary school and GP surgery. The site can become suitable in the future if the vehicular access is improved and if the public transport links are improved. The development is considered viable and achievable in the medium to long term.

Delivery (next 5 years)

O Delivery (6 to 10 years)

O Delivery (11 to 15 years)

16 August 2018 Page 548 of 1050

GENERAL INFORMATION
Site Ref SHLAA16247 Most Recent Source Officer suggestion Site Gross Area (ha) 16.84
Site Name Horncliffe Quarry, Rawtenstall
Greenfield versus Brownfield Greenfield Designations None
Site Location - Urban Area, Countryside or Green Belt Countryside NOT adjoining the urban area
Current Land Use Former quarry and landfill that is now covered in grassland. Woodland area at the northern boundary and presence of an access track from Bury Road.
Characteristics of the site reducing the development area Woodland, Wetland and Heath Stepping Stone Habitat (approx. 3.2 ha)
Area available for development
Yield calculated 307 Yield proposed by applicant Current planning permission
AVAILABILITY
Land ownership single ownership
Comments Private ownership
Intentions of landowner intentions unknown or not willing to release the site
Comments Intentions unknown
Legal constraints / ownership issues no legal or ownership constraints known
Comments
SUITABILITY
Topography flat site or very gentle slope
Comments The site is relatively flat but the access is steep
Vehicular access access requires improvements
Comments Access via a steep road
Distance to strategic road network between 1.5km (approximately 1 mile) and 5.5km (approximately 3.5 miles)
Comments 3.9km / 2.4 miles to A56/ A682 junction
Access by public transport no bus services within 400m (0.24 miles)
Comments 470m to a bus stop with 3 services via a steep road
Access to primary school access within 1.5km (approximately 1 mile)

16 August 2018 Page 549 of 1050

Comments 720m to Balladen Community Primary School Access to secondary school access within 5km (approximately 3 miles) Comments 2735m to All Saints Catholic Language College Access to GP surgery access within 3km (1.8 miles) Comments | 2012m to nearest GP Access to a local centre or convenience shop no access within 1.5km (approximately 1 mile) Comments 1.8km to Premier convenience store access within 1.5km (approximately 1 mile) Access to a park or play area Comments 1500m to nearest play area (Cherry Tree Lane playing field) flood zone 1 or low surface water flood risk Flood risk Less than 10% of the site at high risk of surface water flooding Comments Ecological value located in a Biological Heritage Site, Local Geodiversity Site or Core Area or Stepping Stone areas Comments About 20% of the site to the north is identified as a woodland Stepping Stone Habitat while a strip of land to the south is identified as a Wetland and Heath Stepping Stone Habitat on the lancashire ecological network map. Recreational value presence of Public Rights Of Way or informal use Recreational value comme | Public right of way going through the site site does not contain or adjoin a Listed Building and site is not within or adjoins a Conservation Area Heritage assets Comments Horncliffe Mansion is a listed building (grade II) situated 320m to the south west of the site low landscape impact Landscape value Comments Within Settled Valleys landscape character type but in a prominent location. Land contamination known high risk issues that prohibit development Comments Landfill site that has been covered and regenerated. There is a power station extracting methane. if entirely within or partly within a Mineral Safeguarding Area or surface coal area Mineral sterilisation Comments May require further site investigation Land instability if severe instability issues or entirely or partly within a high risk development area Comments May require further site investigation or a coal mining risk assessment not within any HSE consultation zones Proximity to dangerous structures

16 August 2018 Page 550 of 1050

Comments
Bad neighbour site in residential or retail area
Comments Woodland, a farm and some scattered residential properties
Constraints due to utilities no known utilities infrastructure on site
Comments
ACHIEVABILITY
Extra costs of development if significant extra costs required
Comments Vehicular access improvements. Ecological impact assessment. Land contamination survey and remediation. Land stability in relation to the former landfill use and coal mining risk assessment in relation the mining legacy.
Market are high value market area (£190 to £210/sqm)
Comments
CONCLUSION
Availability summary Available in medium to long term
Justification The intentions of the landowner are unknown. The site is not available now, but can become available in the future.
Suitability summary Not suitable
The site is a former landfill site that has now been regenerated. There is potential contamination and a power station is extracting methane on site. The land stability might also be an issue for the foundations of the houses and the infrastructure network. The vehicular access is via a steep road, due to the scale of the potential development (316 dwellings) the access would require improvements. The site is quite isolated from local services. Parts of the site have ecological value, indeed the wooded area to the north is identified as a woodland stepping stone habitat on the lancashire ecological network maps, while a strip of land to the south is identified as wetland and heath stepping stone habitat. These habitats should be protected as much as possible. Some pockets of land within the site are at high development risk according to the Coal Authority, so a Coal Mining Risk Assessment will be required. The site is also relatively isolated from local services and public transport. There are significant constraints associated with the development of the site. The site is not considered suitable for a housing development.
Viability and achievability summary Achievable in medium to long term
The site is situated in a high value market area. However, significant costs are associated with the development of the site (e.g. vehicular access improvements, land contamination survey and remediation, land stability survey, coal risk mining assessment, ecological impact assessment), therefore the development is considered to be at the edge regarding its viability. No developer has expressed an interest and due to the high number of dwellings, the achievability is likely to be a long term prospect. The development of this major site would require important infrastructure improvements. Conclusion Not developable or not to be included in the SHLAA
Conclusion Not developable of not to be included in the SHLAA

16 August 2018 Page 551 of 1050

The site is not currently available but can become available in the future. The site is not considered suitable due to the previous landfill use and the current extraction of methane on site. There is potential coal mining legacy and the site a high ecological value. The is not cosnidered developable.

Delivery (next 5 years) 0 Delivery (6 to 10 years) 0 Delivery (11 to 15 years)

16 August 2018 Page 552 of 1050

	GENERAL INFORM	MATION	
Site Ref SHLAA16248 Most Recent Source SHLAA 20	15	Site Gross Area (ha)	1.59
Site Name Haslam Farm, north of Duckworth Lane, Ra	wtenstall		The state of the s
Greenfield versus Brownfield Greenfield	Designations	None	19 mg 1
Site Location - Urban Area, Countryside or Green Belt Gre	een Belt adjoining the urban area		
Current Land Use Grassland			
Characteristics of the site reducing the development area	Grassland Stepping Stone Habit 50% to allow protection of part	at (area available for development reduce of the habitat)	ed by
Area available for development 0.79 Net Developmen	t Area (ha) 0.71 Density 3	30 dwellings per hectare	Crown Copyright. Licence no.: 100023294
Yield calculated 21 Yield proposed by applicant	Current planning perm	ission \square	
	AVAILABILI	ΤΥ	
Land ownership single ownership			
Comments Private ownership			
Intentions of landowner developer/landowner willing to	deliver residential units in the sho	ort term (next 5 years)	
Comments The landowner is willing to develop the site a	nd is represented by a developer.		
Legal constraints / ownership issues no legal or ownershi	p constraints known		
Comments			
	SUITABILIT	Y	
Topography gradient present but can be mitigated			
Comments			
Vehicular access access requires improvements			
Comments Potential access off Bury Road but requiring th	ne demolition of a building or pot	ential access off Holme Lane	
Distance to strategic road network between 1.5km (app	roximately 1 mile) and 5.5km (ap	proximately 3.5 miles)	
Comments 3km / 1.8 miles to A56 / A682 junction			
Access by public transport high frequency bus service (hal	f hourly or more frequent) within	400m (0.24 miles)	
Comments The site is within 50m from several bus stops of	on Bury Road with access to 3 bus	s services	
Access to primary school access within 1 5km (approxima	itely 1 mile)		

16 August 2018 Page 553 of 1050

Comments 950m to Balladen Community Primary School
Access to secondary school access within 5km (approximately 3 miles)
Comments 2780m to All Saints Catholic Language College
Access to GP surgery access within 3km (1.8 miles)
Comments 2110m to nearest GP
Access to a local centre or convenience shop access within 1.5km (approximately 1 mile)
Comments Within 800m to Premier convenience store on Bury Road
Access to a park or play area access within 1.5km (approximately 1 mile)
Comments 1430m to nearest play area
Flood risk flood zone 1 or low surface water flood risk
Comments Bury Road in the vicinity of the site is at high risk of surface water flooding while Holme Lane is at medium risk of surface water flooding
Ecological value located in a Biological Heritage Site, Local Geodiversity Site or Core Area or Stepping Stone areas
Comments 75% of the site is identified as a Grassland Stepping Stone Habitat within the lancashire ecological network maps. The area available for development is reduced by 50% to allow protection of part of the habitat.
Recreational value no recreational value
Recreational value comme Public right of way along Duckworth unlikely to be affected by the development.
Heritage assets site does not contain or adjoin a Listed Building and site is not within or adjoins a Conservation Area
Comments Holme Bridge situated 150m to the north west of the site is a listed structure, however the traffic generated by the development will not go through the bridge
Landscape value low landscape impact
Comments Settled Valleys. The independent landscape assessment concluded in 2015 that the site is suitable for development with mitigation.
Land contamination no known issues
Comments Potential land contamination to the north of the site.
Mineral sterilisation not within a Mineral Safeguarding Area or surface coal area
Comments
Land instability if no known issues and situated in a low risk development area
Comments
Proximity to dangerous structures not within any HSE consultation zones

16 August 2018 Page 554 of 1050

Comments
Bad neighbour site in mixed-use area (employment and residential area)
Comments Caravan storage to the north of the site and industrial units to east of the site on the other side of the East Lancashire Railway
Constraints due to utilities presence of utilities infrastructure on site that can affect development
Comments Waste water infrastructure present on site that can affect the layout of the development.
ACHIEVABILITY
Extra costs of development if some extra costs required
Comments New vehicular access off Holme Lane or Bury Road. Ecological impact assessment.
Market are high value market area (£190 to £210/sqm)
Comments
CONCLUSION
Availability summary Available now
Justification The landowner is willing to develop the site and is represented by a developer. The site is available now.
Suitability summary Suitable now
The site has a moderate gradient up to Bury Road and requires new vehicular access. It is situated within 1.8 miles (15 mins drive) from a strategic road and has good access to public transport. The local convenience store can be accessible by walking, while other local services such as the primary school, secondary school, GP surgery and local play area are situated further away but can be accessed by public transport. The site is within flood zone 1, but since it is over 1ha, a flood risk assessment is needed. The site has an important ecological function as about three quarters of the site are identified as a grassland stepping stone habitat on the Lancashire ecological network maps. An ecological impact assessment would be needed to assess the ecological function and biodiversity value of the site. The yield has been reduced by 50% to allow protection of the habitat. Active employment sites are situated to the north (caravan storage) and to the east of the site (K Steels and Riverside Business Park containing various units). Landscape screening along the western and northern boundaries of the site can be an effective mitigation measure to ensure the amenity of future residents will not affected by the surrounding uses. The site can become suitable in the short term provided that the vehicular access is approved by LCC Highways, that the ecological impact assessment considers the site suitable for development and that the amenity of future residents is guaranteed by appropriate screening.
Viability and achievability summary Achievable now
Some extra cost have been identified (e.g. new vehicular access, ecological impact assessment), however the site is within a high value market area, therefore the development is considered viable. A developer has shown interest for a housing development on the site, so the development is achievable in the short term.

16 August 2018 Page 555 of 1050

Conclusion Deliverable in the next 5 years

Justification The site is available now and is considered suitable, provided that the new vehicular access is approved by LCC, that the ecological impact assessment provides adequate mitigation against the loss of an important grassland habitat and that the amenity of future residents is guaranteed by appropriate screening from nearby employment uses. The development is considered to be viable and achievable in the short term as a developer has expressed an interest in developing the site. Overall, the site is deliverable in the short term.

Delivery (next 5 years)

21 Delivery (6 to 10 years)

0 Delivery (11 to 15 years)

0

16 August 2018 Page 556 of 1050

	GENERAL INFORMATION
Site Ref SHLAA16249 Most Recent Source Call for Sites 2	016 (CFDS71) Site Gross Area (ha) 2.78
Site Name Haslam farm, south of Duckworth Lane, Rawter	nstall
Greenfield versus Brownfield Greenfield	Designations None
Site Location - Urban Area, Countryside or Green Belt Green E	Belt adjoining the urban area
Current Land Use Grassland and wooded area	
	oodland Steppign Stone Habitat. Hedge protected by TPO. Area available for velopment reduced by 50% to protect part of the habitat
Area available for development 1.39 Net Development Area	ta (ha) 1.25 Density 30 dwellings per hectare Crown Copyright. Licence no.: 100023294
Yield calculated 37 Yield proposed by applicant	Current planning permission
	AVAILABILITY
Land ownership single ownership	
Comments Private ownership	
Intentions of landowner developer/landowner willing to deliv	rer residential units in the short term (next 5 years)
Comments The landowner represented by a developer has exsite to the north of Duckworth Lane (SHLAA16248)	pressed an interest to develop the site for residential use. The developer is also interested in developing the).
Legal constraints / ownership issues no legal or ownership co	nstraints known
Comments	
	SUITABILITY
Topography gradient present but can be mitigated	
Comments Theer is a relatively steep gardient from the site or	nto Bury Road.
Vehicular access access is a major constraint and significant r	new infrastructure is required
Comments Access via Duckworth Lane which is steep and narrarea.	row, likey to result in the felling of trees protected by TPO, access via Bury Road would be via the wooded
Distance to strategic road network between 1.5km (approximate)	nately 1 mile) and 5.5km (approximately 3.5 miles)
Comments 3.3km / 2miles to A56/A682 junction	
Access by public transport high frequency bus service (half hou	urly or more frequent) within 400m (0.24 miles)

16 August 2018 Page 557 of 1050

Comments 150m to bus stop with access to 3 bus services
Access to primary school access within 1.5km (approximately 1 mile)
Comments 1310m to Balladen Community Primary School
Access to secondary school access within 5km (approximately 3 miles)
Comments 2780m to All Saints Catholic Language College
Access to GP surgery access within 3km (1.8 miles)
Comments 2110m to nearest GP
Access to a local centre or convenience shop access within 1.5km (approximately 1 mile)
Comments 1.1km to Premier convenience store
Access to a park or play area access within 1.5km (approximately 1 mile)
Comments 1430m to nearest play area
Flood risk less than 50% in flood zone 2 or affected by medium surface water flood risk
Comments Less than 10% of the site is affected by medium and low surface water flood risk
Comments Less than 10% of the site is affected by medium and low surface water flood risk Ecological value located in a Biological Heritage Site, Local Geodiversity Site or Core Area or Stepping Stone areas
Ecological value located in a Biological Heritage Site, Local Geodiversity Site or Core Area or Stepping Stone areas
Ecological value located in a Biological Heritage Site, Local Geodiversity Site or Core Area or Stepping Stone areas Comments 80% of the site is within a woodland stepping stone habitat as identified on the lancashire ecological network map
Ecological value located in a Biological Heritage Site, Local Geodiversity Site or Core Area or Stepping Stone areas Comments 80% of the site is within a woodland stepping stone habitat as identified on the lancashire ecological network map Recreational value no recreational value
Ecological value located in a Biological Heritage Site, Local Geodiversity Site or Core Area or Stepping Stone areas Comments 80% of the site is within a woodland stepping stone habitat as identified on the lancashire ecological network map Recreational value no recreational value Public right of way along Duckworth Lane but not within the development site
Ecological value
Ecological value located in a Biological Heritage Site, Local Geodiversity Site or Core Area or Stepping Stone areas Comments 80% of the site is within a woodland stepping stone habitat as identified on the lancashire ecological network map Recreational value no recreational value Recreational value comme Public right of way along Duckworth Lane but not within the development site Heritage assets site does not contain or adjoin a Listed Building and site is not within or adjoins a Conservation Area Comments
Ecological value
Ecological value
Ecological value
Ecological value

16 August 2018 Page 558 of 1050

Comments Tunnel entrance within the site
Proximity to dangerous structures not within any HSE consultation zones
Comments
Bad neighbour site in residential or retail area
Comments
Constraints due to utilities no known utilities infrastructure on site
Comments
ACHIEVABILITY
Extra costs of development if some extra costs required
Comments New vehicular access. Flood risk assessment. Ecological impact assessment. Land contamination report. Land stability report. Landscape impact assessment and mitigation.
Market are high value market area (£190 to £210/sqm)
Comments
CONCLUSION
Availability summary Available now
Justification The landowner is willing to release the site for development and is represented by a developer.
Suitability summary Suitable in medium to long term
A new vehicular access is required off Bury Road as Duckworth Lane is quite steep and narrow. However, the access off Bury Road would imply the felling of trees. A small part of the site (less than 10%) is at medium risk of surface water flooding, the site is also over 1ha, therefore a flood risk assessment will be required. A large part of the site (approximately 80%) has an important ecological function as it is identified as a woodland stepping stone habitat on the lancashire ecological network map. An ecological impact assessment would be recommended. The development of the site would have visual landscape impacts and ony the northern part of the site could eb suitable. There are small pockets of land with potential land contamination issues, therefore a land contamination report will be needed prior to development. There is a tunnel entrance within the site therefore a land stability study is recommended to demonstrate that the land offers adequate stability for a housing development. The site can become suitable in the future provided that a new vehicular access is provided with a limited felling of trees, that the ecological impact assessment consider the site suitable for a residential development with appropriate mitigation, that the land contamination report does not find any contamination or if it does that it is adequately remediated, that there is no land instability in relation to the presence of a tunnel on site.
Viability and achievability summary Achievable now
Justification Extra costs have been identified (e.g. new vehicular access, ecological impact assessment, land contamination report/decontamination, land stability report),

16 August 2018 Page 559 of 1050

however the site is within a high value market area, therefore the development is considered viable. A developer is willing to develop the site in the short term, therefore the development can be achieved quickly.

Conclusion

Developable in the medium to long term (within 6 to 10 years, or after 10 years)

The site is available now and the development is considered viable and achievable in the short term. However, the site is not currently suitable but can become suitable in the future if:

- the new vehicular access is provided with a limited felling of trees,
- the ecological impact assessment concludes that the site suitable for a residential development with appropriate mitigation,
- the land contamination report does not find any contamination or if it does that it can be adequately remediated
- there is no land instability in relation to the presence of a tunnel on the site.

Overall, the site is developable in the medium term.

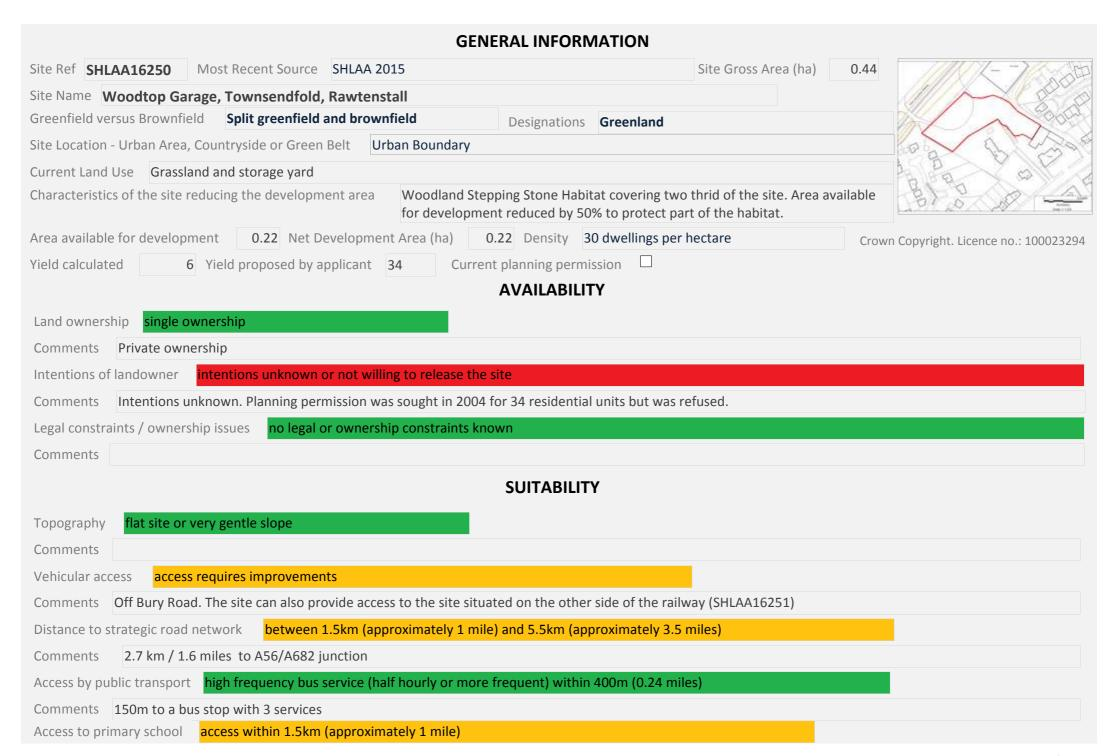
Delivery (next 5 years)

O Delivery (6 to 10 years)

37 Delivery (11 to 15 years)

0

16 August 2018 Page 560 of 1050



16 August 2018 Page 561 of 1050

Comments 690m to Balladen Community Primary School
Access to secondary school access within 5km (approximately 3 miles)
Comments 2010m to All Saints Catholic Language College
Access to GP surgery access within 3km (1.8 miles)
Comments 1400m to nearest GP
Access to a local centre or convenience shop access within 500m (0.31 miles)
Comments 470m to Premier convenience store
Access to a park or play area access within 1.5km (approximately 1 mile)
Comments 820m to nearest play area
Flood risk flood zone 1 or low surface water flood risk
Comments Flood zone 1
Ecological value located in a Biological Heritage Site, Local Geodiversity Site or Core Area or Stepping Stone areas
Comments About two thirds of the site are situated within a woodland Stepping Stone Habitat (0.32 ha)
Recreational value presence of Public Rights Of Way or informal use
Recreational value comme Public right of way along the southern boundary of the site
Heritage assets site does not contain or adjoin a Listed Building and site is not within or adjoins a Conservation Area
Comments Hardman's Mill is a listed building (grade II) situated 120m to the north. A low density development is unlikely to affect the setting of the listed building, but a high density development could have a negative impact.
Landscape value low landscape impact
Comments Industrial Age
Land contamination potential contamination issues or known issues but capable of remediation
Comments The whole site has potential contamination issues.
Mineral sterilisation if entirely within or partly within a Mineral Safeguarding Area or surface coal area
Comments May require further site investigation
Land instability if no known issues and situated in a low risk development area
Comments
Proximity to dangerous structures not within any HSE consultation zones

16 August 2018 Page 562 of 1050

Comments
Bad neighbour site in mixed-use area (employment and residential area)
Comments An active storage unit is adjoining the site to the north and using the same vehicular access. A garage is situated to the east.
Constraints due to utilities no known utilities infrastructure on site
Comments
ACHIEVABILITY
Extra costs of development if some extra costs required
Comments Improvement of the vehicular access. Ecological impact assessment. Heritage impact assessment. Land contamination survey.
Market are high value market area (£190 to £210/sqm)
Comments
CONCLUSION
Availability summary Available in medium to long term
Justification A planning permission for 3 apartment blocks comprising 34 units was submitted in 2004 and subsequently refused (reference 2004/643). An appeal was lodged and then withdrawn. The intentions of the landowner are unknown. The site is not considered available now but can become available in the future.
Suitability summary Suitable in medium to long term
The site is relatively flat and is accessible via a lane off Bury Road. The access to the site would require some improvements and would need to be approved by LCC Highways for a residential development. The site is within 15 mins drive from a strategic road and has good access to several bus services. The primary school, convenience store and play area are within walking distances, while the secondary school and GP surgery are situated further away but accessible by bus. A large part of the site (two thirds) has an important ecological value, as the land is identified as a woodland stepping stone on the Lancashire ecological network maps. An ecological impact assessment would be required to ensure that the ecological function and the biodiversity are preserved (the area available for development has been reduced by 50% to protect part of the habitat). The public right of way situated to the south of the site should be retained. The site has potential land contamination, therefore a land contamination report will be needed. Although the site does not directly adjoins Hardman's Mill, an heritage impact assessment is recommended to ensure that the setting of the listed building is not negatively affected by the development. The site also adjoins an active storage unit to the north and a garage to the east. Therefore adequate landscape screening would be important to provide good amenity to future residents. Overall, the site is considered developable in the medium to long term provided that the constraints identified are adequately addressed.
Viability and achievability summary Achievable in medium to long term
Extra costs associated with the development have been identified (e.g. vehicular access improvements, ecological and heritage impact assessments, land contamination survey), however the site is within a high value market area, therefore the site is considered viable. A developer proposed a high density residential scheme in 2004, however it is not known whether they are still interested in developing the site. The development is therefore likely to be achievable

16 August 2018 Page 563 of 1050

in the medium to long term.

Conclusion	Developable in the medium to long term (within 6 to 10 years, or after 10 years)
Justification	The site is not currently available, but can become available in the future. The site can also become suitable provided that the constraints identified (e.g. potential land contamination, ecological value, vehicular access) are adequately addressed. The development is considered viable and achievable in the medium to long term. Overall, the site is developable in the long term.
Delivery (nex	xt 5 years) 0 Delivery (6 to 10 years) 0 Delivery (11 to 15 years) 6

16 August 2018 Page 564 of 1050

GENERAL INFORMATION	
Site Ref SHLAA16251 Most Recent Source SHLAA 2015 Site Gross Area (ha) 2.62	
Site Name Townsend Fold, North of Hill, Rawtenstall	
Greenfield versus Brownfield Greenfield Designations None	5/1/
Site Location - Urban Area, Countryside or Green Belt Urban Boundary	1
Current Land Use Grassland	8 8
Characteristics of the site reducing the development area 10% of the site in flood zone 3, Grassland Stepping Stone Habitat (reduce by 50% the area available for development to protect the habitat)	2 7 2 7
Area available for development 1.31 Net Development Area (ha) 1.17 Density 30 dwellings per hectare Crown Copyright. Licence no.: 100	023294
Yield calculated 35 Yield proposed by applicant Current planning permission	
AVAILABILITY	
Land ownership multiple ownership	
Comments Private ownerships.	
Intentions of landowner developer/landowner willing to deliver residential units in the short term (next 5 years)	
Comments The landowners are willing to sell the site in the short term for development (emails received 30.11.2016 and 06.12.2016)	
Legal constraints / ownership issues no legal or ownership constraints known	
Comments	
SUITABILITY	
Topography flat site or very gentle slope	
Comments	
Vehicular access access is a major constraint and significant new infrastructure is required	
There is no adjoining public highway and the site is currently unsuitable for development. Access can potentially be created via Holme Land or Bury Road be would required third party approval.	ut
Distance to strategic road network between 1.5km (approximately 1 mile) and 5.5km (approximately 3.5 miles)	
Comments 3.3km / 2 miles to A56 and A682 junction	
Access by public transport high frequency bus service (half hourly or more frequent) within 400m (0.24 miles)	
Comments 300m to hus stop on Bury Road with access to 3 hus services	

16 August 2018 Page 565 of 1050

Access to primary school access within 1.5km (approximately 1 mile) Comments 1200m to Balladen Community Primary School Access to secondary school access within 5km (approximately 3 miles) Comments 2454m to All Saints Catholic Language College access within 3km (1.8 miles) Access to GP surgery Comments 1875m to nearest GP' access within 1.5km (approximately 1 mile) Access to a local centre or convenience shop Comments 1km to Premier convenience store Access to a park or play area access within 1.5km (approximately 1 mile) Comments 1235m to nearest play area less than 50% in flood zone 2 or affected by medium surface water flood risk Flood risk Comments A strip of land along the river Irwell is in flood zone 3 however the remaining part of the site is situated at a high level and within flood zone 1 Ecological value located in a Biological Heritage Site, Local Geodiversity Site or Core Area or Stepping Stone areas Comments The majority of the site is within a grassland stepping stone habitat as identified on the Lancashire ecological network map. The area available for development is reduced by 50% to allow protection of the habitat. Recreational value presence of Public Rights Of Way or informal use Recreational value comme The site is informally used by local residents for dog walking site does not contain or adjoin a Listed Building and site is not within or adjoins a Conservation Area Heritage assets Comments Hardman's Mill is situated 140m to the north east and Holme Bridge 120m to the south west. An heritage impact assessment is recommended Landscape value low landscape impact Comments Settled Valleys. The landscape assessment of the site concluded in 2015 that the site is suitable for development with mitigation. Land contamination potential contamination issues or known issues but capable of remediation Comments Whole site has potential land contamination issues if entirely within or partly within a Mineral Safeguarding Area or surface coal area Mineral sterilisation Comments May require further site investigation Land instability if no known issues and situated in a low risk development area Comments

16 August 2018 Page 566 of 1050

Proximity to dangerous structures not within any HSE consultation zones		
Comments		
Bad neighbour site in residential or retail area		
Comments Employment site to the south but not adjoining the site		
Constraints due to utilities presence of utilities infrastructure on site that can affect development		
Comments Waste water infrastructure going through the site		
ACHIEVABILITY		
Extra costs of development if significant extra costs required		
New vehicular access required via a bridge over the railway or over the river. These would be at a high cost. Flood risk assessment. Heritage and ecological impact assessment. Land contamination report.		
Market are high value market area (£190 to £210/sqm)		
Comments		
CONCLUSION		
Availability summary Available now		
Justification The landowners are eager to sell the site for development in the short term and will contact a developer. The site is available now.		
Suitability summary Suitable in medium to long term		
The vehicular access is a major constraint for this site as it does not adjoin any public highway. New access can be created via Holme Lane or Bury Road, however it will require approval from third parties (different ownership). Alternatively, the construction of a bridge over the river would require approval from the Environment Agency. The creation of a new bridge over the railway or the river will have significant costs implications. The strip of land adjoining the river lrwell is in flood zone 3, however the remaining part of the site is at a higher level and within flood zone 1. A flood risk assessment is still recommended as the site is over 1ha. The site performs a strong ecological function as it is identified as a grassland stepping stone habitat. An ecological impact assessment should be carried out to understand if a development is suitable on the site. The site is informally used by local residents, however the site situated to the north can perform this function as it has a public right of way. There is potential land contamination, therefore a land contamination report is needed to understand if there is any contamination and if it can be remediated. Overall, the site is not currently suitable but it can become suitable in the medium to long term provided that the constraints identified are adequately addressed. Viability and achievability summary Achievable in medium to long term		
Justification There are significant extra costs associated with the development of the site, especially regarding the creation of a new vehicular access. The site is situated in high value market area, therefore the development can still be viable. A developer is interested in developing the site therefore the site can eb delivered in the		

16 August 2018 Page 567 of 1050

mwdium term.

Conclusion	Developable in the medium to long term (within 6 to 10 years, or after 10 years)				
Justification	The site is available now, but it is not currently suitable due in particular to the lack of vehicular access. The site can become suitable in the medium term if the				
range of other constraints are adequately addressed. Although significant costs are associated with the development, it can still be viable due to its location in a high value market area. The development is likely to be achieved in the medium term.					
Delivery (nex	t 5 years) 0 Delivery (6 to 10 years) 35 Delivery (11 to 15 years) 0				

16 August 2018 Page 568 of 1050

GENERAL INFORMATION
Site Ref SHLAA16253 Most Recent Source Call for Sites 2016 (CFDS45) Site Gross Area (ha) 3.67
Site Name Townsend Fold, Rawtenstall
Greenfield versus Brownfield Split greenfield and brownfield Designations None
Site Location - Urban Area, Countryside or Green Belt Green Belt adjoining the urban area Green Belt adjoining the urban area
Current Land Use Partly employment site, partly grassland with water reservoir
Characteristics of the site reducing the development area Reservoir, wooded area, flood zone 3 and grassland stepping stone habitat
Area available for development 1.68 Net Development Area (ha) 1.51 Density 30 dwellings per hectare Crown Copyright. Licence no.: 100023294
Yield calculated 45 Yield proposed by applicant Current planning permission
AVAILABILITY
Land ownership single ownership
Comments Private ownership. Owned by a willing developer.
Intentions of landowner intentions unknown or not willing to release the site
Comments The landowner /developer expressed an interest to develop the site for employment during the draft local Plan cosnultation in summer 2017.
Legal constraints / ownership issues no legal or ownership constraints known
Comments
SUITABILITY
Topography gradient present but can be mitigated
Comments
Vehicular access a major constraint and significant new infrastructure is required
Access to the western part of he site is via Holme Bridge which is a Listed Building Grade II. The access to the western part of the site is not considered adequate as it is via a single lane. The access to the eastern part of the site is good.
Distance to strategic road network between 1.5km (approximately 1 mile) and 5.5km (approximately 3.5 miles)
Comments 3.2km to A56 junction
Access by public transport high frequency bus service (half hourly or more frequent) within 400m (0.24 miles)
Comments 300m to hus ston with 5 services (483 482 473 273 and 13)

16 August 2018 Page 569 of 1050

Access to primary school access within 1.5km (approximately 1 mile)
Comments 1.2km to Balladen Primary School
Access to secondary school access within 5km (approximately 3 miles)
Comments 2.3km to All Saints Language College
Access to GP surgery access within 3km (1.8 miles)
Comments 2.1km to Rossendale Primary Health Care Centre
Access to a local centre or convenience shop access within 1.5km (approximately 1 mile)
Comments 1km to Premier convenience shop on Bury Road
Access to a park or play area access within 1.5km (approximately 1 mile)
Comments 1.5km to play area on Fallbarn Crescent
Flood risk more than 50% in flood zone 2 or affected by medium surface water flood risk, or more than 10% in flood zone 3 or affected by high surface water flood risk
Comments Small part of the site in flood zone 3 and large part of the site in flood zone 2. Parts of the site are also affected by high and medium risk of surface water flooding.
Ecological value located in a Biological Heritage Site, Local Geodiversity Site or Core Area or Stepping Stone areas
Comments Stepping Stone Habitats for grassland and woodland on part of the site
Recreational value no recreational value
Recreational value comme
Heritage assets site contains or adjoins a Listed Building
Comments The site adjoins Holme Bridge which is a Listed Building Grade II
Landscape value low landscape impact
Comments
Land contamination potential contamination issues or known issues but capable of remediation
Comments Potential land contamination, especially concerning the part of the site currently in employment use
Mineral sterilisation if entirely within or partly within a Mineral Safeguarding Area or surface coal area
Comments May require further site investigation
Land instability if no known issues and situated in a low risk development area
Comments

16 August 2018 Page 570 of 1050

Proximity to dangerous structures not within any HSE consultation zones		
Comments		
Bad neighbour site in mixed-use area (employment and residential area)		
Comments Employment site to the south -east (steel production and delivery), residential area to the north-west		
Constraints due to utilities presence of utilities infrastructure on site that can affect development		
Comments Sewers going through the site		
ACHIEVABILITY		
Extra costs of development if significant extra costs required		
Comments A new access is required as the Holme Bridge is not a suitable access for a major housing development. Flood risk assessment and mitigation. Ecological and heritage impact assessment.		
Market are high value market area (£190 to £210/sqm)		
Comments		
CONCLUSION		
Availability summary Not available		
Justification The landowner has expressed an interest to develop the site for employment use in summer 2017. The site is not available for residnetial development.		
Suitability summary Suitable in medium to long term		
Access to the western part of the site is a major constraint as it is via a single lane and a narrow bridge which is a Listed Building grade II. The access is not adequate for a major residential development. The site also has ecological value as it contains a Stepping Stone Habitat for Grassland and Woodland identified on the Lancashire Ecological network map. A large part of the site is within flood zone 2, therefore adequate flood risk mitigation will be required prior to development. Most local services are within walking distances except the secondary school and GP surgery which can be accessed by public transport. There is potential land contamination, therefore a land contamination report will be required. There is an active steel storage and delivery warehouse to the south of the site which can affect the amenity of future residents (e.g. HGVs traffic). Also, if the site is developed for housing there will be a significant loss of an employment area. This is also looked at by the Employment Land Study. The site has some constraints and it is not considered suitable now for housing development. The site can become suitable in the long term, provided that the issues have been adequately addressed and mitigated.		
Viability and achievability summary Achievable in medium to long term		
The site is situated in a high value market area, however significant works regarding access is required. The site is overall considered viable. Part of the site is currently in use for employment and there are significant constraints identified that would require mitigation, thus the site is not achievable in the short term, but can become achievable in the long term.		
Conclusion Not developable or not to be included in the SHLAA		

16 August 2018 Page 571 of 1050

Justification The landowner would like the site to be used for employment, therefore the site is not considered available for residnetial use.

Delivery (next 5 years) 0 Delivery (6 to 10 years) 0 Delivery (11 to 15 years) 0

16 August 2018 Page 572 of 1050

GENERAL INFORMATION
Site Ref SHLAA16254 Most Recent Source Officer Suggestion Site Gross Area (ha) 1.17
Site Name Site behind K Steels, Rawtenstall
Greenfield versus Brownfield Greenfield Designations None
Site Location - Urban Area, Countryside or Green Belt Green Belt NOT adjoining the urban area
Current Land Use Grassland and private garden
Characteristics of the site reducing the development area 27% of the site is not available for development
Area available for development 0.85 Net Development Area (ha) 0.76 Density 30 dwellings per hectare Crown Copyright. Licence no.: 100023294
Yield calculated 23 Yield proposed by applicant Current planning permission
AVAILABILITY
Land ownership multiple ownership
Comments Private ownerships (4 Land Titles)
Intentions of landowner intentions unknown or not willing to release the site
The landowners jointly owning the north eastern part of the site (27%) do not wish to release the site for housing development. The intentions of the landowners of the remaining part of the site are unknown
Legal constraints / ownership issues no legal or ownership constraints known
Comments
SUITABILITY
Topography gradient present but can be mitigated
Comments
Vehicular access access is a major constraint and significant new infrastructure is required
Comments There is a 2 Tonne limit on Holme Bridge which is a narrow bridge listed as an heritage asset.
Distance to strategic road network between 1.5km (approximately 1 mile) and 5.5km (approximately 3.5 miles)
Comments 3.4km / 2.1 miles to A56/A682 junction
Access by public transport no bus services within 400m (0.24 miles)
Comments 490m to bus stop on Bury Road with access to three bus services
Access to primary school access within 1.5km (approximately 1 mile)

16 August 2018 Page 573 of 1050

Comments 1310m to Balladen Community Primary School
Access to secondary school access within 5km (approximately 3 miles)
Comments 2820m to All Saints Catholic Language College
Access to GP surgery access within 3km (1.8 miles)
Comments 2100m to nearest GP
Access to a local centre or convenience shop access within 1.5km (approximately 1 mile)
Comments 1.1km to Premier convenience store
Access to a park or play area access within 1.5km (approximately 1 mile)
Comments 1375m to nearest GP
Flood risk less than 50% in flood zone 2 or affected by medium surface water flood risk
Comments Less than 10% of the site at medium and low risk of surface water flooding. The site adjoins a flood zone 2 and a reservoir.
Ecological value located in a Biological Heritage Site, Local Geodiversity Site or Core Area or Stepping Stone areas
Comments A small area of the site is within a woodland stepping stone habitat while another area (not available for development) is in a grassland stepping stone habitat
Recreational value no recreational value
Recreational value comme Public right of way along Holme Lane but not going through the site
Heritage assets site contains or adjoins a Listed Building
Comments Holme Bridge adjoining the site is a listed structure and will be severely impacted by the development as it is the only way to access the site
Landscape value low landscape impact
Comments
Land contamination potential contamination issues or known issues but capable of remediation
Comments Small sections of the site around the reservoir have potential land contamination
Mineral sterilisation if entirely within or partly within a Mineral Safeguarding Area or surface coal area
Comments May require further site investigation
Land instability if no known issues and situated in a low risk development area
Comments
Proximity to dangerous structures not within any HSE consultation zones

16 August 2018 Page 574 of 1050

Comments		
Bad neighbour site in mixed-use area (employment and residential area)		
Comments Employment site to the west but not directly adjoining the site		
Constraints due to utilities presence of utilities infrastructure on site that can affect development		
Comments Waste water infrastructure present on a small section of the site		
ACHIEVABILITY		
Extra costs of development if some extra costs required		
Comments Vehicular access. Flood risk assessment. Ecological and heritage impact assessment. Land contamination report.		
Market are high value market area (£190 to £210/sqm)		
Comments		
CONCLUSION		
Availability summary Available in medium to long term		
Justification 27% of the site is not available (the north-eastern parcel). 73% of the site might become available in the future, but the intentions of the landowners are currently unknown		
Suitability summary Not suitable		
Vehicular access is a significant constraint as it is via a narrow lane and it is likely to affect a listed bridge. The site is within a 15 minutes drive from a strategic road and is more than 5 minutes away from a bus stop. However, future residents will still have fair access to a bus service as the bus stop is situated within 500m. None of the local services is within walking distance but can still be accessed by bus. The site adjoins a flood zone 2 and a reservoir, there is also a small pocket at medium risk of surface water flooding, therefore a flood risk assessment is recommended. A small part of the site to the south has an important ecological function as it is identified as a woodland stepping stone habitat on the Lancashire Ecological Network map. An heritage impact assessment is required to understand the potential impacts of the development on the listed bridge. There is potential land contamination around the reservoir, therefore a land contamination report is recommended. There is an active employment site to the east of the land but landscape screening could be an adequate mean to ensure good amenity for future residents. There are significant constraints associated with the development of the site. Due to the effect of the potential development on the Holme Bridge, the site is not considered developable.		
Viability and achievability summary Achievable in medium to long term		
Justification Extra costs have been identified in relation to the development, however the site is within a high value market area so the development can still be viable. No developer has expressed an interest to develop the site, so the development is likely to be achieved in the medium to long term.		
Conclusion Not developable or not to be included in the SHLAA		

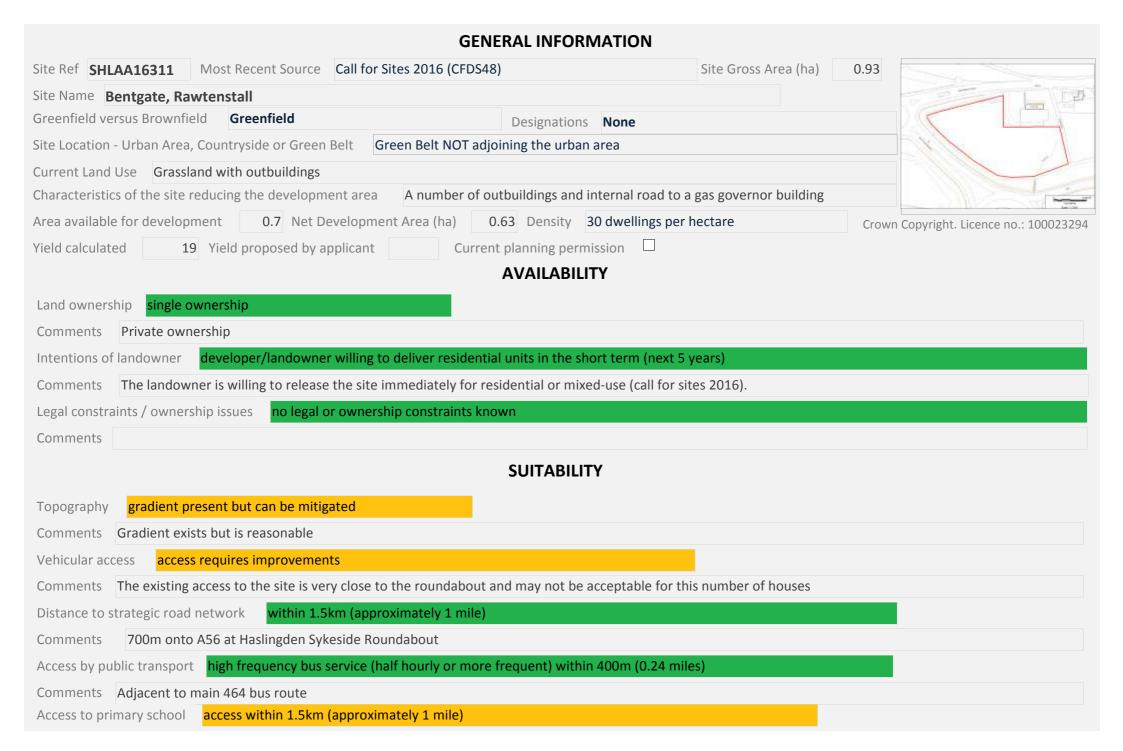
16 August 2018 Page 575 of 1050

Justification The site is not currently available but 73% of the site could become available in the future, the site is not considered suitable for a housing development of 23 units due to the likely significant impact on the listed bridge over the river Irwell.

Delivery (next 5 years) O Delivery (6 to 10 years) 0 Delivery (11 to 15 years)

0

16 August 2018 Page 576 of 1050



16 August 2018 Page 577 of 1050

Comments 1135m to Haslingden Primary School
Access to secondary school access within 1.5km (approximately 1 mile)
Comments 460m to All Saints RC Language College
Access to GP surgery access within 3km (1.8 miles)
Comments 1165m to nearest GP
Access to a local centre or convenience shop access within 500m (0.31 miles)
Comments 270m to Tesco Haslingden
Access to a park or play area access within 1.5km (approximately 1 mile)
Comments 595m to nearest play area
Flood risk flood zone 1 or low surface water flood risk
Comments 1 in 1000 Flood Risk along very southern perimeter of the site
Ecological value adjacent to a SSSI, LNR, Biological Heritage Site, Local Geodiversity Site or Core Area or Stepping Stone areas
Comments Adjacent to Steeping Stone Grassland Habitat along the dual carriageways
Recreational value presence of Public Rights Of Way or informal use
Recreational value comme Public Right of Way 365 along eastern and southern perimeter of site a
Heritage assets site does not contain or adjoin a Listed Building and site is not within or adjoins a Conservation Area
Comments Skyeside House Hotel is on the other side of the road but largely hidden
Landscape value low landscape impact
Comments Settled Valleys
Land contamination no known issues
Comments
Mineral sterilisation not within a Mineral Safeguarding Area or surface coal area
Comments
Land instability if severe instability issues or entirely or partly within a high risk development area
Comments May require further site investigation or a coal mining risk assessment
Proximity to dangerous structures not within any HSE consultation zones
Comments

16 August 2018 Page 578 of 1050

Bad neighbour site in residential or retail area		
Comments		
Constraints due to utilities presence of utilities infrastructure on site that can affect development		
Comments There is a gas governor on site (2009/0153) that is accessed by a road through the land. The site is immediately adjacent to an electricity substation		
ACHIEVABILITY		
Extra costs of development if some extra costs required		
Comments Would be costs in upgrading the access for residential use		
Market are medium value market area (£170/sqm)		
Comments Half High and Medium		
CONCLUSION		
Availability summary Available now		
Justification The owner of the site is supportive of development		
Suitability summary Suitable in medium to long term		
The land is in an excellent location for access to the highway network. However satisfying the Highway Authorities that access is acceptable will be challenging. The area around the roundabout is also an Air Quality Management Area and attention will need to be paid to how to minimise impacts. The presence of the gas governor on and electricity substation adjacent to the site will also require careful attention in design terms. Coal risk will also need to be taken into account within the design.		
Viability and achievability summary Achievable in medium to long term		
Justification The site is in a mix of high and medium value areas. Value will be positively impacted by closeness to the A56 but negatively by road and traffic noise. The presence of utilities infrastructure on site will also reduce value and the existing outbuildings would require removal and any coal risk mitigating.		
Conclusion Developable in the medium to long term (within 6 to 10 years, or after 10 years)		
Justification The site is developable but there are a number of technical issues regarding access, air quality, noise, coal and utilities that will need to be resolved. Alternative uses for the site that would benefit from the good access to the motorway, especially employment uses, should also be given consideration		
Delivery (next 5 years) 0 Delivery (6 to 10 years) 19 Delivery (11 to 15 years) 0		

16 August 2018 Page 579 of 1050

GENERAL INFORMATION

Site Ref SHLAA16312 Most Recent Source Call for Sites 2016 (CFDS54)	Site Gross Area (ha)	0.23
Site Name Lockgate Barn, Haslingden Road, Rawtenstall		
Greenfield versus Brownfield Greenfield Designations None		
Site Location - Urban Area, Countryside or Green Belt Green Belt NOT adjoining the urban area		H N-
Current Land Use Treed area with outbuilding		
Characteristics of the site reducing the development area		
Area available for development 0.1 Net Development Area (ha) 0.1 Density 50 dwellings	s per hectare	Crown Copyright. Licence no.: 100023294
Yield calculated 5 Yield proposed by applicant Current planning permission		
AVAILABILITY		
Land ownership single ownership		
Comments private ownership		
Intentions of landowner developer/landowner willing to deliver residential units in the short term (ne	ext 5 years)	
Comments The landowner is willing to release the site immediately for a residential development (ca	all for sites 2016)	
Legal constraints / ownership issues no legal or ownership constraints known		
Comments		
SUITABILITY		
Topography gradient present but can be mitigated		
Comments Slope down from main road		
Vehicular access access requires improvements		
Comments Existing access onto Haslingden Road that could be improved but there would need to be acceptable	care with the design as individu	ual accesses are unlikely to be
Distance to strategic road network within 1.5km (approximately 1 mile)		
Comments 850m to Sykeside Junction with A56		
Access by public transport high frequency bus service (half hourly or more frequent) within 400m (0.2	4 miles)	
Comments Immediately adjacent to main 464 corridor and other bus services		
Access to primary school access within 1.5km (approximately 1 mile)		

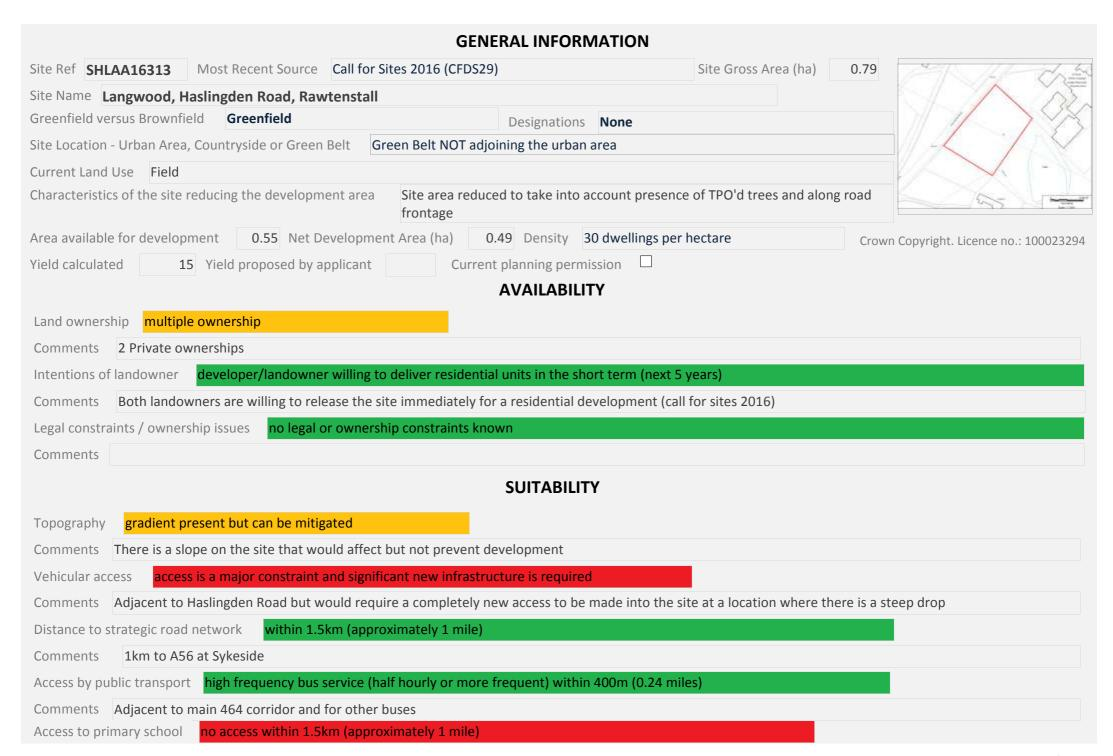
16 August 2018 Page 580 of 1050

Comments 1410m to Haslingden Primary School; approx. 1900m to St Marys and St James the Less Primary Schools
Access to secondary school access within 1.5km (approximately 1 mile)
Comments 245m to All Saints RC Language College
Access to GP surgery access within 3km (1.8 miles)
Comments 1480m to nearest GP
Access to a local centre or convenience shop access within 500m (0.31 miles)
Comments 465m to Tesco Sykeside
Access to a park or play area access within 1.5km (approximately 1 mile)
Comments 875m to nearest play area
Flood risk flood zone 1 or low surface water flood risk
Comments No identified Flood Risk
Ecological value adjacent to a SSSI, LNR, Biological Heritage Site, Local Geodiversity Site or Core Area or Stepping Stone areas
Comments Stepping Stone Grassland Habitat immediately across Haslingden Road; 3-3km grassland corridor on eastern part of site
Recreational value no recreational value
Recreational value comme No Public Rights of Way
Heritage assets site does not contain or adjoin a Listed Building and site is not within or adjoins a Conservation Area
Comments
Landscape value low landscape impact
Comments Settled Valley Landscape
Land contamination no known issues
Comments
Mineral sterilisation not within a Mineral Safeguarding Area or surface coal area
Comments
Land instability if severe instability issues or entirely or partly within a high risk development area
Comments May require further site investigation or a coal mining risk assessment
Proximity to dangerous structures not within any HSE consultation zones

16 August 2018 Page 581 of 1050

Comments	
Bad neighbour site in residential or retail area	
Comments Is adjacent to a cattery	
Constraints due to utilities no known utilities infrastructure on site	
Comments	
ACHIEVABILITY	
Extra costs of development if some extra costs required	
Comments Access into the site will require addressing as steep falling away from the road. Coal mining risk assessment	
Market are high value market area (£190 to £210/sqm)	
Comments Good access to motorway	
CONCLUSION	
Availability summary Available now	
Justification Landowners have confirmed availability	
Suitability summary Suitable in medium to long term	
Because of the narrow depth of the site it would essentially constitute ribbon development along the road frontage. Identifying an appropriate design and access arrangement will be challenging. Development would entail the loss of a number of small trees-this should be mitigated wherever possible. Coal rise needs full investigation	
Viability and achievability summary Achievable now	
Justification The site is in a highly viable location but the proximity to the noisy main road and plot depth may reduce the value. Development would need to be subject good design.	ct to
Conclusion Developable in the medium to long term (within 6 to 10 years, or after 10 years)	
Justification The site would require careful design to accommodate 5 houses which is the minimum SHLAA threshold. Design of the road access will require particular of and any loss of trees mitigated. Coal risk requires investigation. It may be possible to bring the land forward in a shorter timeframe.	care
Delivery (next 5 years) 0 Delivery (6 to 10 years) 5 Delivery (11 to 15 years) 0	

16 August 2018 Page 582 of 1050



16 August 2018 Page 583 of 1050

Comments 1560m to Haslingden Primary School or 1870m to St Marys or St James the Less
Access to secondary school access within 1.5km (approximately 1 mile)
Comments Adjacent to All Saints RC Language College
Access to GP surgery access within 3km (1.8 miles)
Comments 1575m to nearest GP
Access to a local centre or convenience shop access within 1.5km (approximately 1 mile)
Comments 667m to Tesco Sykeside
Access to a park or play area access within 1.5km (approximately 1 mile)
Comments 785m to nearest play area
Flood risk flood zone 1 or low surface water flood risk
Comments Extremely small area of 1 in 1000 year flooding on the east of the site
Ecological value adjacent to a SSSI, LNR, Biological Heritage Site, Local Geodiversity Site or Core Area or Stepping Stone areas
Comments Grassland 3-5km corridor on part of the site but immediately adjacent to a Grassland Stepping Stone Habitat in adjacent field
Trees on east of the site are protected by TPO
Recreational value no recreational value
Recreational value comme
Heritage assets site does not contain or adjoin a Listed Building and site is not within or adjoins a Conservation Area
Comments
Landscape value low landscape impact
Comments Settled Valleys
Land contamination no known issues
Comments
Mineral sterilisation not within a Mineral Safeguarding Area or surface coal area
Comments
Land instability if severe instability issues or entirely or partly within a high risk development area
Comments May require further site investigation or a coal mining risk assessment

16 August 2018 Page 584 of 1050

Proximity to dangerous structures not within any HSE consultation zones
Comments
Bad neighbour site in residential or retail area
Comments Adjacent to school, fishing ponds and main road
Constraints due to utilities presence of utilities infrastructure on site that can affect development
Comments High voltage cable passes over middle of the site but no pylons within it-would require consultation with Electricity North West
ACHIEVABILITY
Extra costs of development if some extra costs required
Comments Creation of a new access could be expensive and would need the approval of the Highway Authority
Market are high value market area (£190 to £210/sqm)
Comments Site would have good views and good access to motorway
CONCLUSION
Availability summary Available now
Justification Landowners have indicated the availability of the site for development
Suitability summary Suitable now
The site could be developed subject to the area protected by the TPO not being included in the developable area. Care would need to be taken to protect the area around the stepping stone habitat to the south. Also creation of an acceptable access will be essential and will need to be to the satisfaction of the Highway Authority. Coal risk requires investigation.
Viability and achievability summary Achievable in medium to long term
Justification The site is in a high value area so should be financially viable even with additional costs relating to creation of an access. Care would need to be taken to design of the site to reflect it's location and topography
Conclusion Developable in the medium to long term (within 6 to 10 years, or after 10 years)
Losification. The site could be become for the site of the sit of the site of
Justification The site could be brought forward for housing and is in a sustainable location. However, the addition of a new access onto Haslingden Road which is already busy will need negotiation with the Highway Authority and the environmental, coal and topographical constraints of the site will need to be respected.

16 August 2018 Page 585 of 1050

GENERAL INFORMATION

Site Ref SHLAA16314 Most Recent Source Officer Suggestion Site Gross Area (ha) 2.21
Site Name Site between the Lodge, Haslingden Road and Tesco roundabout, Rawtenstall
Greenfield versus Brownfield Greenfield Designations None
Site Location - Urban Area, Countryside or Green Belt Green Belt NOT adjoining the urban area
Current Land Use Fields used for horse grazing
Characteristics of the site reducing the development area Gradients, access and electricity lines, owenrship
Area available for development 1.5 Net Development Area (ha) 1.35 Density 30 dwellings per hectare Crown Copyright. Licence no.: 100023294
Yield calculated 40 Yield proposed by applicant Current planning permission
AVAILABILITY
Land ownership multiple ownership
Comments Private ownerships (2 Land Titles)
Intentions of landowner developer/landowner willing to deliver residential units in the short term (next 5 years)
Comments 1 landowner, owning two thirds of the site, welcomes the opportunity for residential development (email received 28/11/2016)
Legal constraints / ownership issues no legal or ownership constraints known
Comments
SUITABILITY
Topography gradient present but can be mitigated
Comments Quite a steep gradient which would limit development but could be addressed subject to agreement with the Highway Authority
Vehicular access access requires improvements
Comments Existing access onto Haslingden Road would require enhancement to be acceptable to the Highway Authority
Distance to strategic road network within 1.5km (approximately 1 mile)
Comments 950m to Junction with A56 at Tesco Haslingden
Access by public transport high frequency bus service (half hourly or more frequent) within 400m (0.24 miles)
Comments Adjacent to main 464 bus route and other services
Access to primary school access within 1.5km (approximately 1 mile)

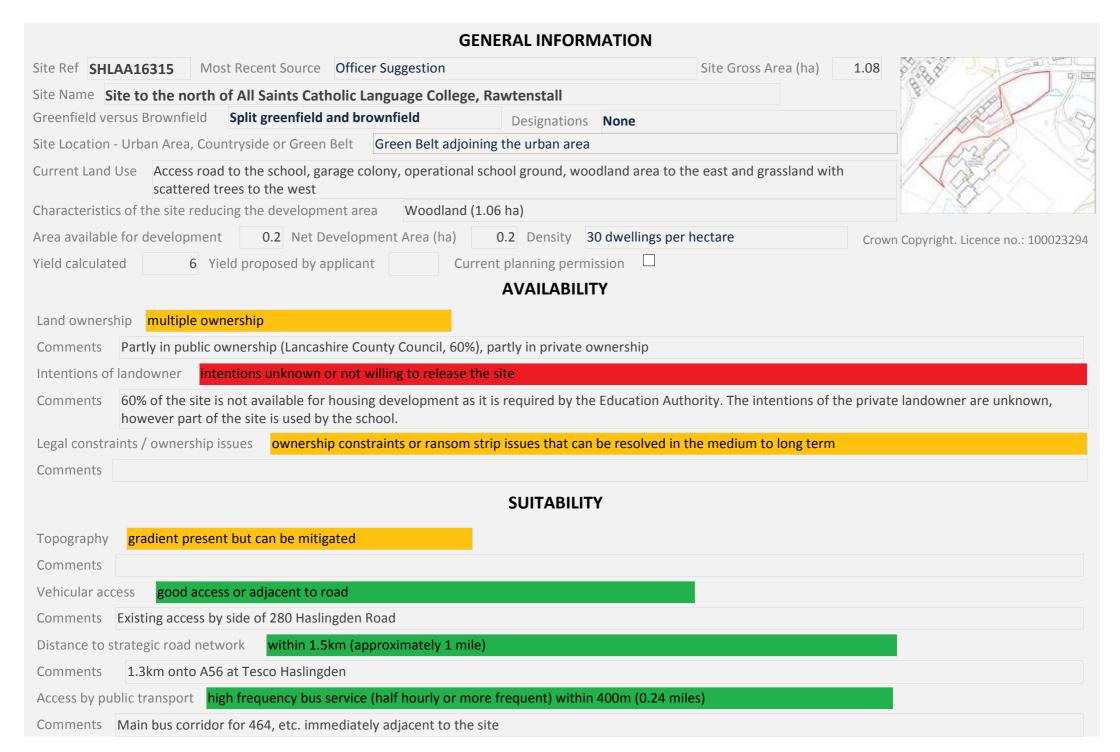
16 August 2018 Page 586 of 1050

Comments 1325m to Haslingden Primary School
Access to secondary school access within 1.5km (approximately 1 mile)
Comments 200m to All Saints RC Language College
Access to GP surgery access within 3km (1.8 miles)
Comments 1460m to nearest GP
Access to a local centre or convenience shop access within 500m (0.31 miles)
Comments 500m to Tesco at Sykeside
Access to a park or play area access within 1.5km (approximately 1 mile)
Comments 970m to nearest play area
Flood risk less than 50% in flood zone 2 or affected by medium surface water flood risk
Comments Langwood Brook along the southern boundary of the site has a very limited amount of Flood Zone 2 and 3 flooding.
Ecological value not located in or adjacent to a Biological Heritage Site, Local Geodiversity Site or Core Area or Stepping Stone areas
Comments Grassland 3-5km corridor through eastern part of the site
Recreational value presence of Public Rights Of Way or informal use
Recreational value comme Private recreational use (horsiculture) Footpath 310 runs through eastern part of the site while 365 and 367 run along the boundaries
Heritage assets site does not contain or adjoin a Listed Building and site is not within or adjoins a Conservation Area
Comments
Landscape value low landscape impact
Comments Settled Valleys but visible from across the Valley
Land contamination no known issues
Comments 1 SPC south of site
Mineral sterilisation not within a Mineral Safeguarding Area or surface coal area
Comments
Land instability if severe instability issues or entirely or partly within a high risk development area
Comments May require further site investigation or a coal mining risk assessment
Proximity to dangerous structures not within any HSE consultation zones

16 August 2018 Page 587 of 1050

Comments
Bad neighbour site in residential or retail area
Comments Next to a busy road but otherwise largely in horsiculture use
Constraints due to utilities presence of utilities infrastructure on site that can affect development
Comments Overhead Electricity powerlines run through the centre of the site. UU provision runs along the main road.
ACHIEVABILITY
Extra costs of development if some extra costs required
Comments Extra costs may apply to improvements to the access and avoidance of the Electricity powerlines
Market are high value market area (£190 to £210/sqm)
Comments Good access to the motorway would make as potentially attractive
CONCLUSION
Availability summary Available in medium to long term
Justification Part of the site is available now and could be taken forward quickly but there is uncertainty as to whether the rest of the site will be brought forward
Suitability summary Suitable in medium to long term
The site (or the 60% that is available) could be brought forward within the first 5 years of the plan. The most significant challenge will be investigating whether the existing access onto an already busy road is adequate and designing the site to accommodate the gradient. It may also be necessary to leave a wayleave for the electricity line, reducing the number of units that could be brought forward. Coal risk will also require investigation. Alternative use of the site for employment may be preferable.
Viability and achievability summary Achievable in medium to long term
Justification The site is in a high value area and can be brought forward though design of an acceptable access will be a challenge.
Conclusion Developable in the medium to long term (within 6 to 10 years, or after 10 years)
Justification The site could be brought forward for the 60% of the land that is supported by one of the landowners. Coal risk will require investigation and a wayleave left for the electricity lines. The access is a key issue that will require resolution.
Delivery (next 5 years) 0 Delivery (6 to 10 years) 20 Delivery (11 to 15 years) 20

16 August 2018 Page 588 of 1050



16 August 2018 Page 589 of 1050

Access to primary school no access within 1.5km (approximately 1 r	nile)
Comments 1.73km to St Mary's and St James the Less School's	
Access to secondary school access within 1.5km (approximately 1 m	ile)
Comments Immediately adjacent to All Saints	
Access to GP surgery access within 3km (1.8 miles)	
Comments 1.7km to Rawtenstall Medical Centre	
Access to a local centre or convenience shop access within 1.5km (approximately 1 mile)
Comments 910m to Tesco Haslingden	
Access to a park or play area access within 1.5km (approximately 1	L mile)
Comments Whitaker Park main entrance 665m	
Flood risk flood zone 1 or low surface water flood risk	
Comments Small amounts of 1 in 1000 year flooding. Stream on per	imeter of site is subject to Flood Risk 2.
Ecological value located in a Biological Heritage Site, Local Geodivers	sity Site or Core Area or Stepping Stone areas
Comments Woodland at east of the site is a woodland Stepping Stor	ne Habitat
Recreational value no recreational value	
Recreational value comme	
Heritage assets site does not contain or adjoin a Listed Building and	site is not within or adjoins a Conservation Area
Comments	
Landscape value low landscape impact	
Comments	
Land contamination potential contamination issues or known issues	· · · · · · · · · · · · · · · · · · ·
Comments Contamination issues in garage area-former landfill area	
Mineral sterilisation not within a Mineral Safeguarding Area or surfa	ace coal area
Comments	
Land instability if severe instability issues or entirely or partly within	
Comments May require further site investigation or a coal mining ris	
Proximity to dangerous structures not within any HSE consultation z	ones

16 August 2018 Page 590 of 1050

Comments
Bad neighbour site in residential or retail area
Comments Site adjacent to two schools
Constraints due to utilities presence of utilities infrastructure on site that can affect development
Comments UU wastewater from former Hospital goes through woodland at the east of the site
ACHIEVABILITY
Extra costs of development if some extra costs required
Comments Would be extra costs involved in dealing with any landfill issues
Market are high value market area (£190 to £210/sqm)
Comments Good market area but very close to main road
CONCLUSION
Availability summary Not available
Justification The Lancashire County Council land is not available as it forms part of the operational land for All Saints College. The privately owned part of the site is however believed to be available.
Suitability summary Not suitable
The land is well located with respect to services. There are a significant number of constraints on this site that would affect it's deliverability. These include operational land for the school and the Stepping Stone Habitat of the woodland in the East of the area. The most developable area is the garage colony but there are issues with historic landfill and the presence of trees. It is considered that though it may be possible to build a small number of houses on the Garage colony area this is likely to be below the SHLAA threshold. Coal risk is also an issue.
Viability and achievability summary Achievable in medium to long term
Justification Development would be feasible for the garage colony area but not for the rest of the site. The high value of housing in this area would mean that development should be viable. However it is not considered that enough housing would be constructed for the site to be included in the SHLAA.
Conclusion Not developable or not to be included in the SHLAA
There are a number of constraints on this site including land ownership; presence of a woodland stepping stone habitat, coal risk and landfill. This significantly constraints the amount of developable land and on this basis it is not considered appropriate to include the land in the SHLAA though a small amount of development may be appropriate in the Garage Colony area.
Delivery (next 5 years) 0 Delivery (6 to 10 years) 0 Delivery (11 to 15 years) 0

16 August 2018 Page 591 of 1050

GENERAL INFORMATION

Site Ref SHLAA16316 Most Recent Source Call for Sites 2016 (CFDS08) Site Gross Area (ha) 0.51
Site Name Belmont Farm, Haslingden Old Road, Rawtenstall
Greenfield versus Brownfield Split greenfield and brownfield Designations None
Site Location - Urban Area, Countryside or Green Belt Green Belt adjoining the urban area
Current Land Use Derelict bungalow plus grassland area with footpath
Characteristics of the site reducing the development area
Area available for development 0.51 Net Development Area (ha) 0.46 Density 30 dwellings per hectare Crown Copyright. Licence no.: 100023294
Yield calculated 13 Yield proposed by applicant Current planning permission
AVAILABILITY
Land ownership unknown ownership
Comments No entry in the Land Registry
Intentions of landowner intentions unknown or not willing to release the site
Comments Intentions unknown
Legal constraints / ownership issues no legal or ownership constraints known
Comments
SUITABILITY
Topography gradient present but can be mitigated
Comments Gradient but developable
Vehicular access access requires improvements
Comments Access adequate for one property but improvements will be required to serve a substantial number
Distance to strategic road network between 1.5km (approximately 1 mile) and 5.5km (approximately 3.5 miles)
Comments To A56 junction south of Rawtenstall
Access by public transport medium frequency bus service (hourly) or low frequency (less then hourly) bus service within 400m (0.24 miles)
Comments Hourly service on No.11 bus on Monday-Saturday daytime
Access to primary school access within 1.5km (approximately 1 mile)

16 August 2018 Page 592 of 1050

Comments St James the Less and St Mary's
Access to secondary school access within 5km (approximately 3 miles)
Comments 2.6km by road but a quicker pedestrian route via Union Road
Access to GP surgery access within 3km (1.8 miles)
Comments 1.5km to St James the Less Surgery
Access to a local centre or convenience shop access within 1.5km (approximately 1 mile)
Comments 1400m to Rawtenstall Town Centre
Access to a park or play area access within 300m (0.18 miles)
Comments Slightly less than 300m to Whitaker Park
Flood risk flood zone 1 or low surface water flood risk
Comments No identified issues but surface water run-off would require consideration
Ecological value not located in or adjacent to a Biological Heritage Site, Local Geodiversity Site or Core Area or Stepping Stone areas
Comments Not within a defined corridor
Recreational value no recreational value
Recreational value comme
Heritage assets site does not contain or adjoin a Listed Building and site is not within or adjoins a Conservation Area
Comments Nearest listed buildings are 373/375 Haslingden Old Road
Landscape value low landscape impact
Comments Within a built development area
Land contamination no known issues
Comments
Mineral sterilisation not within a Mineral Safeguarding Area or surface coal area
Comments
Land instability if no known issues and situated in a low risk development area
Comments
Proximity to dangerous structures not within any HSE consultation zones
Comments

16 August 2018 Page 593 of 1050

Dod weighbours site in residential or retail pres
Bad neighbour site in residential or retail area
Comments Residential area
Constraints due to utilities no known utilities infrastructure on site
Comments None known
ACHIEVABILITY
Extra costs of development no extra costs to what is normally required (e.g. planning conditions, affordable housing, planning obligations)
Comments Additional access costs may require consideration
Market are high value market area (£190 to £210/sqm)
Comments One of the highest value areas in the Borough
CONCLUSION
Availability summary Available in medium to long term
Justification Not currently clear because of lack of info on land ownership
Suitability summary Suitable in medium to long term
Justification If ownership issued were resolved it could be suitable in the medium term
Viability and achievability summary Achievable in medium to long term
Justification Viable but issues with availability
Conclusion Developable in the medium to long term (within 6 to 10 years, or after 10 years)
Justification Intentions of the landowners are unknown. The site could be developable in the future.
Delivery (next 5 years) 0 Delivery (6 to 10 years) 13 Delivery (11 to 15 years) 0

16 August 2018 Page 594 of 1050

GENERAL INFORMATION
Site Ref SHLAA16317 Most Recent Source SHLAA 2015 Site Gross Area (ha) 0.37
Site Name Oak Mount Garden, Rawtenstall
Greenfield versus Brownfield Greenfield Designations None
Site Location - Urban Area, Countryside or Green Belt Urban Boundary
Current Land Use Private gardens
Characteristics of the site reducing the development area Garden area that would need to reflect the context. Access road
Area available for development 0.27 Net Development Area (ha) 0.27 Density 30 dwellings per hectare Crown Copyright. Licence no.: 100023294
Yield calculated 8 Yield proposed by applicant Current planning permission
AVAILABILITY
Land ownership multiple ownership
Comments Private ownerships (2 land titles)
Intentions of landowner developer/landowner willing to deliver residential units in the short term (next 5 years)
Comments Both landowners are willing to develop the land (email received 29.11.2016)
Legal constraints / ownership issues no legal or ownership constraints known
Comments
SUITABILITY
Topography gradient present but can be mitigated
Comments Steep garden
Vehicular access access requires improvements
Comments Narrow lane
Distance to strategic road network within 1.5km (approximately 1 mile)
Comments Tesco Haslingden roundabout
Access by public transport high frequency bus service (half hourly or more frequent) within 400m (0.24 miles)
Comments Good service on 464
Access to primary school no access within 1.5km (approximately 1 mile)

16 August 2018 Page 595 of 1050

Comments St Marys School on Haslingden Old Road
Access to secondary school access within 1.5km (approximately 1 mile)
Comments All Saints
Access to GP surgery access within 3km (1.8 miles)
Comments Rawtenstall Town Centre
Access to a local centre or convenience shop access within 1.5km (approximately 1 mile)
Comments Rawtenstall Town Centre
Access to a park or play area access within 1.5km (approximately 1 mile)
Comments Within 500m of entrance to Whitaker Park
Flood risk flood zone 1 or low surface water flood risk
Comments Area at low risk of surface water flooding
Ecological value not located in or adjacent to a Biological Heritage Site, Local Geodiversity Site or Core Area or Stepping Stone areas
Comments
Recreational value no recreational value
Recreational value comme
Heritage assets site does not contain or adjoin a Listed Building and site is not within or adjoins a Conservation Area
Comments
Landscape value low landscape impact
Comments
Land contamination no known issues
Comments
Mineral sterilisation not within a Mineral Safeguarding Area or surface coal area
Comments
Land instability if no known issues and situated in a low risk development area
Comments
Proximity to dangerous structures not within any HSE consultation zones
Comments

16 August 2018 Page 596 of 1050

Bad neighbour site in residential or retail area
Comments
Constraints due to utilities no known utilities infrastructure on site
Comments
ACHIEVABILITY
Extra costs of development if some extra costs required
Comments The site is steep and the access is narrow.
Market are high value market area (£190 to £210/sqm)
Comments Good saleability
CONCLUSION
Availability summary Available now
Justification Both landowners have expressed an interest to develop their private gardens situated to the south of their properties.
Suitability summary Suitable now
The site is steep, however development has occurred in the surrounding areas with a similar gradient, therefore it does not prohibit development. Vehicular access will require improvements as it is a single narrow lane. The site is situated in proximity to a strategic road (within 1 mile) and future residents will have good access to a quality bus route (464). The local park and secondary school are accessible within walking distance while other services (primary school, GP surgery and local shop) are situated further away and be accessed by public transport. No other constraints have been identified. The site is considered suitable now for housing development but the yield may be lower depending on the type of housing proposed.
Viability and achievability summary Achievable now
Justification There are extra costs associated with the development but the site is situated in a high value market therefore the site is considered viable. The development is achievable in the short term.
Conclusion Deliverable in the next 5 years
The site is available and suitable now for housing, providing that the constraints such as the access and the gradient can be mitigated. The development is considered viable and achievable in the short term.
Delivery (next 5 years) 8 Delivery (6 to 10 years) 0 Delivery (11 to 15 years) 0

16 August 2018 Page 597 of 1050

GENERAL INFORMATION

Site Ref SHLAA16318 Most Recent Source Call for Sites 2016 (CFDS52)	Site Gross Area (ha)	1.76
Site Name Kirkhill Rise (C), Land behind Hospital site, Rawtenstall		A CONTRACTOR OF THE PARTY OF TH
Greenfield versus Brownfield Greenfield Designations None	2	0.000
Site Location - Urban Area, Countryside or Green Belt Green Belt adjoining the urban area		6 / 1850
Current Land Use Grassland with footpath		
Characteristics of the site reducing the development area Wetland and Heath Stepping Stone Ha reduced by 50% to protect part of the		nent
Area available for development 0.88 Net Development Area (ha) 0.79 Density 30 dwell	llings per hectare	Crown Copyright. Licence no.: 100023294
Yield calculated 24 Yield proposed by applicant Current planning permission		
AVAILABILITY		
Land ownership single ownership		
Comments The site is owned by a willing developer.		
Intentions of landowner developer/landowner willing to deliver residential units in the short term	m (next 5 years)	
Comments The developer has expressed an interest to develop the site in the short term (call for	r sites 2016)	
Legal constraints / ownership issues no legal or ownership constraints known		
Comments		
SUITABILITY		
Topography gradient present but can be mitigated		
Comments		
Vehicular access access requires improvements		
Comments Access of Union Road (very steep)		
Distance to strategic road network within 1.5km (approximately 1 mile)		
Comments 1.4km to A56 junction		
Access by public transport high frequency bus service (half hourly or more frequent) within 400m	(0.24 miles)	
Comments 285m to bus stop with 3 services (X40, 464 and 244)		
Access to primary school no access within 1.5km (approximately 1 mile)		

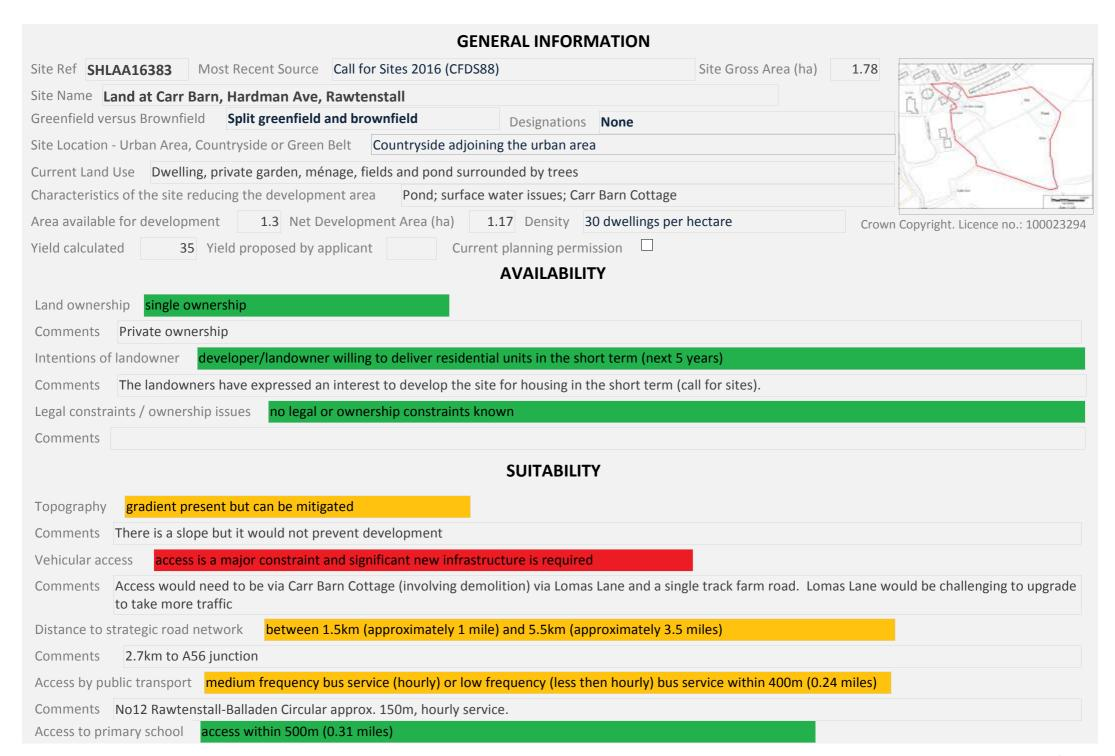
16 August 2018 Page 598 of 1050

Comments 1.8km to Broadway Primary School
Access to secondary school access within 1.5km (approximately 1 mile)
Comments 360m to All Saints Catholic Language College
Access to GP surgery access within 3km (1.8 miles)
Comments 1.8km to Rawtenstall Primary Care Trust
Access to a local centre or convenience shop access within 1.5km (approximately 1 mile)
Comments 1.5km to ASDA and 1.6km to Tesco extra
Access to a park or play area access within 1.5km (approximately 1 mile)
Comments 800m to Whitaker Park
Flood risk flood zone 1 or low surface water flood risk
Comments A very small part of the site is affected by low surface water flooding.
Ecological value located in a Biological Heritage Site, Local Geodiversity Site or Core Area or Stepping Stone areas
Comments Whole site identified as a Stepping Stone habitat for wetland and heath, The area available for development is reduced by 50% to ensure protection of part of the habitat.
Recreational value presence of Public Rights Of Way or informal use
Recreational value comme presence of public footpath on site and along the northern boundary
Heritage assets site does not contain or adjoin a Listed Building and site is not within or adjoins a Conservation Area
Comments
Landscape value medium landscape impact
Comments The site is within the Settled Valleys character type and the detailed landscape study (2015) states that the site is suitable for development with mitigation.
Land contamination no known issues
Comments
Mineral sterilisation not within a Mineral Safeguarding Area or surface coal area
Comments
Land instability if no known issues and situated in a low risk development area
Comments
Proximity to dangerous structures not within any HSE consultation zones

16 August 2018 Page 599 of 1050

Comments	
Bad neighbo	ur site in residential or retail area
Comments	
Constraints of	due to utilities presence of utilities infrastructure on site that can affect development
Comments	Sewers present on site
	ACHIEVABILITY
Extra costs of	development if some extra costs required
Comments	The site has an important ecological value that should be maintained or compensated.
Market are	high value market area (£190 to £210/sqm)
Comments	
	CONCLUSION
Availability su	ummary Available now
Justification	The site is available now as the site is owned by a developer who has expressed an interest to develop the site immediately (call for sites 2016).
Suitability su	mmary Suitable in medium to long term
Justification	The road leading to the site is steep and is not tarmaced towards the nothern nopundary of the site. The vehicular access will require some improvements and approval by Lancashire CC highway. Some local services such as the primary school and GP surgery are not accessible by walk, but can be accessed by bus. The site has a good access to public transport. The site is situated within a Stepping Stone Habitat for wetland and heath, according to the Lancashire Ecological network map, therefore the area available for development has been reduced by 50% to allow protection of part of the habitat. The public footpaths going through the site and along the northern boundary should be maintained. The site is considered suitable in the medium term provided that the constraints are adequately addressed.
Viability and	achievability summary Achievable now
	A housing development is considered viable and achievable within 5 years on this site.
Conclusion	Developable in the medium to long term (within 6 to 10 years, or after 10 years)
Justification	The site is available now and can become suitable in the medium term provided that the constraints identified can be adequately addressed. The development is considered viable and achievable in the short term. Overall, the site is developable in the medium term.
Delivery (nex	t 5 years) 0 Delivery (6 to 10 years) 24 Delivery (11 to 15 years) 0

16 August 2018 Page 600 of 1050



16 August 2018 Page 601 of 1050

Comments Balladen Community Primary School
Access to secondary school access within 5km (approximately 3 miles)
Comments 2545m to Alder Grange Community and Technology School
Access to GP surgery access within 3km (1.8 miles)
Comments 1445m to nearest GP
Access to a local centre or convenience shop access within 500m (0.31 miles)
Comments 400m to shops on Bury Road
Access to a park or play area access within 1.5km (approximately 1 mile)
Comments 1420m to nearest play area
Flood risk less than 50% in flood zone 2 or affected by medium surface water flood risk
Comments Pond area contains high flood risk land; Flooding has come through field and affected neighbouring properties on Hardman Avenue
Ecological value not located in or adjacent to a Biological Heritage Site, Local Geodiversity Site or Core Area or Stepping Stone areas
Comments
Recreational value presence of Public Rights Of Way or informal use
Recreational value comme Public Footpath 259 goes through the middle of the site
Heritage assets site contains or adjoins a Listed Building
Comments Site adjoins Carr Barn Farm
Landscape value medium landscape impact
Comments Moorland Fringe/Settled Valleys. The landscape study concluded in 2015 that a large part of the site is suitable for development with mitigation
Land contamination no known issues
Comments
Mineral sterilisation if entirely within or partly within a Mineral Safeguarding Area or surface coal area
Comments May require further site investigation
Land instability if no known issues and situated in a low risk development area
Comments
Proximity to dangerous structures not within any HSE consultation zones

16 August 2018 Page 602 of 1050

Comments
Bad neighbour site in residential or retail area
Comments
Constraints due to utilities no known utilities infrastructure on site
Comments
ACHIEVABILITY
Extra costs of development if some extra costs required
Comments Extra costs to obtain a suitable access and resolve flooding issues. Also will need design to reflect setting of listed building
Market are high value market area (£190 to £210/sqm)
Comments High value area but reduced because of proximity to Hardman Avenue Estate
CONCLUSION
Availability summary Available now
Justification Planning permission for sand ménage (X/2000/028) Inclusion in Call for sites indicates the owners willingness to develop the site
Suitability summary Suitable in medium to long term
Justification The issues with access in particular could be a significant problem preventing the site being developed, certainly on a large scale. Flood risk would also need to be fully resolved
Viability and achievability summary Achievable in medium to long term
Justification The site is in a viable area and reasonably located with respect to services. It is capable of being brought forward but subject to Highway and flooding issues
Conclusion Developable in the medium to long term (within 6 to 10 years, or after 10 years)
Justification The site is potentially developable and sustainable but access is the principal issue that requires resolution before any development can take place. Either option to obtain access is challenging.
Delivery (next 5 years) 0 Delivery (6 to 10 years) 45 Delivery (11 to 15 years) 0

16 August 2018 Page 603 of 1050

GENERAL INFORMATION

Site Ref SHLAA16394 Most Recent Source Draft Site Allocations 2015 (H26) Site Gross Area (ha) 1.66
Site Name Land between New Barn Lane and Lomas Lane, Rawtenstall Greenfield versus Brownfield Greenfield Designations None
Greenfield versus Brownfield Greenfield Designations None
Site Location - Urban Area, Countryside or Green Belt Countryside adjoining the urban area
Current Land Use Farming of deer
Characteristics of the site reducing the development area Gradients but acceptable
Area available for development 1.66 Net Development Area (ha) 1.49 Density 30 dwellings per hectare Crown Copyright. Licence no.: 100023294
Yield calculated 45 Yield proposed by applicant Current planning permission
AVAILABILITY
Land ownership multiple ownership
Comments
Intentions of landowner intentions unknown or not willing to release the site
Comments
Legal constraints / ownership issues no legal or ownership constraints known
Comments
SUITABILITY
Topography flat site or very gentle slope
Comments
Vehicular access access is a major constraint and significant new infrastructure is required
Comments Lomas Lane is a single track road that would be challenging to widen because of the constricted space available and ditches on each side
Distance to strategic road network between 1.5km (approximately 1 mile) and 5.5km (approximately 3.5 miles)
Comments 2.8km to junction with A56
Access by public transport no bus services within 400m (0.24 miles)
Comments Around 430m to nearest bus stop on hourly 12 bus route
Access to primary school access within 500m (0.31 miles)

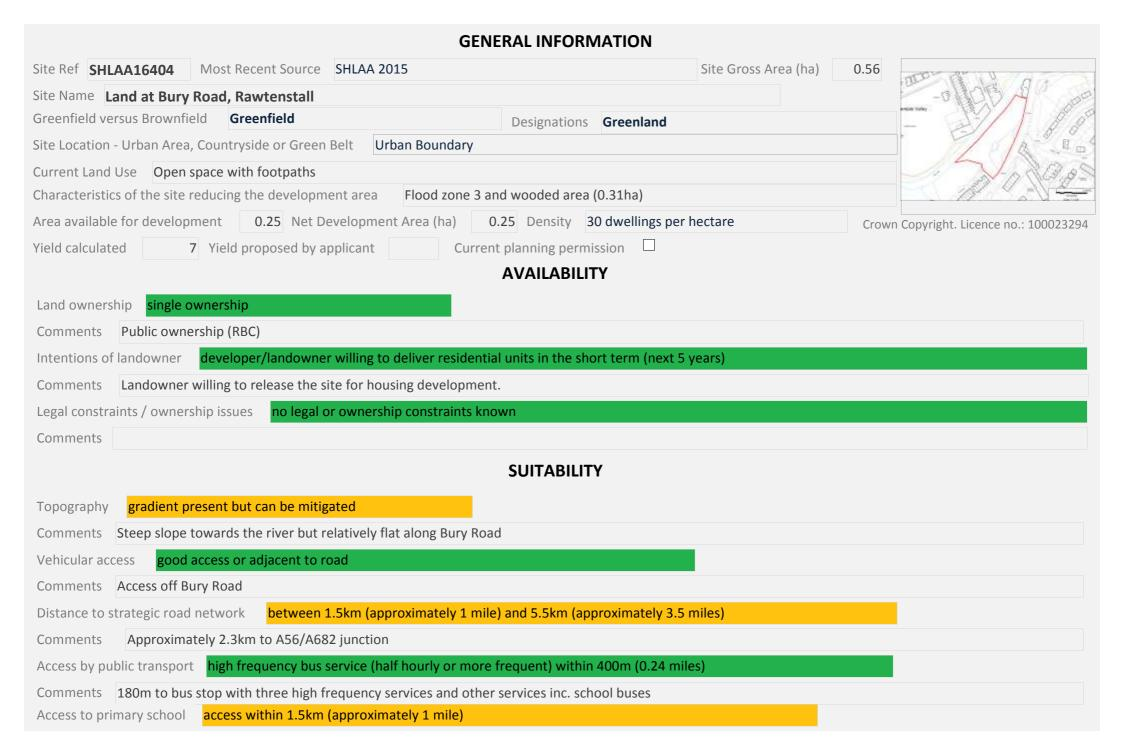
16 August 2018 Page 604 of 1050

Comments 198m to Balladen Community Primary School
Access to secondary school access within 5km (approximately 3 miles)
Comments 2430m to All Saints Catholic Language College
Access to GP surgery access within 3km (1.8 miles)
Comments 1600m to nearest GP
Access to a local centre or convenience shop access within 1.5km (approximately 1 mile)
Comments 500m to nearest parade of shops; 950km to Tesco
Access to a park or play area access within 1.5km (approximately 1 mile)
Comments 995m to nearest play area
Flood risk flood zone 1 or low surface water flood risk
Comments Flood Risk adjacent to site but not within it
Ecological value not located in or adjacent to a Biological Heritage Site, Local Geodiversity Site or Core Area or Stepping Stone areas
Comments Adjacent to site but not within it
Recreational value no recreational value
Recreational value comme
Heritage assets site does not contain or adjoin a Listed Building and site is not within or adjoins a Conservation Area
Comments
Landscape value low landscape impact
Comments Settled Valleys
Land contamination no known issues
Comments Adjacent to the site but not within it
Mineral sterilisation if entirely within or partly within a Mineral Safeguarding Area or surface coal area
Comments May require further site investigation
Land instability if no known issues and situated in a low risk development area
Comments
Proximity to dangerous structures not within any HSE consultation zones
Comments

16 August 2018 Page 605 of 1050

Bad neighbour site in residential or retail area
Comments Agricultural and related uses with residential use the other side of Lomas Lane
Constraints due to utilities no known utilities infrastructure on site
Comments
ACHIEVABILITY
Extra costs of development if significant extra costs required
Comments There would be significant extra costs to widen Lomas Lane
Market are high value market area (£190 to £210/sqm)
Comments Would be a very popular area for development
CONCLUSION
Availability summary Available in medium to long term
Justification Multiple ownership where it is not clear what the owners intentions are for the site
Suitability summary Suitable in medium to long term
The site has no significant constraints in itself but the access via Lomas Lane is a significant constraint. This would need significant improvement in order to accommodate the traffic from 45 houses which would be both costly and physically challenging.
Viability and achievability summary Achievable in medium to long term
Justification The site is in a highly viable location but would be challenging to gain access to. It is close to a school but otherwise the land is on the periphery of the urban area
Conclusion Developable in the medium to long term (within 6 to 10 years, or after 10 years)
Justification The site may be developable in the medium to long term but requires that access issues are addressed
Delivery (next 5 years) 0 Delivery (6 to 10 years) 30 Delivery (11 to 15 years) 15

16 August 2018 Page 606 of 1050



16 August 2018 Page 607 of 1050

Comments 520m to Balladen Community primary school
Access to secondary school access within 1.5km (approximately 1 mile)
Comments 1.2km to All Saints School
Access to GP surgery access within 1km (0.6 miles)
Comments 1km to Rossendale Primary Health Care
Access to a local centre or convenience shop access within 500m (0.31 miles)
Comments Within 50m to Premier convenience store and 250m to Tesco supermarket
Access to a park or play area access within 1.5km (approximately 1 mile)
Comments 370m to Cricket Ground on new hall hey Road and 465m to playing area at Fallbarn Crescent
Flood risk more than 50% in flood zone 2 or affected by medium surface water flood risk, or more than 10% in flood zone 3 or affected by high surface water flood risk
Comments More than 10% of the site is within flood zone 3 (0.12ha)
Ecological value not located in or adjacent to a Biological Heritage Site, Local Geodiversity Site or Core Area or Stepping Stone areas
Comments Wooded area (not protected by TPO)
Recreational value presence of Public Rights Of Way or informal use
Recreational value comme Footpath goes through the site
Heritage assets site does not contain or adjoin a Listed Building and site is not within or adjoins a Conservation Area
Comments Rawtenstall Town centre Conservation Area situated 80m away but not directly adjoining the site
Landscape value low landscape impact
Comments Within Industrial Age landscape character type
Land contamination potential contamination issues or known issues but capable of remediation
Comments Small area with potential land contamination
Mineral sterilisation not within a Mineral Safeguarding Area or surface coal area
Comments
Land instability if no known issues and situated in a low risk development area
Comments
Proximity to dangerous structures not within any HSE consultation zones
Comments

16 August 2018 Page 608 of 1050

Bad neighbour site in mixed-use area (employment and residential area)
Comments Public house to the north, business in activity to the west and open space and residnetial properties to the south and east
Constraints due to utilities presence of utilities infrastructure on site that can affect development
Comments Waste water infrastructure crisscrossing the site
ACHIEVABILITY
Extra costs of development if some extra costs required
Comments Flood risk mitigation. Ecological Impact Assessment / tree survey. Land contamination survey.
Market are high value market area (£190 to £210/sqm)
Comments
CONCLUSION
Availability summary Available now
Justification The site is in public ownership and is available for development.
Suitability summary Suitable now
A portion of the site (0.12ha) is within flood zone 3, so the area available for development has been reduced to exclude the flood risk zone. A flood risk assessment is still recommended priot to development. There is a strong slope gradient towards the river Irwell, however this area is not available for development as it is within the flood zone 3. The remaining part of the site slopes gently towards the river. The site has fair access to local services. There is a footpath within the site being used by the public. The informal recreation use of the site should be retained as far as possible. Approximately 50% of the site is wooded so the area available for development has been reduced to reflect this as well. There are some active businesses to the north west (on the other side of the river), however if the trees are retained it will act as an effective screen and protect the amenity of future residents. There is potential land contamination on a small area of the site, therefore a land contamination survey will be required. The site can become suitable for a housing development in the short term provided that the constraints identified are adequately addressed.
Viability and achievability summary Achievable now
Justification Extra costs have been identified (e.g. flood risk assessment, land contamination survey), however the site is situated within a high value market area, so the development is considered viable and achievable in the short term.
Conclusion Deliverable in the next 5 years
The site is in public ownership and currenlty available for development. The site can become suitable in the short term provided that the constraints identified are adequately addressed (e.g. flood risk, potential land contamination and protection of the wooded area). The development is considered viable and deliverable in the short term.
Delivery (next 5 years) 7 Delivery (6 to 10 years) 0 Delivery (11 to 15 years) 0

16 August 2018 Page 609 of 1050

GENERAL INFORMATION

Site Ref SHLAA16411 Most Recent Source Planning Officer Site Gross Area (ha)	5.95
Site Name Land to east of Bury Road and the rear of Horncliffe House, Rawtenstall	
Greenfield versus Brownfield Greenfield Designations None	
Site Location - Urban Area, Countryside or Green Belt Green Belt adjoining the urban area	
Current Land Use Grassland	
Characteristics of the site reducing the development area Woodland and wetland and heath Stepping Stone areas (3.2ha)	50,00
Area available for development 2.75 Net Development Area (ha) 2.06 Density 30 dwellinsg per hectare	Crown Copyright. Licence no.: 100023294
Yield calculated 62 Yield proposed by applicant Current planning permission	
AVAILABILITY	
Land ownership unknown ownership	
Comments	
Intentions of landowner intentions unknown or not willing to release the site	
Comments	
Legal constraints / ownership issues no legal or ownership constraints known	
Comments	
SUITABILITY	
Topography gradient present but can be mitigated	
Comments Gentle slopes	
Vehicular access access requires improvements	
Comments Potential access via the track leading to Fishrake farm or via Fishrake Lane (very narrow lane)	
Distance to strategic road network between 1.5km (approximately 1 mile) and 5.5km (approximately 3.5 miles)	
Comments 2km to M66 junction	
Access by public transport high frequency bus service (half hourly or more frequent) within 400m (0.24 miles)	
Comments 75m to bus stop with 3 services	
Access to primary school access within 1.5km (approximately 1 mile)	

16 August 2018 Page 610 of 1050

Comments 720m to Edenfield CoE primary school
Access to secondary school access within 5km (approximately 3 miles)
Comments 2.8km to Haslingden high school
Access to GP surgery no access within 3km (1.8 miles)
Comments 3.1km to Rawtenstall Primary Care Trust
Access to a local centre or convenience shop access within 1.5km (approximately 1 mile)
Comments 1.3km to Edenfield local centre
Access to a park or play area access within 1.5km (approximately 1 mile)
Comments 1.5km to playing pitch off Exchange Street
Flood risk flood zone 1 or low surface water flood risk
Comments
Ecological value located in a Biological Heritage Site, Local Geodiversity Site or Core Area or Stepping Stone areas
Comments The northern third of the site is identified as a woodland Stepping Stone Habitat and the central section of the site is identified as wetland and heath Stepping Stone Habitat. The southern section is within a grassland corridor. TPO areas on site.
Recreational value presence of Public Rights Of Way or informal use
Recreational value comme A Public Right of Way goes through the site
Heritage assets site contains or adjoins a Listed Building
Comments The site adjoins the curtilage of Horncliffe House which is a listed building (grade II)
Landscape value low landscape impact
Comments The site is within the Setlled Valley landscape character type
Land contamination no known issues
Comments
Mineral sterilisation not within a Mineral Safeguarding Area or surface coal area
Comments
Land instability if no known issues and situated in a low risk development area

16 August 2018 Page 611 of 1050

Comments
Bad neighbour site in residential or retail area
Comments Surrounded by fields, isolated residential properties and farms
Constraints due to utilities no known utilities infrastructure on site
Comments
ACHIEVABILITY
Extra costs of development if some extra costs required
Comments Vehicular access improvements, Ecological Impact Assessment, High quality design and materials
Market are high value market area (£190 to £210/sqm)
Comments
CONCLUSION
Availability summary Available in medium to long term
Justification The intentions of the landowners are unknown so the site is not currently available but can become availlable in the long term.
Suitability summary Suitable now
The areas identified as woodland, wetland and heath Stepping Stone Habitats have been excluded from the area available for development. The vehicular access to the site requires improvements. Since the site adjoins the curtilage of Horncliffe House, a high quality design and high quality materials will be sought. The southern section of the site is cosnidered suitable for a housing development in the short term.
Viability and achievability summary Achievable in medium to long term
Justification Extra costs have been identified (e.g. vehicular access improvements, high quality design and materials), however the site is within a high value amrket area, therefore the development is considered viable. The development is blikely to be achieved in the medium term.
Conclusion Developable in the medium to long term (within 6 to 10 years, or after 10 years)
Justification The site is not currenlty available but can become available in the long term The southern section of the site is cosnidered suitable for developement in the short term provided that the vehicular access is improved. The development can be achieved in the medium term. Overall, the site is developable in the long term.
Delivery (next 5 years) 0 Delivery (6 to 10 years) 0 Delivery (11 to 15 years) 62

16 August 2018 Page 612 of 1050

GENERAL INFORMATION
Site Ref SHLAA18416 Most Recent Source Officer Site Gross Area (ha) 0.2
Site Name Land adjacent to 146 Fallbarn Crescent
Greenfield versus Brownfield Split greenfield and brownfield Designations None
Site Location - Urban Area, Countryside or Green Belt Urban Boundary
Current Land Use Grassland with scattered trees and a garage colony on the southern part
Characteristics of the site reducing the development area None identified
Area available for development 0.2 Net Development Area (ha) 0.2 Density 30 dwellings per hectare Crown Copyright. Licence no.: 100023294
Yield calculated 6 Yield proposed by applicant Current planning permission
AVAILABILITY
Land ownership single ownership
Comments Public ownership (RBC)
Intentions of landowner developer/landowner willing to deliver residential units in the short term (next 5 years)
Comments
Legal constraints / ownership issues no legal or ownership constraints known
Comments
SUITABILITY
Topography gradient present but can be mitigated
Comments The site is narrow with a gardient.
Vehicular access good access or adjacent to road
Comments Access from Fallbarn Crescent
Distance to strategic road network between 1.5km (approximately 1 mile) and 5.5km (approximately 3.5 miles)
Comments 2.5km to the A56/A682 junction
Access by public transport medium frequency bus service (hourly) or low frequency (less then hourly) bus service within 400m (0.24 miles)
Comments Adjacent to a bus stop on Fallbarn Crescent providinig hourly service to Rawtenstall bus station
Access to primary school access within 500m (0.31 miles)

16 August 2018 Page 613 of 1050

Comments Within 500m to Balladen Primary School
Access to secondary school access within 5km (approximately 3 miles)
Comments 1.8km to All Saints Catholic Language School
Access to GP surgery access within 3km (1.8 miles)
Comments 1.4km to Rossendale Primary Health Care Centre
Access to a local centre or convenience shop access within 500m (0.31 miles)
Comments Within 400m to local shop on Bury Road
Access to a park or play area access within 1.5km (approximately 1 mile)
Comments Within 500m to playground off Fallbarn Crescent
Flood risk flood zone 1 or low surface water flood risk
Comments Situated within flood zone 1 however rain water is likely to run off through the site due to its topography.
Ecological value not located in or adjacent to a Biological Heritage Site, Local Geodiversity Site or Core Area or Stepping Stone areas
Comments
Recreational value presence of Public Rights Of Way or informal use
Recreational value comme Presence of a Public right of way near the garage colony and informal path going down to Fallbarn Crescent
Heritage assets site does not contain or adjoin a Listed Building and site is not within or adjoins a Conservation Area
Comments Call Farm is a listed building (grade II) situated to the south west of the site but hidden from views from the site by other development.
Landscape value low landscape impact
Comments Within the Settled Valley landscape character, surrounded by terraced and semi-detached residential dwellings.
Land contamination potential contamination issues or known issues but capable of remediation
Comments Potential land contamination
Mineral sterilisation not within a Mineral Safeguarding Area or surface coal area
Comments
Land instability if no known issues and situated in a low risk development area
Comments
Proximity to dangerous structures not within any HSE consultation zones
Comments

16 August 2018 Page 614 of 1050

Bad neighbour site in residential or retail area
Comments
Constraints due to utilities presence of utilities infrastructure on site that can affect development
Comments Mian sewer for surface water going through the site
ACHIEVABILITY
Extra costs of development if some extra costs required
Comments Land contamination survey.
Market are high value market area (£190 to £210/sqm)
Comments
CONCLUSION
Availability summary Available now
Justification The site is available now.
Suitability summary Suitable in medium to long term
The site is narrow and has a pronounced gradient. Potential land contamination has been idnetified and should be resolved prior to development. The site is informally by the local community has a footpath linking Fallbarn Crescent to Hardman Avenue. The site is considered suitable for residential development providing that a footptah is preserved and land contamintaion issues are resolved.
Viability and achievability summary Achievable now
Justification The site is within a high market value area and no significnat extra costs have been identified to deliver a resindetial development. The site is considered viable and achievable in the short term.
Conclusion Developable in the medium to long term (within 6 to 10 years, or after 10 years)
Justification The site is considered available now and is suitable for development provided that potential and contmaination is addressed and a footpath is maintained to link Hardmand Avenue to Fallbarn Crescent. The site can be developed within the medium to long term.
Delivery (next 5 years) 0 Delivery (6 to 10 years) 6 Delivery (11 to 15 years) 0

16 August 2018 Page 615 of 1050

GENERAL INFORMATION

Site Ref SHLAA18417 Most Recent Source Officer Site Gross Area (ha) 0.32
Site Name Land adjacent 101 Fallbarn Crescent
Greenfield versus Brownfield Split greenfield and brownfield Designations None
Site Location - Urban Area, Countryside or Green Belt Urban Boundary
Current Land Use Garage colony, grassland and shrubed area
Characteristics of the site reducing the development area Trees within the northern part of the site, garage colony
Area available for development 0.12 Net Development Area (ha) 0.12 Density 30 dwellings per hectare Crown Copyright. Licence no.: 1000232
Yield calculated 4 Yield proposed by applicant Current planning permission
AVAILABILITY
Land ownership single ownership
Comments Public ownership
Intentions of landowner developer/landowner willing to deliver residential units in the short term (next 5 years)
Comments
Legal constraints / ownership issues no legal or ownership constraints known
Comments
SUITABILITY
Topography gradient present but can be mitigated
Comments
Vehicular access good access or adjacent to road
Comments Potential access off Fallbarn Crescent
Distance to strategic road network between 1.5km (approximately 1 mile) and 5.5km (approximately 3.5 miles)
Comments 2.5km to the A56/A682 junction
Access by public transport medium frequency bus service (hourly) or low frequency (less then hourly) bus service within 400m (0.24 miles)
Comments Adjacent to a bus stop on Fallbarn Crescent providinig hourly service to Rawtenstall bus station
Access to primary school access within 500m (0.31 miles)

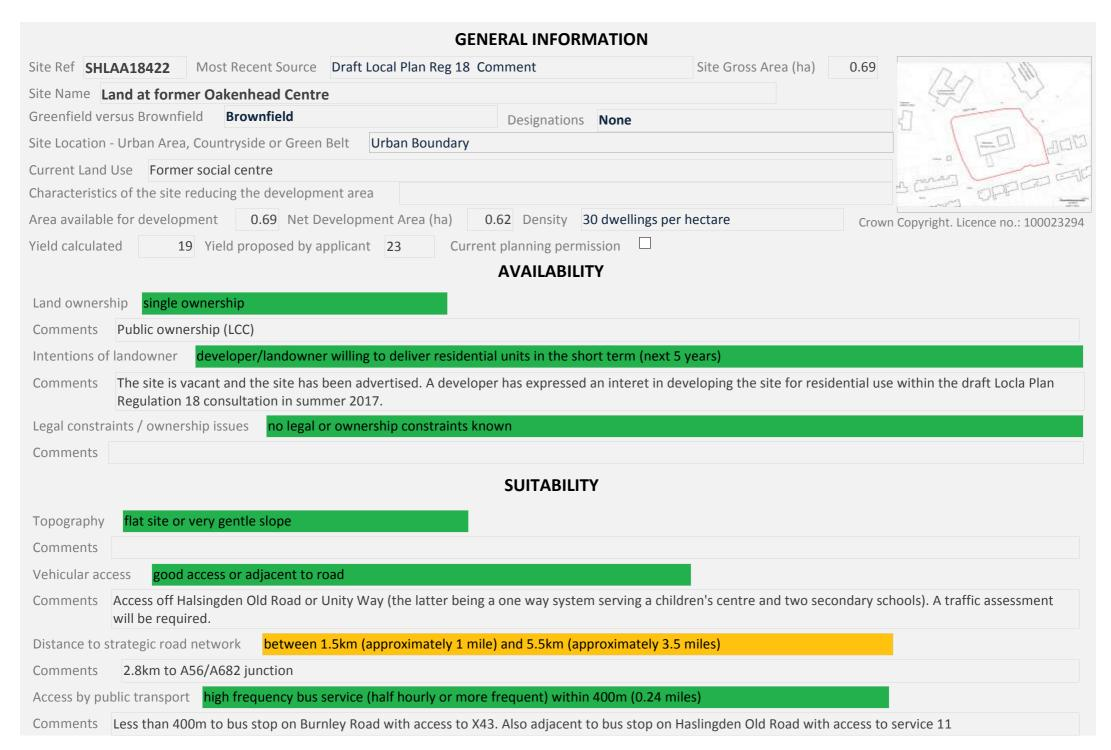
16 August 2018 Page 616 of 1050

Comments Within 500m to Balladen Primary School
Access to secondary school access within 5km (approximately 3 miles)
Comments 1.8km to All Saints Catholic Language School
Access to GP surgery access within 3km (1.8 miles)
Comments 1.4km to Rossendale Primary Health Care Centre
Access to a local centre or convenience shop access within 500m (0.31 miles)
Comments Within 400m to local shop on Bury Road
Access to a park or play area access within 1.5km (approximately 1 mile)
Comments Within 500m to playground off Fallbarn Crescent
Flood risk less than 50% in flood zone 2 or affected by medium surface water flood risk
A quarter of the site is within a low surface water flood risk area while a small portion of the site is within a medium surface water flood risk area. Further below the site there is a high risk area of surface water flooding adjoining Barlow Buildings.
Ecological value not located in or adjacent to a Biological Heritage Site, Local Geodiversity Site or Core Area or Stepping Stone areas
Comments Presence of trees not protected by TPO.
Recreational value presence of Public Rights Of Way or informal use
Recreational value comme The land is likely to be informally used as open space by the local community.
Heritage assets site does not contain or adjoin a Listed Building and site is not within or adjoins a Conservation Area
Comments Carr Farm heriatge is situated off Hardman Avenue, however development on the site is unlikely to affect its settings as it is screen by various properties and situated on lower grounds.
Landscape value low landscape impact
Comments The site is situated within the urban area (suburban alndscape character type) and is surrounded by residential properties.
Land contamination no known issues
Comments
Mineral sterilisation not within a Mineral Safeguarding Area or surface coal area
Comments
Land instability if no known issues and situated in a low risk development area
Comments

16 August 2018 Page 617 of 1050

Proximity to	dangerous structures not within any HSE consultation zones
Comments	
Bad neighbou	site in residential or retail area
Comments	
Constraints d	ue to utilities presence of utilities infrastructure on site that can affect development
Comments	Surface water sewers present through the site
	ACHIEVABILITY
Extra costs of	development if some extra costs required
	ayout likely to be affected by the presence of underground utilities structure. Surface water flood risk mitigation especially regarding reducing impact on roperties situated on lowwer grounds.
Market are	nigh value market area (£190 to £210/sqm)
Comments	
	CONCLUSION
Availability su	mmary Available now
Justification	The site is abailabel now.
Suitability sun	nmary Suitable in medium to long term
	The site is quite narrow in its northern section and has several trees not protecte dby TPO. Only the southern part of the site off Fallbarn Crescent appears to be suitable with the exclusion of the garage colony as it is not known whether they are currently vacant or in use. The area available for development is too small to enable the delivery of 5 or more dwellings.
Viability and a	chievability summary Achievable in medium to long term
	There will be costs involved with the mitigation of surface water flood risk especially regarding properties situated on lower grounds. The presence of underground utilities structure will limit the layout of potential development.
Conclusion	Not developable or not to be included in the SHLAA
Justification	The area available for development is too small to enable the delivery of 5 or more dwellings, therefore the site should not be included in the SHLAA.
Delivery (next	5 years) 0 Delivery (6 to 10 years) 0 Delivery (11 to 15 years) 0

16 August 2018 Page 618 of 1050



16 August 2018 Page 619 of 1050

Access to primary school access within 500m (0.31 miles)
Comments Adjoins St James-the-Less and St Mary's Primary Schools
Access to secondary school access within 1.5km (approximately 1 mile)
Comments Within 800m to Alder Grange via footpath
Access to GP surgery access within 1km (0.6 miles)
Comments 700m to St James Medical Centre and 1.1km to health Centre
Access to a local centre or convenience shop access within 500m (0.31 miles)
Comments 250m to Rawtenstall Town Centre and 500m to Asda superstore
Access to a park or play area access within 1.5km (approximately 1 mile)
Comments 500m to Whitaker Park
Flood risk more than 50% in flood zone 2 or affected by medium surface water flood risk, or more than 10% in flood zone 3 or a
Comments More than 10% of the site within a high surface water flood risk area.
Ecological value not located in or adjacent to a Biological Heritage Site, Local Geodiversity Site or Core Area or Stepping Stone ar
Comments Presence of trees and grass verge on site.
Recreational value no recreational value
Recreational value comme Public Right Of Way present on Unity Way to the west of the site
Heritage assets site does not contain or adjoin a Listed Building and site is not within or adjoins a Conservation Area
Comments
Landscape value low landscape impact
Comments Within Industrial Age landscape character type. The site has previsouly been developed as a resource centre.
Land contamination no known issues
Comments
Mineral sterilisation not within a Mineral Safeguarding Area or surface coal area
Comments
Land instability if no known issues and situated in a low risk development area
Comments
Proximity to dangerous structures not within any HSE consultation zones

16 August 2018 Page 620 of 1050

Comments
Bad neighbour site in mixed-use area (employment and residential area)
Comments Residential and educational.
Constraints due to utilities no known utilities infrastructure on site
Comments
ACHIEVABILITY
Extra costs of development if some extra costs required
Comments Demolition costs. Traffic assessment due to the presence of two primary schools adjoining the site.
Market are high value market area (£190 to £210/sqm)
Comments
CONCLUSION
Availability summary Available now
Justification The landowner has been advertising the site and a developer has expressed an interest to deliver houses on site.
Suitability summary Suitable now
Justification The site is a brownfield site sitauted within the urban area. There is access via Halsingden Old Road and Unity Way. Since Unity Way is congested during the school times a traffic assessment would be required to assess the impact of the development on traffic and highway safety. The site is at high risk of surface water flooding, therefore appropriate mitigation should be proposed. Overall, the site is considered suitable for residential use.
Viability and achievability summary Achievable now
Justification Demolition costs will be involved but since the site is within a high value market area, the development is considered viable. The developer expressed an intention to submit a planning application in the short term, therefore the site is likely to be achievable in the short term.
Conclusion Deliverable in the next 5 years
The landowner has been advertising the site and a developer has expressed an interest to deliver houses on site. The site is a brownfield site sitauted within the urban area. There is access via Haslingden Old Road and Unity Way. Since Unity Way is congested during the school times a traffic assessment would be required to assess the impact of the development on traffic and highway safety. The site is at high risk of surface water flooding, therefore appropriate mitigation should be proposed. Overall, the site is considered suitable for residential use. Demolition costs will be involved but since the site is within a high value market area, the development is considered viable. The developer expressed an intention to submit a planning application in the short term, therefore the site is likely to be achievable in the short term.

16 August 2018 Page 621 of 1050

GENERAL INFORMATION

Site Ref SHLAA18426 Most Recent Source Planning Application	Site Gross Area (ha)	0.14
Site Name The Heritage Arcade and no. 23 to 27 Bacup Road		7 4 00 4
Greenfield versus Brownfield Brownfield Designations None		ingrine make
Site Location - Urban Area, Countryside or Green Belt		7,171
Current Land Use Vacant building previously used as a cinema		27/
Characteristics of the site reducing the development area		7.
Area available for development 0.14 Net Development Area (ha) 0.14 Density 50 dwellings pe	r hectare	Crown Copyright. Licence no.: 100023294
Yield calculated 7 Yield proposed by applicant 40 Current planning permission		
AVAILABILITY		
Land ownership single ownership		
Comments Private ownership		
Intentions of landowner developer/landowner willing to deliver residential units in the short term (next short)	5 years)	
Comments Planning application submitted in 2016 for a change of use to retail and hot food takeaway su to develop the site for residential use.	ubsequently withdrawn. Th	ne landowner has expressed an interest
Legal constraints / ownership issues no legal or ownership constraints known		
Comments		
SUITABILITY		
Topography flat site or very gentle slope		
Comments		
Vehicular access good access or adjacent to road		
Comments Access off bacup Road		
Distance to strategic road network between 1.5km (approximately 1 mile) and 5.5km (approximately 3.5km)	E milos)	
	o iiiiles)	
Comments 2.1km to A56 / A682 junction	11)	
Access by public transport high frequency bus service (half hourly or more frequent) within 400m (0.24 m	illes)	
Comments Adjoining current bus station and in close proximity to planned bus station		
Access to primary school access within 1.5km (approximately 1 mile)		

16 August 2018 Page 622 of 1050

Comments 1km to St James The Less and St Mary's Primary Schools
Access to secondary school access within 1.5km (approximately 1 mile)
Comments Within 1km via footpaths
Access to GP surgery access within 1km (0.6 miles)
Comments Within 400m to Rawtenstall Primary Care Centre
Access to a local centre or convenience shop access within 500m (0.31 miles)
Comments Within Rawtenstall Town Centre
Access to a park or play area access within 300m (0.18 miles)
Comments Within 300m to cricket ground and playing field
Flood risk less than 50% in flood zone 2 or affected by medium surface water flood risk
Comments Whole site within flood zone 2 and small part of the site (less than 10%) within flood zone 3.
Ecological value not located in or adjacent to a Biological Heritage Site, Local Geodiversity Site or Core Area or Stepping Stone areas
Comments
Recreational value no recreational value
Recreational value comme Former cinema, restaurant and night club now vacant.
Heritage assets site within or adjoins a Conservation Area
The building is recognised as a building of high quality within the Conservation Area appraisal. Not a listed building but candidate to Local Listing and considered 'None Designated Heritage Asset'. Loss would constitute severe harm.
Landscape value medium landscape impact
Comments Within Industrial Age landscape character type. Previously developed site within the urban area. However, key site within the townscape.
Land contamination no known issues
Comments
Mineral sterilisation not within a Mineral Safeguarding Area or surface coal area
Comments
Land instability if no known issues and situated in a low risk development area
Comments
Proximity to dangerous structures not within any HSE consultation zones

16 August 2018 Page 623 of 1050

Comments	
Bad neighbo	ur site in mixed-use area (employment and residential area)
Comments	Site within retail area with restaurants and in proximity to a new mixed-use development.
Constraints of	due to utilities no known utilities infrastructure on site
Comments	
	ACHIEVABILITY
Extra costs of	development if some extra costs required
Comments	Conversion of the buidlings ro residential. Demolition is not considered acceptable unless a viability assessment evidenced a lack of viability.
Market are	medium value market area (£170/sqm)
Comments	
	CONCLUSION
Availability su	ummary Available now
Justification	The landowner has expressed an interest to re-develop the site for residential use. The site is currently vacant and considered available now.
Suitability sui	mmary Suitable now
Justification	The site is situated within Rawtenstall Town centre and is in close proximity to a range of services including a bus station. The site is however within flood risk zone 2 and adequate mitigation will need to be provided to protect the safety of future residents. The buildings are within the Rawtenstall Conservation Area and the Heritage Arcade is a non designated Heritage Asset playing an important role within the townscape. The demolition of the building would constitute severe harm and a conversion into apartments would be preferred. Subject to flood risk mitigation approved by the Environment Agency and Lancashire Council and a focus on the reconversion of the buildings, the site is considered suitable for residential use in the short term.
Viability and	achievability summary Achievable now
Justification	The site is situated in a medium market area. The conversion of the buildings into residential use is preferred, unless a viability assessment demonstrates that this would not be viable. The site is considered to be achievable within the short term.
Conclusion	Deliverable in the next 5 years
Justification	The properties are currently vacant and the landowner has expressed an interest to develop the site for residential use. The site is cosnidered suitable for residential use subject to flood risk mitigation approved by the Environemnt Agency and Lancashire County Council. The conversion of the Heritage Arcade into apartments is the preferred option due to the importance of the building in terms of heritage and its location within Rawtenstall Town Centre Conservation Area.
Delivery (nex	t 5 years) 7 Delivery (6 to 10 years) 0 Delivery (11 to 15 years) 0

16 August 2018 Page 624 of 1050

GENERAL INFORMATION
Site Ref SHLAA18427 Most Recent Source Officer Site Gross Area (ha) 1.5
Site Name New Hall Hey Cricket Ground
Greenfield versus Brownfield Greenfield Designations Greenland and Recreation Area
Site Location - Urban Area, Countryside or Green Belt Urban Boundary
Current Land Use Cricket Ground
Characteristics of the site reducing the development area Flood zone 2 (1.3ha)
Area available for development 1.5 Net Development Area (ha) 1.35 Density 30 dwellings per hectare Crown Copyright. Licence no.: 1000232
Yield calculated 40 Yield proposed by applicant Current planning permission
AVAILABILITY
Land ownership single ownership
Comments Public ownership
Intentions of landowner landowner willing to sell the site or to deliver residential units in the medium to long term
Comments
Legal constraints / ownership issues no legal or ownership constraints known
Comments
SUITABILITY
Topography flat site or very gentle slope
Comments Flat site
Vehicular access good access or adjacent to road
Comments Access from New Hall Hey Road or Holme Bank
Distance to strategic road network between 1.5km (approximately 1 mile) and 5.5km (approximately 3.5 miles)
Comments 1.6km to A682/A56 merging
Access by public transport high frequency bus service (half hourly or more frequent) within 400m (0.24 miles)
Comments 320m to bus stop with high frequency services such as 481, 483
Access to primary school access within 1.5km (approximately 1 mile)

16 August 2018 Page 625 of 1050

Comments	880m to Balladen Community Primary School and 1km to St James The Less Roman Catholic Primary School and St Mary's CoE Primary School
Access to see	condary school access within 1.5km (approximately 1 mile)
Comments	1.5km to All Saints Catholic Language College
Access to GP	surgery access within 1km (0.6 miles)
Comments	1km to Ilex View Medical Practice
Access to a l	ocal centre or convenience shop access within 500m (0.31 miles)
Comments	350m to local shop on Bury Road
Access to a p	park or play area access within 1.5km (approximately 1 mile)
Comments	700m to play area off Fallbarn Crescent
Flood risk	more than 50% in flood zone 2 or affected by medium surface water flood risk, or more than 10% in flood zone 3 or affected by high surface water flood risk
Comments	Three quarters of the site is within flood zone 2. Flooding took place in 2015. The river Irwell is situated to the south of the site.
Ecological va	not located in or adjacent to a Biological Heritage Site, Local Geodiversity Site or Core Area or Stepping Stone areas
Comments	
Recreational	value site within or contains park, play area or playing pitch currently in use
Recreational	value comme Cricket Ground
Heritage ass	ets site does not contain or adjoin a Listed Building and site is not within or adjoins a Conservation Area
Comments	Hardman Mill situated in the vicinity of the site
Landscape va	alue low landscape impact
Comments	The site is within the industrial age landscape character type
Land contam	nination no known issues
Comments	
Mineral ster	not within a Mineral Safeguarding Area or surface coal area
Comments	
Land instabil	ity if no known issues and situated in a low risk development area
Comments	
Proximity to	dangerous structures not within any HSE consultation zones
Comments	

16 August 2018 Page 626 of 1050

Bad neighbour site in mixed-use area (employment and residential area)
Comments Employment site to the west, residential properties to the north and east, nursery to the east and river Irwell to the south
Constraints due to utilities no known utilities infrastructure on site
Comments
ACHIEVABILITY
Extra costs of development if some extra costs required
Comments Flood risk mitigation , new cricket ground within the locality of similar or higher quality
Market are high value market area (£190 to £210/sqm)
Comments
CONCLUSION
Availability summary Available in medium to long term
Justification The site is available in the medium to long term.
Suitability summary Suitable in medium to long term
The site is used as a cricket ground and is within flood zone 2. Another cricket ground of similar or higher quality should be provided within the locality before the site could be developed for another use. Also, due to the high risk of flooding and pevious flooding events (December 2015) important mitigation will be required. It is important that the mitigation of flood risk for the site does not increase flood risk further down stream. The site currently acts as water storage in case of flooding and reduces flood risk down stream. An exceptional test would be required for the site at the planning application stage.
Viability and achievability summary Achievable in medium to long term
Justification The site is in a high value market area and although costs would be required to provide a new cricket ground within the locality and to mitigate flood risk at the site and further down stream, a residnetial development is considered viable.
Conclusion Developable in the medium to long term (within 6 to 10 years, or after 10 years)
The site is used as a cricket ground and therefore a new cricket ground should be provided prior to development. The site is largely within a flood zone 2 and flooding events occurred on site and near the site in 2015. Adequate flood risk mitigation should be provided at the site without increasing the flood risk further down the stream and the site should go through an exceptional test at the application stage. The site might be more suited for employment use.
Delivery (next 5 years) 0 Delivery (6 to 10 years) 0 Delivery (11 to 15 years) 40

16 August 2018 Page 627 of 1050



16 August 2018 Page 628 of 1050

WARD Eden

16 August 2018 Page 629 of 1050

GENERAL INFORMATION

Site Ref SHI	LAA16255 Mo	st Recent Source	Officer suggestion			Site Gross Area (ha)	2.6	
Site Name	Land to the west	of Moorlands Vie	ew, Edenfield					
Greenfield ve	ersus Brownfield	Greenfield		Designation	ns None			55 mg
Site Location	ı - Urban Area, Cou	ntryside or Green	Belt Green Belt adjo	ining the urban are	ea			The same of the sa
Current Land	d Use Grassland,	wooded area and p	orivate garden					
Characteristi	ics of the site reduc	cing the developme	75% of the	site is available no	ow (1.95 ha). Gra	ssland Stepping Stone Ha	bitat (0.27	2000
Area availabl	le for development	1.68 Net De	velopment Area (ha)	1.51 Density	30 dwellings pe	er hectare	Crown	Copyright. Licence no.: 10002329
Yield calculat	ted 45 Yi	eld proposed by ap	oplicant Cu	rrent planning per	rmission			
				AVAILABI	LITY			
Land owners	ship multiple owi	nership						
Comments	Private ownershi	ips						
Intentions o	of landowner dev	· veloper/landowner	willing to deliver resid	ential units in the s	short term (next	5 years)		
Comments						intentions of the remainir	ng landown	ers are unknown.
Legal constr	raints / ownership i	ssues no legal o	r ownership constraints	s known	<u> </u>			
Comments	,		· · · · · · · · · · · · · · · · · · ·					
				SUITABIL	.ITY			
Topography	flat site or very	gentle slope						
Comments								
Vehicular ac	ccess access req	uires improvemen	ts					
Comments	Potential access of	off Moorland View	subject to ransom strip	o. Access via Crow	Wood Road is po	oor as it is a single lane.		
Distance to	strategic road netw	vork between 1	.5km (approximately 1	mile) and 5.5km (a	approximately 3.	5 miles)		
Comments	1.9km / 1.1 mile	e to M66 junction						
Access by pu	ublic transport hig	gh frequency bus s	ervice (half hourly or m	ore frequent) with	hin 400m (0.24 m	niles)		
Comments	·	on Market Street w the majority of the	·	es (482 and 483) a	nd a twice daily s	service (273). 179m to bus	s stop on Bl	ackburn Rd with half hourly

16 August 2018 Page 630 of 1050

Access to primary school access within 500m (0.31 miles)
Comments 400m to Edenfield Church of England School
Access to secondary school access within 5km (approximately 3 miles)
Comments 1710m to Haslingden High School Specialist Arts College
Access to GP surgery no access within 3km (1.8 miles)
Comments 3670m to nearest GP
Access to a local centre or convenience shop access within 1.5km (approximately 1 mile)
Comments 1.2km / 0.7miles to Edenfield local centre
Access to a park or play area access within 300m (0.18 miles)
Comments 282m to nearest play area
Flood risk flood zone 1 or low surface water flood risk
Comments Less than 10% of the site at low risk of surface water flooding
Ecological value located in a Biological Heritage Site, Local Geodiversity Site or Core Area or Stepping Stone areas
Comments Less than 10% of the site is within a Grassland Stepping Stone Habitat along the north west boundary.
Recreational value presence of Public Rights Of Way or informal use
Recreational value comme Public right of way along Crow Wood Road and going through the site within the southern section
Heritage assets site does not contain or adjoin a Listed Building and site is not within or adjoins a Conservation Area
Comments No listed building is adjoining the site, however Elton Bank and Horncliffe are situated within 500m, on the other side of Market Street.
Landscape value low landscape impact
Comments
Land contamination no known issues
Comments
Mineral sterilisation not within a Mineral Safeguarding Area or surface coal area
Comments
Land instability if no known issues and situated in a low risk development area
Comments
Proximity to dangerous structures not within any HSE consultation zones

16 August 2018 Page 631 of 1050

Comments		
Bad neighbo	site in residential or retail area	
Comments	Residential area, grassland and A56	
Constraints	due to utilities no known utilities infrastructure on site	
Comments		

ACHIEVABILITY

Extra costs of development if some extra costs required

Comments Access improvements. Ecological and heritage impact assessment.

Market are high value market area (£190 to £210/sqm)

Comments

CONCLUSION

Availability summary Available now

Justification 75% of the site is within the ownership of willing landowners and is available now.

Suitability summary Suitable in medium to long term

The site is relatively flat and situated 1.1 miles from a strategic road network. The vehicular access is either via Crow Wood Road which is a narrow single track or via Moorlands View but subject to a ransom strip (different ownership). The site is situated within 100m from a bus stop with access to two hourly bus services. The primary school is accessible by walking, while the secondary school, GP surgery and local centre are situated further away but are accessible by bus transport. About 10% of the site is within a Grassland Stepping Stone Habitat identified on the Lancashire Ecological Network map and has been excluded from the area available for development. Although, no listed building is adjoining the site, Elton Bank and Horncliffe are situated in the vicinity (on the other side of Market Street). An heritage impact assessment may be appropriate, especially regarding the view from Horncliffe House to the site. Overall, the site is considered suitable in the future, provided that the vehicular access is improved and approved by LCC highways. Also the development should protect the grassland stepping stone habitat as well as the settings of Horncliffe House and Elton Bank properties.

Viability and achievability summary Achievable in medium to long term

Justification Some extra costs are involved with the development, however the site is within a high value market area, therefore the development is considered viable. No developer has come forward to build on the site, so the achievability is likely to be a medium to long term prospect.

Conclusion Developable in the medium to long term (within 6 to 10 years, or after 10 years)

Justification 75% of the site is available now, however the site is currently suitable but can become suitable provided that the vehicular access is improved and subsequently approved by LCC highways. Also the development should protect or have no negative impacts on the grassland stepping stone habitat as well as the settings of Horncliffe House and Elton Bank listed properties.

16 August 2018 Page 632 of 1050

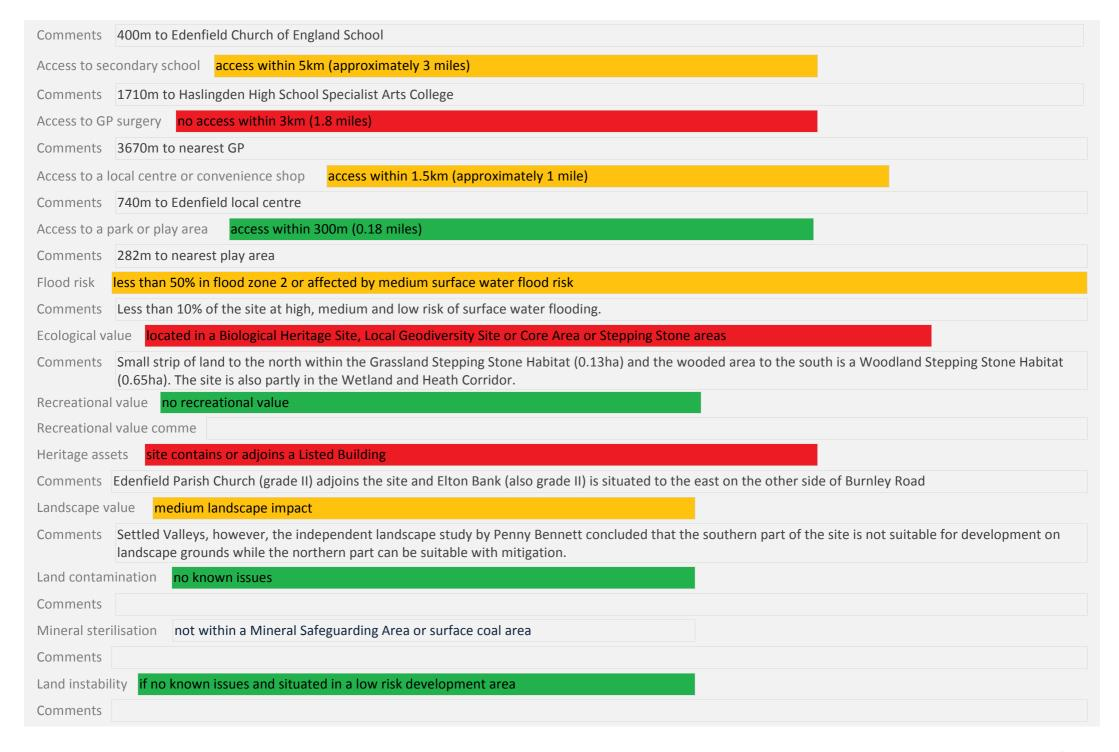
Delivery (next 5 years) 0 Delivery (6 to 10 years) 45 Delivery (11 to 15 years) 0

16 August 2018 Page 633 of 1050

GENERAL INFORMATION

Site Ref SHLAA16256 Most Recent Source Call for Sites 2016	Site Gross Area (ha) 3.69
Site Name Land between Blackburn Road and A56, Edenfield	
Greenfield versus Brownfield Greenfield Designations	None
Site Location - Urban Area, Countryside or Green Belt Green Belt adjoining the urban area	a de la companya de l
Current Land Use Woodland and fields	of learn
Characteristics of the site reducing the development area Wooded and Grassland Steppin risk of surface water flooding (ing Stone Habitats (0.78 ha). Small areas at high (0.12 ha)
Area available for development 2.79 Net Development Area (ha) 2.09 Density	30 dwellings per hectare Crown Copyright. Licence no.: 10002329
Yield calculated 63 Yield proposed by applicant Current planning perm	nission \square
AVAILABILI	ITY
Land ownership single ownership	
Comments Private ownership	
Intentions of landowner developer/landowner willing to deliver residential units in the sh	nort term (next 5 years)
Comments The landowner is willing to release the site for development in the short term	n. Call for sites received in 2016.
Legal constraints / ownership issues no legal or ownership constraints known	
Comments	
SUITABILIT	тү
Topography flat site or very gentle slope	
Comments	
Vehicular access good access or adjacent to road	
Comments Potential access off Blackburn Road	
Distance to strategic road network between 1.5km (approximately 1 mile) and 5.5km (approximately 1 mile)	pproximately 3.5 miles)
Comments 1.5km / 0.9 miles to M66 junction	
Access by public transport high frequency bus service (half hourly or more frequent) within	in 400m (0.24 miles)
Comments The site adjoins a bus stop with an half-hourly bus service (X43)	
Access to primary school access within 500m (0.31 miles)	

16 August 2018 Page 634 of 1050



16 August 2018 Page 635 of 1050

Proximity to dangerous structures not within any HSE consultation zones		
Comments		
Bad neighbour site in residential or retail area		
Comments Residential area, A56, grassland and church		
Constraints due to utilities presence of utilities infrastructure on site that can affect development		
Comments Waste water infrastructure within the northern section of the site		

ACHIEVABILITY

Extra costs of development if some extra costs required

Comments Flood risk assessment (site over 1ha and presence of surface water flood risk), ecological impact assessment, heritage impact assessment, landscape impact assessment

Market are high value market area (£190 to £210/sqm)

Comments

CONCLUSION

Availability summary Available now

Justification The site is owned by a willing landowner. A call for sites form was received from the developer representing the landowner.

Suitability summary Suitable in medium to long term

Conclusion

The site is relatively flat and is accessible from Blackburn Road. The site is within 10 mins drive from a strategic road and has a good access to bus services. The primary school is close and the settlement centre and play area are less than 1km distant. The secondary school and GP surgery are situated further away and are accessible by bus. A small part of the site is at high and medium risk of surface water flooding and the site is also over 1ha, therefore a flood risk assessment is recommended. The woodland area to the south has an important ecological value as well as the grassland verge to north-west. These areas have been excluded from the area available for development. The site adjoins Edenfield Church curtilage, so an heritage impact assessment is required to ensure that the setting of the listed building is not negatively affected. The land is within the settled valley landscape character type, however the independent landscape study concluded that the southern part of the site is not suitable for development on landscape grounds, while the northern part can be developed with mitigations. Overall, the site can become suitable in the short to medium term provided that the constraints identified are adequately addressed.

Viability and achievability summary Achievable in medium to long term

Developable in the medium to long term (within 6 to 10 years, or after 10 years)

Justification Extra costs have been identified in relation with the development of the site, however the site is within a high value market and therefore the development is considered viable. A developer has expressed an interest in developing the site, therefore the site can be delivered in the medium term.

Justification The land is available now. The site can also become suitable in the short to medium term provided that the constraints identified above are adequately

16 August 2018 Page 636 of 1050

addressed. The development is considered viable and achievable in the medium term.

Delivery (next 5 years) 0 Delivery (6 to 10 years) 60 Delivery (11 to 15 years) 3

16 August 2018 Page 637 of 1050

GENERAL INFORMATION

Site Ref SHLAA16258 Most Recent Source Call for sites 2016 (CFDS72) Site Gross Area (ha) 1.06
Site Name Burnley Road Site, Edenfield
Greenfield versus Brownfield Greenfield Designations None
Site Location - Urban Area, Countryside or Green Belt Green Belt adjoining the urban area
Current Land Use Grassland
Characteristics of the site reducing the development area Area at high risk of surface water flooding (0.13ha)
Area available for development 0.93 Net Development Area (ha) 0.83 Density 30 dwellings per hectare Crown Copyright. Licence no.: 100023294
Yield calculated 25 Yield proposed by applicant Current planning permission
AVAILABILITY
Land ownership single ownership
Comments Private ownership (owned by developer)
Intentions of landowner developer/landowner willing to deliver residential units in the short term (next 5 years)
Comments The site is owned by a developer willing to deliver market and affordable houses (call for sites 2016).
Legal constraints / ownership issues no legal or ownership constraints known
Comments
SUITABILITY
Topography flat site or very gentle slope
Comments
Vehicular access good access or adjacent to road
Comments Site is accessible from Burnley Road
Distance to strategic road network within 1.5km (approximately 1 mile)
Comments 1.4km to M66 junction
Access by public transport high frequency bus service (half hourly or more frequent) within 400m (0.24 miles)
Comments 250m to bus stop with 3 services and 96m to bus stop for the X43 service.
Access to primary school access within 500m (0.31 miles)

16 August 2018 Page 638 of 1050

Comments 200m to Edenfield Church of England School
Access to secondary school access within 5km (approximately 3 miles)
Comments 2130m to Haslingden High Specialist Arts College
Access to GP surgery no access within 3km (1.8 miles)
Comments 3685m to nearest GP
Access to a local centre or convenience shop access within 1.5km (approximately 1 mile)
Comments 670m to Edenfield local centre
Access to a park or play area access within 1.5km (approximately 1 mile)
Comments 1115m to nearest play area
Flood risk more than 50% in flood zone 2 or affected by medium surface water flood risk, or more than 10% in flood zone 3 or affected by high surface water flood risk
Comments More than 10% of the site at high risk of surface water flooding
Ecological value not located in or adjacent to a Biological Heritage Site, Local Geodiversity Site or Core Area or Stepping Stone areas
Comments
Recreational value no recreational value
Recreational value comme
Heritage assets site does not contain or adjoin a Listed Building and site is not within or adjoins a Conservation Area
Comments Elton Bank 25m to the north and Edenfield Parish Church 80m to the south west
Landscape value high landscape impact
The site is within the settled valleys character type, however the independent landscape study by Penny Bennett concluded that the site is not suitable for development on landscape grounds.
Land contamination no known issues
Comments
Mineral sterilisation not within a Mineral Safeguarding Area or surface coal area
Comments
Land instability if no known issues and situated in a low risk development area
Comments
Proximity to dangerous structures not within any HSE consultation zones

16 August 2018 Page 639 of 1050

Comments	
Bad neighbo	ur site in residential or retail area
Comments	
Constraints	due to utilities no known utilities infrastructure on site
Comments	
	ACHIEVABILITY
Extra costs of	f development if some extra costs required
Comments	Flood risk assessment, heritage impact assessment (the site does not adjoin a listed building but is situated within 25m), landscape impact assessment
Market are	high value market area (£190 to £210/sqm)
Comments	
	CONCLUSION
Availability su	ummary Available now
Justification	The site is owned by a developer as stated on a call for sites form received in 2016. The developer is willing to develop the site for residential use.
Suitability su	mmary Suitable in medium to long term
Justification	The site is relatively flat and accessible from Burnley Road East. It is situated within 10 mins drive from a strategic road and has good access to bus services. The primary school is accessible within walking distances with the local centre within 1km. However, the secondary school, GP surgery and play area are situated further away. More than 10% of the site is at high risk of surface water flooding, therefore a flood risk assessment is recommended. The site does not adjoin the curtilage of a listed building, however, Elton Bank (grade II) is situated within 25m to the north. Therefore an heritage impact assessment will be required. The site is within the Settled Valleys landscape character type but an independent landscape study concluded in 2015 that the site is not suitable for development on landscape grounds. The site is not considered suitable now, but can become suitable in the medium to long term if the constraints identified above, especially regarding the impact on the landscape, are adequately addressed.
Viability and	achievability summary Achievable in medium to long term
Justification	Extra costs have been identified in relation to the development of the site. However, the site is in a high value market area, so the development is considered viable. A developer owns the site is considered achievable in the short to medium term.
Conclusion	Developable in the medium to long term (within 6 to 10 years, or after 10 years)
Justification	The site is available now for residential development. It is not currently suitable but can become suitable provided that the constraints identified (e.g. surface water flood risk, impact on the heritage and landscape values) are adequately addressed. The development is considered viable and deliverable in the short to medium term.
Delivery (nex	t 5 years) 0 Delivery (6 to 10 years) 25 Delivery (11 to 15 years) 0

16 August 2018 Page 640 of 1050

16 August 2018 Page 641 of 1050

GENERAL INFORMATION

Site Ref SHLAA16259 Most Recent Source SHLAA 2015	Site Gross Area (ha) 0.31
Site Name Land East of Market Street, Edenfield	
Greenfield versus Brownfield Brownfield Designations None	
Site Location - Urban Area, Countryside or Green Belt Green Belt adjoining the urban area	Pack Horse 12:
Current Land Use Storage yard	0 540 70 12
Characteristics of the site reducing the development area None	Business Co. S.
Area available for development	lings per hectare Crown Copyright. Licence no.: 10002329
Yield calculated 9 Yield proposed by applicant 40 Current planning permission	
AVAILABILITY	
Land ownership single ownership	
Comments Private ownership	
Intentions of landowner developer/landowner willing to deliver residential units in the short term	n (next 5 years)
Comments The landowner expressed an interest to develop the site for residential use during the	e call for sites (2008)
Legal constraints / ownership issues no legal or ownership constraints known	
Comments	
SUITABILITY	
Topography flat site or very gentle slope	
Comments	
Vehicular access access requires improvements	
Comments Packhorse Farm Barn has been granted permission for a change of use from sale of ani east can be subject to ransom strip.	imal feeds to a garage with access off Market Street. Access to land to the
Distance to strategic road network within 1.5km (approximately 1 mile)	
Comments Within 1.5km from M66 junction	
Access by public transport high frequency bus service (half hourly or more frequent) within 400m	(0.24 miles)
Comments On a frequent bus route used by 273, 482, 483, 484 and X41	
Access to primary school access within 500m (0.31 miles)	

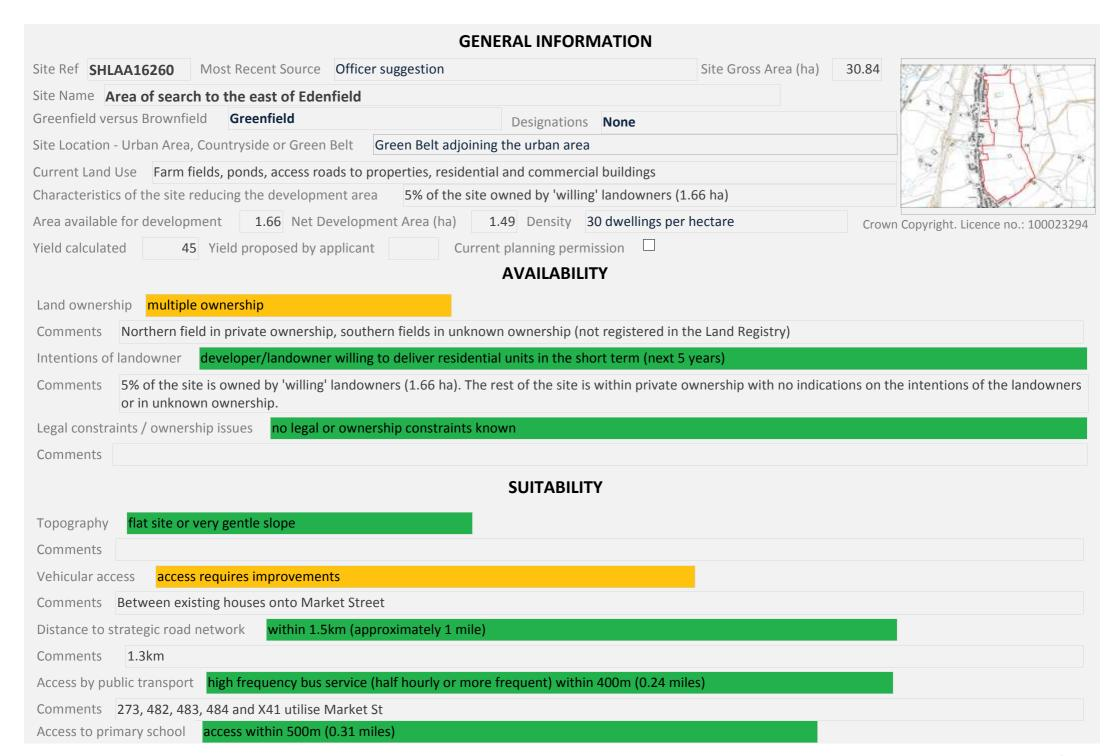
16 August 2018 Page 642 of 1050

Comments 130m to Edenfield Church of England School
Access to secondary school access within 5km (approximately 3 miles)
Comments 2255m to Haslingden High School Specialist Arts College
Access to GP surgery access within 3km (1.8 miles)
Comments 2.7km to Ramsbottom Health Centre
Access to a local centre or convenience shop access within 500m (0.31 miles)
Comments 335m to Edenfield local centre
Access to a park or play area access within 1.5km (approximately 1 mile)
Comments 1260m to nearest play area
Flood risk flood zone 1 or low surface water flood risk
Comments
Ecological value not located in or adjacent to a Biological Heritage Site, Local Geodiversity Site or Core Area or Stepping Stone areas
Comments
Recreational value no recreational value
Recreational value comme
Heritage assets site does not contain or adjoin a Listed Building and site is not within or adjoins a Conservation Area
Comments Edenfield Parish Church 60m to the north west of the site, but site is behind a ribbon development on Burnley Road
Landscape value low landscape impact
Comments
Land contamination no known issues
Comments
Mineral sterilisation not within a Mineral Safeguarding Area or surface coal area
Comments
Land instability if no known issues and situated in a low risk development area
Comments
Proximity to dangerous structures not within any HSE consultation zones

16 August 2018 Page 643 of 1050

Comments	
Bad neighbo	ur site in residential or retail area
Comments	
Constraints of	lue to utilities no known utilities infrastructure on site
Comments	
	ACHIEVABILITY
Extra costs of	development no extra costs to what is normally required (e.g. planning conditions, affordable housing, planning obligations)
Comments I	No extra costs identified to those normally required (planning conditions, planning obligations and affordable housing)
Market are	high value market area (£190 to £210/sqm)
Comments	
	CONCLUSION
Availability su	ımmary Available now
lustification	The landowner expressed an interest to develop the site for residential use in the past (call for sites received in 2008) and in various meetings. The site is considered available in the short term.
Suitability sur	mmary Suitable now
lustification	No significant constraints have been identified regarding the development of the site for housing, except for the vehicular access which will be shared with the proposed garage that has been granted planning permission in October 2016. The vehicular access must be approved by LCC Highways. The site is considered suitable for a housing development.
Viability and	achievability summary Achievable now
lustification	No extra costs to what is normally required have been identified, plus the site is within a high value market area, so the development is considered viable. Nod developer has expressed an interest, however due to the small scale of development, the deliverability can be achieved in the short term once a planning permission is granted.
Conclusion	Deliverable in the next 5 years
lustification	The site is available in the short term and is suitable for a residential development, provided that the vehicular access is approved by LCC Highways. The development is considered viable and achievable in the short term. Overall, the site is considered developable in the short term.
Delivery (nex	5 years) 9 Delivery (6 to 10 years) 0 Delivery (11 to 15 years) 0

16 August 2018 Page 644 of 1050



16 August 2018 Page 645 of 1050

Comments Edenfield Primary adjacent northern end of the site but issues with capacity
Access to secondary school access within 5km (approximately 3 miles)
Comments Haslingden High School or All Saints
Access to GP surgery no access within 3km (1.8 miles)
Comments Ramsbottom centre nearest doctors
Access to a local centre or convenience shop access within 1.5km (approximately 1 mile)
Comments There is a limited range of shops in Edenfield centre
Access to a park or play area access within 1.5km (approximately 1 mile)
Comments Edenfield Recreation Area approximately 300m from the southern end of the site but significantly further from the northern developable part of the land
Flood risk flood zone 1 or low surface water flood risk
Comments
Ecological value located in a Biological Heritage Site, Local Geodiversity Site or Core Area or Stepping Stone areas
Comments Woodland Stepping Stone (less than 10%); Woodland, Grassland and Wetland and Heath Corridor
Recreational value presence of Public Rights Of Way or informal use
Recreational value comme Public footpath across centre of site
Heritage assets site does not contain or adjoin a Listed Building and site is not within or adjoins a Conservation Area
Comments
Landscape value low landscape impact
Comments
Land contamination no known issues
Comments
Mineral sterilisation not within a Mineral Safeguarding Area or surface coal area
Comments
Land instability if severe instability issues or entirely or partly within a high risk development area
Comments May require further site investigation or a coal mining risk assessment
Proximity to dangerous structures not within any HSE consultation zones

16 August 2018 Page 646 of 1050

Comments
Bad neighbour site in residential or retail area
Comments Residential properties but largely grassland
Constraints due to utilities no known utilities infrastructure on site
Comments
ACHIEVABILITY
Extra costs of development no extra costs to what is normally required (e.g. planning conditions, affordable housing, planning obligations)
Comments Coal risk assessment, possible contribution to school enhancement
Market are high value market area (£190 to £210/sqm)
Comments Edenfield is very popular area
CONCLUSION
Availability summary Available now
The parcel of land in the northern section (1.66 ha equivalent to 5% of the site) is available now for development as it is owned by 'willing' landowners. The remaining parcels are unregistered according to the land Registry search undertook in 2016. Only 5% of the site is currently available for development within the
northern section.
northern section.
northern section. Suitability summary Suitable in medium to long term Site is relatively simple to develop with good access to school (which would require expansion) and to bus services. The southern part of the site (ownership unknown) is close to shops and the recreation area. Visually, development would impact the relatively linear pattern of Edenfield and high quality design would
northern section. Suitability summary Suitable in medium to long term Site is relatively simple to develop with good access to school (which would require expansion) and to bus services. The southern part of the site (ownership unknown) is close to shops and the recreation area. Visually, development would impact the relatively linear pattern of Edenfield and high quality design would be important as it would create a new urban edge.
northern section. Suitability summary Suitable in medium to long term Justification Site is relatively simple to develop with good access to school (which would require expansion) and to bus services. The southern part of the site (ownership unknown) is close to shops and the recreation area. Visually, development would impact the relatively linear pattern of Edenfield and high quality design would be important as it would create a new urban edge. Viability and achievability summary Achievable in medium to long term Justification The site would be attractive to market but the majority of the site could not currently be brought forward because of ownership issues depends on land owner.
northern section. Suitability summary Suitable in medium to long term Site is relatively simple to develop with good access to school (which would require expansion) and to bus services. The southern part of the site (ownership unknown) is close to shops and the recreation area. Visually, development would impact the relatively linear pattern of Edenfield and high quality design would be important as it would create a new urban edge. Viability and achievability summary Achievable in medium to long term The site would be attractive to market but the majority of the site could not currently be brought forward because of ownership issues depends on land owner. Access to some services is limited.

16 August 2018 Page 647 of 1050

GENERAL INFORMATION

Site Ref SHLAA16262 Most Recent Source Call for Sites 2016	Site Gross Area (ha) 12.5
Site Name Land west of Market Street, Edenfield	5 5
Greenfield versus Brownfield Greenfield Designations Non	ne la
Site Location - Urban Area, Countryside or Green Belt Green Belt adjoining the urban area	THE
Current Land Use Grazing land and access road	Emake 1
Characteristics of the site reducing the development area Dwelling house, private garden (0.34	ha)
Area available for development 12.16 Net Development Area (ha) 9.12 Density 30 dwe	ellings per hectare Crown Copyright. Licence no.: 100023294
Yield calculated 273 Yield proposed by applicant Current planning permission	
AVAILABILITY	
Land ownership single ownership	
Comments Private ownerhsip	
Intentions of landowner developer/landowner willing to deliver residential units in the short terms	rm (next 5 years)
Comments The site is owned by a willing landowner/developer and it is stated on the call for sit	es form that the site is available immediately.
Legal constraints / ownership issues no legal or ownership constraints known	
Comments No known legal constraints	
SUITABILITY	
Topography flat site or very gentle slope	
Comments Gentle slope	
Vehicular access access requires improvements	
Access off market street. There is a lane that enables the access to Alder Bottom pro needs to be improved	perty. The land is inadequate for a major housing development. The access
Distance to strategic road network within 1.5km (approximately 1 mile)	
Comments 1km to M66 junction	
Access by public transport high frequency bus service (half hourly or more frequent) within 400n	n (0.24 miles)
Comments Adjoining a bus stop with 8 services	
Access to primary school access within 500m (0.31 miles)	

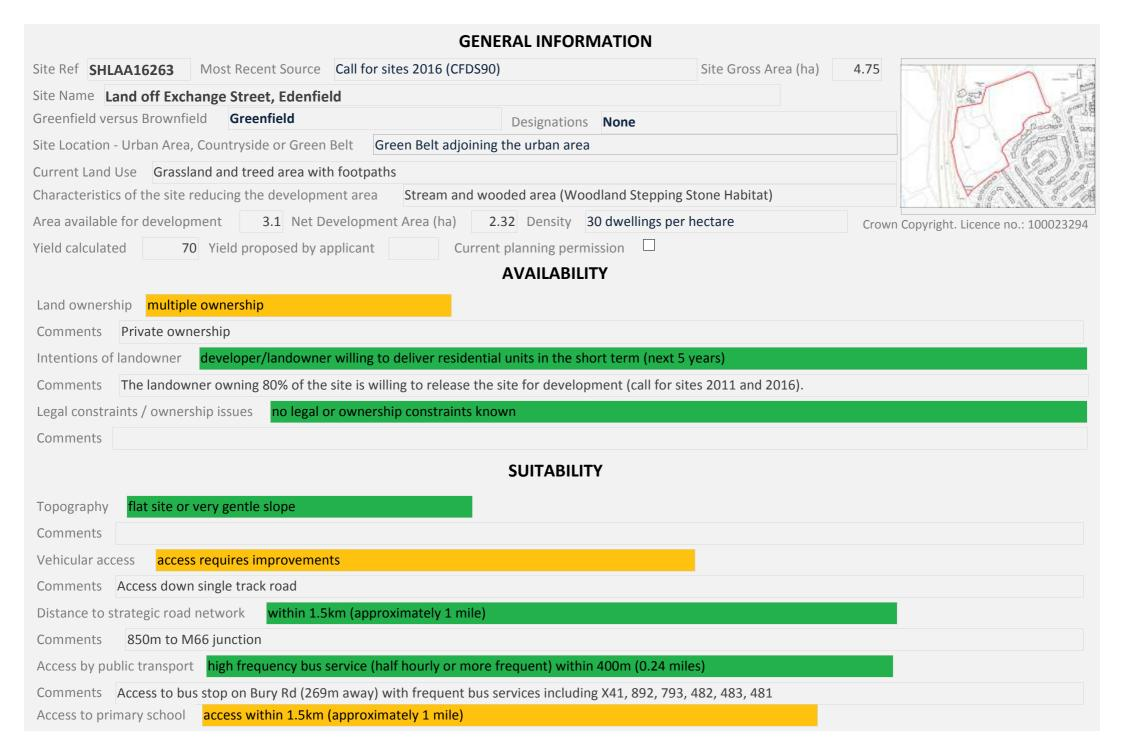
16 August 2018 Page 648 of 1050

Comments 400m to Edenfield Church of England Primary School
Access to secondary school access within 5km (approximately 3 miles)
Comments 3.5km to Haslingden High School
Access to GP surgery access within 3km (1.8 miles)
Comments 3km to Ramsbottom Health Centre, Carr Street
Access to a local centre or convenience shop access within 500m (0.31 miles)
Comments 230m to local centre in Edenfield
Access to a park or play area access within 300m (0.18 miles)
Comments adjacent to recreation ground
Flood risk flood zone 1 or low surface water flood risk
Comments Small part of the site are affected by surface water flooding
Ecological value adjacent to a SSSI, LNR, Biological Heritage Site, Local Geodiversity Site or Core Area or Stepping Stone areas
Comments Adjoins Great Hey Clough BHS (other side of M66) and a Woodland Stepping Stone Habitat
Recreational value presence of Public Rights Of Way or informal use
Recreational value comme Public right of way going through the site and along part of the southern boundary
Heritage assets site contains or adjoins a Listed Building
Comments Within 60m to the curtilage of Edenfield Parish Church (LB grade II*)
Landscape value high landscape impact
Comments While the site is within the Settled Valley, the detailed landscape study does not recommend the release of the site for development.
Land contamination no known issues
Comments
Mineral sterilisation not within a Mineral Safeguarding Area or surface coal area
Comments
Land instability if no known issues and situated in a low risk development area
Comments
Proximity to dangerous structures not within any HSE consultation zones

16 August 2018 Page 649 of 1050

Comments		
Bad neighbo	our site in resid	ential or retail area
Comments	Motorway alon	g the western part of the site generates noise
Constraints	due to utilities	no known utilities infrastructure on site
Comments		
		ACHIEVABILITY
Extra costs of	f development	if some extra costs required
Comments	Improvement to	the access.
Market are	high value mark	et area (£190 to £210/sqm)
Comments		
		CONCLUSION
Availability su	ummary <mark>Ava</mark>	lable now
Justification	The site is own	ed by a willing landowner and it is stated on the call for sites form that the site is available immediately.
Suitability su	mmary <mark>Suitab</mark>	le in medium to long term
Justification	suitable for der The site has lim need careful co	situated in a sensitive landscape character type, however the detailed landscape study (2015) concluded that the majority of the site is not velopment on landscape grounds. Visually the development would impact the current linear pattern of the settlement. In the site of the settlement of the settlement of a large site as this would consideration with respect to wider infrastructure, especially the road network and capacity of the local school. Development of the site should be conducted according to a detailed masterplan.
Viability and	achievability sur	mmary Achievable in medium to long term
Justification		has expressed an interest to develop the site in the medium term. It is in a high value location but would require attention to detailed design and pefore any construction commenced. The site is considered to be viable and achievable in the medium to long term.
Conclusion	Developable in	the medium to long term (within 6 to 10 years, or after 10 years)
Justification		idered to be developable in the medium to long term for part of the dwellings according to a lead in time of 2 years and a build-out rate of 20 r. The site would constitute a substantial extension to the existing settlement and careful attention should be paid to detailed design and enhancements.
Delivery (nex	t 5 years)	0 Delivery (6 to 10 years) 60 Delivery (11 to 15 years) 100

16 August 2018 Page 650 of 1050



16 August 2018 Page 651 of 1050

Comments 780m to Edenfield Church of England School
Access to secondary school access within 5km (approximately 3 miles)
Comments 2890m to Haslingden High School Specialist Arts College
Access to GP surgery access within 3km (1.8 miles)
Comments 2.8km to GP surgery in Ramsbottom
Access to a local centre or convenience shop access within 500m (0.31 miles)
Comments Within 200m to Edenfield local centre
Access to a park or play area access within 300m (0.18 miles)
Comments Adjoin Rossendale recreation ground
Flood risk less than 50% in flood zone 2 or affected by medium surface water flood risk
Comments Less than 10% of the site affected by high, medium and low risk of surface water flooding
Ecological value located in a Biological Heritage Site, Local Geodiversity Site or Core Area or Stepping Stone areas
Comments About 1 ha of the wooded area of the site is Stepping Stone Habitat for woodland
Recreational value no recreational value
Recreational value comme Public right of way along the lane bordering the northern and eastern boundaries of the site but not affected by development
Heritage assets site within or adjoins a Conservation Area
Comments Chatterton/Strongstry Conservation Area situated on the other side of the A56
Landscape value medium landscape impact
Comments Settled Valleys. The independent landscape assessment concluded in 2015 that the site is suitable for development with mitigation.
Land contamination no known issues
Comments
Mineral sterilisation not within a Mineral Safeguarding Area or surface coal area
Comments
Land instability if no known issues and situated in a low risk development area
Comments
Proximity to dangerous structures not within any HSE consultation zones
Comments

16 August 2018 Page 652 of 1050

Bad neighbour site in residential or retail area
Comments Residential properties, A56, playing field and grazing land
Constraints due to utilities no known utilities infrastructure on site
Comments
ACHIEVABILITY
Extra costs of development if some extra costs required
Comments Vehicular access improvement. Ecological impact assessment. Flood risk assessment. Landscape assessment and mitigation.
Market are high value market area (£190 to £210/sqm)
Comments
CONCLUSION
Availability summary Available now
Justification The landowner expressed an interest to develop the site for housing, The site is available now.
Suitability summary Suitable in medium to long term
The vehicular access requires improvement as it is down a single track road. No bus services within 400m, however future residents can access bus services on Market Street. Local shops and a recreation ground are accessible within walking distance while other services such as the primary and secondary schools, the GP surgery are situated further away. 1ha of the site has high ecological value as it is identified as a woodland stepping stone habitat in the Lancashire Ecological Network maps. The woodland area should be protected and has therefore been excluded form the area available for development. Chatterton / Strongstry Conservation Area is situated on the other side of the A56, therefore the development should be sympathetic with the local character of the area. The site is situated within the Settled Valleys landscape character type and the independent landscape study concluded, in 2015, that most of the site is suitable for development with mitigation. The site is considered suitable for residential development in the medium term provided that the constraints identified are adequately addressed.
Viability and achievability summary Achievable in medium to long term
Justification Some extra costs associated with the development have been identified, however the site is within a high value market area, so the development is considered viable. Due to the size of the site and the works required on the vehicular access, the site is considered achievable in the medium term
Conclusion Developable in the medium to long term (within 6 to 10 years, or after 10 years)
The site is available now and can become suitable for development provided that the vehicular access is improved, the potential landscape impacts are mitigated, the woodland area is preserved and the character of the local area is maintained or enhanced. The development is considered viable and considered achievable in the medium to long term.
Delivery (next 5 years) 0 Delivery (6 to 10 years) 60 Delivery (11 to 15 years) 10

16 August 2018 Page 653 of 1050

GENERAL INFORMATION

Site Ref SHLAA16264 Most Recent Source SHLAA 2015	Site Gross Area (ha) 0.29
Site Name Water Lane, Edenfield	
Greenfield versus Brownfield Greenfield Designations None	1 1 1 1 1 1 1 1 1 1 1 1 1 1 1 1 1 1 1 1
Site Location - Urban Area, Countryside or Green Belt Green Belt adjoining the urban area	1 1 1 1 1 1 1
Current Land Use Wooded area	
Characteristics of the site reducing the development area Woodland Stepping Stone Habitat. Area available 50% to protect part of the habitat.	for development reduced by
Area available for development 0.14 Net Development Area (ha) 0.14 Density 30 dwellings per he	ectare Crown Copyright. Licence no.: 10002329
Yield calculated 4 Yield proposed by applicant Current planning permission	
AVAILABILITY	
Land ownership multiple ownership	
Comments Private ownership (1 Land Title with multiple landowners)	
Intentions of landowner developer/landowner willing to deliver residential units in the short term (next 5 years)	ears)
Comments The landowners are willing to develop the site within the short term (email received 08.12.2016)
Legal constraints / ownership issues no legal or ownership constraints known	
Comments	
SUITABILITY	
Topography flat site or very gentle slope	
Comments	
Vehicular access a major constraint and significant new infrastructure is required	
Comments The access via Water Lane is blocked by sheds and might be subject to a ransom strip	
Distance to strategic road network within 1.5km (approximately 1 mile)	
Comments 200m to M66 junction	
Access by public transport high frequency bus service (half hourly or more frequent) within 400m (0.24 miles	s)
Comments 270m to bus stop on Bolton Road with 2 services	
Access to primary school access within 1.5km (approximately 1 mile)	

16 August 2018 Page 654 of 1050

Comments 635m to Stubbins Primary School
Access to secondary school access within 5km (approximately 3 miles)
Comments 3422m to Haslingden High School Specialist Arts College
Access to GP surgery access within 3km (1.8 miles)
Comments 2.1km to nearest GP in Ramsbottom
Access to a local centre or convenience shop access within 1.5km (approximately 1 mile)
Comments 750m to local shops in Edenfield local centre
Access to a park or play area access within 1.5km (approximately 1 mile)
Comments 825m to nearest play area
Flood risk flood zone 1 or low surface water flood risk
Comments
Ecological value located in a Biological Heritage Site, Local Geodiversity Site or Core Area or Stepping Stone areas
Comments Whole site within a woodland Stepping Stone Habitat
Recreational value no recreational value
Recreational value comme
Heritage assets site within or adjoins a Conservation Area
Comments Chatterton / Strongstry Conservation Area is situated on the other side of the motorway
Landscape value low landscape impact
Comments Settled Valleys landscape character type. The site is suitable for development according to the landscape study undertook in 2015.
Land contamination no known issues
Comments
Mineral sterilisation not within a Mineral Safeguarding Area or surface coal area
Comments
Land instability if no known issues and situated in a low risk development area
Comments
Proximity to dangerous structures not within any HSE consultation zones

16 August 2018 Page 655 of 1050

Comments			
Bad neighbour site in resi	dential or retail area		
Comments The motorway situated to the west can generate noise.			
Constraints due to utilities	no known utilities infrastructure on site		
Comments			

ACHIEVABILITY

Extra costs of development if some extra costs required Comments Vehicular access. Ecological impact assessment high value market area (£190 to £210/sqm) Market are

Comments

CONCLUSION

Availability summary Available now

Justification The landowners are willing to develop the site in the short term for residential use.

Suitability summary Not suitable

Justification The vehicular access is an issue as Water lane is blocked by sheds in active use by local residents. No other vehicular access currently exist, however if the site to the north is developed, a new access can be created via this development. The primary school, the local shops in Edenfield and the recreation ground are accessible within walking distances. Other services, such as the secondary school and GP surgery are situated further away but can be accessed by bus. The site has an important ecological value as it is identified as a woodland Stepping Stone Habitat on the Lancashire Ecological Network Map. The area available for developemnt has been divided by 2 to ensure protection of the habitat. This bring the yield of the site below the 5 dwellings threshold for inclusion in the SHLAA. An ecological impact assessment is recommended to assess the impact of the development on biodiversity and protected species. Chatterton / Strongstry Conservation Area is situated on the other side of the motorway. The development should be sympathetic with the character of the local area. The yiel is below 5 dwellings and the site should not be ibcluded within the SHLAA.

The development is not currently suitable but can become suitable if the vehicular access is improved or a new access created, and if the ecological impact assessment concludes that the site is suitable for development.

Viability and achievability summary

Achievable now

Justification | Some extra costs have been identified especially regarding the vehicular access, however the site is situated within a high value market area, therefore the development is considered viable. No developer has expressed an interest in the site, however due to the small scale of the development (9 dwellings), it is considered that local house builders can deliver the site in the short term.

Conclusion

Not developable or not to be included in the SHLAA

16 August 2018 Page 656 of 1050 The site is available now, however it is not suitable due to the vehicular access constraint and high ecological value. The yield calculated is below the 5 dwellings thereshold and the site should not be included within the SHLAA.

Delivery (next 5 years)

O Delivery (6 to 10 years)

O Delivery (11 to 15 years)

16 August 2018 Page 657 of 1050

GENERAL INFORMATION

Site Ref SHLAA16265 Most Recent Source SHLAA 2015 Site Gross A	rea (ha) 0.2
Site Name Bolton Road North, Edenfield	
Greenfield versus Brownfield Greenfield Designations None	
Site Location - Urban Area, Countryside or Green Belt	
Current Land Use Openspace (grassland with scattered trees)	
Characteristics of the site reducing the development area None	50 B W 60 90
Area available for development 0.2 Net Development Area (ha) 0.2 Density 30 dwellings per hectare	Crown Copyright. Licence no.: 100023294
Yield calculated 6 Yield proposed by applicant Current planning permission	
AVAILABILITY	
Land ownership single ownership	
Comments Public ownership (Rossendale Borough Council)	
Intentions of landowner developer/landowner willing to deliver residential units in the short term (next 5 years)	
Comments Landowner willing to release the site for development.	
Legal constraints / ownership issues no legal or ownership constraints known	
Comments	
SUITABILITY	
Topography flat site or very gentle slope	
Comments	
Vehicular access good access or adjacent to road	
Comments Access off Bolton Road North	
Distance to strategic road network within 1.5km (approximately 1 mile)	
Comments 200m to M66 junction	
Access by public transport high frequency bus service (half hourly or more frequent) within 400m (0.24 miles)	
Comments Adjoins bus stop on Bolton Road North with frequent bus services	
Access to primary school access within 500m (0.31 miles)	

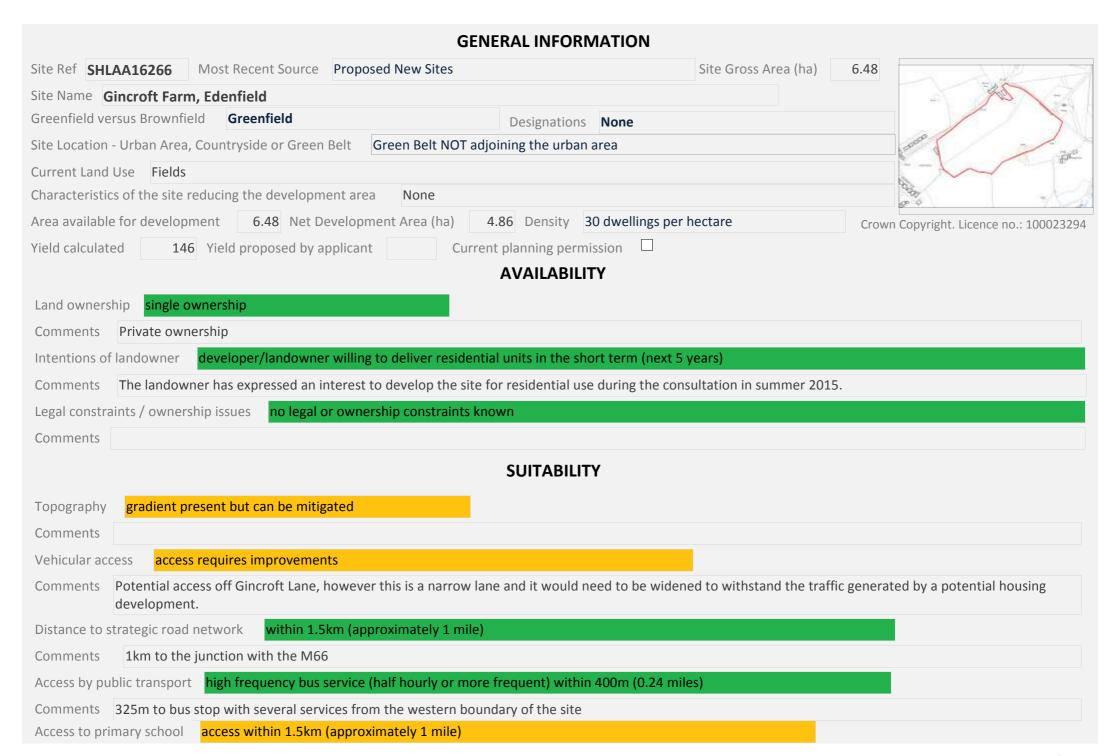
16 August 2018 Page 658 of 1050

Comments 495m to Stubbins Primary School
Access to secondary school access within 5km (approximately 3 miles)
Comments 3265m to Haslingden High School Specialist Arts College
Access to GP surgery access within 3km (1.8 miles)
Comments 2.1km to nearest GP in Ramsbottom
Access to a local centre or convenience shop access within 500m (0.31 miles)
Comments within 300m to Edenfield local shops
Access to a park or play area access within 1.5km (approximately 1 mile)
Comments 640m to nearest play area
Flood risk flood zone 1 or low surface water flood risk
Comments Bolton Road North is at high risk of surface water flooding
Ecological value not located in or adjacent to a Biological Heritage Site, Local Geodiversity Site or Core Area or Stepping Stone areas
Comments Woodland corridor
Recreational value presence of Public Rights Of Way or informal use
Recreational value comme Open space
Heritage assets site does not contain or adjoin a Listed Building and site is not within or adjoins a Conservation Area
Comments
Landscape value low landscape impact
Comments Settled Valleys
Land contamination no known issues
Comments
Mineral sterilisation not within a Mineral Safeguarding Area or surface coal area
Comments
Land instability if no known issues and situated in a low risk development area
Comments
Proximity to dangerous structures not within any HSE consultation zones
Comments

16 August 2018 Page 659 of 1050

Bad neighbour site in residential or retail area		
Comments		
Constraints due to utilities no known utilities infrastructure on site		
Comments presence of waste water infrastructure on the edge of the site but unlikely to constraint the development		
ACHIEVABILITY		
Extra costs of development no extra costs to what is normally required (e.g. planning conditions, affordable housing, planning obligations)		
Comments No extra costs identified to what is normally required		
Market are high value market area (£190 to £210/sqm)		
Comments		
CONCLUSION		
Availability summary Available now		
Justification The site is in public ownership and is available for development.		
Suitability summary Suitable now Suitable now		
Suitability summary Suitable now		
Suitability summary Suitable now Justification No significant constraints have been identified therefore the site is considered suitable for residential development.		
Suitability summary Suitable now Justification No significant constraints have been identified therefore the site is considered suitable for residential development. Viability and achievability summary Achievable now		
Suitability summary Suitable now Justification No significant constraints have been identified therefore the site is considered suitable for residential development. Viability and achievability summary Achievable now Justification The development is considered viable and due to its small scale, it is expected to be delivered in the short term.		

16 August 2018 Page 660 of 1050



16 August 2018 Page 661 of 1050

Comments 850m to Edenfield Church of England School
Access to secondary school access within 5km (approximately 3 miles)
Comments 2950m to Haslingden High School Specialist Arts College
Access to GP surgery access within 3km (1.8 miles)
Comments 2.9km to nearest GP in ramsbottom
Access to a local centre or convenience shop access within 500m (0.31 miles)
Comments 250m to Edenfield local centre
Access to a park or play area access within 1.5km (approximately 1 mile)
Comments Adjoins Cricket ground and 330m to recreational ground off Exchange Street
Flood risk flood zone 1 or low surface water flood risk
Comments Gincroft Lane is at high risk of surface water flooding
Ecological value adjacent to a SSSI, LNR, Biological Heritage Site, Local Geodiversity Site or Core Area or Stepping Stone areas
Comments The site was previously designated as Important Wildlife Site. It adjoins a woodland Stepping Stone Habitat situated to the east.
Recreational value no recreational value
Recreational value comme Gincroft Lane is a Byway Open To All Traffic. The land is fenced and not accessible by the public.
Heritage assets site does not contain or adjoin a Listed Building and site is not within or adjoins a Conservation Area
Comments Hey Meadows Farm Listed Building (Grade II) is located 280m to the north
Landscape value medium landscape impact
Comments Moorland Fringe (1/3) and Settled Valleys (2/3)
Land contamination potential contamination issues or known issues but capable of remediation
Comments Small area with potential land contamination along the southern boundary near Plunge Farm
Mineral sterilisation not within a Mineral Safeguarding Area or surface coal area
Comments
Land instability if severe instability issues or entirely or partly within a high risk development area
Comments May require further site investigation or a coal mining risk assessment
Proximity to dangerous structures not within any HSE consultation zones

16 August 2018 Page 662 of 1050

Comments
Bad neighbour site in residential or retail area
Comments
Constraints due to utilities no known utilities infrastructure on site
Comments
ACHIEVABILITY
Extra costs of development if some extra costs required
Comments Vehicular access improvement. Coal risk assessment. Landscape assessment
Market are high value market area (£190 to £210/sqm)
Comments
CONCLUSION
Availability summary Available now
Justification The landowner is willing to develop the site for residential use.
Suitability summary Suitable in medium to long term
The vehicular access requires improvements to sustain the traffic that will be generated by the development. Most local services can be accessed by foot, except the secondary school and GP surgery that can be accessed by bus. The site adjoins a woodland Stepping Stone habitat to the east which should not be affected by the development. A landscape assessment is recommended as a third of the site is situated within the Moorland Fringe landscape character type. Also, a land contamination survey is required as there is a small area of land along the southern boundary with potential land contamination. About 25% of the site is situated within the Coal Authority High Risk Development area, therefore a Coal Mining Risk Assessment will be needed. The site can become suitable in the medium to long term if the constraints can be overcome.
Viability and achievability summary Achievable in medium to long term
Justification Extra costs have been identified, however the site being in a high value market area, the development is considered viable. No developer has expressed an interest for the site, also due to the large scale of the development, the delivery is likely to be within the medium to long term.
Conclusion Developable in the medium to long term (within 6 to 10 years, or after 10 years)
Justification The site is available now, and can become suitable in the medium to long term provided that the constraints identified above are overcome. The development is considered viable and achievable in the medium to long term.
Delivery (next 5 years) 0 Delivery (6 to 10 years) 60 Delivery (11 to 15 years) 86

16 August 2018 Page 663 of 1050

GENERAL INFORMATION

Site Ref SHLAA16267 Most Recent Source Propo	osed New Sites	Site Gross Area (ha)	6.86
Site Name Plunge Farm, Edenfield			
Greenfield versus Brownfield Greenfield	Designations None		100
Site Location - Urban Area, Countryside or Green Belt	Green Belt adjoining the urban area		
Current Land Use Plunge Farm, fields and woodland a	area		
Characteristics of the site reducing the development are	Dearden Clough Biological Heritage Site (0.72 h Stepping Stone Habitat (1.65 ha)	a) and Wetland and heat	1
Area available for development 4.49 Net Develop	ment Area (ha) 3.36 Density 30 dwellings per	hectare	Crown Copyright. Licence no.: 100023294
Yield calculated 101 Yield proposed by applicar	nt Current planning permission		
	AVAILABILITY		
Land ownership single ownership			
Comments Private ownership			
Intentions of landowner developer/landowner willin	ng to deliver residential units in the short term (next 5	years)	
Comments The landowner has expressed an interest	t in developing the site during the consultation in sum	mer 2015	
Legal constraints / ownership issues ownership cons	straints or ransom strip issues that can be resolved in t	he medium to long term	
Comments Rights associated with the land title			
	SUITABILITY		
Topography gradient present but can be mitigated			
Comments			
Vehicular access access requires improvements			
Comments Potential access off Plunge Road(narrow i	road)		
Distance to strategic road network within 1.5km (ap	oproximately 1 mile)		
Comments 1.1km to M66 junction (northbound)			
Access by public transport medium frequency bus ser	rvice (hourly) or low frequency (less then hourly) bus s	ervice within 400m (0.24	miles)
Comments 369m away from bus stop with two services	ces - 842 and 998. 520m away from bus stop with five	services - 892, 273, X41,	481, 482, 483
Access to primary school access within 500m (0.31 m	niles)		

16 August 2018 Page 664 of 1050

Comments	500m to Edenfield Church of England School
Access to seco	ondary school access within 5km (approximately 3 miles)
Comments	3215m to Haslingden High School Specialist Arts School
Access to GP s	surgery no access within 3km (1.8 miles)
Comments	3.1km to nearest GP in Ramsbottom
Access to a lo	cal centre or convenience shop access within 500m (0.31 miles)
Comments	460m to Edenfield local centre
Access to a pa	ark or play area access within 1.5km (approximately 1 mile)
Comments	615m to nearest play area
Flood risk le	ess than 50% in flood zone 2 or affected by medium surface water flood risk
Comments	Small areas at medium and low risk of surface water flooding. 5m from a flood zone 3.
Ecological valu	located in a Biological Heritage Site, Local Geodiversity Site or Core Area or Stepping Stone areas
	Dearden Clough (Plunge Valley) BHS within the southern part of the site (0.72 ha) also identified as a Woodland and Wetland and Heath Core Area. Wetland and heath Stepping Stone Habitat around Plunge Farm (1.65 ha).
Recreational	value presence of Public Rights Of Way or informal use
Recreational v	value comme Footpath 164 running through the site.
Heritage asset	site does not contain or adjoin a Listed Building and site is not within or adjoins a Conservation Area
Comments H	ley Meadows farm (listed building grade II) situated 500m to the north
Landscape val	lue medium landscape impact
Comments I	Moorland Fringe (2/3) and Settled Valleys (1/3)
Land contami	nation potential contamination issues or known issues but capable of remediation
Comments	Small area with potential land contamination along the north western boundary of the site
Mineral sterili	isation not within a Mineral Safeguarding Area or surface coal area
Comments	
Land instabilit	if severe instability issues or entirely or partly within a high risk development area
Comments N	May require further site investigation or a coal mining risk assessment
Proximity to d	dangerous structures not within any HSE consultation zones

16 August 2018 Page 665 of 1050

Comments	
Bad neighbour site in mixed-use area (employment and residential area)	
Comments Employment site to the south west	
Constraints due to utilities no known utilities infrastructure on site	
Comments	

ACHIEVABILITY

Extra costs of development if some extra costs required Comments Vehicular access improvement. Flood risk assessment. Coal mining risk assessment. Landscape assessment. Land contamination survey.

high value market area (£190 to £210/sqm) Market are

Comments

CONCLUSION

Availability summary Available now

Justification The site was put forward during the summer 2015 consultation for residential development.

Suitability summary Suitable in medium to long term

Justification The site slopes towards the south and is accessible via Plunge Lane which is a narrow lane that would require improvements to sustain the traffic that can be generated by a large residential development. The primary school, local shops and play area are accessible by foot, while the secondary school and GP surgery situated further away can be accessed by bus. Small areas of the site are affected by surface water flooding. Since the site is over 1ha, a flood risk assessment is recommended. 0.72 ha of the site within the southern section is designated as a Biological Heritage Site and approximately 1.65 ha is identified as a Wetland and Heath Stepping Stone Habitat. These areas should be protected and have been excluded from the area available for development. The footpath running through the site should be maintained. Also, a landscape impact assessment is recommended as two thirds of the site are within the Moorland Fringe landscape character type, therefore the development would have a landscape impact. Also, the development site is detached from the main area of settlement, therefore it would need careful deisgn and landscaping. A land contamination report is also needed since a small area of the site has potential land contamination issues. Furthermore, approximately 25% of the site is within the Coal Authority High Risk Development Area and a Coal Mining Risk Assessment is required to understand the mining legacy on the site. The site adjoins Bridge Mill employment area, however appropriate landscape screening can ensure the amenity of future residents.

The site is not currently suitable for a housing development, however it can become suitable in the medium to long term if the constraints identified can be overcome.

Viability and achievability summary

Achievable in medium to long term

Justification | Extra costs are associated with the development, but since the site is within a high value market area, the development is considered viable. No developer has expressed an interest for the site and due to the large scale of the development, the deliverability is likely to be within the medium to long term.

16 August 2018 Page 666 of 1050 Developable in the medium to long term (within 6 to 10 years, or after 10 years)

Justification

The site is available now but not currently suitable for a housing development. It can however become suitable in the medium to long term if the constraints identified above are adequately addressed. The development is considered viable and achievable in the medium to long term.

Delivery (next 5 years)

O Delivery (6 to 10 years)

60 Delivery (11 to 15 years)

41

16 August 2018 Page 667 of 1050

GENERAL INFORMATION

Site Ref SHLAA16268 Most Recent Source Officer Suggestion Site Gross Area (ha) 3.52
Site Name Land to the south east of Edenfield
Greenfield versus Brownfield Greenfield Designations None
Site Location - Urban Area, Countryside or Green Belt Green Belt adjoining the urban area Green Belt adjoining the urban area
Current Land Use Field
Characteristics of the site reducing the development area Wooded areas (0.2 ha)
Area available for development 3.5 Net Development Area (ha) 2.62 Density 30 dwellings per hectare Crown Copyright. Licence no.: 100023292
Yield calculated 79 Yield proposed by applicant Current planning permission
AVAILABILITY
Land ownership single ownership
Comments Private ownership (1 Land Title)
Intentions of landowner landowner willing to sell the site or to deliver residential units in the medium to long term
Comments The landowner will consider the opportunity for planning being granted in the future (email received 28.11.2016)
Legal constraints / ownership issues no legal or ownership constraints known
Comments
SUITABILITY
Topography gradient present but can be mitigated
Comments
Vehicular access access requires improvements
Comments Potential access from Elm Street or Plunge Road, however both are narrow lanes
Distance to strategic road network within 1.5km (approximately 1 mile)
Comments 800m to M66 junction
Access by public transport high frequency bus service (half hourly or more frequent) within 400m (0.24 miles)
Comments 104m to bus stops on Rochdale road - 842 and 998. 140m to bus stop on Bury Road (via footpath) with several services
Access to primary school access within 1.5km (approximately 1 mile)

16 August 2018 Page 668 of 1050

Comments 985m to Edenfield Church of England School
Access to secondary school access within 5km (approximately 3 miles)
Comments 3050m to Haslingden High School Specialist Arts College
Access to GP surgery no access within 3km (1.8 miles)
Comments 2.8km to nearest GP in Ramsbottom
Access to a local centre or convenience shop access within 500m (0.31 miles)
Comments within 150m to Edenfield local shops
Access to a park or play area access within 300m (0.18 miles)
Comments adjoins Edenfield cricket ground and is 300m away from Exchange Street recreation ground
Flood risk less than 50% in flood zone 2 or affected by medium surface water flood risk
Comments Small areas (less than 10%) at high, medium and low risk of surface water flooding.
Ecological value not located in or adjacent to a Biological Heritage Site, Local Geodiversity Site or Core Area or Stepping Stone areas
Comments Woodland corridor on a small portion fo the site
Recreational value no recreational value
Recreational value comme
Heritage assets site does not contain or adjoin a Listed Building and site is not within or adjoins a Conservation Area
Comments
Landscape value low landscape impact
Comments
Land contamination potential contamination issues or known issues but capable of remediation
Comments Small area with potential land contamination to the north of the Stonepits Cottages
Mineral sterilisation not within a Mineral Safeguarding Area or surface coal area
Comments
Land instability if no known issues and situated in a low risk development area
Comments
Proximity to dangerous structures not within any HSE consultation zones
Comments

16 August 2018 Page 669 of 1050

Bad neighbour site in mixed-use area (employment and residential area)
Comments Employment area to the south
Constraints due to utilities no known utilities infrastructure on site
Comments
ACHIEVABILITY
xtra costs of development if some extra costs required
omments Vehicular access improvements. Flood risk assessment. Land contamination report.
Market area high value market area (£190 to £210/sqm)
omments
CONCLUSION
vailability summary Available in medium to long term
The landowner has an interest in developing the site for housing development in the future but not in the short term.
uitability summary Suitable in medium to long term
The vehicular access is currently not suitable for a large residential development and would need to be improved. The local shops and play area are accessible by foot, while the primary and secondary schools and GP surgery are situated further away and can be accessed by bus. Small parts of the site are at high risk of surface water flooding and since the site is over 1ha, a flood risk assessment is needed. A small part of the site has also some potential land contamination so a land contamination report is recommended. An active employment area is situated to the south of the site but is screened by a wooded area, therefore the amenity of future residents is unlikely to be affected by the businesses' activities. The site is not currently suitable but can become suitable in the medium to long term provided that the vehicular access is adequate to sustain the traffic of a large residential development.
iability and achievability summary Achievable in medium to long term
Extra costs are associated with the development of the site (e.g. vehicular access improvements), but since the site is within a high value market area, the development is considered viable. No developer has expressed an interest to develop the site, due to the large scale of the development, the delivery is likely to be within the medium to long term.
onclusion Developable in the medium to long term (within 6 to 10 years, or after 10 years)
The site can become available and suitable in the medium term. The development is considered viable and achievable in the medium to long term.
pelivery (next 5 years) 0 Delivery (6 to 10 years) 60 Delivery (11 to 15 years) 19

16 August 2018 Page 670 of 1050

GENERAL INFORMATION
Site Ref SHLAA16269 Most Recent Source SHLAA 2015 Site Gross Area (ha) 2.22
Site Name Acre Meadow, Edenfield
Greenfield versus Brownfield Greenfield Designations None
Site Location - Urban Area, Countryside or Green Belt Green Belt adjoining the urban area Green Belt adjoining the urban area
Current Land Use Grassland and woodland, including one dwelling
Characteristics of the site reducing the development area Steep slopes to the south and east and woodland stepping stone habitat
Area available for development 1 Net Development Area (ha) 0.9 Density 30 dwellings per hectare Crown Copyright. Licence no.: 100023294
Yield calculated 27 Yield proposed by applicant Current planning permission
AVAILABILITY
Land ownership multiple ownership
Comments 3 private landowners
Intentions of landowner developer/landowner willing to deliver residential units in the short term (next 5 years)
Comments 2 landowners owning the northern half of the site have expressed an interest to develop the site during the calls for site 2008 and 2011. The landowner owning the southern part of the site has expressed an interest during the summer 2017 consultation.
Legal constraints / ownership issues no legal or ownership constraints known
Comments
SUITABILITY
Topography gradient present but can be mitigated
Comments Significant slope to the east, reducing the area available for development
Vehicular access access requires improvements
Comments Existing access via Eden Lane but would not be suitable to sustain more than minimal additional traffic
Distance to strategic road network within 1.5km (approximately 1 mile)
Comments 630m to M66 junction
Access by public transport high frequency bus service (half hourly or more frequent) within 400m (0.24 miles)
Comments 110m to bus stop with several services on Bury Road AND 230m to bus stop with two services on Bolton Road North - X41 and 273.
Access to primary school access within 1.5km (approximately 1 mile)

16 August 2018 Page 671 of 1050

Comments 975m to Stubbins Primary School
Access to secondary school access within 5km (approximately 3 miles)
Comments 3185m to Haslingden High School Specialist Arts College
Access to GP surgery access within 3km (1.8 miles)
Comments 2.5km to nearest GP in Ramsbottom
Access to a local centre or convenience shop access within 500m (0.31 miles)
Comments Within 90m to local shops
Access to a park or play area access within 1.5km (approximately 1 mile)
Comments 565m to nearest play area
Flood risk less than 50% in flood zone 2 or affected by medium surface water flood risk
Comments Less than 10% of the site is within flood zone 3 and 2
Ecological value located in a Biological Heritage Site, Local Geodiversity Site or Core Area or Stepping Stone areas
Comments Woodland Stepping Stone Habitat (0.06 ha) and Corridor
Recreational value no recreational value
Recreational value comme Public right of way along Eden Lane (not within the site)
Heritage assets site does not contain or adjoin a Listed Building and site is not within or adjoins a Conservation Area
Comments
Landscape value low landscape impact
Comments Settled Valleys. The independent landscape study concluded that he site is suitable for development with mitigation.
Land contamination potential contamination issues or known issues but capable of remediation
Comments Small area with potential land contamination but not within the area available for development
Mineral sterilisation not within a Mineral Safeguarding Area or surface coal area
Comments
Land instability if no known issues and situated in a low risk development area
Comments
Proximity to dangerous structures not within any HSE consultation zones

16 August 2018 Page 672 of 1050

Comments
Bad neighbour site in residential or retail area
Comments Residential use to the north and west, some employment use to the east but not directly adjoining the site, grassland and a woodland area to the south
Constraints due to utilities presence of utilities infrastructure on site that can affect development
Comments Presence of utilities structure on site that can constrain the development
ACHIEVABILITY
Extra costs of development if some extra costs required
Comments Vehicular access improvement. Ecological impact assessment. Flood risk assessment.
Market are high value market area (£190 to £210/sqm)
Comments
CONCLUSION
Availability summary Available now
Justification The site is owned by 'willing' landowners.
Suitability summary Suitable in medium to long term
The vehicular access to the site requires improvements. Parts of the site are within a flood zone 3 and 2, however there are situated outside the area available for development (due to unknown ownership and steep slopes). A small area has potential land contamination, but again it is situated outside the area available for development. Also, another small section of the site has important ecological value as it is identified as a woodland stepping stone habitat on the lancashire ecological network maps (0.06 ha). However, this section is not part of the area available for development (steep slopes). The site can become suitable for a housing development in the medium term, provided that the vehicular access can sustain increased traffic.
Viability and achievability summary Achievable now
Viability and achievability summary
Justification Extra costs have been identified, but since the site is within a high value market area, the development is considered viable. No developer has expressed an interest, but due to the small scale of the development, it is assumed that the development can be delivered in the short term.
Justification Extra costs have been identified, but since the site is within a high value market area, the development is considered viable. No developer has expressed an
Justification Extra costs have been identified, but since the site is within a high value market area, the development is considered viable. No developer has expressed an interest, but due to the small scale of the development, it is assumed that the development can be delivered in the short term.

16 August 2018 Page 673 of 1050

GENERAL INFORMATION

Site Ref SHLAA16270 Most Recent Source Call for Sites 2016 (CFDS13) Site Gross Area (ha) 0.63
Site Name Land off Wood Lane, Edenfield
Greenfield versus Brownfield Greenfield Designations None
Site Location - Urban Area, Countryside or Green Belt Green Belt adjoining the urban area
Current Land Use Grassland
Characteristics of the site reducing the development area None
Area available for development 0.63 Net Development Area (ha) 0.56 Density 30 dwellings per hectare Crown Copyright. Licence no.: 10002329
Yield calculated 17 Yield proposed by applicant Current planning permission
AVAILABILITY
Land ownership multiple ownership
Comments Private ownerships.
Intentions of landowner developer/landowner willing to deliver residential units in the short term (next 5 years)
Comments All landowners have agreed to release the site for development (call for sites 2016)
Legal constraints / ownership issues no legal or ownership constraints known
Comments
SUITABILITY
Topography flat site or very gentle slope
Comments
Vehicular access access requires improvements
Comments Access off Wood Lane to be created subject to approval by LCC Highway
Distance to strategic road network within 1.5km (approximately 1 mile)
Comments 120m to M66 junction
Access by public transport high frequency bus service (half hourly or more frequent) within 400m (0.24 miles)
Comments 250m to bus stop on Bolton Road North with two services - X41 and 273
Access to primary school access within 500m (0.31 miles)

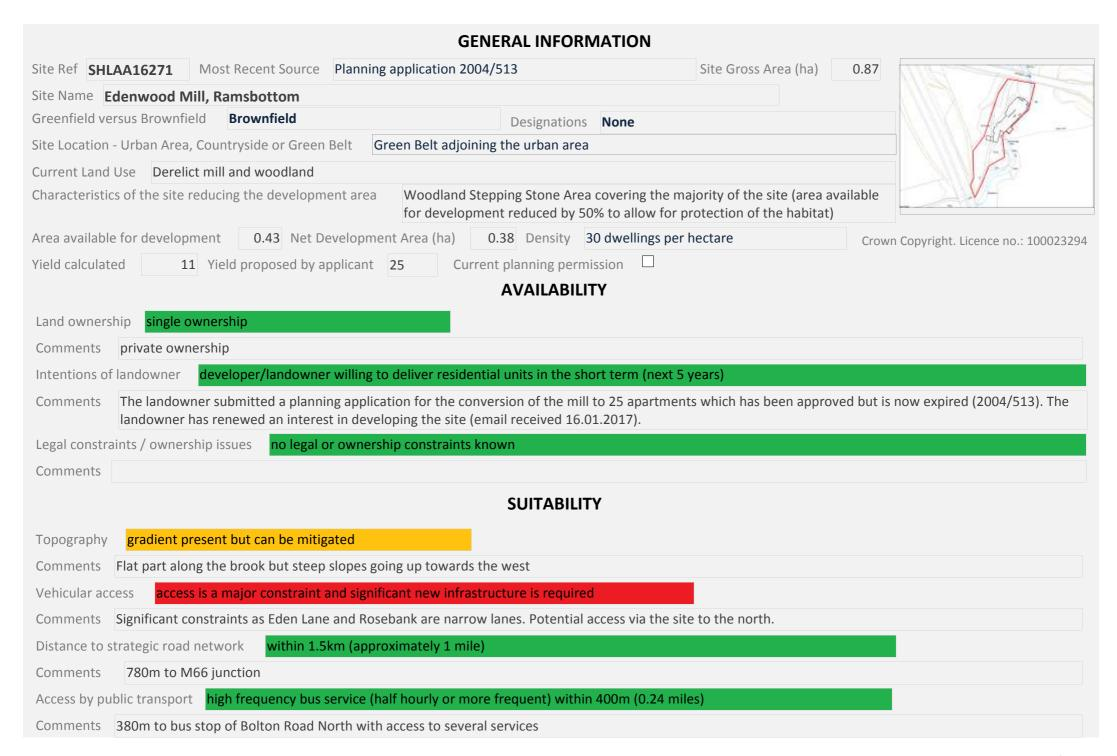
16 August 2018 Page 674 of 1050

Comments 344m to Stubbins Primary School
Access to secondary school access within 5km (approximately 3 miles)
Comments 3735m to Haslingden High School Specialist Arts College and Woodhey High School
Access to GP surgery access within 3km (1.8 miles)
Comments 2km to nearest GP in Ramsbottom
Access to a local centre or convenience shop access within 1.5km (approximately 1 mile)
Comments Within 650m to Edenfield local centre
Access to a park or play area access within 1.5km (approximately 1 mile)
Comments 620m to recreation ground off Chatterton Road
Flood risk flood zone 1 or low surface water flood risk
Comments
Ecological value not located in or adjacent to a Biological Heritage Site, Local Geodiversity Site or Core Area or Stepping Stone areas
Comments Woodland ecological corridor
Recreational value no recreational value
Recreational value comme Public right of way along Eden Lane but not within the site
Heritage assets site does not contain or adjoin a Listed Building and site is not within or adjoins a Conservation Area
Comments Chatterton / Strongstry Conservation Area within 265m to the west of the site
Landscape value medium landscape impact
Comments Settled Valleys landscape character type. The independent landscape study concluded that the site is suitable for development with mitigation.
Land contamination no known issues
Comments
Mineral sterilisation if entirely within or partly within a Mineral Safeguarding Area or surface coal area
Comments May require further site investigation
Land instability if no known issues and situated in a low risk development area
Comments
Proximity to dangerous structures not within any HSE consultation zones
Comments

16 August 2018 Page 675 of 1050

Bad neighbour site in residential or retail area
Comments Derelict mill to the south-east of the site
Constraints due to utilities no known utilities infrastructure on site
Comments
ACHIEVABILITY
Extra costs of development no extra costs to what is normally required (e.g. planning conditions, affordable housing, planning obligations)
Comments No extra costs identified to what is normally required
Market are high value market area (£190 to £210/sqm)
Comments
CONCLUSION
Availability summary Available now
Justification The landowners are willing to release the site for a housing development in the short term.
Suitability summary Suitable now
The site adjoins Wood Lane which can provide vehicular access to the site subject to the approval by Lancashire CC Highway. The detailed landscpae impact assessment (2015) concluded that the site can be suitable for development with mitigation. Therefore the site is considered suitable in the short term for a housing development.
Viability and achievability summary Achievable now
No extra costs have been identified and the site is within a high value market area, therefore the development is considered viable. The development is considered achievable in the short term.
Conclusion Deliverable in the next 5 years
The site is available now and is suitable for a housing development, the development is also considered viable and achievable in the short term. The site is considered deliverable in the short term based on a policy "off" assessment.
Delivery (next 5 years) 17 Delivery (6 to 10 years) 0 Delivery (11 to 15 years) 0

16 August 2018 Page 676 of 1050



16 August 2018 Page 677 of 1050

Access to primary school access within 500m (0.31 miles) Comments 460m to Stubbins Primary School Access to secondary school access within 5km (approximately 3 miles) Comments 3690m to Haslingden High School Specialist Arts College and 3.5km to Woodhey High School access within 3km (1.8 miles) Access to GP surgery Comments 1.7km to nearest GP in Ramsbottom access within 1.5km (approximately 1 mile) Access to a local centre or convenience shop Comments 1.3km to Edenfield local centre and 1.9km to Morrisons in Ramsbottom Access to a park or play area access within 1.5km (approximately 1 mile) Comments 1040m to nearest play area less than 50% in flood zone 2 or affected by medium surface water flood risk Flood risk Comments Less than 10% of the site is within flood zone 3 and 2. Also, less than 10% of the site is at high and medium risk of surface water flooding. Ecological value located in a Biological Heritage Site, Local Geodiversity Site or Core Area or Stepping Stone areas Majority of the site within a Woodland Stepping Stone Habitat. The area available for development has been reduced by 50% to allow the protection of part of the habitat. Recreational value presence of Public Rights Of Way or informal use Recreational value comme Public right of way going through the site site does not contain or adjoin a Listed Building and site is not within or adjoins a Conservation Area Heritage assets Comments Chatterton / Strongstry Conservation Area situated 300m to the west of the site Landscape value low landscape impact Comments Settled Valleys. The independent landscape study concluded that the site is suitable for development with mitigation. Land contamination potential contamination issues or known issues but capable of remediation Comments Potential land contamination on a large part of the site if entirely within or partly within a Mineral Safeguarding Area or surface coal area Mineral sterilisation Comments May require further site investigation Land instability if no known issues and situated in a low risk development area Comments

16 August 2018 Page 678 of 1050

Proximity to dangerous structures not within any HSE consultation zones
Comments
Bad neighbour site in residential or retail area
Comments
Constraints due to utilities no known utilities infrastructure on site
Comments Waste water infrastructure under the lane, not affecting the development
ACHIEVABILITY
xtra costs of development if significant extra costs required
omments New vehicular access. Land contamination report. Flood risk assessment. Ecological impact assessment. Demolition of derelict mill.
Market are high value market area (£190 to £210/sqm)
omments
CONCLUSION
vailability summary Available now
The landowners submitted a planning application for the conversion of the mill into 25 apartments in 2004, and renewed an interest to develop the site (email received in January 2017).
uitability summary Suitable in medium to long term
Planning permission was granted in 2004 for the conversion of the mill into 25 apartments (ref 2004/513). However, the vehicular access is a significant constraint for the development of the site. The site is also identified as a Woodland Stepping Stone Habitat and therefore the area available for development has been reeduced by 50% to allow protection of the habitat. It is considered that the site can become suitable in the medium term subject to the access being improved, the woodland habitat being preserved and if it is demonstrated that there are no flood risk issues to the proposed residential units.
Tability and achievability summary Achievable now
Significant extra costs have been identified with the development of the site (e.g. demolition costs, creation/improvement of the vehicular access). However the site is within a high value market area, therefore the development can still be viable. It is considered that the site can be developed quickly once the constraints have been addressed.
onclusion Developable in the medium to long term (within 6 to 10 years, or after 10 years)
The site is considered to be available as the landowner submitted a planning application for the conversion of the mill into 25 apartments in 2004 and renewed an interest in developing the site in January 2017. The site can become suitable if the vehicular access is improved or if a new access is created. The woodland habitat should also be preserved and the flood risk should be adequately mitigated. The development is considered viable as the site is situated in a high market value area. Overall, the site is developable in the medium term.

16 August 2018 Page 679 of 1050

Delivery (next 5 years) 0 Delivery (6 to 10 years) 11

11 Delivery (11 to 15 years)

0

16 August 2018 Page 680 of 1050

GENERAL INFORMATION	
Site Ref SHLAA16272 Most Recent Source Officer suggestion Site Gross Area (ha)	3.9
Site Name Land south of Chatterton Old Lane, Stubbins	
Greenfield versus Brownfield Greenfield Designations None	
Site Location - Urban Area, Countryside or Green Belt Green Belt adjoining the urban area	100
Current Land Use Grazing land	5.5
Characteristics of the site reducing the development area Flood zone 3 (0.03ha)	Saptem (19 Eq.
Area available for development 3.8 Net Development Area (ha) 2.85 Density 30 dwellings per hectare	Crown Copyright. Licence no.: 100023294
Yield calculated 85 Yield proposed by applicant Current planning permission	
AVAILABILITY	
Land ownership multiple ownership	
Comments Private ownerships (1 Land Title)	
Intentions of landowner developer/landowner willing to deliver residential units in the short term (next 5 years)	
Comments The landowners have expressed an interest to develop the land for residential development (letter received 02.12.16)	
Legal constraints / ownership issues no legal or ownership constraints known	
Comments	
SUITABILITY	
Topography gradient present but can be mitigated	
Comments Site sloping down westwards.	
Vehicular access access requires improvements	
Comments Potential access off Bolton Road North or Chatterton Road requiring demolition of boundary wall	
Distance to strategic road network within 1.5km (approximately 1 mile)	
Comments 260m to M66 junction	
Access by public transport high frequency bus service (half hourly or more frequent) within 400m (0.24 miles)	
Comments Site adjoining bus stop on Bolton Road North with various services	
Access to primary school access within 500m (0.31 miles)	

16 August 2018 Page 681 of 1050

Comments Stubbins primary school situated on the other side of Bolton Road North
Access to secondary school access within 5km (approximately 3 miles)
Comments 3.4 km to Woodhey High School and 3721m to Haslingden High School Specialist Arts College
Access to GP surgery access within 3km (1.8 miles)
Comments 1.5km to nearest GP in Ramsbottom
Access to a local centre or convenience shop access within 1.5km (approximately 1 mile)
Comments 820m to Edenfield local centre and 1.7km to Morrisons in Ramsbottom
Access to a park or play area access within 300m (0.18 miles)
Comments Recreation ground off Chatterton Road
Flood risk less than 50% in flood zone 2 or affected by medium surface water flood risk
Comments Less than 10% of the site within flood zone 3 and 2. Less than 10% of the site at high and medium risk of surface water flooding
Ecological value not located in or adjacent to a Biological Heritage Site, Local Geodiversity Site or Core Area or Stepping Stone areas
Comments
Recreational value no recreational value
Recreational value comme
Heritage assets site within or adjoins a Conservation Area
Comments Within Strongstry / Chatterton Conservation Area
Landscape value low landscape impact
Comments Within Settled Valleys
Land contamination no known issues
Comments
Mineral sterilisation if entirely within or partly within a Mineral Safeguarding Area or surface coal area
Comments May require further site investigation
Land instability if no known issues and situated in a low risk development area
Comments
Proximity to dangerous structures not within any HSE consultation zones
Comments

16 August 2018 Page 682 of 1050

Bad neighbour site in mixed-use area (employment and residential area)
Comments Site bordered by the A676 to the east with Stubbins Primary School on the other side of the road, a mix of residential and employment use to the west, and residential properties to the north and south
Constraints due to utilities no known utilities infrastructure on site
Comments
ACHIEVABILITY
Extra costs of development if some extra costs required
Comments Land engineering works to flatten the site. Vehicular access improvement. Flood risk assessment. Heritage impact assessment.
Market are high value market area (£190 to £210/sqm)
Comments
CONCLUSION
Availability summary Available now
Justification The landowners are willing to release the site for development.
Suitability summary Suitable in medium to long term
The site slopes down westwards and is likely to require land engineering works prior to development. The vehicular access will involve the destruction of a part of the boundary wall either on Bolton Road North or Chatterton Road. There is good access to a primary school and recreation ground, but other services such as the GP surgery, local shops and secondary school are situated further away. A small part of the site is within flood zone 3 and 2 and also, another area of the site to the west is at high and medium risk of surface water flooding. A flood risk assessment is therefore required. The site is situated within the Chatterton / Strongstry Conservation Area, thus an heritage impact assessment will be needed to ensure the development will be sympathetic with the character of the local area. There is an active business within Chatterton Mill however it is located behind a row of terraces and is unlikely to affect the amenity of future residents. The site can become suitable in the medium term if the issues identified above are adequately addressed.
Viability and achievability summary Achievable in medium to long term
Justification Extra costs have been identified, however the site is within a high value market area, therefore the development is considered viable. No developer has expressed an interest, so the deliverability is likely to be within the medium to long term.
Conclusion Developable in the medium to long term (within 6 to 10 years, or after 10 years)
Justification The site is currently available and can become suitable if the constraints identified are adequately addressed (e.g. vehicular access, flood risk). The development is considered viable and achievable in the medium to long term.
Delivery (next 5 years) 0 Delivery (6 to 10 years) 60 Delivery (11 to 15 years) 25

16 August 2018 Page 683 of 1050

GENERAL INFORMATION

Site Ref SHLAA16274 Most Recent Source SHLAA 2015		Site Gross Area (ha)	9.16
Site Name Land at Alder Bottom / Great Hey Clough, Edenfield			1 No. 3/8;
Greenfield versus Brownfield Greenfield	Designations None		
Site Location - Urban Area, Countryside or Green Belt Green Belt NOT	adjoining the urban area		
Current Land Use Grassland and wooded area			de l
- ·	te in a Biological Heritage Site and Stepping Stone Habitat	approximately 25% within	
Area available for development 6.4 Net Development Area (ha)	4.8 Density 30 dwellings per	hectare	Crown Copyright. Licence no.: 100023294
Yield calculated 144 Yield proposed by applicant Cur	rent planning permission \Box		
	AVAILABILITY		
Land ownership multiple ownership			
Comments Private ownerships (1 Land Title)			
Intentions of landowner intentions unknown or not willing to release t	he site		
Comments Intentions unknown			
Legal constraints / ownership issues no legal or ownership constraints	known		
Comments			
	SUITABILITY		
Topography gradient present but can be mitigated			
Comments Land sloping down westward			
Vehicular access a major constraint and significant new infra	structure is required		
Comments Poor access via a single narrow lane. Current access cannot	sustain such a large development		
Distance to strategic road network within 1.5km (approximately 1 mil	e)		
Comments 1.5km to M66 junction			
Access by public transport no bus services within 400m (0.24 miles)			
Comments 925m to bus stop on Bury Road			
Access to primary school access within 1.5km (approximately 1 mile)			

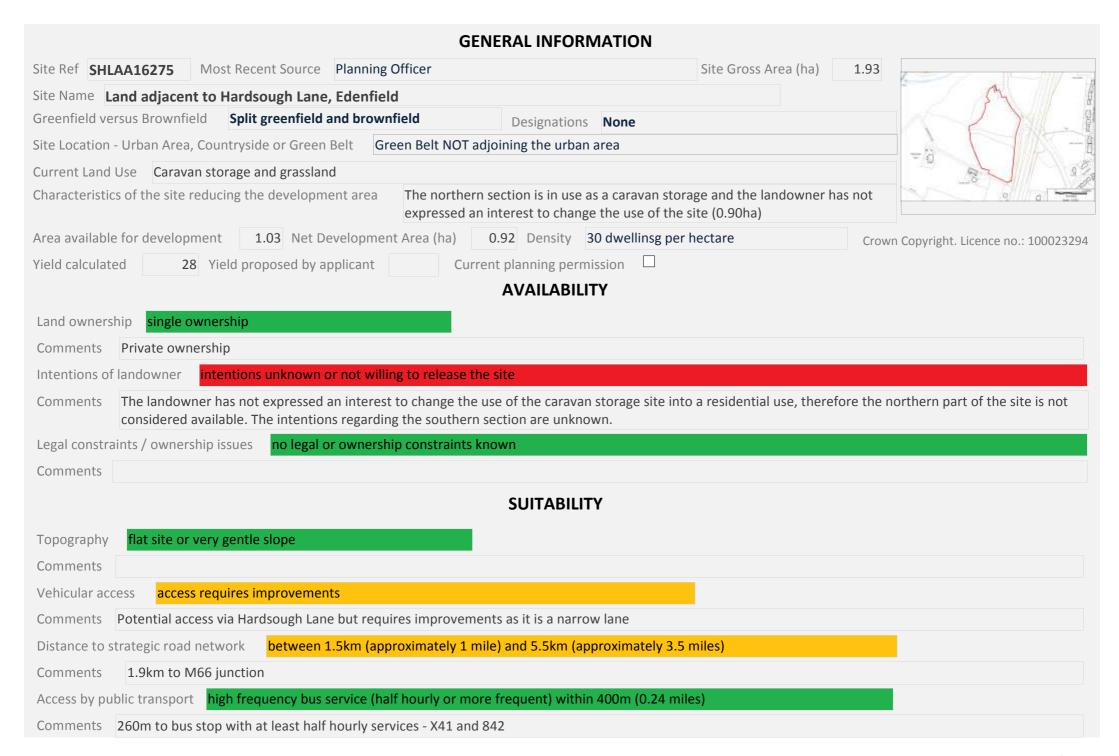
16 August 2018 Page 684 of 1050

Comments 1050m to Stubbins Primary School
Access to secondary school access within 5km (approximately 3 miles)
Comments 3600m to Haslingden High School Specialist Arts College
Access to GP surgery no access within 3km (1.8 miles)
Comments 3.4km to nearest GP in ramsbottom
Access to a local centre or convenience shop access within 1.5km (approximately 1 mile)
Comments 780m to Edenfield local centre
Access to a park or play area access within 1.5km (approximately 1 mile)
Comments 920m to nearest play area
Flood risk less than 50% in flood zone 2 or affected by medium surface water flood risk
Comments High and medium risk of surface water flooding along Great Hey Clough
Ecological value located in a Biological Heritage Site, Local Geodiversity Site or Core Area or Stepping Stone areas
Comments 5% of the site within Grey Hey Clough or Alder Bottom Bank BHS (and Woodland Core Area). Approximately 25% of the site is also within a woodland Stepping Stone Habitat.
Recreational value presence of Public Rights Of Way or informal use
Recreational value comme Public right of way along the southern site boundary and also going through the site
Heritage assets site does not contain or adjoin a Listed Building and site is not within or adjoins a Conservation Area
Comments Within 130m to the Railway Viaduct in Lumb (listed building grade II) and within 150m to Chatterton / Strongstry Conservation area
Landscape value low landscape impact
Comments Settled Valleys
Land contamination potential contamination issues or known issues but capable of remediation
Comments Potential land contamination
Mineral sterilisation not within a Mineral Safeguarding Area or surface coal area
Comments
Land instability if no known issues and situated in a low risk development area
Comments
Proximity to dangerous structures not within any HSE consultation zones

16 August 2018 Page 685 of 1050

Comments
Bad neighbour site in residential or retail area
Comments
Constraints due to utilities no known utilities infrastructure on site
Comments
ACHIEVABILITY
Extra costs of development if significant extra costs required
Vehicular access improvement. Ecological impact assessment. Heritage impact assessment. Land contamination survey. Flood risk assessment. Difficult to access local services.
Market are high value market area (£190 to £210/sqm)
Comments
CONCLUSION
Availability summary Available in medium to long term
Justification The intentions of the landowners are unknown, so the site is not currently available but can become available in the long term.
Suitability summary Not suitable
Justification The site is isolated from local services, utilities services and public transport, it is therefore not situated in a sustainable location. The site has also significant ecological value as it hosts a Biological heriatge Site and a woodland Stepping Stone Habitat. The site is not suitable for a housing development.
Viability and achievability summary Achievable in medium to long term
Justification Significant extra costs have been identified, but since the site is within a high value market it can still be considered viable. No developer has expressed an interest in developing the site, therefore the deliverability is likely to be within the medium to long term.
Conclusion Not developable or not to be included in the SHLAA
Justification The site is not currently available and it is also not considered suitable for a housing development as it is not situated in a sustainable location. The site is not developable.
Delivery (next 5 years) 0 Delivery (6 to 10 years) 0 Delivery (11 to 15 years) 0

16 August 2018 Page 686 of 1050



16 August 2018 Page 687 of 1050

Access to primary school access within 1.5km (approximately 1 mile)
Comments Within 600m to Edenfield CoE primary school
Access to secondary school access within 5km (approximately 3 miles)
Comments 1.6km to Haslingden High School
Access to GP surgery no access within 3km (1.8 miles)
Comments 3.3km to GP practice in Haslingden and 4km to GP surgery in Ramsbottom
Access to a local centre or convenience shop access within 1.5km (approximately 1 mile)
Comments 1.2km to Edenfield local centre
Access to a park or play area access within 1.5km (approximately 1 mile)
Comments 1.3km to playing pitch at Exchange Street. The former playing pitch at Ewood Bridge is not in active use.
Flood risk flood zone 1 or low surface water flood risk
Comments
Ecological value located in a Biological Heritage Site, Local Geodiversity Site or Core Area or Stepping Stone areas
Comments Grassland Stepping Stone Habitat within the northern section of the site. Grassland, woodland and wetland and heath corridor in the southern half of the site
Recreational value no recreational value
Recreational value comme Public right of way on Hardsough Lane but not going through the site
Heritage assets site does not contain or adjoin a Listed Building and site is not within or adjoins a Conservation Area
Comments No listed buildings in the vicinity and Irwell Vale Conservation Area is situated 300m away
Landana valva Landana Surant
Landscape value low landscape impact
Comments The site is within Settled Valley landscape character type
Comments The site is within Settled Valley landscape character type
Comments The site is within Settled Valley landscape character type Land contamination potential contamination issues or known issues but capable of remediation
Comments The site is within Settled Valley landscape character type Land contamination potential contamination issues or known issues but capable of remediation Comments Potential contamination in the northern section
Comments The site is within Settled Valley landscape character type Land contamination potential contamination issues or known issues but capable of remediation Comments Potential contamination in the northern section Mineral sterilisation not within a Mineral Safeguarding Area or surface coal area
Comments The site is within Settled Valley landscape character type Land contamination potential contamination issues or known issues but capable of remediation Comments Potential contamination in the northern section Mineral sterilisation not within a Mineral Safeguarding Area or surface coal area Comments

16 August 2018 Page 688 of 1050

omments
ad neighbour site in residential or retail area
omments Site within the countryside and surrounded by fields with isloated houses
onstraints due to utilities presence of utilities infrastructure on site that can affect development
omments Waste water infrastructure going through the site
ACHIEVABILITY
tra costs of development i <mark>f some extra costs required</mark>
mments Ecological impact assessment, vehicular access improvements
arket are high value market area (£190 to £210/sqm)
mments Attractive area although very close to the motorway
CONCLUSION
ailability summary Available in medium to long term
Available in medium to long term The northern half of the site is in use as a caravan storage yard and the landowner has not expressed an interest to change the use of the site, therefore this section is not considered available for a housing development. The intentions of the landonwer owning the southern half of the site are unknown. This section become available in the long term.
The northern half of the site is in use as a caravan storage yard and the landowner has not expressed an interest to change the use of the site, therefore this section is not considered available for a housing development. The intentions of the landonwer owning the southern half of the site are unknown. This section
The northern half of the site is in use as a caravan storage yard and the landowner has not expressed an interest to change the use of the site, therefore this section is not considered available for a housing development. The intentions of the landonwer owning the southern half of the site are unknown. This section become available in the long term.
The northern half of the site is in use as a caravan storage yard and the landowner has not expressed an interest to change the use of the site, therefore this section is not considered available for a housing development. The intentions of the landonwer owning the southern half of the site are unknown. This section is not considered available in the long term. Suitable in medium to long term
The northern half of the site is in use as a caravan storage yard and the landowner has not expressed an interest to change the use of the site, therefore this section is not considered available for a housing development. The intentions of the landonwer owning the southern half of the site are unknown. This section is not considered available in the long term. Suitable in medium to long term The site can become suitable for development provided that the vehicular access is improved and subject to an ecological impact assessment.
The northern half of the site is in use as a caravan storage yard and the landowner has not expressed an interest to change the use of the site, therefore this section is not considered available for a housing development. The intentions of the landonwer owning the southern half of the site are unknown. This section become available in the long term. Suitable in medium to long term The site can become suitable for development provided that the vehicular access is improved and subject to an ecological impact assessment. Achievable in medium to long term Achievable in medium to long term
The northern half of the site is in use as a caravan storage yard and the landowner has not expressed an interest to change the use of the site, therefore this section is not considered available for a housing development. The intentions of the landonwer owning the southern half of the site are unknown. This section become available in the long term. Suitable in medium to long term Stification The site can become suitable for development provided that the vehicular access is improved and subject to an ecological impact assessment. Achievable in medium to long term The site is situated in an attractive area and is considered viable.

16 August 2018 Page 689 of 1050

GENERAL INFORMATION

Site Ref SHLAA16277 Most Recent Source Call for sites 2016 (CFDS73) Site Gross Area (ha)	0.72	
Site Name Former Haslingden Football Club, Ewood Bridge	(6.4)	0
Greenfield versus Brownfield Greenfield Designations Recreation Areas		F-77
Site Location - Urban Area, Countryside or Green Belt Green Belt NOT adjoining the urban area	74b)	[
Current Land Use Former football ground	E 7/ (
Characteristics of the site reducing the development area Flood zone 3		
Area available for development 0.52 Net Development Area (ha) 0.46 Density 30 dwellings per hectare	Crown Copyright.	Licence no.: 100023294
Yield calculated 14 Yield proposed by applicant Current planning permission		
AVAILABILITY		
Land ownership single ownership		
Comments Private owner		
Intentions of landowner developer/landowner willing to deliver residential units in the short term (next 5 years)		
Comments The landowner has expressed an interest to develop the site for residential use during the call for sites 2016.		
Legal constraints / ownership issues no legal or ownership constraints known		
Comments		
SUITABILITY		
Topography flat site or very gentle slope		
Comments		
Vehicular access good access or adjacent to road		
Comments Access off Blackburn Road		
Distance to strategic road network within 1.5km (approximately 1 mile)		
Comments 1.3km to A56 junction (Tesco roundabout)		
Access by public transport high frequency bus service (half hourly or more frequent) within 400m (0.24 miles)		
Comments 55m to bus stop with 2 services - 842 and X41		
Access to primary school access within 1.5km (approximately 1 mile)		

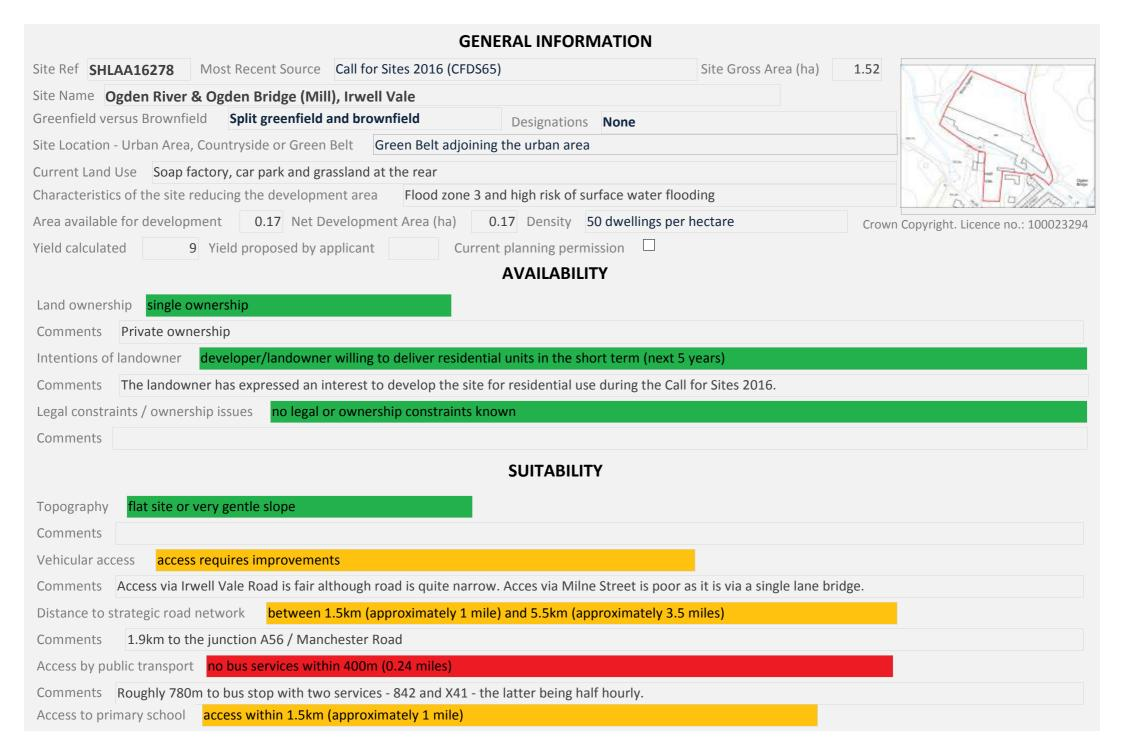
16 August 2018 Page 690 of 1050

Comments 1.1km to Edenfield Church of England Primary School
Access to secondary school access within 1.5km (approximately 1 mile)
Comments 1km to Haslingden High School
Access to GP surgery access within 3km (1.8 miles)
Comments 2.9km to Haslingden Medical Centre and 4km to Rawtenstall Primary Care Trust
Access to a local centre or convenience shop no access within 1.5km (approximately 1 mile)
Comments 1.6km to Edenfield local centre and Helmshore local centre
Access to a park or play area access within 1.5km (approximately 1 mile)
Comments 900m to playground on Clod Lane
Flood risk more than 50% in flood zone 2 or affected by medium surface water flood risk, or more than 10% in flood zone 3 or affected by high surface water flood risk
The whole of the site is within flood zone 2. The part of the site affected by flood zone 3 has been excluded from the area available for development. More than 50% of the site is also affected by surface water flooding (1 in a 1000 years event)
Ecological value adjacent to a SSSI, LNR, Biological Heritage Site, Local Geodiversity Site or Core Area or Stepping Stone areas
Comments Adjacent (other side of the railway) to the Blackburn Road Pasture BHS
Recreational value site within or contains park, play area or playing pitch currently in use
Recreational value comme Former playing pitch not currently in use, but the Playing Pitch Strategy requires a replacement provision.
Heritage assets site contains or adjoins a Listed Building
Comments Ashenbottom Farm House on the other side of the road and Ewood Hall within 110m
Landscape value low landscape impact
Comments Site within Settled Valley Character Type. The landscape assessment study concluded that the site is suitable for development with mitigation.
Land contamination no known issues
Comments
Mineral sterilisation if entirely within or partly within a Mineral Safeguarding Area or surface coal area
Comments May require further site investigation
Land instability if no known issues and situated in a low risk development area
Comments
Proximity to dangerous structures not within any HSE consultation zones

16 August 2018 Page 691 of 1050

Comments
Bad neighbour site in mixed-use area (employment and residential area)
Comments Sewer treatment work to the south west generating bad smell. Employment site to the north.
Constraints due to utilities no known utilities infrastructure on site
Comments
ACHIEVABILITY
Extra costs of development if significant extra costs required
The whole of the site is affected by flood risk from the river (zone 2), plus more than 50% of the site affected by surface water flood risk. Significant mitigation measures are required. A replacement playing pitch will be required within the local area.
Market are high value market area (£190 to £210/sqm)
Comments
CONCLUSION
Availability summary Available now
Justification The landowner has expressed the interest to develop the site immediately for residential use.
Suitability summary Not suitable
Over 80% of the site is affected by flood risk from the river (flood zone 2) and half of the site is affected by surface water flooding (1 in a 1000 years event). Any application would need to be subject to the Exception Test. Tha Playing Pitch Strategy recommends that the site should not be released for development unless it can be demonstrated that the current deficit of football pitches is addressed.
Viability and achievability summary Achievable in medium to long term
The site is situated in a high value market area, however significant mitigation measures are required to reduce the flood risk associated with the site. The development would also require a replacement playing pitch to be provided within the local area.
Conclusion Not developable or not to be included in the SHLAA
The site is not developable due to the high risk of flooding from the river and from surface water and considering the findings of the Playing Pitch Strategy.
Delivery (next 5 years) 0 Delivery (6 to 10 years) 0 Delivery (11 to 15 years) 0

16 August 2018 Page 692 of 1050



16 August 2018 Page 693 of 1050

Comments 1190m to Edenfield Church of England School
Access to secondary school access within 5km (approximately 3 miles)
Comments 1800m to Haslingden High School Specialist Arts College
Access to GP surgery no access within 3km (1.8 miles)
Comments 4360m to nearest GP
Access to a local centre or convenience shop no access within 1.5km (approximately 1 mile)
Comments 2.3km to Tesco at Syke Side
Access to a park or play area access within 1.5km (approximately 1 mile)
Comments 1055m to nearest play area
Flood risk more than 50% in flood zone 2 or affected by medium surface water flood risk, or more than 10% in flood zone 3 or affected by high surface water flood risk
Comments The mill is in flood zone 3 and almost the entirety of the site is in flood zone 2.
Ecological value adjacent to a SSSI, LNR, Biological Heritage Site, Local Geodiversity Site or Core Area or Stepping Stone areas
Comments Adjoins a woodland Stepping Stone Habitat
Recreational value no recreational value
Recreational value comme
Heritage assets site contains or adjoins a Listed Building
Comments Site partly within Irwell Vale Conservation Area and adjoins Listed Buildings on Aitken Street
Landscape value low landscape impact
Comments Settled valleys
Land contamination potential contamination issues or known issues but capable of remediation
Comments
Mineral sterilisation if entirely within or partly within a Mineral Safeguarding Area or surface coal area
Comments May require further site investigation
Land instability if no known issues and situated in a low risk development area
Comments
Proximity to dangerous structures not within any HSE consultation zones
Comments

16 August 2018 Page 694 of 1050

Bad neighbo	our site in residential or retail area
Comments	Residential area to the south and open space to the west, north and east. Although the sewage water treatment is situated to the east.
Constraints (due to utilities presence of utilities infrastructure on site that can affect development
Comments	Presence of waste water infrastructure on site
	ACHIEVABILITY
Extra costs of	f development if significant extra costs required
Comments	Flood risk mitigation. Demolition of mill. Good design to reflect the presence of the Conservation Area.
Market are	high value market area (£190 to £210/sqm)
Comments	
	CONCLUSION
Availability su	ummary Available now
ustification	The site is available for a residential development. Outline application for demolition of the mill and erection of 41 dwellings withdrawn (X/2006/411)
uitability su	mmary Not suitable
ustification	The site is not suitable for a housing development due to the high risk of flooding from the river Ogden and from surface water. The site is also isolated from local services. Any application for the site would be subject to the Exception Test.
iability and	achievability summary Not achievable
ustification	Marginal viability due to the cost of flood risk mitigation.
Conclusion	Not developable or not to be included in the SHLAA
ustification	The site is not developable due to the high risk of flooding from the river and from surface water.
elivery (nex	at 5 years) 0 Delivery (6 to 10 years) 0 Delivery (11 to 15 years) 0

16 August 2018 Page 695 of 1050

GENERAL INFORMATION

Site Ref SHLAA16279 Most Recent Source Officer Suggestion Site Gross Area (ha) 0.67
Site Name To the rear of Irwell Vale Mill
Greenfield versus Brownfield Greenfield Designations None
Site Location - Urban Area, Countryside or Green Belt Green Belt NOT adjoining the urban area
Current Land Use Grassland
Characteristics of the site reducing the development area None
Area available for development 0.67 Net Development Area (ha) 0.6 Density 30 dwellings per hectare Crown Copyright. Licence no.: 100023294
Yield calculated 18 Yield proposed by applicant Current planning permission
AVAILABILITY
Land ownership multiple ownership
Comments Private ownerships (1 Land Title)
Intentions of landowner landowner willing to sell the site or to deliver residential units in the medium to long term
Comments The landowner is interested in selling the land.
Legal constraints / ownership issues covenant on the use of the site or other issues constraining the availability of the site for development
Comments There is a covenant on the land title restricting the erection of buildings on land.
SUITABILITY
Topography flat site or very gentle slope
Comments
Vehicular access access requires improvements
Comments Potential access from Irwell vale Road (narrow road)
Distance to strategic road network between 1.5km (approximately 1 mile) and 5.5km (approximately 3.5 miles)
Comments 1.6km to A56 / Manchester Road junction
Access by public transport no bus services within 400m (0.24 miles)
Comments Within 730m to bus stop with an half-hourly service (X41) as well as 842
Access to primary school access within 1.5km (approximately 1 mile)

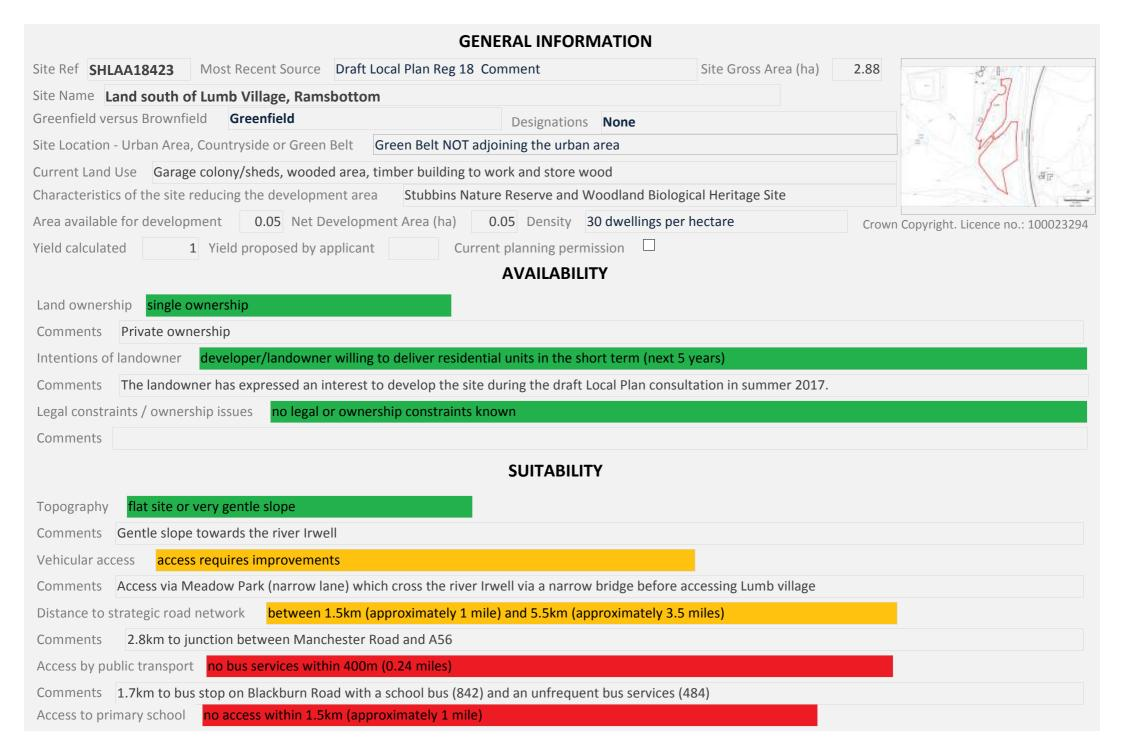
16 August 2018 Page 696 of 1050

Comments 1140m to Edenfield Church of England School
Access to secondary school access within 5km (approximately 3 miles)
Comments 1700m to Haslingden High School Specialist Arts College
Access to GP surgery no access within 3km (1.8 miles)
Comments 4640m to nearest GP
Access to a local centre or convenience shop no access within 1.5km (approximately 1 mile)
Comments 2km to shops on Broadway Avenue
Access to a park or play area access within 1.5km (approximately 1 mile)
Comments 940m to nearest play area
Flood risk less than 50% in flood zone 2 or affected by medium surface water flood risk
Comments About a third of the site is within flood zone 2
Ecological value not located in or adjacent to a Biological Heritage Site, Local Geodiversity Site or Core Area or Stepping Stone areas
Comments Woodland corridor
Recreational value presence of Public Rights Of Way or informal use
Recreational value comme Public righ of way goes through the site
Heritage assets site contains or adjoins a Listed Building
Comments Adjoins the curtilage of Lower Cockham Farm and Barn (Listing building grade II)
Landscape value high landscape impact
Comments Settled Valleys, however the landscape study concluded that the site is not suitable for development on landscape grounds
Land contamination potential contamination issues or known issues but capable of remediation
Comments Potential land contamination
Mineral sterilisation if entirely within or partly within a Mineral Safeguarding Area or surface coal area
Comments May require further site investigation
Land instability if no known issues and situated in a low risk development area
Comments
Proximity to dangerous structures not within any HSE consultation zones
Comments

16 August 2018 Page 697 of 1050

Bad neighbour site in mixed-use area (employment and residential area)	
Comments Sewage treatment work to the east, employment site to the south (being considered for hosuing use) agricultural land to the north	
Constraints due to utilities presence of utilities infrastructure on site that can affect development	
Comments	
ACHIEVABILITY	
Extra costs of development if some extra costs required	
Comments Vehicular access improvements, flood risk mitigation, heritage and landscape impact assessment	
Market are high value market area (£190 to £210/sqm)	
Comments	
CONCLUSION	
Availability summary Not available	
Justification The landowner said that there is a covenant restricting the erection of buildings on the land. The site is not considered available for a housinf development.	
Suitability summary Not suitable	
The site is isolated from local services and does not have a good access to a bus service. The site is tehrefore not situated in a sustainable location. It is also affected by risk of flooding from the River Irwell. A potential development is likely to affect the setting of the Lower Cockham Farm and Barn and has stong landscape value. The site is not consideed suitable for a residential scheme.	
Viability and achievability summary Not achievable	
Justification Extra costs have been identified to develop the site, but since the site is within a high value market area, the development is ocnsidered viable. No developer has expressed an interest and there is a legal issue with covenants thereofre the site is not considered achievable.	
Conclusion Not developable or not to be included in the SHLAA	
The land is not available and not suitable for a housing development (e.g. flood risk, site isloated frrom local services, affect the settings od liste buildings, high landscpae value). Also, the development is not cosnidered achievable mainly due to a restrictive covenant on the land.	
Delivery (next 5 years) 0 Delivery (6 to 10 years) 0 Delivery (11 to 15 years) 0	

16 August 2018 Page 698 of 1050



16 August 2018 Page 699 of 1050

Comments 2.9km to Edenfield Primary School and 3.3km to 3.4km to Broadway Primary School
Access to secondary school access within 5km (approximately 3 miles)
Comments 2.5km to Haslingden High School
Access to GP surgery no access within 3km (1.8 miles)
Comments 4.3km to Haslingden GP surgery and 6.4km to Ramsbottom GP surgery
Access to a local centre or convenience shop no access within 1.5km (approximately 1 mile)
Comments 3.5km to Edenfield shopping area and 3.1km to Helmshore shopping area on Broadway
Access to a park or play area no access within 1.5km (approximately 1 mile)
Comments 2.4km to play area off Clod Lane
Flood risk more than 50% in flood zone 2 or affected by medium surface water flood risk, or more than 10% in flood zone 3 or affected by high surface water flood risk
Comments Parts of the site within flood zone 3 alonr the river Irwell and 75% of the site within flood zone 2. Also, parts of the site are at high risk of surface water flooding.
Ecological value located in a Biological Heritage Site, Local Geodiversity Site or Core Area or Stepping Stone areas
Comments The whole site except from a small part within the northern section is within Stubbins Nature Reserve and Woodland Biological Heritage Site
Recreational value no recreational value
Recreational value comme Private land with no public rights of way
Heritage assets site does not contain or adjoin a Listed Building and site is not within or adjoins a Conservation Area
Comments Several designated heritage assets (grade II) are in proximity to the site including Lumb Old Hall, the Railway Viaduct and Lumb Bridge.
Landscape value low landscape impact
Comments The site is situated within the Settled Valley Landscape Character Type and within the valley of the River Irwell.
Land contamination potential contamination issues or known issues but capable of remediation
Comments There are some potential land contamination due the historic use of the land.
Mineral sterilisation if entirely within or partly within a Mineral Safeguarding Area or surface coal area
Comments May require further site investigation
Land instability if no known issues and situated in a low risk development area
Comments
Proximity to dangerous structures not within any HSE consultation zones
Comments

16 August 2018 Page 700 of 1050

Bad neighbour site in residential or retail area
Comments The site is within the countryside and situated to the south of residential properties.
Constraints due to utilities no known utilities infrastructure on site
Comments No known utilities infrastructure on the site. There might be some issues regarding connection to existing infrastructure due to the remoteness of the site.
ACHIEVABILITY
Extra costs of development if some extra costs required
Comments Access improvements, flood risk mitigation, contamination survey and potential land decontamination works
Market are high value market area (£190 to £210/sqm)
Comments Attractive area of the Borough
CONCLUSION
Availability summary Available now
Justification The landowner expressed an interest to develop the land for residential use during the draft Local Plan consultation in summer 2017.
Suitability summary Not suitable
The site is wooded and is situated within Stubbins Nature Reserve and Woodland Biological Heritage Site. Three quarters of the site are within the flood risk zone 2. Also, the site is located far away from local services and there is no access to public transport within 1.7km. The site is not considered to be in a sustainable location. Due to all the reasons listed above, the site is not considered suitable for a residential development.
Viability and achievability summary Achievable in medium to long term
Justification The site is in a high value market area, however extra costs are likely to be incurred in relation to the constraints associated with the site. However, the development is still considered viable.
Conclusion Not developable or not to be included in the SHLAA
The site is available now and is considered viable due its location within a high value market area of the Borough. However, the site is not considered suitable for residential use due to its location within Stubbins Nature Reserve and Woodland Biological Heritage Site, its remoteness and its location within a flood risk zone 2. The site is not considered developable within the plan period.
Delivery (next 5 years) 0 Delivery (6 to 10 years) 0 Delivery (11 to 15 years) 0

16 August 2018 Page 701 of 1050

16 August 2018 Page 702 of 1050

WARD Helmshore

16 August 2018 Page 703 of 1050

GENERAL INFORMATION

Site Ref SHLAA16285 Most Recent Source Call for Sites 2016 (CFDS24) Site Gross Area (ha) 0.58
Site Name Rossendale Golf Club, Haslingden
Greenfield versus Brownfield Greenfield Designations None
Site Location - Urban Area, Countryside or Green Belt Green Belt adjoining the urban area Green Belt adjoining the urban area
Current Land Use Wooded area
Characteristics of the site reducing the development area Wooded area
Area available for development 0.58 Net Development Area (ha) 0.52 Density 30 dwellings per hectare Crown Copyright. Licence no.: 100023294
Yield calculated 15 Yield proposed by applicant Current planning permission
AVAILABILITY
Land ownership single ownership
Comments Private ownership
Intentions of landowner developer/landowner willing to deliver residential units in the short term (next 5 years)
Comments The landowner is willing to release the site for housing in the short term (call for sites 2016)
Legal constraints / ownership issues no legal or ownership constraints known
Comments
SUITABILITY
Topography flat site or very gentle slope
Comments
Vehicular access good access or adjacent to road Comments Access off Greens Lane
Distance to strategic road network within 1.5km (approximately 1 mile)
Comments Within 1km to A56 / Broadway junction
Access by public transport high frequency bus service (half hourly or more frequent) within 400m (0.24 miles)
Comments Adjacent to bus stop outside Haslingden High School using 464 and within 200m to bus stop on Broadway with access to several bus services (including X41)
Access to primary school access within 500m (0.31 miles)

16 August 2018 Page 704 of 1050

Comments Adjacent to St Veronica's RC Primary School
Access to secondary school access within 1.5km (approximately 1 mile)
Comments Adjacent to Haslingden High School Specialist Arts College
Access to GP surgery access within 3km (1.8 miles)
Comments 2480m to nearest GP
Access to a local centre or convenience shop access within 500m (0.31 miles)
Comments Within 400m to local centre in Helmshore
Access to a park or play area access within 1.5km (approximately 1 mile)
Comments 820m to nearest play area
Flood risk flood zone 1 or low surface water flood risk
Comments
Ecological value adjacent to a SSSI, LNR, Biological Heritage Site, Local Geodiversity Site or Core Area or Stepping Stone areas
Comments Woodland area but not identified in the Lancashire Ecological Network
Recreational value presence of Public Rights Of Way or informal use
Recreational value comme Forms part of screening for golf course
Heritage assets site does not contain or adjoin a Listed Building and site is not within or adjoins a Conservation Area
Comments
Landscape value low landscape impact
Comments Independent landscape study indicates the site could be suitable for development with appropriate mitigation
Land contamination no known issues
Comments
Mineral sterilisation not within a Mineral Safeguarding Area or surface coal area
Comments
Land instability if no known issues and situated in a low risk development area
Comments
Proximity to dangerous structures not within any HSE consultation zones
Comments

16 August 2018 Page 705 of 1050

Bad neighbour site in residential or retail area		
Comments		
Constraints due to utilities no known utilities infrastructure on site		
Comments Presence of waste water infrastructure on site but not affecting the development		
ACHIEVABILITY		
Extra costs of development if some extra costs required		
Comments Ecological Impact Assessment.		
Market are high value market area (£190 to £210/sqm)		
Comments		
CONCLUSION		
Availability summary Available now		
Justification The landowner expressed an interest to develop the site via a call for sites in 2016.		
Suitability summary Suitable in medium to long term		
The site is covered by young trees and can become suitable for a housing development subject to an ecological survey. Trees should be retained as far as possible and the loss of trees should be compensated.		
Viability and achievability summary Achievable now		
Justification The development is cosnidered viable and can be delivered in the short-term.		
Conclusion Developable in the medium to long term (within 6 to 10 years, or after 10 years)		
The site is available and can become suitable for a housing development subject to an ecological impact assessment. The development is considered viable and could be developed quickly. Overall, the site is considered developable in the medium term.		
Delivery (next 5 years) 0 Delivery (6 to 10 years) 15 Delivery (11 to 15 years) 0		

16 August 2018 Page 706 of 1050

GENERAL INF	ORMATION	
Site Ref SHLAA16287 Most Recent Source Councillor suggestion	Site Gross Area (ha)	0.35
Site Name Garden at St Veronica Church, Helmshore		
Greenfield versus Brownfield Greenfield Designation	ions None	\$ 51 5
Site Location - Urban Area, Countryside or Green Belt		
Current Land Use Church's garden		
Characteristics of the site reducing the development area TPO area covering the site		
Area available for development 0 Net Development Area (ha) 0 Densi	y 30 dwellings per hectare	Crown Copyright. Licence no.: 100023294
Yield calculated 0 Yield proposed by applicant Current planning	ermission	
AVAILA	BILITY	
Land ownership single ownership		
Comments Private ownership		
Intentions of landowner intentions unknown or not willing to release the site		
Comments Intentions unknown		
Legal constraints / ownership issues no legal or ownership constraints known		
Comments		
SUITAE	ILITY	
Topography flat site or very gentle slope		
Comments		
Vehicular access good access or adjacent to road		
Comments Access off Helmshore Road		
Distance to strategic road network within 1.5km (approximately 1 mile)		
Comments 1.1km to A56/ Manchester Road junction		
Access by public transport high frequency bus service (half hourly or more frequent) v	ithin 400m (0.24 miles)	
Comments 190m to bus stop located on Broadway with access to a number of service service - 11	s, including half-hourly services like X41. Also	o, 70m to bus stop with an hourly bus
Access to primary school access within 500m (0.31 miles)		

16 August 2018 Page 707 of 1050

Comments Adjacent to St Veronica's RC Primary School
Access to secondary school access within 1.5km (approximately 1 mile)
Comments 715m to Haslingden High School Specialist Arts College
Access to GP surgery access within 3km (1.8 miles)
Comments 1800m to nearest GP
Access to a local centre or convenience shop access within 500m (0.31 miles)
Comments 90m to neighbourhood centre
Access to a park or play area access within 1.5km (approximately 1 mile)
Comments 1090m to nearest play area
Flood risk flood zone 1 or low surface water flood risk
Comments
Ecological value not located in or adjacent to a Biological Heritage Site, Local Geodiversity Site or Core Area or Stepping Stone areas
Comments Site protected by TPO
Recreational value no recreational value
Recreational value comme
Heritage assets site does not contain or adjoin a Listed Building and site is not within or adjoins a Conservation Area
Comments St Thomas is a listed building grade II situated approximately 75m to the south west of the site
Landscape value low landscape impact
Comments
Land contamination no known issues
Comments
Mineral sterilisation not within a Mineral Safeguarding Area or surface coal area
Comments
Land instability if no known issues and situated in a low risk development area
Comments
Proximity to dangerous structures not within any HSE consultation zones

16 August 2018 Page 708 of 1050

Comments
Bad neighbour site in residential or retail area
Comments Church, Presbytery, primary school, residential properties and fields of Helmshore Primary School
Constraints due to utilities no known utilities infrastructure on site
Comments
ACHIEVABILITY
Extra costs of development no extra costs to what is normally required (e.g. planning conditions, affordable housing, planning obligations)
Comments Tree survey
Market are high value market area (£190 to £210/sqm)
Comments
CONCLUSION
Availability summary Available in medium to long term
Justification The intentions of the landowner are unknown. The land is not considered available now but can become available in the future.
Suitability summary Not suitable
Justification The site is not considered suitable for a housing development as the whole site is covered by a Tree Preservation Order.
Viability and achievability summary Achievable in medium to long term
Justification The development is considered viable and can be delievred in the medium term.
Conclusion Not developable or not to be included in the SHLAA
Justification The site is not suitable for a housing development as the trees on the site are protected by a TPO area covering the entirety of the site.
Delivery (next 5 years) 0 Delivery (6 to 10 years) 0 Delivery (11 to 15 years) 0

16 August 2018 Page 709 of 1050

GENERAL INFORMATION

Site Ref SHLAA16288 Most Recent Source SHLAA 2015	Site Gross Area (ha)	0.21
Site Name Land Off Curven Edge, Helmshore		
Greenfield versus Brownfield Greenfield Designations Greenland	ds	65
Site Location - Urban Area, Countryside or Green Belt		HELMSHORE
Current Land Use Openspace (grassland and woodland)		
Characteristics of the site reducing the development area Partly wooded (0.03ha)		
Area available for development 0.18 Net Development Area (ha) 0.18 Density 30 dwellings	per hectare	Crown Copyright. Licence no.: 100023294
Yield calculated 5 Yield proposed by applicant Current planning permission		
AVAILABILITY		
Land ownership single ownership		
Comments Public ownership (Rossendale Borough Council)		
Intentions of landowner developer/landowner willing to deliver residential units in the short term (ne	xt 5 years)	
Comments The landowner is willing to release the site for development.		
Legal constraints / ownership issues no legal or ownership constraints known		
Comments		
SUITABILITY		
Topography flat site or very gentle slope		
Comments		
Vehicular access good access or adjacent to road		
Comments Potential access off Curven Edge		
Distance to strategic road network within 1.5km (approximately 1 mile)		
Comments 1.4km to A56/ Manchester Road junction		
Access by public transport medium frequency bus service (hourly) or low frequency (less then hourly) but hourly but have been been been been been been been be	bus service within 400m (0.2	24 miles)
75m to bus stop on Helmshore Road with access to a hourly bus service - 11. 420m away frincluding X41	om a bus stop on Broadway	providing access to a number of services
Access to primary school access within 500m (0.31 miles)		

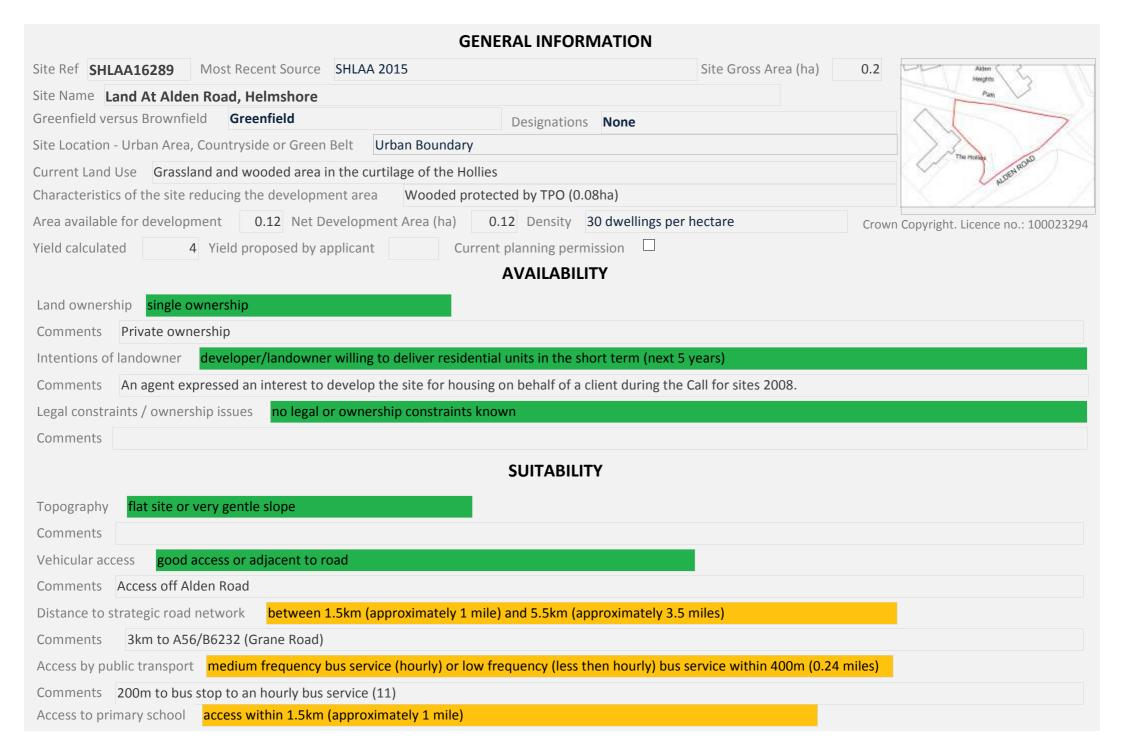
16 August 2018 Page 710 of 1050

Comments 365m to Helmshore Primary School
Access to secondary school access within 1.5km (approximately 1 mile)
Comments 845m to Haslingden High School Specialist Arts College
Access to GP surgery access within 3km (1.8 miles)
Comments 1980m to nearest GP
Access to a local centre or convenience shop access within 500m (0.31 miles)
Comments 335m to Helmshore neighbourhood centre (corner of Helmshore Road and Broadway)
Access to a park or play area access within 1.5km (approximately 1 mile)
Comments 1260m to nearest play area
Flood risk less than 50% in flood zone 2 or affected by medium surface water flood risk
Comments Less than 10% of the site is at high risk of surface water flooding and more than 10% of the site is at medium risk of surface water flooding
Ecological value not located in or adjacent to a Biological Heritage Site, Local Geodiversity Site or Core Area or Stepping Stone areas
Comments
Recreational value presence of Public Rights Of Way or informal use
Recreational value comme Potential informal use by local residents
Heritage assets site contains or adjoins a Listed Building
Comments St Thomas Church (listed building, grade II) is situated on the other side of Helmshore Road, however the development site is behind a row of terraced houses
Landscape value low landscape impact
Comments
Land contamination no known issues
Comments
Mineral sterilisation not within a Mineral Safeguarding Area or surface coal area
Comments
Land instability if no known issues and situated in a low risk development area
Comments
Proximity to dangerous structures not within any HSE consultation zones

16 August 2018 Page 711 of 1050

Comments	
Bad neighbo	ur site in residential or retail area
Comments	
Constraints	due to utilities presence of utilities infrastructure on site that can affect development
Comments	Presence of waste water infrastructure running through the site
	ACHIEVABILITY
Extra costs of	development if some extra costs required
Comments	Flood risk and heritage impact assessments.
Market are	high value market area (£190 to £210/sqm)
Comments	
	CONCLUSION
Availability su	ummary Available now
Justification	The site is in public ownership and is available for development.
Suitability su	mmary Suitable now
Justification	St Thomas Church is a listed building (grade II) situated on the other side of Helmshore Road, thus a heritage impact assessment is recommended although the development will be hidden behind a row of terraced houses along Helmshore Road. The site is partly at high risk of surface water flooding (less than 10%) and partly at medium risk of surface water flooding (more than 10%) therefore a flood risk assessment is recommended. The site is likely to be informally used by local residents for recreational activities. The adjacent land is not proposed for development (situated in a high risk area of surface water flooding) and can continue to be used for recreational purposes. The site is considered suitable for a housing development in the short term.
Viability and	achievability summary Achievable now
Justification	Extra costs have been identified, however the site is within a high value market area and therefore the development is considered viable. No developer has expressed an interest, but due to the small scale of the site, the development is likely to be achievable in the short term.
Conclusion	Deliverable in the next 5 years
Justification	The site is available now and suitable for a housing scheme provided that there will be no impact on the setting of St Thomas Church and the the surface water flood risk are adequately mitigated. The development is considered viable and achievable in the short term.
Delivery (nex	t 5 years) 5 Delivery (6 to 10 years) 0 Delivery (11 to 15 years) 0

16 August 2018 Page 712 of 1050



16 August 2018 Page 713 of 1050

Comments 1170m to Helmshore Primary School
Access to secondary school access within 5km (approximately 3 miles)
Comments 1615m to Haslingden High School
Access to GP surgery access within 3km (1.8 miles)
Comments 2780m to nearest GP
Access to a local centre or convenience shop access within 1.5km (approximately 1 mile)
Comments 1.1km to Helmshore Local Centre
Access to a park or play area no access within 1.5km (approximately 1 mile)
Comments 2120m to nearest play area
Flood risk flood zone 1 or low surface water flood risk
Comments
Ecological value not located in or adjacent to a Biological Heritage Site, Local Geodiversity Site or Core Area or Stepping Stone areas
Comments Site adjoins a woodland coridor. Treed area protected by a Tree Preservation Order.
Recreational value no recreational value
Recreational value comme
Heritage assets site does not contain or adjoin a Listed Building and site is not within or adjoins a Conservation Area
Comments
Landscape value low landscape impact
Comments Industrial Age
Land contamination no known issues
Comments
Mineral sterilisation not within a Mineral Safeguarding Area or surface coal area
Comments
Land instability if no known issues and situated in a low risk development area
Comments
Proximity to dangerous structures not within any HSE consultation zones
Comments

16 August 2018 Page 714 of 1050

Bad neighbour site in residential or retail area	
Comments	
Constraints due to utilities no known utilities infrastructure on site	
Comments	
ACHIEVABILITY	
Extra costs of development no extra costs to what is normally required (e.g. planning conditions, affordable housing, planning obligations)	
Comments	
Market are high value market area (£190 to £210/sqm)	
Comments	
CONCLUSION	
Availability summary Available now	
Justification A call for sites was submitted in 2008. The site is considered available in the short term. A certificate of Lawfulness was approved for the erection of 1 dwelling (2009/0047).	
Suitability summary Not suitable	
Justification The area available for development is reduced to 0.12ha due to the presence of a Tree Preservation Order area. Based on a density of 30 dwellings per hectare, 4 dwellings could be built on the site. The yield being below 5 dwellings, the site should not be assessed as part of the SHLAA.	
Viability and achievability summary Achievable now	
Justification The development is deliverable and can be achieved in the short to medium term.	
Conclusion Not developable or not to be included in the SHLAA	
Justification The area available for development is too small and the site should not be assessed as part of the SHLAA.	
Delivery (next 5 years) 0 Delivery (6 to 10 years) 0 Delivery (11 to 15 years) 0	

16 August 2018 Page 715 of 1050

GENERAL INFORMATION

Site Ref SHLAA16290 Most Recent Source Officer suggestion Site Gross Area (ha) 11.41
Site Name Land south of Alden Road, Helmshore
Greenfield versus Brownfield Greenfield Designations None
Site Location - Urban Area, Countryside or Green Belt Countryside adjoining the urban area
Current Land Use Grassland (fields)
Characteristics of the site reducing the development area HSE Inner and Middle consultations zones for high pressure gas pipeline (9.86ha)
Area available for development 1.55 Net Development Area (ha) 1.39 Density 30 dwellings per hectare Crown Copyright. Licence no.: 100023294
Yield calculated 42 Yield proposed by applicant Current planning permission
AVAILABILITY
Land ownership single ownership
Comments Private ownership (Land registry search)
Intentions of landowner intentions unknown or not willing to release the site
Comments Intentions of landowner unknown.
Legal constraints / ownership issues covenant on the use of the site or other issues constraining the availability of the site for development
Comments Covenants on the development of the site.
SUITABILITY
Topography flat site or very gentle slope
Comments
Vehicular access good access or adjacent to road
Comments Potential access off Alden Road or Helmshore Road
Distance to strategic road network between 1.5km (approximately 1 mile) and 5.5km (approximately 3.5 miles)
Comments 2.2km to A56 junction (Tesco roundabout)
Access by public transport medium frequency bus service (hourly) or low frequency (less then hourly) bus service within 400m (0.24 miles)
Comments 160m to bus stop with an hourly bus service for the northern part of the site but much further for the southern part
Access to primary school access within 1.5km (approximately 1 mile)

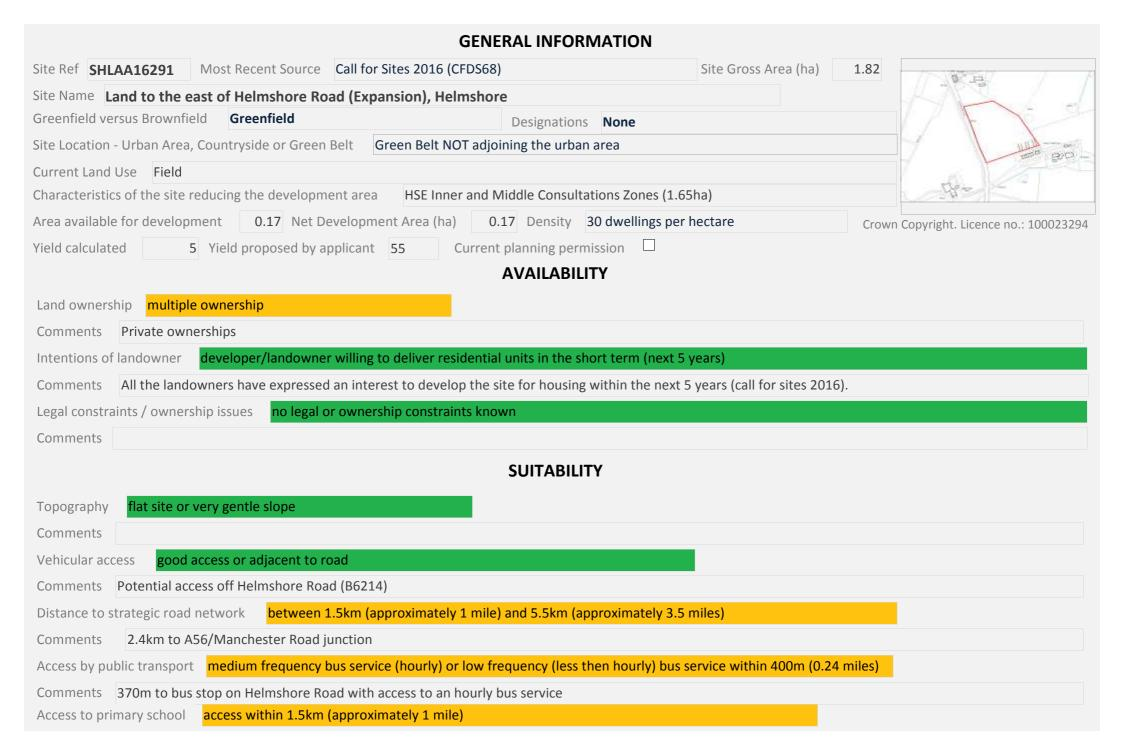
16 August 2018 Page 716 of 1050

Comments 1.2km to Helmshore Primary School and 1.3km to St Veronica's primary School
Access to secondary school access within 5km (approximately 3 miles)
Comments 1.6km to Haslingden High School
Access to GP surgery access within 3km (1.8 miles)
Comments 2.8km to Haslingden Health Centre
Access to a local centre or convenience shop access within 1.5km (approximately 1 mile)
Comments 1.1km to local centre off Broadway
Access to a park or play area access within 300m (0.18 miles)
Comments Small play area on Alden Close within 200m, memorial gardens off Free Lane 800m away
Flood risk less than 50% in flood zone 2 or affected by medium surface water flood risk
Comments Small parts of the site affected by medium and low risk of surface water flooding
Ecological value adjacent to a SSSI, LNR, Biological Heritage Site, Local Geodiversity Site or Core Area or Stepping Stone areas
Comments Ogden Valley (Raven Shore and Lower Cockham) Biological Heritage Site located to the north east of the site. Site adjoins Woodland Stepping Stone Habitat.
Recreational value presence of Public Rights Of Way or informal use
Recreational value comme Footpath going through the site
Heritage assets site does not contain or adjoin a Listed Building and site is not within or adjoins a Conservation Area
Comments
Landscape value high landscape impact
Comments Site within Moorland Hills Character Type and Moorland Fringes / Upland Pastures Character type
Land contamination potential contamination issues or known issues but capable of remediation
Comments Potential contamination on parts of the site
Mineral sterilisation not within a Mineral Safeguarding Area or surface coal area
Comments
Land instability if no known issues and situated in a low risk development area
Comments
Proximity to dangerous structures within inner or middle HSE consultation zones
Comments High pressure gas pipeline intersects the site. There are two gas compounds adjoining the site.

16 August 2018 Page 717 of 1050

Bad neighbo	ur site in residential or retail area
Comments	
Constraints	due to utilities presence of utilities infrastructure on site that can affect development
	The net development area has been reduced to avoid the area of the site intersecting the high pressure gas pipeline. The land registry title states that there are some electricity cables under a grass verge.
	ACHIEVABILITY
Extra costs of	f development if some extra costs required
Comments	There are potential landscape impacts and appropriate mitigation is needed. Flood risk mitigation. Land contamination survey.
Market are	high value market area (£190 to £210/sqm)
Comments	
	CONCLUSION
Availability s	ummary Available in medium to long term
Justification	The intentions of the landowner are unknown. The site can become available in the long term.
Suitability su	mmary Not suitable
Justification	The site is located at the edge of the Helmshore settlement and the accessibility to services is fair for the northern part of the site(amber colour to most services) but the accessibility to services reduces as the site extends to the south. The site is located in sensitive landscape character types (Moorland Hills and Moorland Fringes / Upland Pastures). A landscape assessment is required to understand if the site is suitable for development. The site is situated almost entirely within the HSE middle consultation zone and since the evelopment is for 30 dwellings or more, it is likely that an objection will be raised. Therefore, the HSE Inner and Middle consultation zones have beene xcluded from the area available for development, reducing the potential houses to 42. The site is not considered suitable for a housing development.
Viability and	achievability summary Achievable in medium to long term
Justification	The site is situated in a high value market area, therefore the development is considered viable. A developer has expressed an interest for the site, however the deliverability is likely to be within the medium to long term.
Conclusion	Not developable or not to be included in the SHLAA
Justification	The site is not available but can become available in the long term. The site is not considered suitable for development as almost the entirety of the site is situated within the HSE inner and middle consultation zonesd regarding a high pressure gas pipeline. The site has also a significant landscape value and the southern part of the site is situated far away from local services.
Delivery (nex	tt 5 years) 0 Delivery (6 to 10 years) 0 Delivery (11 to 15 years) 0

16 August 2018 Page 718 of 1050



16 August 2018 Page 719 of 1050

Comments 1320 to Helmshore Primary School
Access to secondary school access within 5km (approximately 3 miles)
Comments 1660m to Haslingden High School
Access to GP surgery access within 3km (1.8 miles)
Comments 2900m to nearest GP
Access to a local centre or convenience shop access within 1.5km (approximately 1 mile)
Comments 1.2km to Helmshore local centre
Access to a park or play area access within 1.5km (approximately 1 mile)
Comments 990m to nearest play area
Flood risk flood zone 1 or low surface water flood risk
Comments
Ecological value not located in or adjacent to a Biological Heritage Site, Local Geodiversity Site or Core Area or Stepping Stone areas
Comments
Recreational value no recreational value
Recreational value comme
Heritage assets site does not contain or adjoin a Listed Building and site is not within or adjoins a Conservation Area
Comments 2 listed properties are situated within a 400m buffer (Snig Hole Cottages and Ravenshore viaduct) but not adjoining the site
Landscape value high landscape impact
Comments Moorland Fringe
Land contamination no known issues
Comments
Mineral sterilisation not within a Mineral Safeguarding Area or surface coal area
Comments
Land instability if no known issues and situated in a low risk development area
Comments
Proximity to dangerous structures within inner or middle HSE consultation zones
Comments A high pressure gas pipeline intersects the western part of the site, along the access road to the site.

16 August 2018 Page 720 of 1050

Bad neighbour site in residential or retail area
Comments
Constraints due to utilities presence of utilities infrastructure on site that can affect development
Comments A high pressure gas pipeline intersects the western part of the site
ACHIEVABILITY
Extra costs of development if some extra costs required
Comments Landscape impact assessment and mitigation.
Market are high value market area (£190 to £210/sqm)
Comments
CONCLUSION
Availability summary Available now
Justification The agent representing the landowner stated in the letter dated 24th March 2016 that the site is available for development.
Suitability summary Not suitable
Local services are not within walking distances from the site, except the nearest play area, thus future residents are likely to rely on the use of their private car to access services and also to commute to work. The site is within the Moorland Fringe landscape character type area which has a significant value. A landscape impact assessment is recommended prior to development. The site also intersects a high pressure gas pipeline, with the majority of the site within the HSE Inner and Middle consultation zones. The area covered by the HSE Inner and Middle consultation zones have been excluded from the area available for development. This leaves a small area of 0.17ha to the east of the site with poor vehicular access. The site is not considered suitable for a housing scheme.
Viability and achievability summary Achievable in medium to long term
Justification Some extra costs have been identified (e.g. landscape impact assessment and mitigation) but since the site is within a high value market area, the development is considered viable. No developer has expressed an interest in developing the site, therefore delivery is expected in the medium term.
Conclusion Not developable or not to be included in the SHLAA
Justification The site is available now. As it has been put forward via a call for Sites in 2016, however it is not considered suitable at present due to the intersection of the site with a high pressure gas pipeline and the landscape value of the site. Overall, the site is not currently considered developable.
Delivery (next 5 years) 0 Delivery (6 to 10 years) 0 Delivery (11 to 15 years) 0

16 August 2018 Page 721 of 1050

GENERAL INFORMATION

Site Ref SHLAA16292 Most Recent Source Call for Sites 2016 (CFDS67) Site Gross Area (ha) 0.33
Site Name Land to the east of Helmshore Road, Helmshore
Greenfield versus Brownfield Greenfield Designations None
Site Location - Urban Area, Countryside or Green Belt Green Belt NOT adjoining the urban area
Current Land Use Field
Characteristics of the site reducing the development area HSE Inner and Middle consultation zones covering the site
Area available for development 0 Net Development Area (ha) 0 Density 30 dwellings per hectare Crown Copyright. Licence no.: 1000233
Yield calculated 0 Yield proposed by applicant 10 Current planning permission
AVAILABILITY
Land ownership multiple ownership
Comments Private ownerships
Intentions of landowner developer/landowner willing to deliver residential units in the short term (next 5 years)
Comments All the landowners have expressed an interest to develop the site for housing within the next 5 years (call for sites 2016).
Legal constraints / ownership issues no legal or ownership constraints known
Comments
SUITABILITY
Topography flat site or very gentle slope
Comments
Vehicular access good access or adjacent to road
Comments Potential access off Helmshore Road or from lane leading to Kenyon Clough House but the latter will require improvement (narrow lane)
Distance to strategic road network between 1.5km (approximately 1 mile) and 5.5km (approximately 3.5 miles)
Comments Approximately 2.5km to A56/ Manchester Road junction
Access by public transport no bus services within 400m (0.24 miles)
Comments 470m to bus stop on Helmshore Road with access to an hourly bus service
Access to primary school no access within 1.5km (approximately 1 mile)

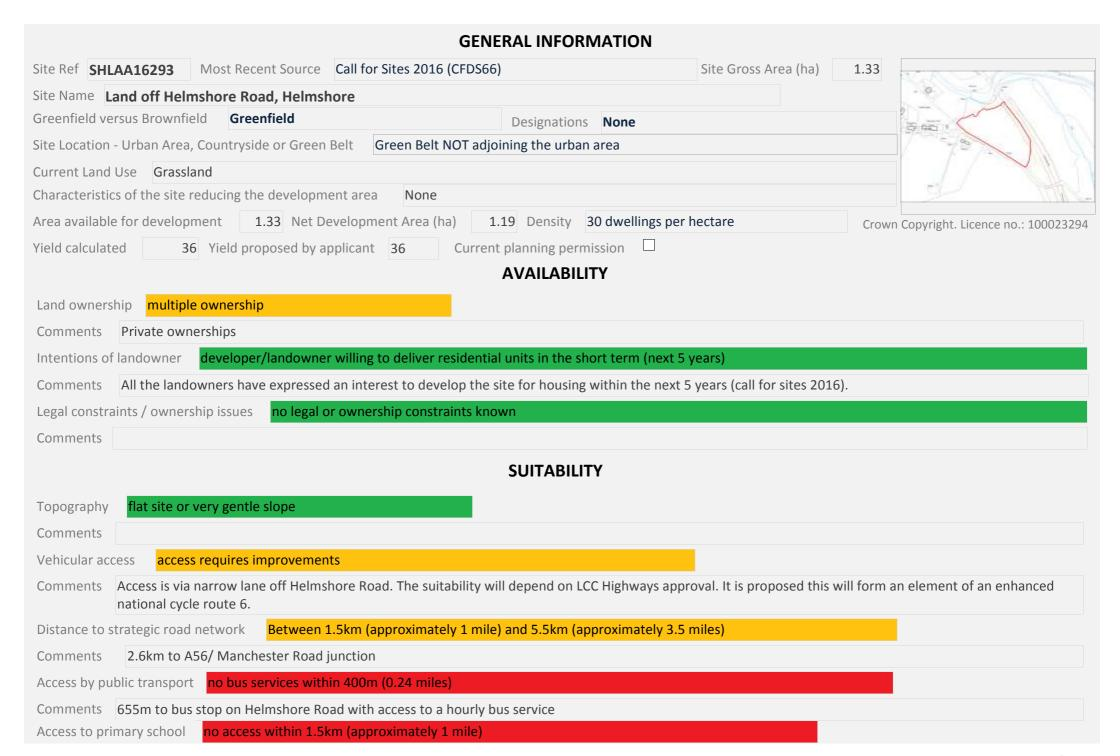
16 August 2018 Page 722 of 1050

Comments 1582m to Helmshore Primary School
Access to secondary school access within 5km (approximately 3 miles)
Comments 2045m to Haslingden High School Specialist Arts College
Access to GP surgery no access within 3km (1.8 miles)
Comments 3080m to nearest GP
Access to a local centre or convenience shop access within 1.5km (approximately 1 mile)
Comments 1.3km to local centre in Helmshore
Access to a park or play area access within 1.5km (approximately 1 mile)
Comments 665m to Helmshore park
Flood risk flood zone 1 or low surface water flood risk
Comments
Ecological value not located in or adjacent to a Biological Heritage Site, Local Geodiversity Site or Core Area or Stepping Stone areas
Comments
Recreational value no recreational value
Recreational value comme
Heritage assets site does not contain or adjoin a Listed Building and site is not within or adjoins a Conservation Area
Comments 2 listed properties are situated within a 600m buffer (Snig Hole Cottages and Ravenshore viaduct) but not adjoining the site
Landscape value high landscape impact
Comments Moorland Fringe
Land contamination no known issues
Comments
Mineral sterilisation not within a Mineral Safeguarding Area or surface coal area
Comments
Land instability if no known issues and situated in a low risk development area
Comments
Proximity to dangerous structures within inner or middle HSE consultation zones
Comments Site intersects a high pressure gas pipeline along its eastern boundary and the site is within the HSE Inner and Middle consultation zones.

16 August 2018 Page 723 of 1050

Bad neighbour site in residential or retail area			
Comments A few houses but largely agricultural.			
Constraints due to utilities presence of utilities infrastructure on site that can affect development			
Comments High pressure gas pipeline goes through the site			
ACHIEVABILITY			
Extra costs of development if some extra costs required			
Comments Landscape impact assessment.			
Market are high value market area (£190 to £210/sqm)			
Comments			
CONCLUSION			
Availability summary Available now			
Justification All the landowners have expressed an interest to develop the site for housing within the next 5 years (call for sites 2016).			
Suitability summary Not suitable			
Local services are not within walking distances from the site, except the nearest play area, thus future residents are likely to rely on the use of their private car to access services and also to commute to work. The site is within the Moorland Fringe landscape character type area which has a significant value. A landscape impact assessment is recommended prior to development. The site also intersects a high pressure gas pipeline, therefore HSE needs to be consulted to understand if a residential development can be allowed on the site. The site is not in a sustainable location and is not considered suitable for a housing scheme.			
Viability and achievability summary Achievable in medium to long term			
Justification Extra costs involved (e.g. landscape assessment and mitigation) but because the site is in a high value market area, the development is considered viable. No developer has expressed an interest, therefore the houses are likely to be delivered in the medium to long term.			
Conclusion Not developable or not to be included in the SHLAA			
Justification The site is available now, but is not considered suitable due to the presence of a high pressure gas pipeline adjoining the eastern boundary of the site and the potential impact on a valuable landscape.			
Delivery (next 5 years)			

16 August 2018 Page 724 of 1050



16 August 2018 Page 725 of 1050

Comments 1725m to Helmshore Primary School
Access to secondary school access within 5km (approximately 3 miles)
Comments 2165m to Haslingden High School Specialist Arts College
Access to GP surgery no access within 3km (1.8 miles)
Comments 3250m to nearest GP
Access to a local centre or convenience shop access within 1.5km (approximately 1 mile)
Comments 1.5km to Helmshore local centre
Access to a park or play area access within 1.5km (approximately 1 mile)
Comments 880m to Helmshore Park
Flood risk flood zone 1 or low surface water flood risk
Comments The site is within 20m from a flood zone 3 and 2.
Ecological value adjacent to a SSSI, LNR, Biological Heritage Site, Local Geodiversity Site or Core Area or Stepping Stone areas
Comments Site adjoins Ogden Valley and East Lancashire Railway Biological Heritage Site
Recreational value no recreational value
Recreational value comme There is a public right of way along the lane but not within the site
Heritage assets site contains or adjoins a Listed Building
Comments The site adjoins Ravenshore viaduct which is a national heritage asset (grade II)
Landscape value low landscape impact
Comments Settled Valleys
Land contamination no known issues
Comments
Mineral sterilisation not within a Mineral Safeguarding Area or surface coal area
Comments
Land instability if no known issues and situated in a low risk development area
Comments
Proximity to dangerous structures not within any HSE consultation zones

16 August 2018 Page 726 of 1050

Comments		
Bad neighbou	site in residential or retail area	
Comments		
Constraints d	ue to utilities no known utilities infrastructure on site	
Comments		
	ACHIEVABILITY	
Extra costs of	development if some extra costs required	
Comments V	ehicular access improvements. Ecological and heritage impact assessment.	
Market are h	nigh value market area (£190 to £210/sqm)	
Comments		
CONCLUSION		
Availability sur	mmary Available now	
Justification	The agent representing the landowners put the site forward for residential development during the call for sites 2016. The site is available for development.	
Suitability sum	nmary Not suitable	
	The vehicular access is poor as it is via a narrow lane. The site is also situated far away from local services and the closest bus stop is 655m away. Therefore future residents are likely to rely on their private cars to access services and to commute to work. The site is not located in a sustainable location. The site is adjacent to two Biological Heritage Sites (Ogden Valley and East Lancashire Railway) and to a national heritage asset (the Ravenshore viaduct), therefore an ecological and heritage impact assessments will be required. Overall, the site is not considered suitable for a housing development as it is not within a sustainable location.	
Viability and a	chievability summary Achievable in medium to long term	
	Extra costs have been identified, but since the site is in a high value market area, the development is still considered viable. No developer has expressed an interest in developing the site, therefore the delivery of 36 houses is likely to be after 5 years (medium term).	
Conclusion	Not developable or not to be included in the SHLAA	
:	The site is available now, as the agent representing the landowners put the site forward during a call for site (March 2016). The site is however not considered suitable for a housing development as it is located far from local services and public transport. The site is therefore not in a sustainable location. The development is likely to be viable and achievable in the medium term. Overall, the site is not developable as it is not located in a sustainable location.	
Delivery (next	5 years) 0 Delivery (6 to 10 years) 0 Delivery (11 to 15 years) 0	

16 August 2018 Page 727 of 1050

GENERAL INFORMATION

Site Ref SHLAA16294 Most Recent Source Officer suggestion	Site Gross Area (ha)	1.47
Site Name Land north of Musbury Road, Helmshore		3
Greenfield versus Brownfield Greenfield Designations None		7-
Site Location - Urban Area, Countryside or Green Belt Countryside adjoining the urban area		
Current Land Use Grassland (grazing land)		-
Characteristics of the site reducing the development area None		
Area available for development 1.47 Net Development Area (ha) 1.32 Density 30 dwellings	per hectare	Crown Copyright. Licence no.: 100023294
Yield calculated 40 Yield proposed by applicant Current planning permission		
AVAILABILITY		
Land ownership single ownership		
Comments Private ownership		
Intentions of landowner intentions unknown or not willing to release the site		
Comments Intentions unknown		
Legal constraints / ownership issues no legal or ownership constraints known		
Comments		
SUITABILITY		
Topography gradient present but can be mitigated		
Comments		
Vehicular access access requires improvements		
Comments Access via Musbury Road which is a narrow lane		
Distance to strategic road network between 1.5km (approximately 1 mile) and 5.5km (approximately	/ 3.5 miles)	
Comments 2.2km to A56 / Grane Road junction		
Access by public transport medium frequency bus service (hourly) or low frequency (less then hourly) l	bus service within 400m (0.24	4 miles)
Comments 150m to bus stop on Holcombe Road with access to a hourly bus service		
Access to primary school access within 1.5km (approximately 1 mile)		

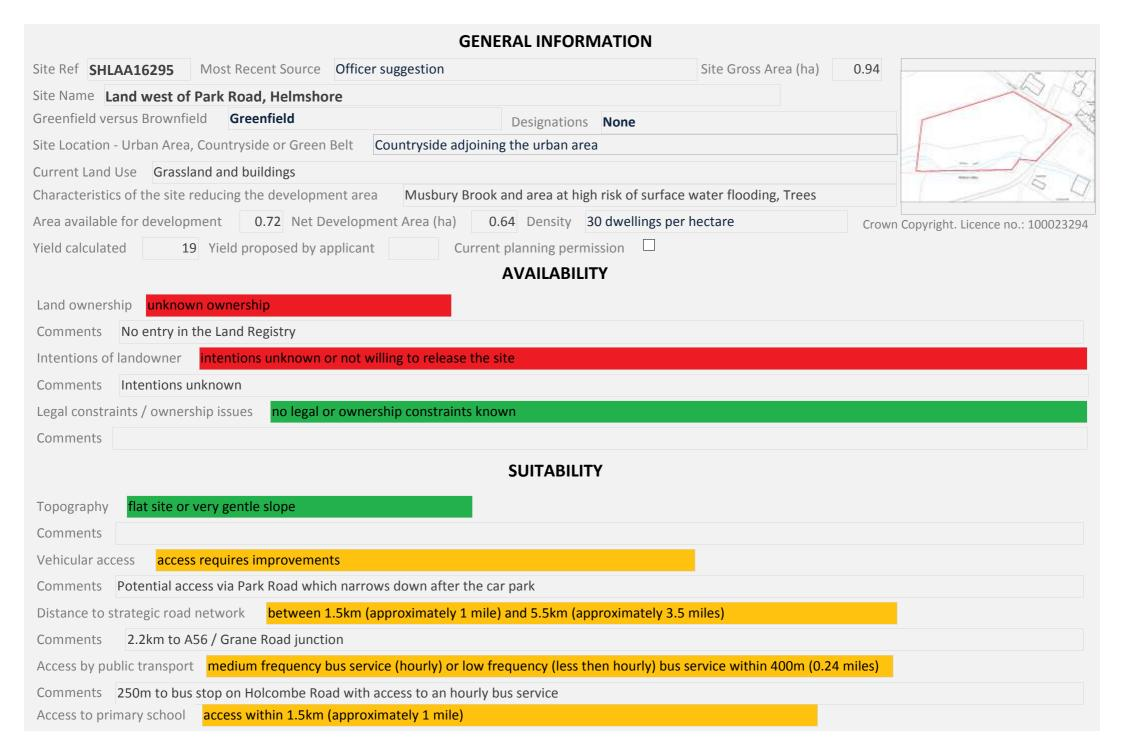
16 August 2018 Page 728 of 1050

Comments 1454m to Helmshore Primary School
Access to secondary school access within 5km (approximately 3 miles)
Comments 1855m to Haslingden High School Specialist Arts College
Access to GP surgery access within 3km (1.8 miles)
Comments 2945m to nearest GP
Access to a local centre or convenience shop access within 1.5km (approximately 1 mile)
Comments 780m to Helmshore local centre via footpath
Access to a park or play area access within 1.5km (approximately 1 mile)
Comments 685m to nearest play area
Flood risk flood zone 1 or low surface water flood risk
Comments
Ecological value not located in or adjacent to a Biological Heritage Site, Local Geodiversity Site or Core Area or Stepping Stone areas
Comments
Recreational value no recreational value
Recreational value comme Public right of way along the land bordering the site but not within the site
Heritage assets site does not contain or adjoin a Listed Building and site is not within or adjoins a Conservation Area
One Scheduled Monument (Museum of Textiles) is situated 300 to the north east and 3 listed buildings are situated within a 300m buffer (Tor End Farm, Kiln Field Farmhouse and its barn)
Landscape value medium landscape impact
Comments Large part of the site within the Reservoir Valleys and small part within the Industrial Age
Land contamination no known issues
Comments
Mineral sterilisation not within a Mineral Safeguarding Area or surface coal area
Comments
Land instability if no known issues and situated in a low risk development area
Comments
Proximity to dangerous structures within outer HSE consultation zones

16 August 2018 Page 729 of 1050

Comments 7	The site intersects the HSE middle consultation zone at its western tip, but the majority of the site is outside the consultations zones.		
Bad neighbou	site in mixed-use area (employment and residential area)		
Comments C	Offices and a garage in active use situated to the east but screened by a residential re-development at Wavell House		
Constraints d	ue to utilities no known utilities infrastructure on site		
Comments			
	ACHIEVABILITY		
Extra costs of	development if some extra costs required		
Comments V	ehicular access improvement. Landscape impact assessment.		
Market are	nigh value market area (£190 to £210/sqm)		
Comments			
CONCLUSION			
Availability sur	mmary Available in medium to long term		
	The land ownership is unknown, therefore the intentions of the landowners are unknown. The site is not available now but can become available in the long term.		
Suitability sun	nmary Not suitable		
	The site is relatively steep. The vehicular access is poor and the site is situated far away from local services with access to only one hourly bus service. The site is largely situated within the Reservoir Valley which is a high value landscape thus a landscape impact assessment is recommended to understand if development is suitable on the site. A high pressure gas pipeline is situated within 50m to the west of the site, therefore HSE should be consulted at the planning application stage although the major part of the site is outside the HSE consultation zones. The site is not suitable for a housing development due to the fact that it is not in a sustainable location (e.g. situated far away from local services, and access to only an hourly bus service) and due to its important landscape value.		
Viability and a	chievability summary Achievable in medium to long term		
	Extra costs have been identified (e.g. vehicular access improvement), but since the site is in a high value market area, the site is considered viable. No developer has expressed an interest to develop the site, therefore the deliverability of 40 houses is likely to be within the medium term.		
Conclusion N	Not developable or not to be included in the SHLAA		
	The site is not currently available but can become available in the long term. The site is not considered suitable for a housing development because it is not situated in a sustainable location (e.g. accessibility to local services is poor), and it has important landscape value.		
Delivery (next	5 years) 0 Delivery (6 to 10 years) 0 Delivery (11 to 15 years) 0		

16 August 2018 Page 730 of 1050



16 August 2018 Page 731 of 1050

Comments 1352m to Helmshore Primary School
Access to secondary school access within 5km (approximately 3 miles)
Comments 1810m to Haslingden high School Specialist Arts College
Access to GP surgery access within 3km (1.8 miles)
Comments 2900m to nearest GP
Access to a local centre or convenience shop access within 1.5km (approximately 1 mile)
Comments Approximately 880m via footpath
Access to a park or play area access within 1.5km (approximately 1 mile)
Comments 780m to nearest play area
Flood risk more than 50% in flood zone 2 or affected by medium surface water flood risk, or more than 10% in flood zone 3 or affected by high surface water flood risk
The area within flood zone 3 and at high risk of surface water near Musbury Brook has been excluded from the area available for development. There is also an area at medium risk of surface water flooding within the east of the site.
Ecological value not located in or adjacent to a Biological Heritage Site, Local Geodiversity Site or Core Area or Stepping Stone areas
Comments
Recreational value no recreational value
Recreational value comme Public right of way along Park Road and along the land bordering the eastern boundary of the site
Heritage assets site does not contain or adjoin a Listed Building and site is not within or adjoins a Conservation Area
Comments The Museum of Textile (ancient schedule monument) is situated 160m to the north east and 2 listed buildings are situated 300m to the north west (Kiln Field an its associated barn).
Landscape value high landscape impact
Comments Two thrids of the site within Reservoir Valleys and one third in Industrial Age landscape character types
Land contamination no known issues
Comments
Mineral sterilisation not within a Mineral Safeguarding Area or surface coal area
Comments
Land instability if no known issues and situated in a low risk development area
Comments

16 August 2018 Page 732 of 1050

•	o dangerous structures within outer HSE consultation zones
Comments	A small portion of the site intersects an HSE outer consultation zone.
Bad neighbo	site in residential or retail area
Comments	Grassland, residential properties and car park
Constraints	due to utilities no known utilities infrastructure on site
Comments	
	ACHIEVABILITY
extra costs o	of development if some extra costs required
Comments	Flood risk assessment. Vehicular access improvement. Landscape impact assessment.
Market are	high value market area (£190 to £210/sqm)
Comments	
	CONCLUSION
Availability s	summary Available in medium to long term
ustification	The landownership is unknown, therefore the intentions of the landowners are unknown. The site is not available now but can become available in the future.
Suitability su	ummary Suitable in medium to long term
ustification	The vehicular access is poor as Park Road becomes a narrow lane after the car park. The access would need to be improved and then approved by LCC highways. The site is situated far away from local services and there is an access to an hourly bus service only. The future residents are likely to rely on the use of their private cars to access services and commute to work, unless the accessibility to local services or link to public transport is improved. More than 10% of the site is within flood zone 3 and at high risk of surface water flooding. This area has been excluded from the area available for development. A flood risk assessment is recommended. Two thirds of the site are situated within the Reservoir Valley landscape character type which has an important value. A landscape impact assessment is recommended to identify the impact of the development and any mitigation measures. The high pressure gas pipeline intersects the site within it western section, thus the area available for development is likely to be reduced further and the HSE should be consulted. Overall the site is not currently suitable for a housing development but can become suitable in the future provided that the constraints identified are adequately addressed.
/iability and	achievability summary Achievable in medium to long term
ustification	Extra costs have been identified (e.g. vehicular access improvement), but since the site is in a high value market area, the site is considered viable. No developer has expressed an interest to develop the site, therefore the deliverability of 19 houses is likely to be within the medium term.
	Developable in the medium to long term (within 6 to 10 years, or after 10 years)
Conclusion	Developable in the medium to long term (within 6 to 10 years, or after 10 years)

16 August 2018 Page 733 of 1050

value market area and achievable in the medium term. Overall, the site is developable in the long term.

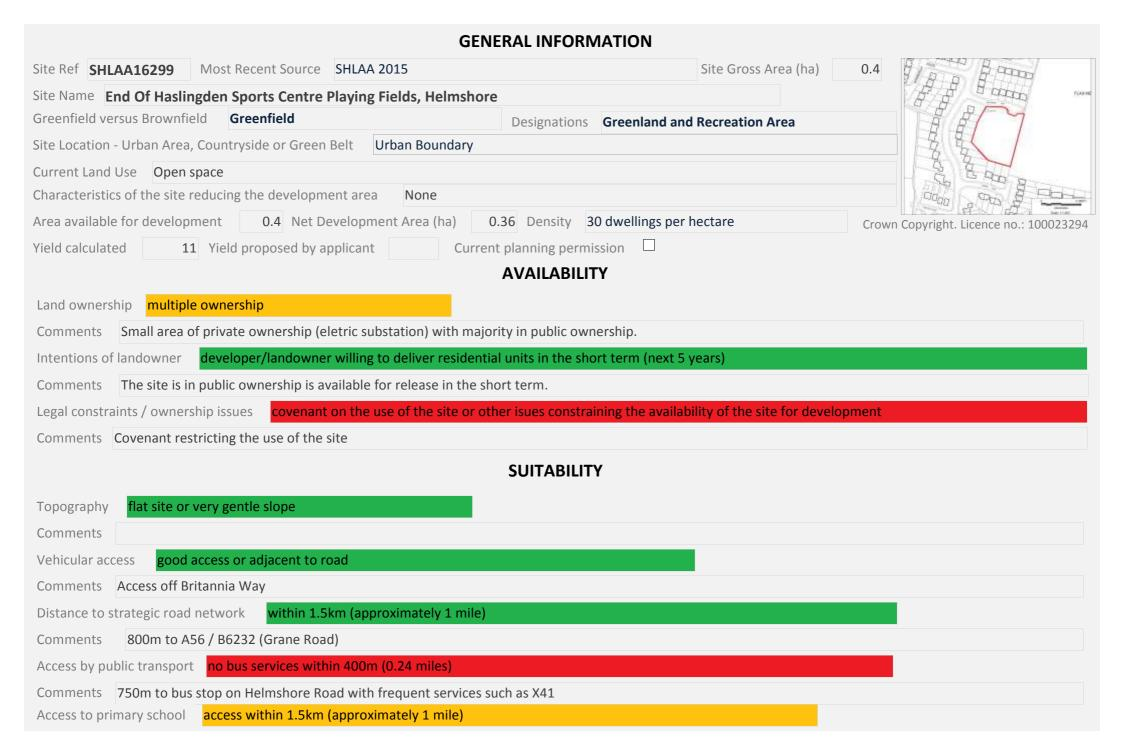
Delivery (next 5 years)

O Delivery (6 to 10 years)

0 Delivery (11 to 15 years)

19

16 August 2018 Page 734 of 1050



16 August 2018 Page 735 of 1050

Comments 740m to Helmshore Primary School
Access to secondary school access within 1.5km (approximately 1 mile)
Comments 1420m to Haslingden High School Specialist Arts College
Access to GP surgery access within 3km (1.8 miles)
Comments 1490m to nearest GP
Access to a local centre or convenience shop access within 1.5km (approximately 1 mile)
Comments 890m to Helmshore local centre
Access to a park or play area access within 300m (0.18 miles)
Comments Adjacent to Haslingden Sport Centre
Flood risk flood zone 1 or low surface water flood risk
Comments
Ecological value not located in or adjacent to a Biological Heritage Site, Local Geodiversity Site or Core Area or Stepping Stone areas
Comments
Recreational value presence of Public Rights Of Way or informal use
Recreational value comme The site is designated as a Recreation Area but is separated from Haslingden Sport Centre. It is likely to be informally used by residents for local purposes.
Heritage assets site does not contain or adjoin a Listed Building and site is not within or adjoins a Conservation Area
Comments 3 Causeway Head Farm is a listed building (grade II) in the vicinity but not directly adjoining the site
Landscape value low landscape impact
Comments Suburban landscape character type
Land contamination no known issues
Comments
Mineral sterilisation not within a Mineral Safeguarding Area or surface coal area
Comments
Land instability if no known issues and situated in a low risk development area
Comments
Proximity to dangerous structures not within any HSE consultation zones

16 August 2018 Page 736 of 1050

Comments			
Bad neighbour site in residential or retail area			
Comments Surrounded by residnetial properties and a Sport Centre			
Constraints due to utilities presence of utilities infrastructure on site that can affect development			
Comments Electricity sub-station on site			
ACHIEVABILITY			
Extra costs of development no extra costs to what is normally required (e.g. planning conditions, affordable housing, planning obligations)			
Comments			
Market are high value market area (£190 to £210/sqm)			
Comments			
CONCLUSION			
Availability summary Not available			
Justification A covenant restrict the development of the site. The site is not available for development.			
Suitability summary Suitable now			
Justification The site has not a good access to a bus service and future residents will probably rely on private cars to commute to work and access local services (except the play area which adjoins the site). No significant constraints are associated with the site, therefore it is considered to eb suitable for a housing development.			
Viability and achievability summary Achievable in medium to long term			
Justification The development is cosnidered viable and delievrbale in the medium term.			
Conclusion Not developable or not to be included in the SHLAA			
Justification A covenant restricts the development of the site, therefore the site is not available for development.			
Delivery (next 5 years) 0 Delivery (6 to 10 years) 0 Delivery (11 to 15 years) 0			

16 August 2018 Page 737 of 1050

GENERAL INFORMATION

Site Ref SHLAA16300 Most Recent Source Call for Sites 2016 (CFDS04)	Site Gross Area (ha)	2.71	0-100
Site Name Land at Former Cam Mill, Helmshore		No - R	Tarin Ban
Greenfield versus Brownfield Greenfield Designations Greenlands			1 1 1 m
Site Location - Urban Area, Countryside or Green Belt Countryside adjoining the urban area			The state of the s
Current Land Use Grassland, wooded area (TPO) and footpath			000 B 4
Characteristics of the site reducing the development area River and trees protected by TPO, flood zone 3,	HSE Middle consultation	n zone	Chocol & C
Area available for development 1.52 Net Development Area (ha) 1.36 Density 30 dwellings per h	nectare	Crown Copyright. Licence n	o.: 100023294
Yield calculated 41 Yield proposed by applicant Current planning permission			
AVAILABILITY			
Land ownership single ownership			
Comments Private ownership (Call for site information)			
Intentions of landowner developer/landowner willing to deliver residential units in the short term (next 5 y	vears)		
Comments The landowner expressed an interested in developing the site for residential use via the call for	sites 2016.		
Legal constraints / ownership issues ownership constraints or ransom strip issues that can be resolved in the	ne medium to long term	l e e	
Comments The call for sites form states that there is a covenant but that it will not affect development on si	ite.		
SUITABILITY			
Topography gradient present but can be mitigated			
Comments Check with site visit			
Vehicular access access requires improvements			
Comments Possible access via Edinburgh Road but will require a private garage to be relocated.			
Distance to strategic road network within 1.5km (approximately 1 mile)			
Comments 850m to A56 junction (Grane Road)			
Access by public transport medium frequency bus service (hourly) or low frequency (less then hourly) bus se	ervice within 400m (0.24	4 miles)	
Comments 200m to hourly bus service on Holcombe Road - 11			
Access to primary school access within 1 5km (approximately 1 mile)			

16 August 2018 Page 738 of 1050

Comments 820m to Helmshore Primary School
Access to secondary school access within 1.5km (approximately 1 mile)
Comments 1.5km to Haslingden High School
Access to GP surgery access within 3km (1.8 miles)
Comments 1.5km to Haslingden Health Centre
Access to a local centre or convenience shop access within 1.5km (approximately 1 mile)
Comments 1km to local centre off Broadway
Access to a park or play area access within 300m (0.18 miles)
Comments 220m to Flax Moss sports ground
Flood risk more than 50% in flood zone 2 or affected by medium surface water flood risk, or more than 10% in flood zone 3 or affected by high surface water flood risk
More than 10% of the site affected by flood zone 3, The net development area has been reduced to exclude the flood zone 3. The northern part of the site is also within the functional flood plain identified by flood risk consultants.
Ecological value located in a Biological Heritage Site, Local Geodiversity Site or Core Area or Stepping Stone areas
Comments A third of the site is covered by TPOs. Stepping Stone Habitat for Woodland. Adjacent to Stepping Stone for Grassland.
Recreational value presence of Public Rights Of Way or informal use
Recreational value comme Public rights of way going through the site.
Heritage assets site contains or adjoins a Listed Building
Comments Adjoins (other side of the river) a Scheduled Monument (Higher Mill, Helmshore)
Landscape value low landscape impact
Comments
Land contamination potential contamination issues or known issues but capable of remediation
Comments Potential contamination to the east side of the brook
Mineral sterilisation if entirely within or partly within a Mineral Safeguarding Area or surface coal area
Comments May require further site investigation
Land instability if no known issues and situated in a low risk development area
Comments
Proximity to dangerous structures within inner or middle HSE consultation zones

16 August 2018 Page 739 of 1050

Comments	About a quarter of the site is within an HSE middle consultation zone.
Bad neighbo	our site in residential or retail area
Comments	
Constraints	due to utilities no known utilities infrastructure on site
Comments	High pressure gas pipeline situated to the north west of the site but not on the site itself.
	ACHIEVABILITY
Extra costs o	f development if significant extra costs required
	Access is an issue and would require improvement (a private garage is on the access route). Flood risk mitigation required. Ecological impact mitigation or compensation.
Market are	high value market area (£190 to £210/sqm)
Comments	
	CONCLUSION
Availability s	ummary Available now
Justification	The site is available now. The agent stated that there is a covenant associated to the land title but that it does not affected the development of the site.
Suitability su	mmary Not suitable
Justification	Access improvement is required. The site is situated far away from bus services (760m) and future residents will probably rely on the car to commute and access services. There is flood risk both from the river and surface water on the site. The net development area excludes the river (flood zone 3) and mitigation should be put in place to reduce risks associated with the flood risk. The woodland has a high ecological value (Stepping Stone) and several trees are protected by TPO. A high gas pipeline adjoins the site to the north west, therefore consultation with the HSE is required prior to the development. The site is not considered suitable for a housing development due to its high ecological value, flood risk, vehicular access issue and proximity to a Scheduled Ancient Monument (Higher Mill, Helmshore).
Viability and	achievability summary Achievable in medium to long term
Justification	Significant extra costs are associated with access improvement, flood risk mitigation and ecological impact mitigation / compensation. The site is within a high value market area so the site is considered viable.
Conclusion	Not developable or not to be included in the SHLAA
Justification	Although the site is available now, it is not considered suitable for a housing scheme.
Delivery (nex	tt 5 years) 0 Delivery (6 to 10 years) 0 Delivery (11 to 15 years) 0

16 August 2018 Page 740 of 1050

GENERAL INFORMATION
Site Ref SHLAA16301 Most Recent Source Officer Suggestion Site Gross Area (ha) 5.49
Site Name Land east of Holcombe Road, Helmshore
Greenfield versus Brownfield Greenfield Designations Greenland
Site Location - Urban Area, Countryside or Green Belt Countryside adjoining the urban area
Current Land Use Woodland, grassland and footpath
Characteristics of the site reducing the development area Flood zone 3, woodland, HSE inner and middle consultation zones
Area available for development 0.06 Net Development Area (ha) 0.06 Density 30 dwellings per hectare Crown Copyright. Licence no.: 100023294
Yield calculated 2 Yield proposed by applicant Current planning permission
AVAILABILITY
Land ownership multiple ownership
Comments Public ownership (Rossendale Borough Council, 3% and Lancashire County Council, 80%) and private ownership (17%)
Intentions of landowner intentions unknown or not willing to release the site
The land in RBC ownership is available for development (3%). LCC does not wish to promote the site for development due to its high ecological and recreational values. The intentions of the private landowners are unknown.
Legal constraints / ownership issues covenant on the use of the site or other issues constraining the availability of the site for development
Comments Restrictive covenant to build on part of the site within the private ownership (7%)
SUITABILITY
Topography gradient present but can be mitigated
Comments
Vehicular access access is a major constraint and significant new infrastructure is required
Comments There is no current vehicular access to the site. New access from Holcombe Road would require a bridge over Ogden Brook. Potential access from Grange Park Way
Distance to strategic road network within 1.5km (approximately 1 mile)
Comments 1.3km to A56/ Grane Road junction
Access by public transport medium frequency bus service (hourly) or low frequency (less then hourly) bus service within 400m (0.24 miles)
Comments 75m to bus stop with access to an hourly bus service

16 August 2018 Page 741 of 1050

Access to primary school no access within 1.5km (approximately 1 mile)
Comments 2020m to Helmshore Primary School
Access to secondary school access within 5km (approximately 3 miles)
Comments 2420m to Haslingden High School Specialist Arts College
Access to GP surgery access within 3km (1.8 miles)
Comments 2000m to nearest GP
Access to a local centre or convenience shop no access within 1.5km (approximately 1 mile)
Comments 1.9km to Haslingden Town Centre
Access to a park or play area access within 300m (0.18 miles)
Comments 135m to nearest play area
Flood risk more than 50% in flood zone 2 or affected by medium surface water flood risk, or more than 10% in flood zone 3 or affected by high surface water flood risk
Comments More than 10% of the site is in flood zone 3 and 2. This area has been excluded from the area available for development.
Ecological value located in a Biological Heritage Site, Local Geodiversity Site or Core Area or Stepping Stone areas
Comments The majority of the site is within a Woodland and Grassland Stepping Stone Habitats
Recreational value presence of Public Rights Of Way or informal use
Recreational value comme Public Right of Way (FP 268) running through the site. Footpaths and cycling routes present on the site.
Heritage assets site does not contain or adjoin a Listed Building and site is not within or adjoins a Conservation Area
Comments Higher Mill (Textile Museum) is an ancient scheduled monument situated 200m to the south and no. 250 to 264 Holcombe Road are listed buildings situated to the south
Landscape value high landscape impact
Comments Within Reservoir Valleys landscape character type
Land contamination potential contamination issues or known issues but capable of remediation
Comments Potential contamination due to previous Bleach Works carried out in Holden Vale
Mineral sterilisation if entirely within or partly within a Mineral Safeguarding Area or surface coal area
Comments May require further site investigation
Land instability if no known issues and situated in a low risk development area
Comments

16 August 2018 Page 742 of 1050

Proximity to o	dangerous structures within inner or middle HSE consultation zones
Comments T	The site intersects the high pressure gas pipeline and the majority of the site is within the HSE Middle consultation zone.
Bad neighbou	r site in mixed-use area (employment and residential area)
Comments A	Active employment site situated to the north of the site.
Constraints d	ue to utilities presence of utilities infrastructure on site that can affect development
Comments F	Presence of waste water infrastructure crisscrossing the site
	ACHIEVABILITY
Extra costs of	development if significant extra costs required
Comments C	reation of new vehicular access. Flood risk assessment, Ecological and landscape impact assessments. Land contamination survey and remediation.
Market are h	nigh value market area (£190 to £210/sqm)
Comments	
	CONCLUSION
Availability sur	mmary Not available
Justification	80% of the site is not available for development.
Suitability sum	nmary Not suitable
	There is no vehicular access to the site and since the Ogden Brook runs through the site, more than 10% of the site is within flood zone 3. The site is also situated far away from local services but has access to an hourly bus service. Future residents are likely to rely on the use of their private cars to access services and to commute to work. The site has an important ecological value as it is identified as a woodland and grassland Stepping Stone Habitats within the Lancashire Ecological Network Maps. Therefore an ecological impact assessment would be required. The public right of way running through the site should be maintained as part of the development. The site is used for recreational purposes abnd hosts footpaths and cycling routes. It is within the Reservoir Valley landscape character type so a landscape impact assessment is recommended. There is potential land contamination on site due to previous bleach works on the site. A land contamination is required together with land remediation if needed. A high pressure gas pipeline intersects the site and most of the site is within the HSE middle consultation zone. The site has significant constraints and is not considered suitable for a housing development.
Viability and a	nchievability summary Not achievable
	Significant extra costs are associated with the development of the site. Even though the site is located in a high value market area, the viability might only be marginal. The site is not considered achievable.
Conclusion	Not developable or not to be included in the SHLAA
Justification	The is not available now, but can become available in the future, It is not considered suitable for a housing development due to the various constraints identified

16 August 2018 Page 743 of 1050

above. The site is also considered to be marginally viable and is not considered achievable.

Delivery (next 5 years)

O Delivery (6 to 10 years)

0 Delivery (11 to 15 years)

0

16 August 2018 Page 744 of 1050

GENERAL INFORMATION
Site Ref SHLAA16302 Most Recent Source SHLAA 2015 Site Gross Area (ha) 0.66
Site Name Land To Rear Of Edinburgh Road, Helmshore
Greenfield versus Brownfield Greenfield Designations Greenland
Site Location - Urban Area, Countryside or Green Belt Countryside adjoining the urban area
Current Land Use Grassland and footpath
Characteristics of the site reducing the development area Restrictive covenant
Area available for development 0 Net Development Area (ha) 0 Density 30 dwellings per hectare Crown Copyright. Licence no.: 100023294
Yield calculated 0 Yield proposed by applicant Current planning permission
AVAILABILITY
Land ownership single ownership
Comments Public ownership
Intentions of landowner developer/landowner willing to deliver residential units in the short term (next 5 years)
Comments The landowner is willing to release the site for development.
Legal constraints / ownership issues covenant on the use of the site or other issues constraining the availability of the site for development
Comments There is a restrictibe covenant on the use of the site. The site should only be used for public open space.
SUITABILITY
Topography flat site or very gentle slope
Comments
Vehicular access access requires improvements
Comments Potential access from Edinburgh Road
Distance to strategic road network within 1.5km (approximately 1 mile)
Comments 860m to A56/ Grane Road junction
Access by public transport no bus services within 400m (0.24 miles)
Comments 880m to a bus stop on Helmshore Road with access to half hourly service such as X41 and 481
Access to primary school access within 1.5km (approximately 1 mile)

16 August 2018 Page 745 of 1050

Comments 1030m to Helmshore Primary School
Access to secondary school access within 5km (approximately 3 miles)
Comments 1535m to Haslingden High School Specialist Arts College
Access to GP surgery access within 3km (1.8 miles)
Comments 1530m to nearest GP
Access to a local centre or convenience shop access within 1.5km (approximately 1 mile)
Comments Within 1km to Helmshore local centre
Access to a park or play area access within 300m (0.18 miles)
Comments 185m to nearest play area
Flood risk less than 50% in flood zone 2 or affected by medium surface water flood risk
Comments Less than 10% within flood zone 3 and less than 20% at medium risk of surface water flooding. Site adjoins draft functional flood plain identified in the SFRA 2016.
Ecological value located in a Biological Heritage Site, Local Geodiversity Site or Core Area or Stepping Stone areas
Approximately 10% of the site is within a woodland Stepping Stone Habitat. This area has been excluded from the area available for development as it is also within the HSE Middle consultation zone.
Recreational value no recreational value
Recreational value comme Public right of way along the southern boundary of the site
Heritage assets site does not contain or adjoin a Listed Building and site is not within or adjoins a Conservation Area
Comments Ancient Scheduled Monument and listed buildings situated within 300m to the south west
Landscape value medium landscape impact
Comments Reservoir Valleys
Land contamination potential contamination issues or known issues but capable of remediation
Comments The site adjoins an area with potential land contamination.
Mineral sterilisation if entirely within or partly within a Mineral Safeguarding Area or surface coal area
Comments May require further site investigation
Land instability if no known issues and situated in a low risk development area

16 August 2018 Page 746 of 1050

Proximity to dangerous structures within inner or middle HSE consultation zones	
Comments Half of the site is within the HSE middle consultation zone.	
Bad neighbour site in residential or retail area	
Comments	
Constraints due to utilities presence of utilities infrastructure on site that can affect development	
Comments Waste water infrastructure within the northern section of the site	
ACHIEVABILITY	
Extra costs of development if some extra costs required	
Comments Access improvements. Flood risk assessment. Ecological and landscape impact assessment.	
Market are high value market area (£190 to £210/sqm)	
Comments	
CONCLUSION	
Availability summary Not available	
Justification. The site is in DDC ownership however there is a restrictive sevenant on the use for the site, therefore the site is not available for development	
Justification The site is in RBC ownership however there is a restrictive covenant on the use fo the site, therefore the site is not available for development.	
Suitability summary Suitable in medium to long term	
Suitability summary Suitable in medium to long term There is potential access to the site via Edinburgh Road but it requires improvements. There is no bus service within 400m and the local services are not situated within walking distance apart from the nearest play area. Future residents are likely to rely on the use of their private cars to access services and commute to work. A flood risk assessment is required as part of the site is within flood zone 3 and at medium risk of surface water flooding. About 10% of the site has important ecological value therefore this area should be preserved (the area has been excluded form the area available for development). The site is within the Reservoir Valleys landscape character type although it adjoins a suburban landscape character type. A landscape impact assessment is recommended. The HSE should be consulted prior to development as half of the site is within a middle consultation zone. The area within the HSE middle consultation zone has been excluded from the area available for development. Overall, the site is not considered suitable now, but can become suitable in the long term provided that the	
Justification There is potential access to the site via Edinburgh Road but it requires improvements. There is no bus service within 400m and the local services are not situated within walking distance apart from the nearest play area. Future residents are likely to rely on the use of their private cars to access services and commute to work. A flood risk assessment is required as part of the site is within flood zone 3 and at medium risk of surface water flooding. About 10% of the site has important ecological value therefore this area should be preserved (the area has been excluded form the area available for development). The site is within the Reservoir Valleys landscape character type although it adjoins a suburban landscape character type. A landscape impact assessment is recommended. The HSE should be consulted prior to development as half of the site is within a middle consultation zone. The area within the HSE middle consultation zone has been excluded from the area available for development. Overall, the site is not considered suitable now, but can become suitable in the long term provided that the constraints can be addressed and subject to HSE approval.	
Suitability summary Suitable in medium to long term There is potential access to the site via Edinburgh Road but it requires improvements. There is no bus service within 400m and the local services are not situated within walking distance apart from the nearest play area. Future residents are likely to rely on the use of their private cars to access services and commute to work. A flood risk assessment is required as part of the site is within flood zone 3 and at medium risk of surface water flooding. About 10% of the site has important ecological value therefore this area should be preserved (the area has been excluded form the area available for development). The site is within the Reservoir Valleys landscape character type although it adjoins a suburban landscape character type. A landscape impact assessment is recommended. The HSE should be consulted prior to development as half of the site is within a middle consultation zone. The area within the HSE middle consultation zone has been excluded from the area available for development. Overall, the site is not considered suitable now, but can become suitable in the long term provided that the constraints can be addressed and subject to HSE approval. Viability and achievability summary Achievable in medium to long term Justification Extra costs have been identified, however since the site is within a high value market area, the development can still be viable. No developer has expressed an	

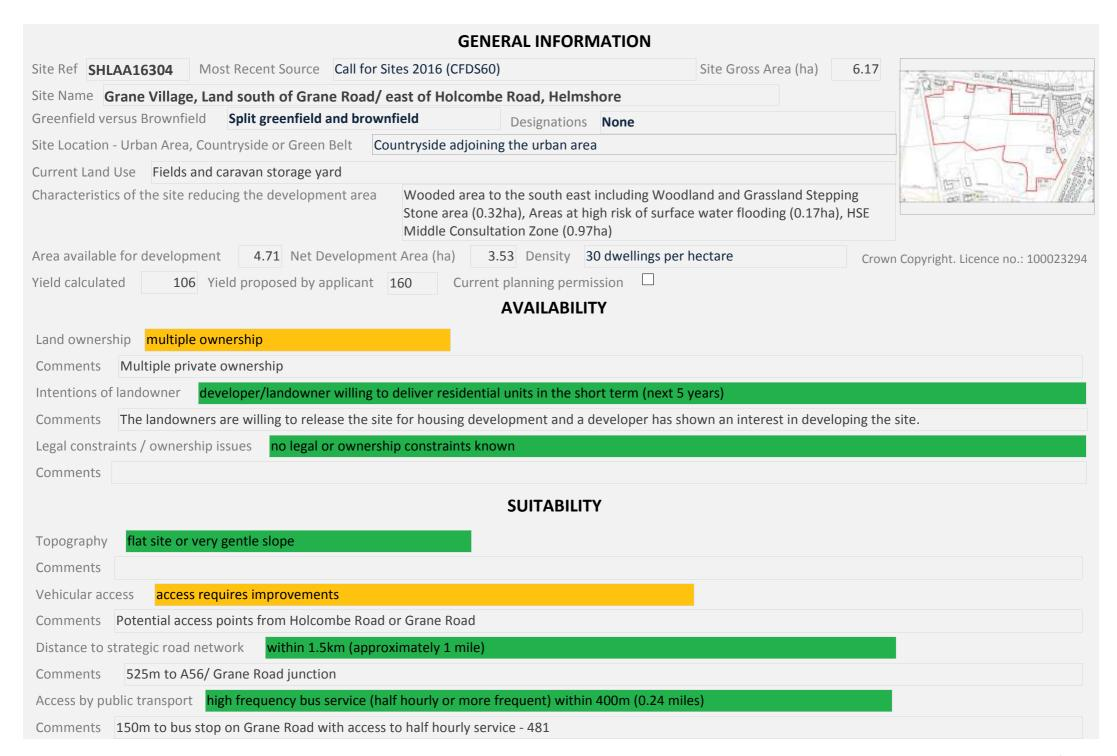
16 August 2018 Page 747 of 1050

Delivery (next 5 years) 0 Delivery (6 to 10 years)

0 Delivery (6 to 10 years) 0 Delivery (11 to 15 years)

0

16 August 2018 Page 748 of 1050



16 August 2018 Page 749 of 1050

Access to primary school access within 1.5km (approximately 1 mile)
Comments 1.3km to Haslingden Primary School and 1.7km to Helmshore Primary School
Access to secondary school access within 5km (approximately 3 miles)
Comments 2km to Haslingden High School Specialist Arts College
Access to GP surgery access within 3km (1.8 miles)
Comments 1.1km to nearest GP
Access to a local centre or convenience shop access within 1.5km (approximately 1 mile)
Comments 1.1km to Haslingden Town Centre
Access to a park or play area access within 1.5km (approximately 1 mile)
Comments 780m to Flax Moss sports ground
Flood risk less than 50% in flood zone 2 or affected by medium surface water flood risk
Comments Less than 10% of the site is at high risk of surface water flooding and less than 50% of the site is at medium risk of surface water flooding.
Ecological value located in a Biological Heritage Site, Local Geodiversity Site or Core Area or Stepping Stone areas
Comments A small strip of land is within the woodland and grassland Stepping Stone as identified on the Lancashire Ecological Network Maps (0.19 ha)
Recreational value presence of Public Rights Of Way or informal use
Recreational value comme Public footpath 394 running through the site and informal use by local residents
Heritage assets site does not contain or adjoin a Listed Building and site is not within or adjoins a Conservation Area
Comments St Stephen on Grane Road is situated 85m to the north west and Higher Mill (Textile Museum) is an ancient scheduled monument situated 500m to the south and no. 250 to 264 Holcombe Road are listed buildings situated also approximately 500m to the south
Landscape value high landscape impact
Comments Mainly within Settled Valleys and partly within Reservoir Valleys and Suburban landscape character types
Land contamination potential contamination issues or known issues but capable of remediation
Comments The site has potential land contamination
Mineral sterilisation not within a Mineral Safeguarding Area or surface coal area
Comments
Land instability if severe instability issues or entirely or partly within a high risk development area
Comments May require further site investigation or a coal mining risk assessment

16 August 2018 Page 750 of 1050

Proximity to dangerous structures within inner or middle HSE consultation zones

Comments About a fifth of the site is within the HSE middle consultation zone. A gas governor adjoins the site.

Bad neighbour site in mixed-use area (employment and residential area)

Comments The courtyard is a business park in active use adjoining the site to the north east. Offices and a gas valve compound are situated to the south.

Constraints due to utilities no known utilities infrastructure on site

Comments A gas governor adjoins the site and a high pressure gas pipeline is situated within 20 meters to the east.

ACHIEVABILITY

Extra costs of development if some extra costs required

Comments Coal mining risk assessment. Flood risk assessment. Landscape impact assessment. Land contamination survey and potential remediation.

Market are high value market area (£190 to £210/sqm)

Comments

CONCLUSION

Availability summary Available now

Justification The developer has an option on the site and it is considered available for development.

Suitability summary Suitable in medium to long term

Small part of the site are affected by high and medium risk of surface water flooding. The area at high risk of surface water flooding has been excluded from the area available for development, but since the site is over 1ha, a flood risk assessment is recommended. A small strip of land within the south east part of the site has high ecological value as it is identified as a woodland and grassland Stepping Stone area on the Lancashire Ecological Network Maps. Those areas have been excluded from the area available for development. The public right of way running through the site should be maintained. The site is mainly within the Settled Valleys landscape character type, however part of the site is also within the Reservoir Valleys type, therefore a landscape impact assessment is recommended. The site has potential land contamination in relation to previous uses therefore a land contamination survey is required, and if land contamination is found it should be adequately remediated. Approximately a quarter of the site is within the Coal Authority high risk development area, so a coal mining risk assessment is required to understand the impact of the coal mining legacy on potential development. Furthermore a fifth of the site is within an HSE middle consultation zone, this area has been excluded form the area available for development and consultation with the HSE and Cadent is required. Active employment sites are situated to the north and to the south of the site, so appropriate landscape screening is important for the amenity of future residents. Overall, the site can become suitable in the future provided that the constraints area adequately addressed. It is to be noted that since a developer has expressed an interest in developing the site, the issues can potentially be addressed in the short term.

Viability and achievability summary Achievable now

Justification Extra costs have been identified in relation to the development of the site (e.g. coal mining risk assessment, land contamination survey), however since the site is within a high value market area, the development is considered viable. A developer has expressed an interest in developing the site, therefore the delivery of

16 August 2018 Page 751 of 1050

the houses can start in the short term, but the completion of the entire site is likely to be within the medium to long term.

Conclusion

Developable in the medium to long term (within 6 to 10 years, or after 10 years)

The site is available now, and the site can become suitable in the short term if the constraints identified are adequately addressed. The development is considered viable and since a developer has expressed an interest in developing the site (call for sites 2016), the site is considered achievable in its entirety in the medium term. However, the first phase of the delivery is expected to be sooner (year 0 to 5).

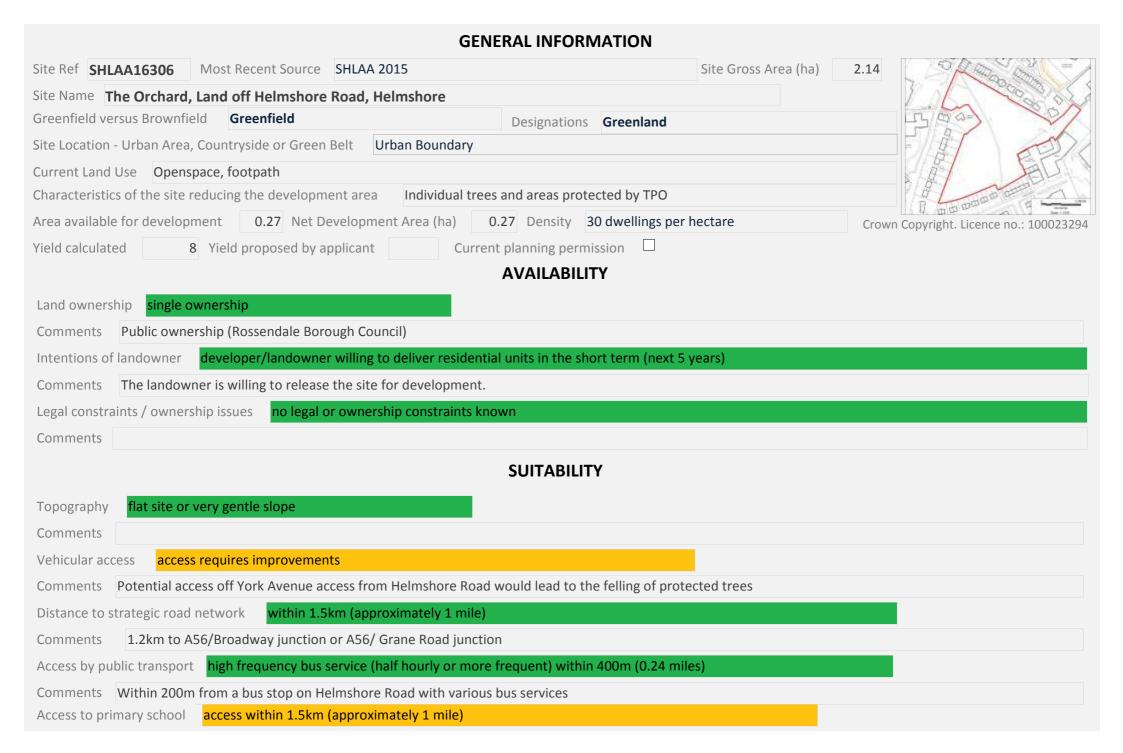
Delivery (next 5 years)

60 Delivery (6 to 10 years)

100 Delivery (11 to 15 years)

0

16 August 2018 Page 752 of 1050



16 August 2018 Page 753 of 1050

Comments 715m to Helmshore Primary School
Access to secondary school access within 1.5km (approximately 1 mile)
Comments 1055m to Haslingden High School Specialist Arts College
Access to GP surgery access within 3km (1.8 miles)
Comments 1100m to nearest GP
Access to a local centre or convenience shop access within 500m (0.31 miles)
Comments within 500m to Helmshore local centre
Access to a park or play area access within 300m (0.18 miles)
Comments Adjacent to Flax Moss sports ground
Flood risk flood zone 1 or low surface water flood risk
Comments
Ecological value not located in or adjacent to a Biological Heritage Site, Local Geodiversity Site or Core Area or Stepping Stone areas
Comments Individual trees and wooded areas are protected by TPO
Recreational value presence of Public Rights Of Way or informal use
Recreational value comme 2 public right of way going through the site and informal use of the site by local residents
Heritage assets site does not contain or adjoin a Listed Building and site is not within or adjoins a Conservation Area
Comments 3 Causeway Head Farm situated in the vicinity but the property is hidden from view by Turfcote Nursing Home and the semi-detached and detached properties along Helmshore Road.
Landscape value low landscape impact
Comments Suburban
Land contamination potential contamination issues or known issues but capable of remediation
Comments Small area with potential land contamination but not situated within the area available for development
Mineral sterilisation not within a Mineral Safeguarding Area or surface coal area
Comments
Land instability if no known issues and situated in a low risk development area
Comments
Proximity to dangerous structures not within any HSF consultation zones

16 August 2018 Page 754 of 1050

Comments
ad neighbour site in mixed-use area (employment and residential area)
comments Business Park adjoining the site to the south east
Constraints due to utilities no known utilities infrastructure on site
Comments
ACHIEVABILITY
ctra costs of development if some extra costs required
omments Vehicular access improvement.
larket are high value market area (£190 to £210/sqm)
omments
CONCLUSION
vailability summary Available now
The site is in RBC ownership and is available for development.
uitability summary Suitable in medium to long term
The vehicular access is an issue as the potential access from helmshore Road would incur the felling of protected trees while the access of York Avenue is narrow. There are 2 public right of way going through the site that should be maintained. The site is informally used by local residents for recreational uses, however Flax Moss situated on the other side of Helmshore Road provides an alternative space for recreational uses. The trees and wooded area protected by TPO significantly reduce the area available for development. This area situated to the south of the site can become suitable for housing development providing the access is improved and also approved by LCC highway department.
iability and achievability summary Achievable now
The vehicular access needs improvement and this will add extra costs to the development. However, since the site is within a high value market area, the development is considered viable. No developer has expressed an interest in developing the site, but due to the small scale of development (8 houses), it is expected to be delivered in the short term.
onclusion Developable in the medium to long term (within 6 to 10 years, or after 10 years)
The site is available now and part of the site can become suitable for a small residential scheme provided that the vehicular access that can be created from You Avenue is approved by LCC highway. The development is considered viable and achievable in the short term. Overall, part of the site is developable in the medium term.
elivery (next 5 years) 0 Delivery (6 to 10 years) 8 Delivery (11 to 15 years) 0

16 August 2018 Page 755 of 1050

GENERAL INFORMATION

Site Ref SHLAA16380 Most Recent Source Officer Suggestion Site Gross Area (ha) 13.66 Site Name Land at Hollin Bank, Helmshore Greenfield versus Brownfield Split greenfield and brownfield Designations Recreation Area Site Location - Urban Area, Countryside or Green Belt Green Belt adjoining the urban area Current Land Use Fields, allotments garden, dwellings, private garden and wooded area	SLANDOPM PRODUCTION AND AND AND AND AND AND AND AND AND AN
Greenfield versus Brownfield Split greenfield and brownfield Designations Recreation Area Site Location - Urban Area, Countryside or Green Belt Green Belt adjoining the urban area	RI MODEN
Site Location - Urban Area, Countryside or Green Belt Green Belt adjoining the urban area	
Current Land Use Fields, allotments garden, dwellings, private garden and wooded area	
Characteristics of the site reducing the development area BHS (4.74 ha), park, allotments, river, woodland, HSE Middle consultation zone and land available with a willing landonwer (2.8ha)	d be the
Area available for development 2.8 Net Development Area (ha) 2.14 Density 30 dwellings per hectare Crown Copyright. Licence no.: 10)002329
Yield calculated 63 Yield proposed by applicant Current planning permission	
AVAILABILITY	
Land ownership multiple ownership	
Comments Private ownerships (5 Land Titles)	
Intentions of landowner intentions unknown or not willing to release the site	
Comments One landowner owning about 2.8ha (20% of the site) is willing to release the site for development (email received 04.12.2016)	
Legal constraints / ownership issues no legal or ownership constraints known	
Comments Comments	
SUITABILITY	
Topography gradient present but can be mitigated	
Comments Steep slopes up from river valley	
Vehicular access access requires improvements	
Comments There is some road access into the site and around the edges but would require improvement	
Distance to strategic road network between 1.5km (approximately 1 mile) and 5.5km (approximately 3.5 miles)	
Comments 1.7km to A56 junction at Sykeside	
Access by public transport medium frequency bus service (hourly) or low frequency (less then hourly) bus service within 400m (0.24 miles)	
Comments No.11 runs close to the site	
Access to primary school access within 1.5km (approximately 1 mile)	

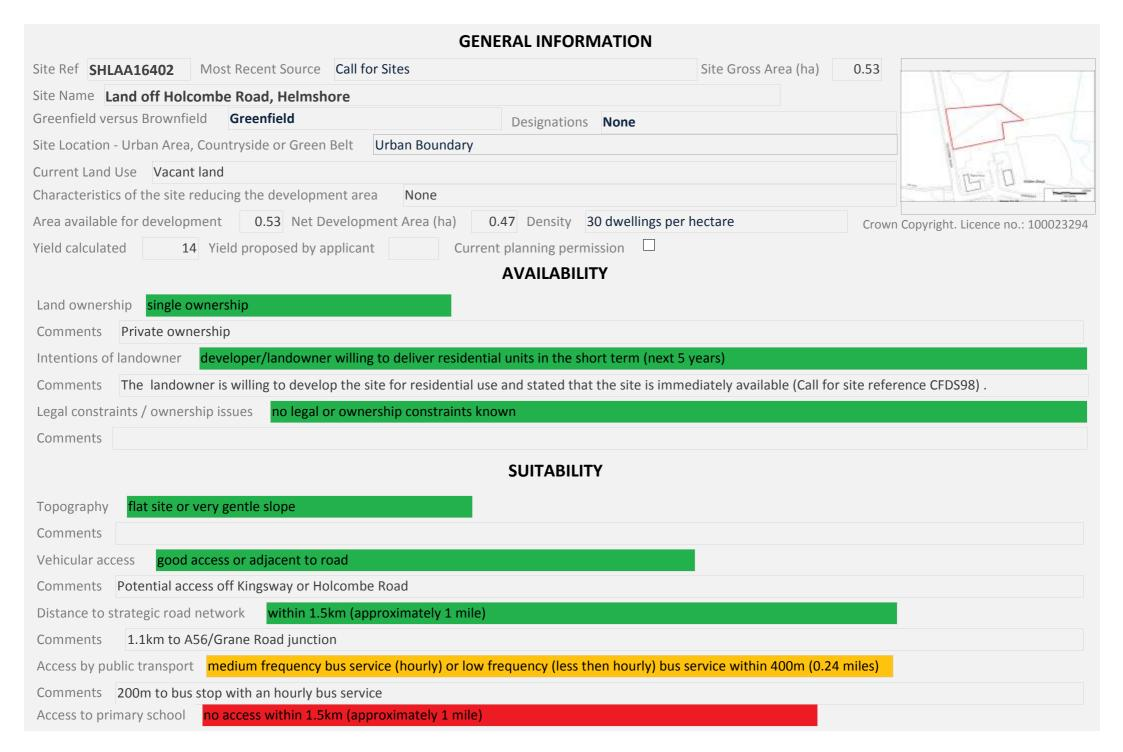
16 August 2018 Page 756 of 1050

Comments 924m to Helmshore Primary School
Access to secondary school access within 1.5km (approximately 1 mile)
Comments 1365m to Haslingden High School Specialist Arts College
Access to GP surgery access within 3km (1.8 miles)
Comments 2455m to nearest GP
Access to a local centre or convenience shop access within 1.5km (approximately 1 mile)
Comments 650 metres to shops at the corner of Broadway
Access to a park or play area access within 300m (0.18 miles)
Comments Adjacent - Helmshore Park
Flood risk less than 50% in flood zone 2 or affected by medium surface water flood risk
Comments Within Flood Zone 2 and 3 along the river plus parts of the area subject to surface water flooding
Ecological value located in a Biological Heritage Site, Local Geodiversity Site or Core Area or Stepping Stone areas
Comments Large parts of the site are within a Biological Heritage Site (also a Core Area) -4.74ha
Recreational value site within or contains park, play area or playing pitch currently in use
Recreational value comme Contains Helmshore Park and an equipped Play Area
Heritage assets site contains or adjoins a Listed Building
Comments Snig Hole Cottages (Grade 2) are in the centre of the site
Landscape value low landscape impact
Comments Suburban and Settled Valleys
Land contamination potential contamination issues or known issues but capable of remediation
Comments 7x SPCs
Mineral sterilisation if entirely within or partly within a Mineral Safeguarding Area or surface coal area
Comments May require further site investigation
Land instability if no known issues and situated in a low risk development area
Comments
Proximity to dangerous structures within inner or middle HSE consultation zones

16 August 2018 Page 757 of 1050

Comments	A small portion of the site is within HSE middle and outer consultation zones.
Bad neighbo	our site in residential or retail area
Comments	
Constraints	due to utilities presence of utilities infrastructure on site that can affect development
Comments	Main combined sewer runs through the middle of the site, approximately along the line of the river
	ACHIEVABILITY
Extra costs o	of development if some extra costs required
Comments	There would be some extra costs in mitigation measures, including access, biodiversity and flood risk
Market are	high value market area (£190 to £210/sqm)
Comments	
	CONCLUSION
Availability s	summary Available in medium to long term
Justification	New bridleway bridge (2004/530) Only a small proportion of the site is currently available with around 90% not considered to be available
Suitability su	ummary Not suitable
Justification	Large parts of the site are not considered to be suitable for development because of the presence of play facilities; well-used allotments; presence of a BHS and flood risk. The area owned by a willing landowner is also within the HSE middle consultation zone and adjoins the BHS. The area available for development is not considered suitable for development.
Viability and	achievability summary Achievable in medium to long term
Justification	The land is located in a high value area therefore mitigation measures should be affordable. Much would depend on the location of the proposed development
Jastineation	within the SHLAA site given the number of constraints that exist
Conclusion	within the SHLAA site given the number of constraints that exist

16 August 2018 Page 758 of 1050



16 August 2018 Page 759 of 1050

Comments 1.9km to Haslingden Primary School
Access to secondary school access within 5km (approximately 3 miles)
Comments 2.7km to Haslingden High School
Access to GP surgery access within 3km (1.8 miles)
Comments 1.8km to GP surgery in Haslingden
Access to a local centre or convenience shop no access within 1.5km (approximately 1 mile)
Comments 1.8km to Haslingden Town Centre
Access to a park or play area access within 1.5km (approximately 1 mile)
Comments 1.4km to Flax Moss playing fields
Flood risk flood zone 1 or low surface water flood risk
Comments
Ecological value not located in or adjacent to a Biological Heritage Site, Local Geodiversity Site or Core Area or Stepping Stone areas
Comments Haslingden Grane, Valley and Reservoir is a Biological Heritage Site situated approximately 200m to the south west
Recreational value presence of Public Rights Of Way or informal use
Recreational value comme Public right of way along the northern boundary of the site
Heritage assets site does not contain or adjoin a Listed Building and site is not within or adjoins a Conservation Area
Comments St Stephen is a listed building on Grane Road situated 200m to the north west but does not adjoin the site
Landscape value high landscape impact
Comments Within Reservoir Valley landscape character type, however the site adjoins an employment site
Land contamination potential contamination issues or known issues but capable of remediation
Comments There is potential land contamination due to the previous bleach works
Mineral sterilisation not within a Mineral Safeguarding Area or surface coal area
Comments
Land instability if severe instability issues or entirely or partly within a high risk development area
Comments May require further site investigation or a coal mining risk assessment
Proximity to dangerous structures not within any HSE consultation zones
Comments

16 August 2018 Page 760 of 1050

Bad neighbour site in mixed-use area (employment and residential area)
Comments Offices in active use adjoining the site to the south
Constraints due to utilities no known utilities infrastructure on site
Comments
ACHIEVABILITY
Extra costs of development if some extra costs required
Comments Landscape impact assessment. Land contamination survey and potential remediation. Coal mining risk assessment.
Market are high value market area (£190 to £210/sqm)
Comments Attractive area for housing
CONCLUSION
Availability summary Available now
Justification The site is in private ownership. The landowners are willing to develop the site for residential use in the short term.
Suitability summary Suitable in medium to long term
The site is relatively flat, has good vehicular access and is situated in proximity to a junction of the A56. Local services are not accessible within walking distances, however there is a good access to an hourly bus service. The site is within the Reservoir Valley landscape character type which is sensitive to development, although the site adjoins an employment site. Therefore a landscape impact assessment would be advise prior to development. There is potential land contamination due to the previous use of the site as bleach works, so a land contamination survey is needed. Also, about half of the site is within the Coal Authority high risk development area, therefore a Coal Mining Risk Assessment will be required. The site can become suitable for a housing shceme in the short to medium term, provided that the constraints are adequately addressed.
Viability and achievability summary Achievable now
Justification Some extra costs have been identified but since the site is in an attractive and high value market area, the development is considered viable. The development is likely to be deliverable within the short term.
Conclusion Developable in the medium to long term (within 6 to 10 years, or after 10 years)
Justification The site is available now and can become suitable for a housing scheme in the medium term. The development is considered viable and deliverable in the medium term.
Delivery (next 5 years) 0 Delivery (6 to 10 years) 14 Delivery (11 to 15 years) 0

16 August 2018 Page 761 of 1050

GENERAL INFORMATION

Site Ref SHLAA18305 Most Recent Source Officer suggestion Site Gross Area (ha) 8.94
Site Name Land south of Grane Road and west of Holcombe Road, Helmshore
Greenfield versus Brownfield Greenfield Designations None
Site Location - Urban Area, Countryside or Green Belt Countryside adjoining the urban area
Current Land Use Grazing land and access road
Characteristics of the site reducing the development area Area at high risk of surface water flooding (0.12ha)
Area available for development 8.82 Net Development Area (ha) 6.61 Density 30 dwellings per hectare Crown Copyright. Licence no.: 100023294
Yield calculated 198 Yield proposed by applicant Current planning permission
AVAILABILITY
Land ownership multiple ownership
Comments Private ownerships
Intentions of landowner landowner willing to sell the site or to deliver residential units in the medium to long term
Comments The landowner owning has no plans at the current time for development but would welcome any interest (letter received 01.12.2016).
Legal constraints / ownership issues no legal or ownership constraints known
Comments
SUITABILITY
Topography flat site or very gentle slope
Comments
Vehicular access access requires improvements
Comments Potential access off Holcombe Road or Grane Road.
Distance to strategic road network within 1.5km (approximately 1 mile)
Comments within 1km to A56/ Grane Road junction
Access by public transport medium frequency bus service (hourly) or low frequency (less then hourly) bus service within 400m (0.24 miles)
Comments Within 100m to bus stop with two hourly services
Access to primary school no access within 1.5km (approximately 1 mile)

16 August 2018 Page 762 of 1050

Comments More than 1.5km to Helmshore Primary School
Access to secondary school access within 5km (approximately 3 miles)
Comments Approximately 2.5km to Haslingden High School Specialist ArtsCollege
Access to GP surgery access within 3km (1.8 miles)
Comments Approximately 1.5km to nearest GP
Access to a local centre or convenience shop access within 1.5km (approximately 1 mile)
Comments 1.4km to Halsingden Town Centre
Access to a park or play area access within 1.5km (approximately 1 mile)
Comments 1km to Flax Moss Sports Ground
Flood risk less than 50% in flood zone 2 or affected by medium surface water flood risk
Comments Less than 10% of the site is at high and medium risk of surface water flooding. The area has been excluded from the area available for development
Ecological value adjacent to a SSSI, LNR, Biological Heritage Site, Local Geodiversity Site or Core Area or Stepping Stone areas
Comments The site adjoins Haslingden Grane, Valley and reservoirs Biological Heritage Site and a wetland and heath Core Area
Recreational value presence of Public Rights Of Way or informal use
Recreational value comme Public right of way 252 running through the site
Heritage assets site contains or adjoins a Listed Building
Comments Site adjoins St Stephen listed building
Landscape value medium landscape impact
Comments Mainly within Reservoir Valleys and small area within Settled Valleys
Land contamination no known issues
Comments
Mineral sterilisation not within a Mineral Safeguarding Area or surface coal area
Comments
Land instability if severe instability issues or entirely or partly within a high risk development area
Comments May require further site investigation or a coal mining risk assessment
Proximity to dangerous structures not within any HSE consultation zones
Comments

16 August 2018 Page 763 of 1050

Bad neighbour site in mixed-use area (employment and residential area) Comments Reservoir, residential properties, cemetery, public house, fields and offices Constraints due to utilities no known utilities infrastructure on site Comments **ACHIEVABILITY** Extra costs of development if some extra costs required Comments Heritage impact assessment. Coal mining risk assessment. Market are high value market area (£190 to £210/sqm) Comments **CONCLUSION** Available in medium to long term Availability summary Justification The landowners are not interested in developing the site in the short term, however they remain open to suggestions for development in the long term. The site can therefore become available in the future. Suitable in medium to long term Suitability summary Justification The site is not within walking distances to local services but it has good access to two hourly bus services. Less than 10% of the site is at high risk of surface water flooding, but this area has been excluded from the area available for development. The site adjoins Haslingden Grane, Valley and reservoirs Biological Heritage Site, therefore the development should protect and enhance this area and landscape screening might be required to act as a buffer. The site adjoins the listed building of St Stephen situated on Grane Road. A heritage impact assessment is required stating how the development can maintain the character of the local area and the setting of the listed building. Most of the site is within the Reservoir Valley landscape character type, therefore a landscape impact assessment is recommended. Also, approximately a fifth of the site is within the Coal Authority high risk development area, so a coal mining risk assessment is important to understand the legacy from the coal mining and how it can affect the development of the site. The site is considered suitable in the long term provided that the constraints identified are adequately addressed. Viability and achievability summary Achievable in medium to long term Justification Extra costs have been identified in relation to the development of the site (e.g. heritage impact assessment, coal mining risk assessment and potential

mitigation), but since the site is within a high value market area, the development is considered viable. No developer has expressed an interest to develop the site, therefore the site is likely to be delivered in the long term.

Developable in the medium to long term (within 6 to 10 years, or after 10 years) Conclusion

Justification The site is not available now for development but can become available in the future. The site is not currently suitable but can become suitable if the constraints identified can be adequately addressed. The development is considered viable and achievable in the long term.

16 August 2018 Page 764 of 1050 Delivery (next 5 years) 0 Delivery (6 to 10 years) 0 Delivery (11 to 15 years) 60

16 August 2018 Page 765 of 1050

GENERAL INFORMATION

Site Ref SHLAA18384 Most Recent Source Call for Sites 2016 Site Gross Area (ha) 0.36
Site Name Land at Snig Hole, Helmshore
Greenfield versus Brownfield Greenfield Designations None
Site Location - Urban Area, Countryside or Green Belt Green Belt adjoining the urban area
Current Land Use Grassland with trees
Characteristics of the site reducing the development area Trees
Area available for development 0.25 Net Development Area (ha) 0.25 Density 30 dwellings per hectare Crown Copyright. Licence no.: 100023294
Yield calculated 7 Yield proposed by applicant Current planning permission
AVAILABILITY
Land ownership single ownership
Comments Private ownership
Intentions of landowner developer/landowner willing to deliver residential units in the short term (next 5 years)
Comments The landowner expressed the interest to release the land for housing development in the short term (call for sites 2016)
Legal constraints / ownership issues covenant on the use of the site or other isues constraining the availability of the site for development
Comments Covenant restricting the height of development to four feet on part of the site.
SUITABILITY
Topography flat site or very gentle slope
Comments Gentle slope
Vehicular access access requires improvements
Comments Relatively narrow-entrance road into Snig Hole. Narrow lane is also a cycleway and used by residents to acces the play area.
Distance to strategic road network between 1.5km (approximately 1 mile) and 5.5km (approximately 3.5 miles)
Comments Access to A56 at Sykeside 1.8km
Access by public transport medium frequency bus service (hourly) or low frequency (less then hourly) bus service within 400m (0.24 miles)
Comments Very close to route of No.11 bus which is hourly during the week
Access to primary school access within 1.5km (approximately 1 mile)

16 August 2018 Page 766 of 1050

Comments 690m to Helmshore Primary School
Access to secondary school access within 1.5km (approximately 1 mile)
Comments 1175m to Haslingden High School Specialist Arts College
Access to GP surgery no access within 3km (1.8 miles)
Comments 5280m to nearest GP
Access to a local centre or convenience shop access within 1.5km (approximately 1 mile)
Comments 650m to shops at junction with Broadway
Access to a park or play area access within 300m (0.18 miles)
Comments Adjacent
Flood risk flood zone 1 or low surface water flood risk
Comments
Ecological value not located in or adjacent to a Biological Heritage Site, Local Geodiversity Site or Core Area or Stepping Stone areas
Comments
Recreational value presence of Public Rights Of Way or informal use
Recreational value comme Public Right of Way along access road. Adjacent to a Park
Heritage assets site does not contain or adjoin a Listed Building and site is not within or adjoins a Conservation Area
Comments
Landscape value low landscape impact
Comments Settled Valleys
Land contamination no known issues
Comments
Mineral sterilisation not within a Mineral Safeguarding Area or surface coal area
Comments
Land instability if no known issues and situated in a low risk development area
Comments
Proximity to dangerous structures not within any HSE consultation zones
Comments

16 August 2018 Page 767 of 1050

Bad neighbo	our site in residential or retail area
Comments	
Constraints	due to utilities no known utilities infrastructure on site
Comments	
	ACHIEVABILITY
Extra costs o	f development no extra costs to what is normally required (e.g. planning conditions, affordable housing, planning obligations)
Comments	Vehicular access improvements.
Market are	high value market area (£190 to £210/sqm)
Comments	Attractive area of Helmshore
	CONCLUSION
Availability s	ummary Available now
Justification	Owner has indicated interest in site coming forward
Suitability su	immary Suitable in medium to long term
Justification	The vehicular access requires improvement. The site is considered suitable for residential use provided careful consideration is given regarding impact onneighbouring uses (e.g. Memorial Park and play area) and subject to the limitations set out in the covenant.
Viability and	achievability summary Achievable now
Justification	No significant constraints
Conclusion	Developable in the medium to long term (within 6 to 10 years, or after 10 years)
Justification	

16 August 2018 Page 768 of 1050

0 Delivery (6 to 10 years) 7 Delivery (11 to 15 years)

Delivery (next 5 years)

GENERAL INFORMATION
Site Ref SHLAA18421 Most Recent Source Draft Local Plan Reg 18 Comment Site Gross Area (ha) 3.33
Site Name Grane Road Mills
Greenfield versus Brownfield Brownfield Designations None
Site Location - Urban Area, Countryside or Green Belt Urban Boundary
Current Land Use Two mill buildings, Swinnel Brook
Characteristics of the site reducing the development area Flood Zone 3
Area available for development 0 Net Development Area (ha) 0 Density 30 dwellings per hectare Crown Copyright. Licence no.: 1000232
Yield calculated 0 Yield proposed by applicant Current planning permission
AVAILABILITY
Land ownership single ownership
Comments Private ownership
Intentions of landowner developer/landowner willing to deliver residential units in the short term (next 5 years)
Comments Landowners have expressed an interest to change the use of the land from employment to residential.
Legal constraints / ownership issues no legal or ownership constraints known
Comments
SUITABILITY
Topography flat site or very gentle slope
Comments
Vehicular access good access or adjacent to road
Comments Access of Grane Road
Distance to strategic road network within 1.5km (approximately 1 mile)
Comments Within 200m to A56 junction
Access by public transport medium frequency bus service (hourly) or low frequency (less then hourly) bus service within 400m (0.24 miles)
Comments Adjacent to bus stop on Grane Road with 2 medium frequency bus routes (11 and 481)
Access to primary school access within 1.5km (approximately 1 mile)

16 August 2018 Page 769 of 1050

Comments Within 1km to Haslingden Primary School
Access to secondary school access within 5km (approximately 3 miles)
Comments 2.3km to Haslingden High School
Access to GP surgery access within 1km (0.6 miles)
Comments within 900m to Haslingden Medical Centre
Access to a local centre or convenience shop access within 1.5km (approximately 1 mile)
Comments Within 800m to Haslingden Town Centre
Access to a park or play area access within 1.5km (approximately 1 mile)
Comments 400m to Haslingden Sports Centre
Flood risk more than 50% in flood zone 2 or affected by medium surface water flood risk, or more than 10% in flood zone 3 or affected by high surface water flood risk
Comments More then 50% of the site is within flood zone 3. There is also an area of high risk of surface water flooding.
Ecological value not located in or adjacent to a Biological Heritage Site, Local Geodiversity Site or Core Area or Stepping Stone areas
Comments
Recreational value no recreational value
Recreational value comme
Heritage assets site does not contain or adjoin a Listed Building and site is not within or adjoins a Conservation Area
Comments
Landscape value low landscape impact
Comments Suburban landscape character type
Land contamination potential contamination issues or known issues but capable of remediation
Comments
Mineral sterilisation not within a Mineral Safeguarding Area or surface coal area
Comments
Land instability if severe instability issues or entirely or partly within a high risk development area
Comments May require further site investigation or a coal mining risk assessment
Proximity to dangerous structures within inner or middle HSE consultation zones
Comments

16 August 2018 Page 770 of 1050

Bad neighbour site in mixed-use area (employment and residential area)
Comments Business Park across Grane Road
Constraints due to utilities presence of utilities infrastructure on site that can affect development
Comments Sewer persent underground and culvert
ACHIEVABILITY
Extra costs of development if some extra costs required
Comments Fllod risk mitigation. Land contamination survey and potential decontamination costs. Coal risk assessment.
Market are high value market area (£190 to £210/sqm)
Comments
CONCLUSION
Availability summary Available now
Justification the Landowners have expressed an interest to change the use of the site to residential.
Suitability summary Not suitable
Justification The site is largely within flood zone 3, it is also located within the middle and outer consultation zones of a high-pressure gas pipeline. There is likely to be contamination on site. The site is not cosnidered suitable for residential use
Viability and achievability summary Achievable in medium to long term
Justification Extra costs are involved to change the sue of the site. Development can however be marginally viable.
Conclusion Not developable or not to be included in the SHLAA
Justification Although the site is available for development, the site is not considered suitable for residnetial use due to severe flood risk, its proximity to a high pressure gas pipeline and potnmetial land contamination.
Delivery (next 5 years) 0 Delivery (6 to 10 years) 0 Delivery (11 to 15 years) 0

16 August 2018 Page 771 of 1050

GENERAL INFORMATION

Site Ref SHLAA18431 Most Recent Source Planning agent (June 2018)	Site Gross Area (ha)	0.62	- 157 57
Site Name Land west of Holcombe Road, Helmshore			- 1/3 - 10 - 10
Greenfield versus Brownfield Greenfield Designations None			
Site Location - Urban Area, Countryside or Green Belt Countryside adjoining the urban area			/
Current Land Use Grassland, outbuildings and trees			
Characteristics of the site reducing the development area None			
Area available for development 0.62 Net Development Area (ha) 0.56 Density 30 dwellings pe	er hectare	Crown Copy	right. Licence no.: 100023294
Yield calculated 17 Yield proposed by applicant 20 Current planning permission			
AVAILABILITY			
Land ownership single ownership			
Comments Private ownership			
Intentions of landowner developer/landowner willing to deliver residential units in the short term (next	5 years)		
Comments Planning agent proposed site for a residential scheme in June 2018			
Legal constraints / ownership issues no legal or ownership constraints known			
Comments No known issues.			
SUITABILITY			
Topography flat site or very gentle slope			
Comments Site slopes gently to the south			
Vehicular access good access or adjacent to road			
Comments Potential access off Holcombe Road			
Distance to strategic road network within 1.5km (approximately 1 mile)			
Comments 825m to A56/ Grane Road junction			
Access by public transport medium frequency bus service (hourly) or low frequency (less then hourly) bus	s service within 400m (0.24	I miles)	
Comments Within 100m to bus stop with two hourly services			
Access to primary school no access within 1 5km (approximately 1 mile)			

16 August 2018 Page 772 of 1050

Comments More than 1.5km to Helmshore Primary School
Access to secondary school access within 5km (approximately 3 miles)
Comments Approximately 2.5km to Haslingden High School Specialist ArtsCollege
Access to GP surgery access within 3km (1.8 miles)
Comments Approximately 1.5km to nearest GP
Access to a local centre or convenience shop access within 1.5km (approximately 1 mile)
Comments 1.4km to Haslingden Town Centre
Access to a park or play area access within 1.5km (approximately 1 mile)
Comments 1km to Flax Moss Sports Ground
Flood risk flood zone 1 or low surface water flood risk
Comments Flood zone 1
Ecological value not located in or adjacent to a Biological Heritage Site, Local Geodiversity Site or Core Area or Stepping Stone areas
Comments Haslingden Grane Valley and Reservoirs Biological Heriatge Site situated to the south west but not adjoining the site
Recreational value presence of Public Rights Of Way or informal use
Recreational value comme Public Right of Way along the western boundary of the site
Heritage assets site does not contain or adjoin a Listed Building and site is not within or adjoins a Conservation Area
Comments Listing building to the north-west of the site (St Stephen). The development should not negatively impact on its setting.
Landscape value medium landscape impact
Comments Site within Settled Valleys and Reservoir Valleys character types. The long view from Holcombe Road are likely to be affected by a housing scheme.
Land contamination no known issues
Comments No known issues
Mineral sterilisation not within a Mineral Safeguarding Area or surface coal area
Comments
Land instability issues or entirely or partly within a high risk development area
Comments May require further site investigation or a coal mining risk assessment
Proximity to dangerous structures not within any HSE consultation zones
Comments

16 August 2018 Page 773 of 1050

Bad neighbour site in residential or retail area
Comments Fields to the west, south and east. Public house, car park and residential property to the north
Constraints due to utilities no known utilities infrastructure on site
Comments
ACHIEVABILITY
Extra costs of development no extra costs to what is normally required (e.g. planning conditions, affordable housing, planning obligations)
Comments
Market are high value market area (£190 to £210/sqm)
Comments Attractive area
CONCLUSION
Availability summary Available now
Justification The land is available for development within the short term.
Suitability summary Suitable now
The site has a fair acces to most local services except to a primary school. The closest primary school is situated more than 1.5km away. The site is currently greenfield and provides long open views toward the west from Holcombe Road. A landscape assessment should be undertaken to understand the impact of a potential development. A small part fo the site is within the Coal Authority high risk development area, therefore a cosnultation is required with the statutory consultee. The site is considered suitable for residnetial development subject to a landscape assessment and the consultation with the Coal Authority.
Viability and achievability summary Achievable now Achievable now
Justification No extra costs are expected and the site is situated within a high value market area, therefore the development is considered viable.
Conclusion Deliverable in the next 5 years
The site is available and suitable for resindetial use subject to a landscpae impact assessment and consultation with the Coal Authority. A traffic impact assessment is likely to be required, especially if the site to the east is also considered for a large residential scheme. The development is considered achievable within the short term.
Delivery (next 5 years) 20 Delivery (6 to 10 years) 0 Delivery (11 to 15 years) 0

16 August 2018 Page 774 of 1050

Waterfoot, Lumb, Cowpe & Water

16 August 2018 Page 775 of 1050

WARD Hareholme

16 August 2018 Page 776 of 1050

GENERAL INFORMATION

Site Ref SHLAA16134 Most Recent Source SHLAA 2015 Site Gross Area (ha) 0.41
Site Name Land off Queensway, Staghills, Waterfoot
Greenfield versus Brownfield Greenfield Designations Greenlands
Site Location - Urban Area, Countryside or Green Belt Urban Boundary
Current Land Use Grassland with scattered shrubs and trees
Characteristics of the site reducing the development area None
Area available for development 0.41 Net Development Area (ha) 0.36 Density 30 dwellings per hectare Crown Copyright. Licence no.: 100023294
Yield calculated 11 Yield proposed by applicant Current planning permission
AVAILABILITY
Land ownership unknown ownership
Comments No entry in the Land Registry
Intentions of landowner intentions unknown or not willing to release the site
Comments Intentions unknown
Legal constraints / ownership issues no legal or ownership constraints known
Comments
SUITABILITY
Topography gradient present but can be mitigated
Comments
Vehicular access access is a major constraint and significant new infrastructure is required
Comments Only accessible by footpath. New access will be needed.
Distance to strategic road network between 1.5km (approximately 1 mile) and 5.5km (approximately 3.5 miles)
Comments 5.1km to A56/ A682 junction
Access by public transport medium frequency bus service (hourly) or low frequency (less then hourly) bus service within 400m (0.24 miles)
Comments 125m to 3 hourly bus services on Burnley Road East and 250m to bus stop with 2 services on Staghills Road
Access to primary school access within 500m (0.31 miles)

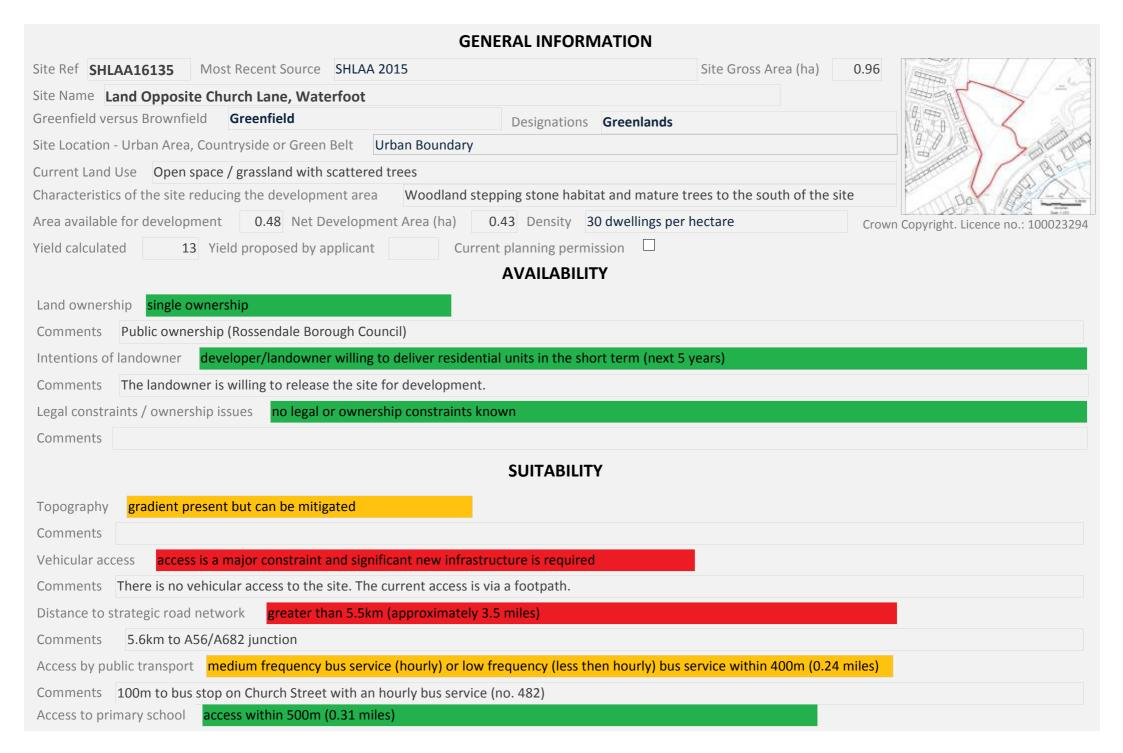
16 August 2018 Page 777 of 1050

Comments 400m to St Nicholas Primary School
Access to secondary school access within 1.5km (approximately 1 mile)
Comments 1.1km to BRGS
Access to GP surgery access within 3km (1.8 miles)
Comments 1.4km to Waterfoot Health Centre
Access to a local centre or convenience shop access within 1.5km (approximately 1 mile)
Comments 780m to Waterfoot food and booze convenience store
Access to a park or play area access within 1.5km (approximately 1 mile)
Comments 650m to Staghills play area
Flood risk flood zone 1 or low surface water flood risk
Comments The footpath leading to the site is at medium risk of surface water flooding.
Ecological value not located in or adjacent to a Biological Heritage Site, Local Geodiversity Site or Core Area or Stepping Stone areas
Comments Woodland Stepping Stone Habitat
Recreational value presence of Public Rights Of Way or informal use
Recreational value comme Informal recreational value. Public footpath along the eastern boundary of the site
Heritage assets site does not contain or adjoin a Listed Building and site is not within or adjoins a Conservation Area
Comments 150m to Sundial listed building and within 200m to St Nicholas Church listed building grade II*
Landscape value low landscape impact
Comments Within Industrial Age landscape character type
Land contamination no known issues
Comments
Mineral sterilisation not within a Mineral Safeguarding Area or surface coal area
Comments
Land instability if no known issues and situated in a low risk development area
Comments
Proximity to dangerous structures not within any HSE consultation zones
Comments

16 August 2018 Page 778 of 1050

Bad neighbour site in residential or retail area
Comments Residential properties to the north and south, woodland to the west and east
Constraints due to utilities no known utilities infrastructure on site
Comments Some utilities infrastructure present on site
ACHIEVABILITY
Extra costs of development if significant extra costs required
Comments New access infrastructure required, land engineering to flatten part of the site.
Market are medium value market area (£170/sqm)
Comments
CONCLUSION
Availability summary Not available
Justification The ownership and the intentions of the landowners are unknown. The site is not considered available for development.
Suitability summary Suitable in medium to long term
There is a gradient on site, therefore some land engineering could be required prior to development. Access is a significant constraint as there is no current vehicular access. The site is only accessible via a public footpath. The development of the site will require the construction of a new access. Most local services are accessible by walking except the GP surgery that can be accessed by public transport. The site can become suitable in the long term if a new vehicular access is provided.
Viability and achievability summary Achievable in medium to long term
Justification A significant extra cost associated to the development is the provision of a new vehicular access, potential land engineering will be needed to flatten the site. The site is in a medium value market. The development is considered to be marginally viable and achievable within the medium term.
Conclusion Not developable or not to be included in the SHLAA
The site is not available as the land ownership is unknown (no entry in the Land Registry). The site can become suitable in the long term once a vehicular access is provided. The development is considered marginally viable due to the significant costs of providing a new vehicular access infrastructure and can be achieved in the short term. Overall the site is not considered developable.
Delivery (next 5 years) 0 Delivery (6 to 10 years) 0 Delivery (11 to 15 years) 0

16 August 2018 Page 779 of 1050



16 August 2018 Page 780 of 1050

Comments within 300m to St Nicholas Primary School
Access to secondary school access within 1.5km (approximately 1 mile)
Comments 850m to BRGS
Access to GP surgery access within 3km (1.8 miles)
Comments 1.2km to Waterfoot Health Centre
Access to a local centre or convenience shop access within 500m (0.31 miles)
Comments 400m to convenience store on Top Barn Lane
Access to a park or play area access within 1.5km (approximately 1 mile)
Comments 500m to play area at Staghills
Flood risk less than 50% in flood zone 2 or affected by medium surface water flood risk
Comments Some areas within the southern half of the site are affected by medium and low risk of surface water flooding
Ecological value located in a Biological Heritage Site, Local Geodiversity Site or Core Area or Stepping Stone areas
Comments Majority of the site within a Woodland Stepping Stone Habitat. Area available for development has been reduced by 50% to protect part of the habitat.
Recreational value presence of Public Rights Of Way or informal use
Recreational value comme Public footpaths going through the site and along the western boundary of the site
Heritage assets site contains or adjoins a Listed Building
Comments The site adjoins the curtilage of St Nicholas Church (listed building grade II*)
Landscape value low landscape impact
Comments Within Industrial Age landscape character type
Land contamination no known issues
Comments
Mineral sterilisation not within a Mineral Safeguarding Area or surface coal area
Comments
Land instability if no known issues and situated in a low risk development area
Comments
Proximity to dangerous structures not within any HSE consultation zones
Comments

16 August 2018 Page 781 of 1050

Bad neighbour site in residential or retail area
Comments Residential properties and grassland to the west, church's cemetery to the north, woodland to the east and south
Constraints due to utilities presence of utilities infrastructure on site that can affect development
Comments Utilities infrastructure present on site
ACHIEVABILITY
Extra costs of development if significant extra costs required
Comments New vehicular access, ecological assessment / mitigation, high quality design and materials to preserve the setting of the adjoining heritage asset
Market are medium value market area (£170/sqm)
Comments
CONCLUSION
Availability summary Available now
Justification The site is in public ownership and is available for release.
Suitability summary Suitable in medium to long term
Access is a major constraint as there is no current vehicular access but only a footpath leading to the site. The site is also situated further than 5.5 km /3.5 miles away from a strategic road, however there is a good access to an hourly bus service. Most local services are within walking distances. The area at medium risk of surface flooding is within the wooded area of the site which has been excluded from the developable area. A large part of the site excluding a grassland area at the centre, is designated as a Woodland Stepping Stone Habitat on the Lancashire Ecological network map and is therefore important for the preservation of species requiring this type of habitat. The wooded area as said before has been excluded from the developable area therefore this part of the habitat will be preserved. The public footpaths going through the site should be retained. The site adjoins the curtilage of St Nicholas Church which is a Listed Building (grade II*). Particular attention to the setting of the church will be required prior to development, as the development should not negatively affect the setting of the building and the local character of the area. The site is not considered suitable for a housing development due to the significant constraints (e.g. new vehicular access needed, adjoins St Nicholas Church curtilage, high ecological value).
Viability and achievability summary Achievable in medium to long term
Justification There are significant extra costs associated with the development such as a new vehicular access, an ecological and heritage assessment. The site is situated within a medium value market area, therefore the development is likely to be marginally viable.
Conclusion Not developable or not to be included in the SHLAA
Justification The site is available now for residential development. The site requires a new vehicular access is adjoining St Nicholas Church and has high ecological value. Therefore the development is not considerd suitable for development. The site is not developable.
Delivery (next 5 years) 0 Delivery (6 to 10 years) 0 Delivery (11 to 15 years) 0

16 August 2018 Page 782 of 1050

GENERAL INFORMATION

Site Ref SHLAA16136 Most Recent Source SHLAA 2015	Site Gross Area (ha)	1.48
Site Name Garage Colony Off Turnpike, Waterfoot		THE PLANT OF THE P
Greenfield versus Brownfield Split greenfield and brownfield Designations Greenlands		
Site Location - Urban Area, Countryside or Green Belt		
Current Land Use Largely woodland, Trickett's Memorial Ground, footpaths and garage colony		A Darie
Characteristics of the site reducing the development area Trickett's Memorial Ground. Woodland design Habitat (1.42ha).	anted as Woodland Steppir	ng Stone
Area available for development 0.11 Net Development Area (ha) 0.11 Density 30 dwellings pe	er hectare	Crown Copyright. Licence no.: 100023294
Yield calculated 3 Yield proposed by applicant Current planning permission		
AVAILABILITY		
Land ownership single ownership		
Comments Public ownership (RBC)		
Intentions of landowner developer/landowner willing to deliver residential units in the short term (next	5 years)	
Comments Landowner willing to release the site for housing development.		
Legal constraints / ownership issues no legal or ownership constraints known		
Comments		
SUITABILITY		
Topography gradient present but can be mitigated		
Comments Steep gradient on part of the site		
Vehicular access access requires improvements		
Comments Potential access off Turnpike (steep road with poor visibility) via Thistlemount Mews		
Distance to strategic road network between 1.5km (approximately 1 mile) and 5.5km (approximately 3.	5 miles)	
Comments Approximately 5.1km to A 56 / A682 junction		
Access by public transport medium frequency bus service (hourly) or low frequency (less then hourly) bus	s service within 400m (0.24	miles)
Comments 130m to bus stop with hourly services (401, 483 and 10)		
Access to primary school access within 1.5km (approximately 1 mile)		

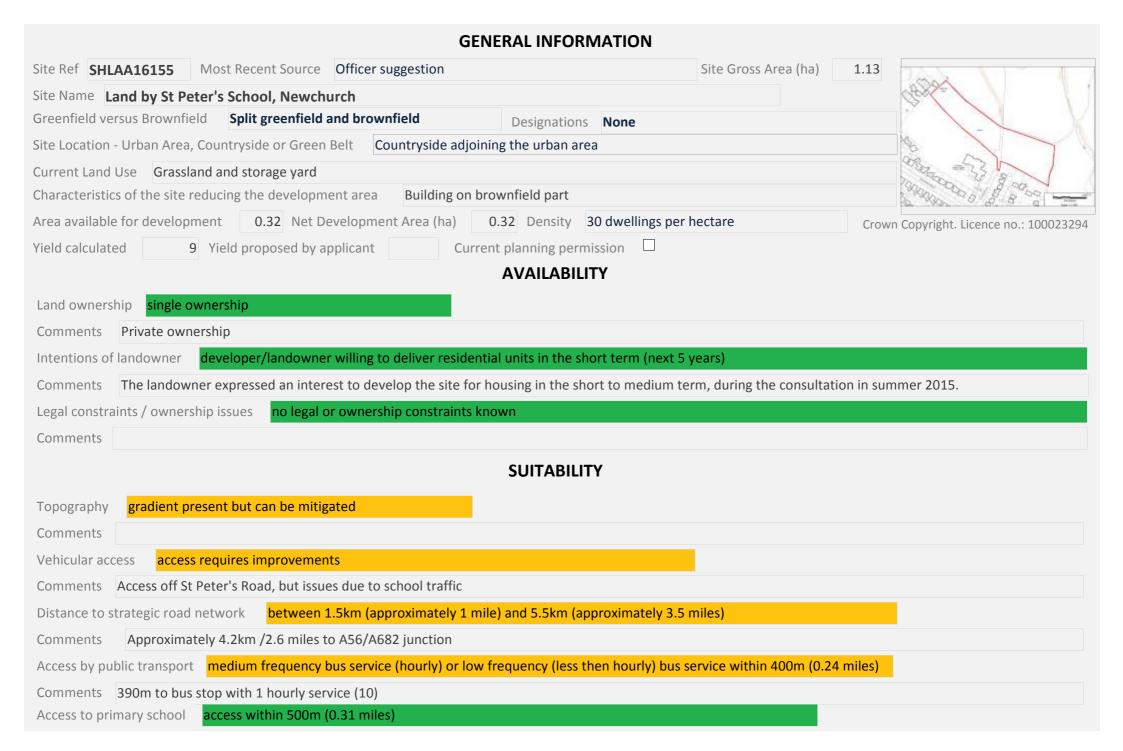
16 August 2018 Page 783 of 1050

Comments 570m to Waterfoot Primary School
Access to secondary school access within 1.5km (approximately 1 mile)
Comments 500m to Bacup and Rawtenstall Grammar School
Access to GP surgery access within 1km (0.6 miles)
Comments Approximately 800m to Waterfoot Health Centre
Access to a local centre or convenience shop access within 500m (0.31 miles)
Comments 170m to convenience store on Burnley Road East
Access to a park or play area access within 300m (0.18 miles)
Comments 300m to Bowling Green on Gaghills Road and 600m to Edgeside Park
Flood risk flood zone 1 or low surface water flood risk
Comments
Ecological value located in a Biological Heritage Site, Local Geodiversity Site or Core Area or Stepping Stone areas
Comments Woodland designated as Woodland stepping stone habitat (1.42ha)
Recreational value site within or contains park, play area or playing pitch currently in use
Recreational value comme Trickett's Memorial Ground. Also, a public right of way goes through the site
Heritage assets site contains or adjoins a Listed Building
Comments Adjoins graveyard of St Nicholas, Church Street which is a listed building grade II*. Sundial is also situated in the vicinity (grade II)
Landscape value low landscape impact
Comments Within Industrial Age landscape character type
Land contamination no known issues
Comments
Mineral sterilisation not within a Mineral Safeguarding Area or surface coal area
Comments
Land instability if no known issues and situated in a low risk development area
Comments
Proximity to dangerous structures not within any HSE consultation zones

16 August 2018 Page 784 of 1050

Comments
Bad neighbour site in residential or retail area
Comments
Constraints due to utilities presence of utilities infrastructure on site that can affect development
Comments
ACHIEVABILITY
Extra costs of development if some extra costs required
Comments Land engineering works to flatten the site. Vehicular access requires improvements (access via Turnpike which is a steep road). Ecological Impact Assessment. Good design and high quality material.
Market are medium value market area (£170/sqm)
Comments
CONCLUSION
Availability summary Available now
Justification The site is in public ownership and is availabe for a housing development.
Suitability summary Not suitable
The site is largely covered by woodland which is designated as a Stepping Stone Habitat on the Lancashire Ecological Network maps. The site is also very steep. Trickett's Memorial Ground is situated within the site. The garage colony to the east of the site can be developed, however the area available could lead to the construction of 3 dwellings. The site falls below the threshold for inclusion within the SHLAA.
Viability and achievability summary Achievable in medium to long term
Justification
Conclusion Not developable or not to be included in the SHLAA
Justification Due to the woodland area and the presence of Trickett's Memorial Ground only the area of the garage colony can be developable. This area of 0.11ha is too small to deliver 5 or more dwellings, therefore the site should not be included in the SHLAA.
Delivery (next 5 years) 0 Delivery (6 to 10 years) 0 Delivery (11 to 15 years) 0

16 August 2018 Page 785 of 1050



16 August 2018 Page 786 of 1050

Comments Adjacent to land
Access to secondary school access within 5km (approximately 3 miles)
Comments 2000m to Fearns Community Sports College
Access to GP surgery access within 3km (1.8 miles)
Comments 1500m to nearest GP
Access to a local centre or convenience shop access within 500m (0.31 miles)
Comments 390m to local store on Top Barn Lane
Access to a park or play area access within 1.5km (approximately 1 mile)
Comments 1100m to nearest park
Flood risk flood zone 1 or low surface water flood risk
Comments Flood zone 1
Ecological value adjacent to a SSSI, LNR, Biological Heritage Site, Local Geodiversity Site or Core Area or Stepping Stone areas
Comments 55m to a Local Geodiversity Site "Newchurch erratic"
Recreational value presence of Public Rights Of Way or informal use
Recreational value comme Public right of way going through the site as the continuation of St Peter's Road and along the northern boundary
Heritage assets site contains or adjoins a Listed Building
Comments Heightside, Newchurch Road is a listed building grade II situated 60m away from the western boundary
Landscape value medium landscape impact
Comments The site is within the Settled Valleys landscape character type however it is situated in a very prominent location.
Land contamination no known issues
Comments
Mineral sterilisation not within a Mineral Safeguarding Area or surface coal area
Comments
Land instability if no known issues and situated in a low risk development area
Comments
Proximity to dangerous structures not within any HSE consultation zones
Comments

16 August 2018 Page 787 of 1050

Bad neighbour site in residential or retail area Comments School to the south, and surrounded by grassland Constraints due to utilities no known utilities infrastructure on site Comments **ACHIEVABILITY** Extra costs of development if some extra costs required Comments Land engineering work to flatten the site. Environmental and heritage assessment due to the presence of a Local Geodiversity Site and listed buildings in the vicinity. Market are high value market area (£190 to £210/sqm) Comments CONCLUSION Availability summary Available now Justification | The landowner is willing to develop the site for residential use as expressed in a comment received during the consultation in summer 2015. The site is available now. Suitable in medium to long term Suitability summary Justification There is a pronounced slope on parts of the site, therefore land engineering might be required prior to development. There is good access from St Peter's Road but potential traffic conflicts at peak times. The site is situated 2.6 miles away from a strategic road network. There are 2 bus services within walking distance from the site. A primary school adjoins the site and a local shop is within walking distance. Other local services such as the secondary school, GP surgery and local park / play area are not within walking distances but can be accessed by public transport. The site is in the vicinity of a Local Geodiversity Site so an environmental /geological study is recommended to assess potential would be important to understand if there is likely to be an impact on the setting or character of the property. The site is considered suitable in the medium term for housing provided that the development has no negative impacts on the adjoining Listed Building and Local Geodiversity Site. Also, land engineering works might be required prior to deliver houses on site. Viability and achievability summary Achievable in medium to long term Justification | There are extra costs associated with the development (e.g. Land engineering works to flatten the site, environmental /geological assessment, heritage assessment). However, the site is situated in a high value market area and the development is considered viable. No developer has expressed an interest to develop the site, therefore the dwellings are more likely to be delivered in the medium term rather than the short term. Developable in the medium to long term (within 6 to 10 years, or after 10 years) Conclusion Justification | The site is available now, as the landowner has expressed an interest to develop the site for residential use. The site is considered suitable in the medium term provided that the topography and the proximity to a Listed Building and Local Geodiversity Site can be adequately addressed. Particular attention should be given to the location of the primary school adjoining the site, especially regarding traffic issues. The development is considered viable and is expected to be

16 August 2018 Page 788 of 1050

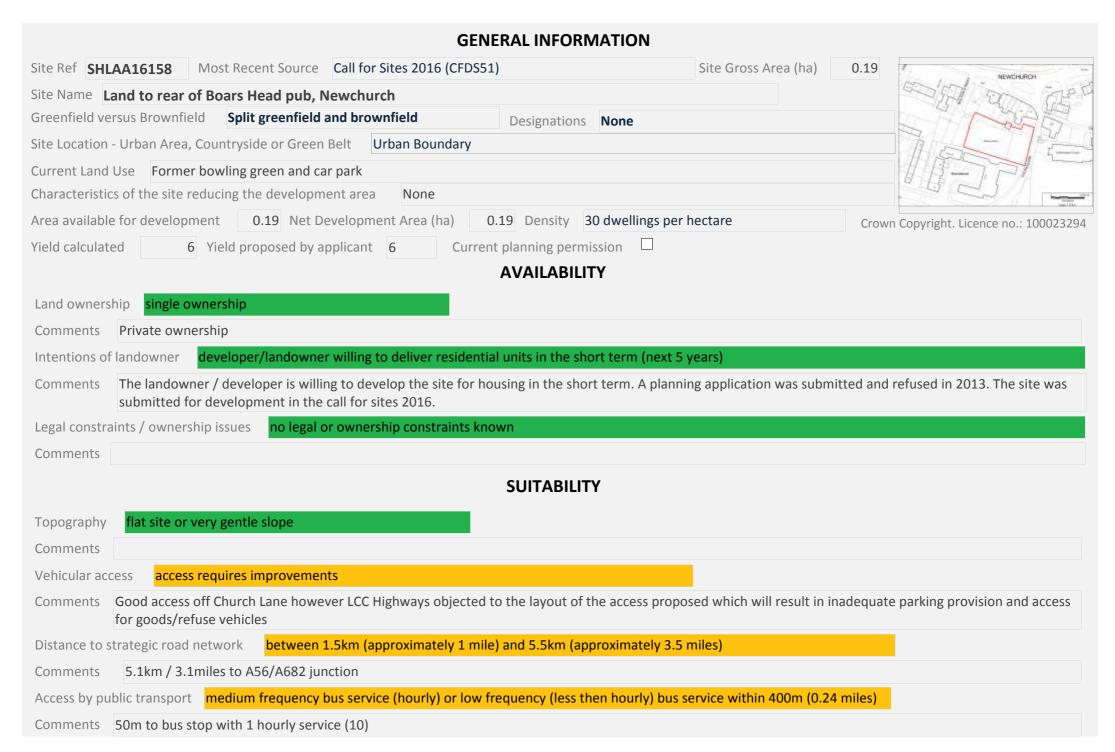
achieved in the medium term.

Delivery (next 5 years) 0 Delivery (6 to 10 years)

9 Delivery (11 to 15 years)

0

16 August 2018 Page 789 of 1050



16 August 2018 Page 790 of 1050

Access to primary school access within 500m (0.31 miles)
Comments 420m to St Peter's Roman Catholic Primary School
Access to secondary school access within 1.5km (approximately 1 mile)
Comments 835m to Bacup and Rawtenstall grammar school
Access to GP surgery access within 3km (1.8 miles)
Comments 1200m to nearest GP
Access to a local centre or convenience shop access within 500m (0.31 miles)
Comments 400m to local store on Top Barn Lane
Access to a park or play area access within 1.5km (approximately 1 mile)
Comments 610m to playground off Staghills Road
Flood risk flood zone 1 or low surface water flood risk
Comments There is an area at low risk of surface water flooding to the south of the site but not within the site.
Ecological value adjacent to a SSSI, LNR, Biological Heritage Site, Local Geodiversity Site or Core Area or Stepping Stone areas
Comments The site adjoins a woodland stepping stone habitat situated on the other side of Church lane. There are 2 TPO on the site.
Recreational value presence of Public Rights Of Way or informal use
Recreational value comme The site is a former bowling green. Sports England objected to the latest planning application on the basis that the assessment does not show that the bowling green is surplus to requirements.
Heritage assets site contains or adjoins a Listed Building
The site is adjacent to St Nicholas Church which is a listed building grade II* situated on the other side of Church Lane. The site also adjoins no. 63 and 65 Newchurch Road which are listed.
Landscape value low landscape impact
Comments Mostly industrial age with north of the site being historic core
Land contamination no known issues
Comments
Mineral sterilisation not within a Mineral Safeguarding Area or surface coal area
Comments
Land instability if no known issues and situated in a low risk development area

16 August 2018 Page 791 of 1050

Comments
Proximity to dangerous structures not within any HSE consultation zones
Comments
Bad neighbour site in residential or retail area
Comments Surrounding by residential use, a Church and public houses
Constraints due to utilities no known utilities infrastructure on site
Comments
ACHIEVABILITY
Extra costs of development if some extra costs required
Some extra costs aea requires such as: heritage impact assessment, vehicular access improvements and provision of an alternative bowling green or commuted sum.
Market are medium value market area (£170/sqm)
Comments
CONCLUSION
Availability summary Available now
Planning permission for the erection of 6 dwellings was submitted and then refused in 2013 (2013/0513). The land is owned by a developer willing to develop the site for residential use (a call for sites was submitted in 2016)
Suitability summary Suitable now
The site is relatively flat and has a good access from Church Lane. However the layout of the access needs to be improved in accordance with LCC Highways comments. An hourly bus service is accessible within walking distance. Most local services are accessible within walking distance apart from the GP surgery which can be accessed by public transport. The site is adjacent to a woodland stepping stone habitat identified on the Lancashire ecological network map, therefore the developer should avoid or mitigate any negative impacts on this important habitat. The site was previously used as a bowling green and Sports England objected to the latest planning application based on the fact that the assessment provided by the applicant did not show that the bowling green was surplus to requirements. Sports England suggested the applicant to replace the bowling green or provided a commuted sum. Several listed buildings are adjoining the site including St Nicholas Church which is a grade II* building. An appropriate heritage assessment is recommended together with a high quality design and materials for the scheme. The site is considered suitable in the short term provided that the ecological and historical importance of the sites in the vicinity are safeguarded, the vehicular access is improved and an alternative bowling green is provided (or commuted sum).
Viability and achievability summary Achievable now
Justification There are extra costs associated with the development (e.g. heritage assessment and high quality design and materials), however the site is situated in a

16 August 2018 Page 792 of 1050

medium value market area and therefore the development is considered viable. The developer owns the site and applied for planning permission in 2013. The development is considered achievable in the short term.

Conclusion

Deliverable in the next 5 years

The site is owned by a developer who has submitted an interest in developing the site (planning application submitted in 2013 and call for sites in 2016). Therefore the site is available for development. The site is suitable provided that the scheme will protect the ecological importance of the adjoining woodland and the historical value of the adjoining historical assets. Also, the access layout as submitted in the latest planning application should be modify according to LCC Highways comments.

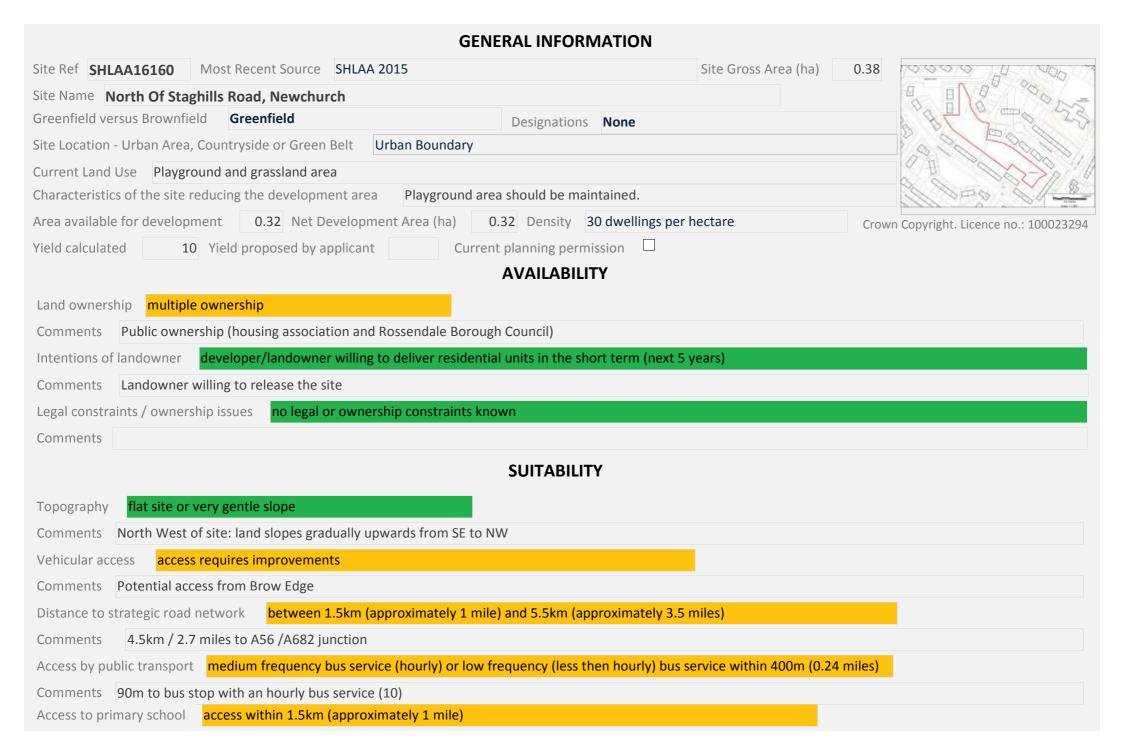
Delivery (next 5 years)

6 Delivery (6 to 10 years)

0 Delivery (11 to 15 years)

0

16 August 2018 Page 793 of 1050



16 August 2018 Page 794 of 1050

Comments 750m to St Peter's Roman Catholic primary school
Access to secondary school access within 5km (approximately 3 miles)
Comments 1620m to Bacup and Rawtenstall Grammar School
Access to GP surgery access within 3km (1.8 miles)
Comments 2000m to nearest GP
Access to a local centre or convenience shop access within 500m (0.31 miles)
Comments 350m to local store on Top Barn Lane
Access to a park or play area access within 300m (0.18 miles)
Comments Playground area to be maintained on site
Flood risk flood zone 1 or low surface water flood risk
Comments About 10% of the site at low risk of surface water flooding
Ecological value not located in or adjacent to a Biological Heritage Site, Local Geodiversity Site or Core Area or Stepping Stone areas
Comments
Recreational value site within or contains park, play area or playing pitch currently in use
Recreational value comme A playground is situated to the south east of the site and should be maintained. The playground has been excluded from the development area.
Heritage assets site does not contain or adjoin a Listed Building and site is not within or adjoins a Conservation Area
Comments
Landscape value low landscape impact
Comments Half industrial age half suburban
Land contamination no known issues
Comments
Mineral sterilisation not within a Mineral Safeguarding Area or surface coal area
Comments
Land instability if no known issues and situated in a low risk development area
Comments
Proximity to dangerous structures not within any HSE consultation zones
Comments

16 August 2018 Page 795 of 1050

Bad neighbour site in residential or retail area
Comments
Constraints due to utilities presence of utilities infrastructure on site that can affect development
Comments Waste water infrastructure going through the site
ACHIEVABILITY
Extra costs of development if some extra costs required
Comments Access improvement.
Market are medium value market area (£170/sqm)
Comments
CONCLUSION
Availability summary Available now
Justification The site is in public ownership and the landowners are willing to release the site for residential development in the short term.
Suitability summary Suitable now
There is potential access off Brow Edge. There is a pronounced slope on the site, especially in the North West section, however, it does not prohibit development. The site is situated less than 3 miles from a strategic road and in proximity to a bus stop providing access to an hourly bus service. Most local services are within walking distances except the secondary school and GP surgery, which can be accessed by public transport. A playground is located in the south eastern section of the site and should be retained as part of the development. No other physical constraints were identified. The site is considered suitable provide that the access is improved and the playground area is maintained.
Viability and achievability summary Achievable in medium to long term
The access requires improvement, however the site is situated in a medium value market area and therefore the development is considered viable. Part of the site is owned by a housing association that has not expressed the interest to build in the short term, therefore the site is considered to be achievable in the medium to long term.
Conclusion Developable in the medium to long term (within 6 to 10 years, or after 10 years)
The site is available now and suitable for housing development provided that the access is improved and that the playground area is maintained. The development is viable, however the housing association has not expressed an interest to develop houses in the short term, therefore the delivery is expected to be in the medium to long term.
Delivery (next 5 years) 0 Delivery (6 to 10 years) 10 Delivery (11 to 15 years) 0

16 August 2018 Page 796 of 1050

GENERAL INFORMATION

Site Ref SHLAA16161 Most Recent Source Housing Association Site Gross Area (ha) 5.07
Site Name Hareholme, Newchurch
Greenfield versus Brownfield Greenfield Designations Greenland and Recreation Area
Site Location - Urban Area, Countryside or Green Belt Urban Boundary
Current Land Use Mainly woodland, small grassland area and footpath
Characteristics of the site reducing the development area Woodland
Area available for development 0.31 Net Development Area (ha) 0.31 Density 30 dwellings per hectare Crown Copyright. Licence no.: 100023294
Yield calculated 9 Yield proposed by applicant Current planning permission
AVAILABILITY
Land ownership single ownership
Comments Public ownership (Rossendale Borough Council)
Intentions of landowner developer/landowner willing to deliver residential units in the short term (next 5 years)
Comments The landowner is willing to release the site for housing development.
Legal constraints / ownership issues no legal or ownership constraints known
Comments
SUITABILITY
Topography gradient present but can be mitigated
Comments There is pronounced slope on the site.
Vehicular access good access or adjacent to road
Comments Access off Woodlands Close
Distance to strategic road network between 1.5km (approximately 1 mile) and 5.5km (approximately 3.5 miles)
Comments 4.4 km / 2.7 miles to A56/ A682 junction
Access by public transport medium frequency bus service (hourly) or low frequency (less then hourly) bus service within 400m (0.24 miles)
Comments 65m to bus stop with an hourly service (10)
Access to primary school access within 1.5km (approximately 1 mile)

16 August 2018 Page 797 of 1050

Comments	680m to Newchurch St Nicholas Church of England Primary School
Access to sec	condary school access within 5km (approximately 3 miles)
Comments	1600m to Bacup and Rawtenstall Grammar School
Access to GP	surgery access within 3km (1.8 miles)
Comments	1700m to nearest GP
Access to a lo	ocal centre or convenience shop access within 500m (0.31 miles)
Comments	335m to local shop on Top Barn Lane
Access to a p	ark or play area access within 300m (0.18 miles)
Comments	250m to play area at Staghills Road
Flood risk	less than 50% in flood zone 2 or affected by medium surface water flood risk
Comments	Less than 10% of the site is within flood zone 3 and flood zone 2 in the vicinity of the River Irwell. This area is excluded from the developable area. The northern part of the site is at low risk of surface water flooding.
Ecological va	lue located in a Biological Heritage Site, Local Geodiversity Site or Core Area or Stepping Stone areas
Comments	Grassland and woodland stepping stone habitat within the northern part of the site
Recreational	value site within or contains park, play area or playing pitch currently in use
Recreational	value comme Northern and eastern part of the site adjacent to Woodlands Close is a grassland area used for kick around.
Heritage asse	site contains or adjoins a Listed Building
Comments	Staghills Lodge is a Listed Building grade II adjoining the southern boundary of the site
Landscape va	lue low landscape impact
Comments	Half Suburban, half industrial age
Land contam	ination potential contamination issues or known issues but capable of remediation
Comments	The grassland area adjacent to Woodlands Close has contaminated land issues. An assessment of the extent of the contamination and mitigation measures is required.
Mineral steri	lisation not within a Mineral Safeguarding Area or surface coal area
Comments	
Land instabil	ity if no known issues and situated in a low risk development area
Comments	

16 August 2018 Page 798 of 1050

Proximity to 0	dangerous structures not within any HSE consultation zones
Comments	
Bad neighbou	ur site in residential or retail area
Comments	
Constraints d	lue to utilities presence of utilities infrastructure on site that can affect development
Comments \	Waste water infrastructure going through the site
	ACHIEVABILITY
Extra costs of	development if some extra costs required
	cological assessment of the grassland and woodland habitat for the area available for development situated in the north east corner of the site off Woodlands Close. Providing another playing field for the local community. Land contamination report.
Market are <mark>r</mark>	medium value market area (£170/sqm)
Comments	
	CONCLUSION
Availability su	mmary Available now
lustification	The site is in public ownership and is currently available for development.
Suitability sun	nmary Suitable in medium to long term
	The majority of the site is covered by mature woodland, therefore only the grassland area to the north west of the site is considered available for development. This area is relatively flat and has good vehicular access via Woodlands Close. The site is within 3 miles from a strategic road and has good access to an hourly bus service. Most local services are accessible within walking distance, except the secondary school and GP surgery which can be accessed by public transport. The grassland area is at low risk of surface water flooding. It is however identified as a Stepping Stone Habitat in relation to the adjacent woodland Core Area, so an ecological assessment is recommended. The area is now and again used as a kick around area. The provision of another playing field is likely to be required for the local community. Staghills Lodge, Bacup Road is a listed building grade II, but its setting is not likely to be affected by the development. There are land contamination issues, so a contaminated land report will be required. The site can become suitable for a residential scheme if the constraints are adequately addressed (e.g. land contamination, ecological and recreational value).
,	achievability summary Achievable now
	There are extra costs associated with the development (e.g. land contamination survey / decontamination, ecological assessment, provision of a replacement recreational area). The site is situated in a medium market value area, so the development can still be viable. A developer has expressed an interest in the grassland area off Woodland Close, therefore the site can be achieved in the short term.
Conclusion [Developable in the medium to long term (within 6 to 10 years, or after 10 years)

16 August 2018 Page 799 of 1050

The site is available now and the development it considered viable and achievable in the short term as the landowner is willing to release the site and a developer has expressed an interest in developing the site. However the grassland area of the site (off Woodlands Close) is not currently suitable due to land contamination issues and its ecological and recreational values. The site can however be developable in the long term if those constraints can be adequately addressed and mitigated.

Delivery (next 5 years)

O Delivery (6 to 10 years)

9 Delivery (11 to 15 years)

0

16 August 2018 Page 800 of 1050

GENERAL INFORMATION

Site Ref SHLAA16163 Most Recent Source SHLAA 2015	Site Gross Area (ha) 0.9
Site Name Crabtree Hurst, Waterfoot	
Greenfield versus Brownfield Greenfield Designations Non	ne
Site Location - Urban Area, Countryside or Green Belt Countryside adjoining the urban area	
Current Land Use Wooded area and grassland	
Characteristics of the site reducing the development area Wooded area and flood zone 3	
Area available for development 0.78 Net Development Area (ha) 0.7 Density 30 dwe	ellings per hectare Crown Copyright. Licence no.: 100023294
Yield calculated 21 Yield proposed by applicant Current planning permission	
AVAILABILITY	
Land ownership single ownership	
Comments Public ownership (RBC)	
Intentions of landowner developer/landowner willing to deliver residential units in the short ter	rm (next 5 years)
Comments The landowner is willing to release the site.	
Legal constraints / ownership issues no legal or ownership constraints known	
Comments	
SUITABILITY	
Topography gradient present but can be mitigated	
Comments	
Vehicular access a ccess is a major constraint and significant new infrastructure is required	
Comments The access from Lench Road is subjected to a ransom strip as the land is not owned b bridge and part of the land is not in RBC ownership.	by RBC. Access via Holt Mill Road is via an employment site and a narrow
Distance to strategic road network between 1.5km (approximately 1 mile) and 5.5km (approximately 1 mile)	mately 3.5 miles)
Comments About 4km / 2.4 miles to A56/ A682 junction	
Access by public transport high frequency bus service (half hourly or more frequent) within 400m	n (0.24 miles)
Comments 340m to bus stop with high quality bus service (464)	
Access to primary school no access within 1.5km (approximately 1 mile)	

16 August 2018 Page 801 of 1050

Comments 2200m to Newchurch St Nicholas Church of England Primary School
Access to secondary school access within 1.5km (approximately 1 mile)
Comments 1500m to Bacup and Rawtenstall Grammar School
Access to GP surgery access within 3km (1.8 miles)
Comments 1100m to nearest GP
Access to a local centre or convenience shop access within 500m (0.31 miles)
Comments 300m to Texaco petrol station local shop
Access to a park or play area no access within 1.5km (approximately 1 mile)
Comments 1800m to nearest play area
Flood risk less than 50% in flood zone 2 or affected by medium surface water flood risk
Comments Less than 10% of the site is within flood zone 3 and 2
Ecological value adjacent to a SSSI, LNR, Biological Heritage Site, Local Geodiversity Site or Core Area or Stepping Stone areas
Comments Kenroy's pond is a Biological Heritage Site situated 40m to the south of the site
Recreational value presence of Public Rights Of Way or informal use
Recreational value comme A public right of way runs along the southern boundary of the site
Heritage assets site does not contain or adjoin a Listed Building and site is not within or adjoins a Conservation Area
Comments Staghills Lodge is a listed building grade II situated 130m (as the crow flies distance) from the site but does not adjoin the site
Landscape value low landscape impact
Comments
Land contamination potential contamination issues or known issues but capable of remediation
Comments Less than 10% of the site is in an area of potential land contamination
Mineral sterilisation not within a Mineral Safeguarding Area or surface coal area
Comments
Land instability if no known issues and situated in a low risk development area
Comments
Proximity to dangerous structures not within any HSE consultation zones

16 August 2018 Page 802 of 1050

Comments	
Bad neighbo	our site in mixed-use area (employment and residential area)
Comments	Cycleway to the north and employment sites in active use to the north of the river, visitor centre to the east, residential property and grassland to the west, grassland to the south
Constraints	due to utilities no known utilities infrastructure on site
Comments	
	ACHIEVABILITY
Extra costs o	of development if some extra costs required
	Access is via a track off lench Road and is subject to a ransom strip. There is a slope gradient that might require land engineering works. Land contamination assessment needed for the eastern part of the site. Flood risk assessment.
Market are	medium value market area (£170/sqm)
Comments	
	CONCLUSION
Availability s	ummary Available now
Justification	The site is in public ownership (Rossendale Borough Council) and is available for development.
Suitability su	Immary Suitable in medium to long term
Justification	The site has a pronounced slope and land engineering works might be required prior to development. Access is a significant issue, there is potential access off Lench Road via a narrow track but it is subject to a ransom strip as not within different ownership. The site is situated within 3 miles from a strategic road and has good access to a quality bus route. A local shop is within walking distance, however all other local services are situated further away. Less than 10% of the site is affected by flood zone 3 and 2, however a flood risk assessment would be recommended. Kenroy's pond is a Biological Heritage Site situated 40m from the site, up the hill, and is unlikely to be affected by the development. The public right of way along the southern boundary will need to be maintained. Less than 10% of the site has potential contamination risk, but a land contamination survey is still recommended. The employment site in active use to the north should be appropriately screened from the development. Overall, the site is not currently suitable for housing. The site can become suitable in the future provided that access is secured and land contamination and flood risks issues are addressed.
Viability and	achievability summary Achievable in medium to long term
Justification	The site is in a medium market value area but significant costs are associated with the development. The site is considered marginally viable. No developer has expressed an interest regarding this site, therefore the delivery is expected to be in the medium to long term.
Conclusion	Developable in the medium to long term (within 6 to 10 years, or after 10 years)
Justification	The site is available now, but is not currently suitable and achievable. The site is considered to be developable in the long term once the issues such as the vehicular access, flood risk and land contamination are addressed.

16 August 2018 Page 803 of 1050

Delivery (next 5 years) 0 Delivery (6 to 10 years) 0 Delivery (11 to 15 years) 21

16 August 2018 Page 804 of 1050

GENERAL INFORMATION

Site Ref SHLAA16164 Most Recent Source Officer suggestion	Site Gross Area (ha)	3.57	O Mas
Site Name Land behind Myrtle Grove Mill, Waterfoot		7.5	1
Greenfield versus Brownfield Split greenfield and brownfield Designations None		19	13 6 20 6
Site Location - Urban Area, Countryside or Green Belt Countryside adjoining the urban area		77	
Current Land Use Residential and agricultural use			8
Characteristics of the site reducing the development area Dwellings and private garden. Farm in active use	e. Mature trees with TPC	Os	10
Area available for development 1.51 Net Development Area (ha) 1.35 Density 30 dwellings per l	hectare	Crown Copyri	ight. Licence no.: 100023294
Yield calculated 40 Yield proposed by applicant Current planning permission			
AVAILABILITY			
Land ownership multiple ownership			
Comments Private ownerships (1 Land Title)			
Intentions of landowner intentions unknown or not willing to release the site			
Comments Intentions unknown			
Legal constraints / ownership issues no legal or ownership constraints known			
Comments			
SUITABILITY			
Topography gradient present but can be mitigated			
Comments There is a pronounced slope on the site			
Vehicular access access requires improvements			
Comments Access is poor via Highfield Road: single lane that would need to be widen. Another potential ac	ccess is via Lench Road.		
Distance to strategic road network between 1.5km (approximately 1 mile) and 5.5km (approximately 3.5 mile)	miles)		
Comments 3.8km / 2.3 miles to A56/A682 junction			
Access by public transport high frequency bus service (half hourly or more frequent) within 400m (0.24 mile	es)		
Comments 235m to bus stop with various services, including a 15min service (464)			
Access to primary school no access within 1.5km (approximately 1 mile)			

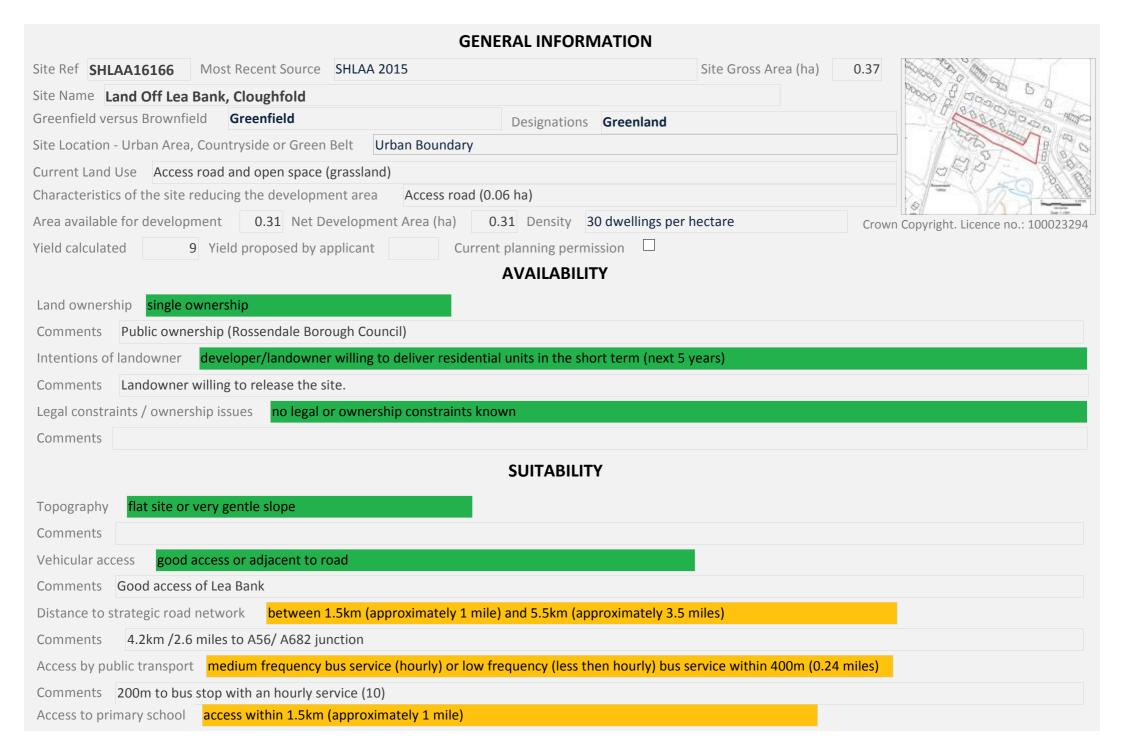
16 August 2018 Page 805 of 1050

Comments 2200m to Newchurch St Nicholas Church of England Primary School
Access to secondary school access within 1.5km (approximately 1 mile)
Comments 1500m to Bacup and Rawtenstall Grammar School
Access to GP surgery access within 3km (1.8 miles)
Comments 1100m to nearest GP
Access to a local centre or convenience shop access within 500m (0.31 miles)
Comments 280m to local shop at Texaco petrol station
Access to a park or play area no access within 1.5km (approximately 1 mile)
Comments 1800m to nearest play area
Flood risk flood zone 1 or low surface water flood risk
Comments Small pockets at low risk of surface water flooding within the site
Ecological value adjacent to a SSSI, LNR, Biological Heritage Site, Local Geodiversity Site or Core Area or Stepping Stone areas
Comments Site is adjacent to a Woodland Stepping Stone Habitat and within a Woodland Corridor as identified on the Lancashire Ecological Network Map
Recreational value presence of Public Rights Of Way or informal use
Recreational value comme Several public rights of way going through the site
Heritage assets site does not contain or adjoin a Listed Building and site is not within or adjoins a Conservation Area
Comments Higher Lench Farm is a listed building grade II further up Lench Road and Staghills Lodge is a listed building grade II on Bacup Road but both properties are not adjoining the site.
Landscape value low landscape impact
Comments
Land contamination potential contamination issues or known issues but capable of remediation
Comments Less than 10% of the site has potential land contamination issue
Mineral sterilisation if entirely within or partly within a Mineral Safeguarding Area or surface coal area
Comments May require further site investigation
Land instability if no known issues and situated in a low risk development area
Comments
Proximity to dangerous structures not within any HSE consultation zones

16 August 2018 Page 806 of 1050

Comments	
Bad neighbo	ur site in mixed-use area (employment and residential area)
Comments	Employment area adjoining the countryside
Constraints	due to utilities presence of utilities infrastructure on site that can affect development
Comments	Waste water infrastructure going through the site
	ACHIEVABILITY
Extra costs of	development if some extra costs required
Comments	and engineering works. Access improvements. Land contamination survey.
Market are	medium value market area (£170/sqm)
Comments	
	CONCLUSION
Availability su	ummary Available in medium to long term
Justification	The intentions of the landowner are unknown therefore the site is not currently available but can become available in the long term.
Suitability su	mmary Suitable in medium to long term
Justification	The site is steep and is likely to require land engineering works to allow development. Access via Highfield Road or Lench Road is poor as both are single lanes. The site is situated 2.3 miles from a strategic road and has good access to a quality bus route. Only the local store is within walking access. Other local services are situated further away and are accessible by public or private transport. The site is adjacent to a woodland stepping stone habitat therefore it is important that the development does not have a negative impact on the ecological value of the adjoining site. Several public rights of way are going through the site and should be maintained. There is a small pocket of land with potential contamination issues and thus a land contamination survey would be required. There is an active employment area to the north of the site which is currently screened by trees. Some waste water infrastructure are present on site that would need to be taken into consideration. The site is considered to be developable in the long term provided that access is improved, the ecological value of the adjacent woodland is preserved and a land contamination survey is undertaken for the area at risk.
Viability and	achievability summary Achievable in medium to long term
Justification	Extra costs are associated with the development of the site and the land is within a medium value market area. The development is considered marginally viable. No developer have expressed an interest to develop the site therefore it is not likely to be achieved in the short term and is rather a long term prospect.
Conclusion	Developable in the medium to long term (within 6 to 10 years, or after 10 years)
Justification	Overall the site is potentially developable in the long term.
Delivery (nex	t 5 years) 0 Delivery (6 to 10 years) 0 Delivery (11 to 15 years) 40

16 August 2018 Page 807 of 1050



16 August 2018 Page 808 of 1050

Comments 1140m to St Peter's Roman Catholic Primary School
Access to secondary school access within 5km (approximately 3 miles)
Comments 2000m to Bacup and Rawtenstall Grammar School
Access to GP surgery access within 3km (1.8 miles)
Comments 1015m to nearest GP
Access to a local centre or convenience shop access within 500m (0.31 miles)
Comments 375m to Higher Cloughfold shop on Newchurch Road
Access to a park or play area access within 300m (0.18 miles)
Comments Playing field on the other side of Hareholme lane
Flood risk flood zone 1 or low surface water flood risk
Comments Flood zone 1
Ecological value adjacent to a SSSI, LNR, Biological Heritage Site, Local Geodiversity Site or Core Area or Stepping Stone areas
Comments Adj to Woodland stepping stone habitat
Recreational value no recreational value
Recreational value comme
Heritage assets site does not contain or adjoin a Listed Building and site is not within or adjoins a Conservation Area
Comments
Landscape value low landscape impact
Comments
Land contamination no known issues
Comments Land contamination issues to the south of the site but not on site
Mineral sterilisation not within a Mineral Safeguarding Area or surface coal area
Comments
Land instability if no known issues and situated in a low risk development area
Comments
Proximity to dangerous structures not within any HSE consultation zones
Comments

16 August 2018 Page 809 of 1050

Bad neighbour site in residential or retail area
Comments Residential properties and wooded area
Constraints due to utilities presence of utilities infrastructure on site that can affect development
Comments Waste water infrastructure going through the site
ACHIEVABILITY
Extra costs of development no extra costs to what is normally required (e.g. planning conditions, affordable housing, planning obligations)
Comments No extra costs identified
Market are medium value market area (£170/sqm)
Comments
CONCLUSION
Availability summary Available now
Justification The site is in public ownership and is currently available.
Suitability summary Suitable now
The site is relatively flat and has a good vehicular access. It is situated 2.6 miles from a strategic road and has good access to an hourly bus service. A local shop and a playing field are situated within walking distance, however the secondary school, GP surgery and primary are not within walking distance and residents will be reliant on bus service or private transport to reach those services. There is no flood risk but the site adjoins a woodland stepping stone habitat. It is important that future development preserve this habitat. The waste water infrastructure running through the site would need to be considered prior to construction. The site is considered suitable for housing development.
Viability and achievability summary Achievable now
Justification There are no extra costs associated with a residential development on that site, therefore it is considered viable. The development is likely to be deliverable in the short term.
Conclusion Deliverable in the next 5 years
Justification The site is available, suitable and achievable for housing development in the next five years.
Delivery (next 5 years) 9 Delivery (6 to 10 years) 0 Delivery (11 to 15 years) 0

16 August 2018 Page 810 of 1050

GENERAL INFORMATION

Site Ref SHLAA16167 Most Recent Source SHLAA 2015 Site Gross Area (ha) 0.58
Site Name Land Off Hill End Lane, Rawtenstall
Greenfield versus Brownfield Greenfield Designations None
Site Location - Urban Area, Countryside or Green Belt Countryside adjoining the urban area
Current Land Use Footpath and open space (grassland with trees along the river Irwell)
Characteristics of the site reducing the development area Flood zone 3, Woodland Stepping Stone Habitat (0.33ha)
Area available for development 0.25 Net Development Area (ha) 0.25 Density 30 dwellings per hectare Crown Copyright. Licence no.: 100023294
Yield calculated 7 Yield proposed by applicant Current planning permission
AVAILABILITY
Land ownership single ownership
Comments Public ownership (Rossendale Borough Council)
Intentions of landowner developer/landowner willing to deliver residential units in the short term (next 5 years)
Comments
Legal constraints / ownership issues no legal or ownership constraints known
Comments
SUITABILITY
Topography flat site or very gentle slope
Comments
Vehicular access good access or adjacent to road
Comments Access off Bacup Road but busy road
Distance to strategic road network between 1.5km (approximately 1 mile) and 5.5km (approximately 3.5 miles)
Comments 3.3km to A56/A682 junction
Access by public transport high frequency bus service (half hourly or more frequent) within 400m (0.24 miles)
Comments 100m to bus stop with access to a high quality bus
Access to primary school no access within 1.5km (approximately 1 mile)

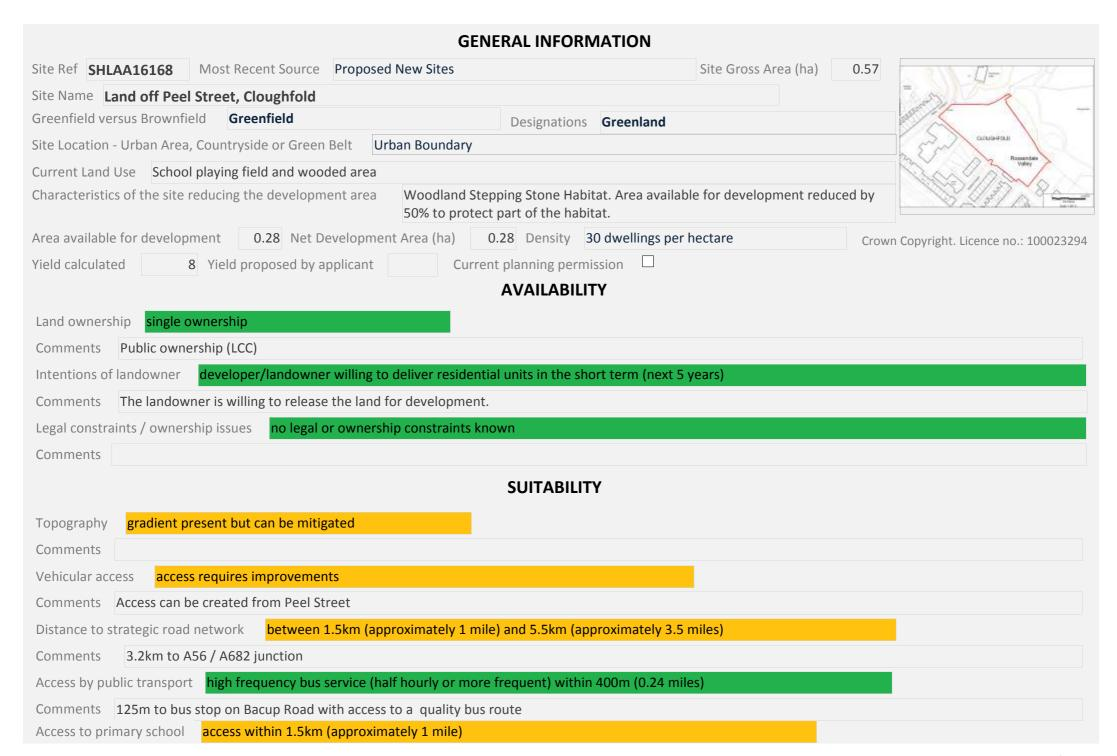
16 August 2018 Page 811 of 1050

Comments 1.7km to Waterfoot primary school and 2.1km to Balladen primary school
Access to secondary school access within 5km (approximately 3 miles)
Comments 1790m to Bacup and Rawtenstall Grammar School
Access to GP surgery access within 3km (1.8 miles)
Comments 1440m to nearest GP
Access to a local centre or convenience shop access within 500m (0.31 miles)
Comments 150m to Singh convenience store on Bacup Road
Access to a park or play area access within 300m (0.18 miles)
Comments 270m to nearest play area
Flood risk more than 50% in flood zone 2 or affected by medium surface water flood risk, or more than 10% in flood zone 3 or affected by high surface water flood risk
Comments 50% of the site is affected by flood zone 3 and the whole site is within flood zone 2
Ecological value located in a Biological Heritage Site, Local Geodiversity Site or Core Area or Stepping Stone areas
Comments Woodland Stepping Stone Habitat
Recreational value presence of Public Rights Of Way or informal use
Recreational value comme Local residents use the footpath for dog walking. Route through the site forms part of Valley of Stone greenway.
Heritage assets site does not contain or adjoin a Listed Building and site is not within or adjoins a Conservation Area
Comments Within 80m to Cloughfold Conservation Area but not directly adjoining the Conservation Area
Landscape value low landscape impact
Comments Half within Industrial Core, half within Suburban landscape character type
Land contamination potential contamination issues or known issues but capable of remediation
Comments
Mineral sterilisation not within a Mineral Safeguarding Area or surface coal area
Comments
Land instability if no known issues and situated in a low risk development area
Comments
Proximity to dangerous structures not within any HSE consultation zones
Comments

16 August 2018 Page 812 of 1050

Bad neighbour site in mixed-use area (employment and residential area)
Comments Employment area to the east and west, residential properties to the north
Constraints due to utilities presence of utilities infrastructure on site that can affect development
Comments
ACHIEVABILITY
Extra costs of development if some extra costs required
Comments Flood risk mitigation. Ecological impact assessment.
Market are medium value market area (£170/sqm)
Comments
CONCLUSION
Availability summary Available now
Justification The site is in public ownership and is available for development.
Suitability summary Not suitable
The site is not suitable for housing development due to its high risk of flooding: 50% of the site is within flood zone 3 and the whole site is within flood zone 2. SFRA recommends that the site should not be developed on this basis. Development would also impact on an important recreationa resource and on the ecological value of the site.
Viability and achievability summary Achievable in medium to long term
Justification
Conclusion Not developable or not to be included in the SHLAA
Justification The site is not developable as it is not suitable for housing development based on flood risk advice in SFRA.
Delivery (next 5 years) 0 Delivery (6 to 10 years) 0 Delivery (11 to 15 years) 0

16 August 2018 Page 813 of 1050



16 August 2018 Page 814 of 1050

Comments 950m to St Peter's Primary School. The site adjoins Belmont School which is a special school.
Access to secondary school access within 5km (approximately 3 miles)
Comments 1.9km to Alder Grange School via footpaths
Access to GP surgery access within 1km (0.6 miles)
Comments 780m to Medical Practice
Access to a local centre or convenience shop access within 1.5km (approximately 1 mile)
Comments Approximately 1km to Lidl store and Rawtenstall Town Centre
Access to a park or play area access within 300m (0.18 miles)
Comments Adjoins Cloughfold recreation area
Flood risk less than 50% in flood zone 2 or affected by medium surface water flood risk
Comments Less than 10% of the site at medium risk of surface water flooding along Peel Street.
Ecological value located in a Biological Heritage Site, Local Geodiversity Site or Core Area or Stepping Stone areas
Comments 90% of the site is within a woodland Stepping Stone habitat
Recreational value no recreational value
Recreational value comme The site is used for recreational purposes by the school and not the public. The landowner is willing to release the site for development.
Heritage assets site within or adjoins a Conservation Area
Comments A third of the site is situated within Cloughfold Conservation Area
Landscape value low landscape impact
Comments Suburban and historic core landscape character types
Land contamination potential contamination issues or known issues but capable of remediation
Comments Small pockets of land with potential land contamination
Mineral sterilisation not within a Mineral Safeguarding Area or surface coal area
Comments
Comments
Land instability if no known issues and situated in a low risk development area

16 August 2018 Page 815 of 1050

Comments
Bad neighbour site in residential or retail area
Comments
Constraints due to utilities no known utilities infrastructure on site
Comments
ACHIEVABILITY
Extra costs of development if some extra costs required
Comments Heritage impact assessment, ecological impact assessment. Land contamination survey.
Market are medium value market area (£170/sqm)
Comments
CONCLUSION
Availability summary Available now
Justification The land is currently used by Belmont School as a play area, however the landowner has expressed an interest to develop the site for housing.
Suitability summary Suitable in medium to long term
Justification The site can become suitable for a residential development if it is demonstrated that the flood risk from surface water can been mitigated, the ecological value of the site can be preserved in parts of the site (e.g. corridor for species), and that there is no land contamination or if there is, that it will be remediated.
Viability and achievability summary Achievable now
Justification Extra costs have been identified and the site is within a medium value market area. The development is considered viable and can be achieved in the short term.
Conclusion Developable in the medium to long term (within 6 to 10 years, or after 10 years)
Justification The site is available for development and can become suitable in the medium term. The development is cosnidered viable.
Delivery (next 5 years) 0 Delivery (6 to 10 years) 8 Delivery (11 to 15 years) 0

16 August 2018 Page 816 of 1050

GENERAL INFORMATION

Site Ref SHLAA16176 Most Recent Source SHLAA 2010 Site Gr	oss Area (ha)	1.23
Site Name Greenbridge Mill (Hall Carr Mill) Lambert Haworth, Rawtenstall		
Greenfield versus Brownfield Brownfield Designations None		
Site Location - Urban Area, Countryside or Green Belt		
Current Land Use Employment and retail use		
Characteristics of the site reducing the development area Trees at the south east corner of the site		
Area available for development 1.08 Net Development Area (ha) 0.97 Density 40 dwellings per hectare		Crown Copyright. Licence no.: 100023294
Yield calculated 39 Yield proposed by applicant Current planning permission		
AVAILABILITY		
Land ownership single ownership		
Comments Private ownership.		
Intentions of landowner developer/landowner willing to deliver residential units in the short term (next 5 years)		
Comments The landowner has expressed an interest for a mixed use including residential use.		
Legal constraints / ownership issues no legal or ownership constraints known		
Comments		
SUITABILITY		
Topography flat site or very gentle slope		
Comments		
Vehicular access good access or adjacent to road		
Comments		
Distance to strategic road network between 1.5km (approximately 1 mile) and 5.5km (approximately 3.5 miles)		
Comments 2.5km to A56 junction (with A682)		
Access by public transport high frequency bus service (half hourly or more frequent) within 400m (0.24 miles)		
Comments 300m to bus stop on bacup Road with 3 bus services (including 464 service every 15 mins)		
Access to primary school access within 1.5km (approximately 1 mile)		

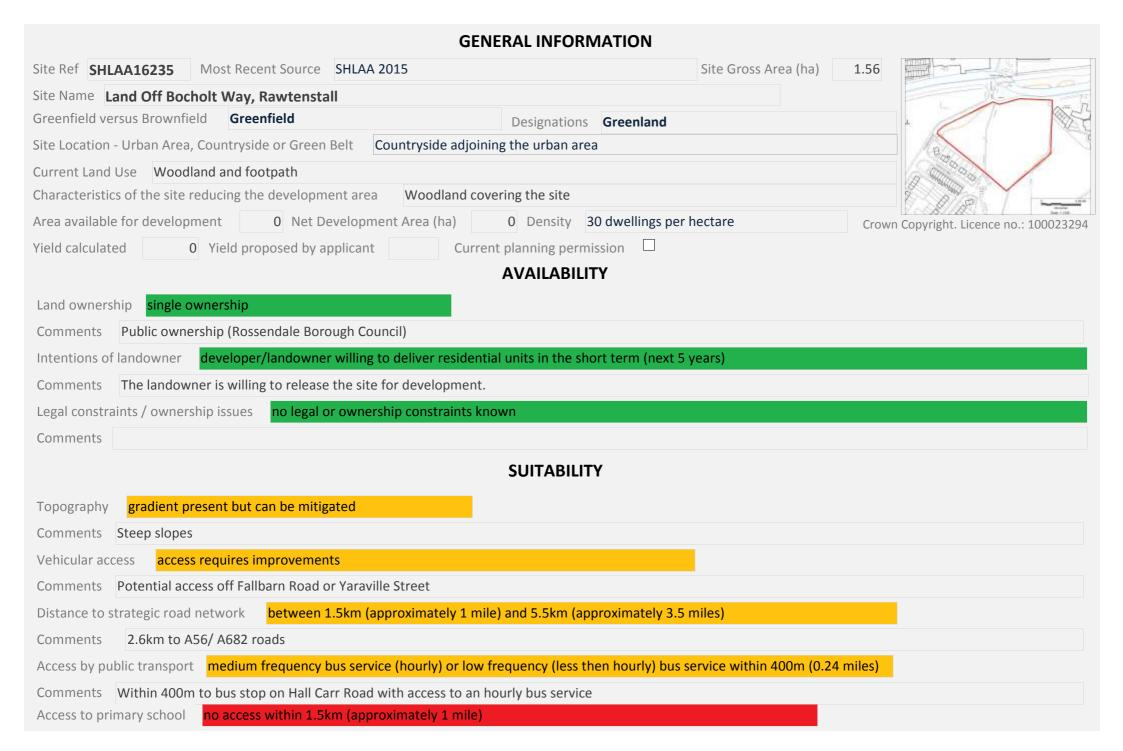
16 August 2018 Page 817 of 1050

Comments 1.2km to Balladen Primary School; 1.3km to St James The Less Primary School and 1.4km to St Mary's Rawtenstall Primary School
Access to secondary school access within 5km (approximately 3 miles)
Comments 1.8km to All Saints High School
Access to GP surgery access within 1km (0.6 miles)
Comments within 250m from Rawtenstall Primary Care Trust
Access to a local centre or convenience shop access within 500m (0.31 miles)
Comments 500m to LIDL and 600m to Tesco extra
Access to a park or play area access within 1.5km (approximately 1 mile)
Comments Within 400m from Hall Carr Play Area
Flood risk less than 50% in flood zone 2 or affected by medium surface water flood risk
Parts of the site at low risk of surface water flooding. The site adjoins the River Irwell (flood zone 3). Part of the site flooded during the flood events in December 2015.
Ecological value not located in or adjacent to a Biological Heritage Site, Local Geodiversity Site or Core Area or Stepping Stone areas
Comments
Recreational value no recreational value
Recreational value comme
Heritage assets site does not contain or adjoin a Listed Building and site is not within or adjoins a Conservation Area
Comments Greenbridge Works is a LB Grade II
Landscape value low landscape impact
Comments Partly in the Settled Valley and Partly in Moorland Pastures / Upland Fringes
Land contamination potential contamination issues or known issues but capable of remediation
Comments Known Issues but Capable of Remediation
Mineral sterilisation not within a Mineral Safeguarding Area or surface coal area
Comments
Land instability if no known issues and situated in a low risk development area
Comments
Proximity to dangerous structures not within any HSE consultation zones

16 August 2018 Page 818 of 1050

Comments
Bad neighbour site in mixed-use area (employment and residential area)
Comments Mixed use area within employment to the east, residential properties to the west, grassland to the south and river Irwell to the north
Constraints due to utilities no known utilities infrastructure on site
Comments
ACHIEVABILITY
Extra costs of development if some extra costs required
Comments Careful design and use of specific materials to maintain or enhance the character of the Listed Building. Flood risk assessment.
Market are high value market area (£190 to £210/sqm)
Comments At the edge between the high value market area and the medium value market area
CONCLUSION
Availability summary Available now
Justification The landowner has expressed an interest to develop the site for mixed-use.
Suitability summary Suitable now
The site is considered suitable subject to the scheme maintaining or enhancing the character of the Listed Building and provided that flood risk can be adequately mitigated (flood event ocurred on the site during December 2015).
Viability and achievability summary Achievable now
Justification The development is considered viable as it is situated in a high value market area, and it can be achieved in the next five years.
Conclusion Deliverable in the next 5 years
Justification The site is considered to be deliverable within the next 5 years.
Delivery (next 5 years) 39 Delivery (6 to 10 years) 0 Delivery (11 to 15 years) 0

16 August 2018 Page 819 of 1050



16 August 2018 Page 820 of 1050

Comments 1640m to St Mary's Rawtenstall Church of England School
Access to secondary school access within 5km (approximately 3 miles)
Comments 2370m to Alder Grange Technology and Community School
Access to GP surgery access within 3km (1.8 miles)
Comments 1300m to nearest GP
Access to a local centre or convenience shop access within 1.5km (approximately 1 mile)
Comments 550m to Tesco store via footpaths and steep hill
Access to a park or play area access within 1.5km (approximately 1 mile)
Comments 1160m to nearest play area
Flood risk flood zone 1 or low surface water flood risk
Comments Site adjacent to flood zone 3
Ecological value not located in or adjacent to a Biological Heritage Site, Local Geodiversity Site or Core Area or Stepping Stone areas
Comments Woodland
Recreational value presence of Public Rights Of Way or informal use
Recreational value comme Public right of way goes through the site
Heritage assets site contains or adjoins a Listed Building
Comments Greenbridge Works within 70m to the east, Ilex Mill within 50m to the north and chimney within 100m to the east
Landscape value low landscape impact
Comments Settled Valleys and Industrial Age
Land contamination potential contamination issues or known issues but capable of remediation
Comments Small area within the north east with potential land contamination
Mineral sterilisation if entirely within or partly within a Mineral Safeguarding Area or surface coal area
Comments May require further site investigation
Land instability if no known issues and situated in a low risk development area
Comments
Proximity to dangerous structures not within any HSE consultation zones
Comments

16 August 2018 Page 821 of 1050

Bad neighbour site in residential or retail area
Comments Residential use to the south, mixed-use to the east
Constraints due to utilities no known utilities infrastructure on site
Comments
ACHIEVABILITY
Extra costs of development if some extra costs required
Comments land enginering to flatten the sites, vehicular access improvements, heritage impact assessment
Market are high value market area (£190 to £210/sqm)
Comments
CONCLUSION
Availability summary Available now
Justification The site is in public ownership and is available for development.
Suitability summary Not suitable
Justification The site is covered by woodland on steep slopes, therefore it is not considered suitable for a housing development.
Viability and achievability summary Achievable in medium to long term
Justification Extra costs have been identified to develope the site (e.g. vehicular access improvements, land engineering works) but since the site is within a high value market area, the development is considered viable. There has been nod evelope rinterest in the site therefore the delivery is likely to be within the medium term if a planning permission is submitted and granted.
Conclusion Not developable or not to be included in the SHLAA
Justification The site is available for development but is not considred suitable as it is covered by woodland and situated on a significant slope.
Delivery (next 5 years) 0 Delivery (6 to 10 years) 0 Delivery (11 to 15 years) 0

16 August 2018 Page 822 of 1050

GENERAL INFORMATION

Site Ref SHLAA18381 Most Recent Source Officer suggestion	Site Gross Area (ha)	0.7
Site Name Land to the west of Dobbin Lane, Lower Cloughfold		1 2008
Greenfield versus Brownfield Greenfield Designations Non	ne	- unatumenta
Site Location - Urban Area, Countryside or Green Belt		3 00 8
Current Land Use Grassland and wooded area		770 No 2008
Characteristics of the site reducing the development area Slope and access are constraints		0 1 4 9 0 0 0 0 0 0 0 0 0 0 0 0 0 0 0 0 0 0
Area available for development 0.7 Net Development Area (ha) 0.7 Density 30 dw	vellings per hectare	Crown Copyright. Licence no.: 100023294
Yield calculated 21 Yield proposed by applicant Current planning permission	1 🗆	
AVAILABILITY		
Land ownership single ownership		
Comments Private ownership		
Intentions of landowner developer/landowner willing to deliver residential units in the short te	erm (next 5 years)	
Comments The landowner expressed an interest to release the site for development (phone ca	ıll).	
Legal constraints / ownership issues no legal or ownership constraints known		
Comments		
SUITABILITY		
Topography gradient present but can be mitigated		
Comments Would need a lot of work doing to develop the site given the gradient		
Vehicular access a major constraint and significant new infrastructure is required		
Comments Poor road access into site and runs into a tight bend on Dobbin Lane		
Distance to strategic road network between 1.5km (approximately 1 mile) and 5.5km (approximately 1 mile)	mately 3.5 miles)	
Comments 3.2km to A56 at Rawtenstall		
Access by public transport high frequency bus service (half hourly or more frequent) within 400rd	m (0.24 miles)	
Comments 464 along main road and 482 along Newchurch Road though hills in each direction		
Access to primary school access within 1.5km (approximately 1 mile)		

16 August 2018 Page 823 of 1050

Comments 1315m to St Peters Roman Catholic Primary School
Access to secondary school access within 5km (approximately 3 miles)
Comments 2410m to Alder Grange Community and Technology College
Access to GP surgery access within 1km (0.6 miles)
Comments 855m to nearest GP
Access to a local centre or convenience shop access within 500m (0.31 miles)
Comments Shop on corner of Dobbin Lane/Newchurch Road 300m
Access to a park or play area access within 300m (0.18 miles)
Comments Adjacent to Cloughfold Doorstop Green/Play Area
Flood risk flood zone 1 or low surface water flood risk
Comments No Flood risk present on site
Ecological value not located in or adjacent to a Biological Heritage Site, Local Geodiversity Site or Core Area or Stepping Stone areas
Comments
Recreational value presence of Public Rights Of Way or informal use
Recreational value comme Public Footpath 352 runs along southern boundary of site
Heritage assets site within or adjoins a Conservation Area
Comments Eastern half of site in Higher Cloughfold Conservation Area
Landscape value low landscape impact
Comments Industrial Age and Suburban
Land contamination no known issues
Comments Is some in gardens
Mineral sterilisation not within a Mineral Safeguarding Area or surface coal area
Comments
Land instability if no known issues and situated in a low risk development area
Comments
Proximity to dangerous structures not within any HSE consultation zones
Comments

16 August 2018 Page 824 of 1050

5 1 111	
Bad neighbour	site in residential or retail area
Comments	
Constraints due	to utilities no known utilities infrastructure on site
Comments No	ne within site
	ACHIEVABILITY
Extra costs of de	evelopment if some extra costs required
Comments Cos	its of access and constructing on a slope plus the need to reflect context of a Conservation Area.
Market are me	edium value market area (£170/sqm)
Comments Site	e has good views and is in good area
	CONCLUSION
Availability sumr	mary Available now
Justification Th	ne owner of the site has expressed interest in developing the site.
Suitability summ	nary Suitable in medium to long term
Justification Th	ne site may be deliverable in the shorter term however resolving the access and design constraints may take a considerable period
Viability and ach	nievability summary Achievable in medium to long term
	ne additional costs of building on a steep site and creating a suitable access to the satisfaction of the Highway Authority will impact on viability and bringing the reference forward.
Conclusion Dev	velopable in the medium to long term (within 6 to 10 years, or after 10 years)
	ne site is appropriate for development but there are a number of constraints that are likely to mean that it may not be possible to deliver within the 0-5 year meframe.

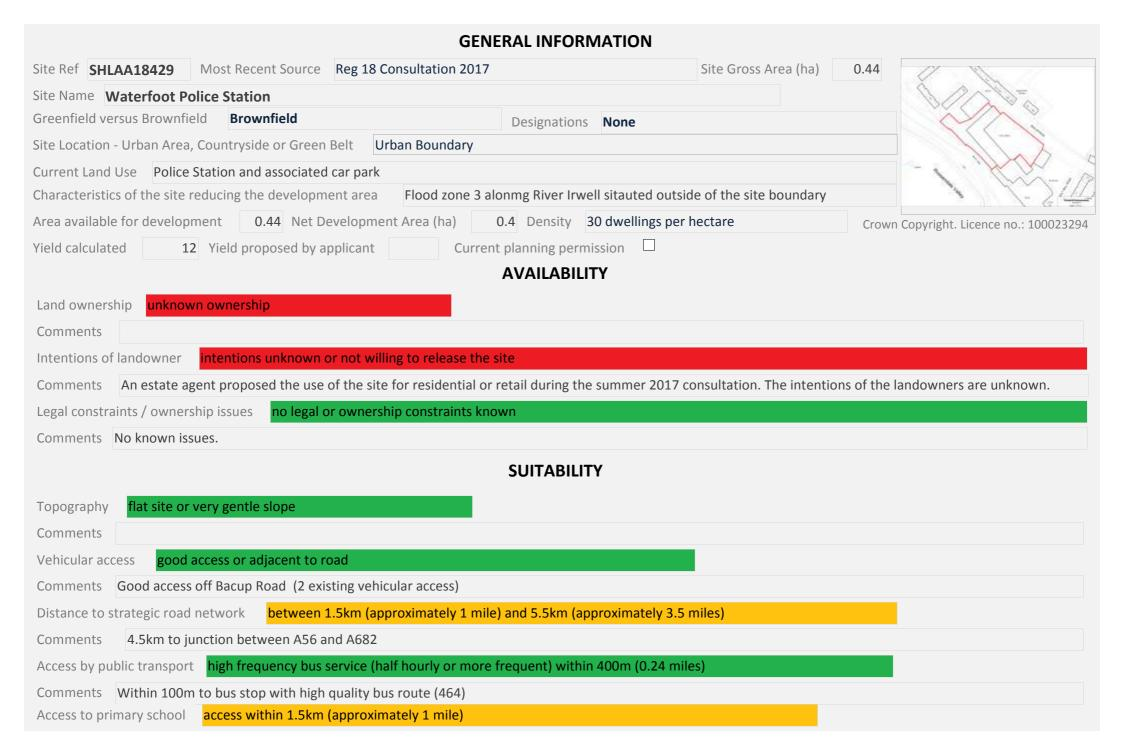
16 August 2018 Page 825 of 1050

0

21 Delivery (11 to 15 years)

Delivery (next 5 years)

O Delivery (6 to 10 years)



16 August 2018 Page 826 of 1050

Comments 650m to Newchurch St Nicholas CoE primary school via footpath going uphill
Access to secondary school access within 1.5km (approximately 1 mile)
Comments 1km to Bacup and Rawtenstall Grammar School
Access to GP surgery access within 1km (0.6 miles)
Comments 800m to Waterfoot Health Centre
Access to a local centre or convenience shop access within 500m (0.31 miles)
Comments 500m to Co-operative shop and Waterfoot Town Centre
Access to a park or play area access within 1.5km (approximately 1 mile)
Comments Within 650m to play area off Wood Lea Road (near car park)
Flood risk more than 50% in flood zone 2 or affected by medium surface water flood risk, or more than 10% in flood zone 3 or affected by high surface water flood risk
Comments 95% of the site is within flood zone 2
Ecological value adjacent to a SSSI, LNR, Biological Heritage Site, Local Geodiversity Site or Core Area or Stepping Stone areas
Comments Woodland Stepping Stone Hbitat situated on the other side of Bacup Road
Recreational value no recreational value
Recreational value comme
Heritage assets site does not contain or adjoin a Listed Building and site is not within or adjoins a Conservation Area
Comments Staghills Lodge and St James the Great are within the area, however since the site is previously developed it is uunlikely to affect the settings of those listed buildings.
Landscape value low landscape impact
Comments Within the Industrial Age landscape character type. Previously developed site so no landscpae impact.
Land contamination potential contamination issues or known issues but capable of remediation
Comments Potential land contamination from previous uses
Mineral sterilisation not within a Mineral Safeguarding Area or surface coal area
Comments
Land instability if no known issues and situated in a low risk development area
Comments

16 August 2018 Page 827 of 1050

Comments
Bad neighbour site in mixed-use area (employment and residential area)
Comments Employment units to the north-west and south-east, residential properties to the north. River along the south boundary with fields further south.
Constraints due to utilities no known utilities infrastructure on site
Comments
ACHIEVABILITY
Extra costs of development if some extra costs required
Comments Demolition costs. Main river flooding mitigation.
Market are medium value market area (£170/sqm)
Comments
CONCLUSION
Availability summary Available in medium to long term
Justification The site has been proposed by an agent during the draft Local Plan consultation in summer 2017. The intentions of the landowner are currenlty unknown, however the site could become available in the medium to long term.
Suitability summary Not suitable
The site is considered to be ina sustainable location with good access to local sercvices and public trasnport. The site is almost entirely within flood zone 2. Unless it can be demonstrated that appropriate flood risk mitigation measures can reduce the risk of flooding on site and without increasing the risk of flooding further downstream, the site is unlikely to be suitable for development. The site is adjoining employment units and the amenity of future residents should be protected using landscaping. Due to the constraints affecting the site, the land is considered more suitable for employment use.
Viability and achievability summary Achievable in medium to long term
Justification Extra costs will be associated with a redevelopment for residnetial including demolition costs, flood risk defences and landscpaing. Howvere, the development is considered viable.
Conclusion Not developable or not to be included in the SHLAA
Justification The site is considered to be available in the medium to long term for residential use, but the land is more suited to employment use based on the constraints affecting the site and the presence of employment units to the south-east and north-west of the site.
Delivery (next 5 years) 0 Delivery (6 to 10 years) 0 Delivery (11 to 15 years) 0

16 August 2018 Page 828 of 1050

16 August 2018 Page 829 of 1050



16 August 2018 Page 830 of 1050

GENERAL INFORMATION

Site Ref SHLAA16114 Most Recent Source Officer suggestion Site Gross Area (ha) 3.84
Site Name Hugh Mill, Cowpe
Greenfield versus Brownfield Split greenfield and brownfield Designations None
Site Location - Urban Area, Countryside or Green Belt Green Belt adjoining the urban area
Current Land Use Allotment gardens, garage colony and grassland
Characteristics of the site reducing the development area Allotment gardens and wooded area to the north
Area available for development 2.71 Net Development Area (ha) 2.03 Density 30 dwellings per hectare Crown Copyright. Licence no.: 10002329
Yield calculated 61 Yield proposed by applicant Current planning permission
AVAILABILITY
Land ownership multiple ownership
Comments Private ownerships (1 Land Title)
Intentions of landowner landowner willing to sell the site or to deliver residential units in the medium to long term
The landowners are interested in developing the land (letter received 08.12.2016). The development should be of use for the local community (e.g. affordable housing or other facility)
Legal constraints / ownership issues no legal or ownership constraints known
Comments
SUITABILITY
Topography flat site or very gentle slope
Comments
Vehicular access access requires improvements
Comments Access via Cowpe Road (narrow lane leading to the garage colonies) or via Carr Lane (access lane to another garage colony and storage yard)
Distance to strategic road network between 1.5km (approximately 1 mile) and 5.5km (approximately 3.5 miles)
Comments 4.8km to A56/A682 junction
Access by public transport high frequency bus service (half hourly or more frequent) within 400m (0.24 miles)
Comments within 350m to Waterfoot bus stop with access to several bus routes
Access to primary school access within 1.5km (approximately 1 mile)

16 August 2018 Page 831 of 1050

Comments 900m to Waterfoot Primary School by car and 710m by foot
Access to secondary school access within 1.5km (approximately 1 mile)
Comments 500 m to BRGS
Access to GP surgery access within 1km (0.6 miles)
Comments Within 200m to Waterfoot Health Centre
Access to a local centre or convenience shop access within 1.5km (approximately 1 mile)
Comments within 510m to the co-operative shop
Access to a park or play area access within 300m (0.18 miles)
Comments Adjoins Hugh Mill playing field
Flood risk less than 50% in flood zone 2 or affected by medium surface water flood risk
Comments Some areas affected by medium and low surface water flood risk
Ecological value not located in or adjacent to a Biological Heritage Site, Local Geodiversity Site or Core Area or Stepping Stone areas
Comments
Recreational value presence of Public Rights Of Way or informal use
Recreational value comme Public footpaths going through the site. The allotments garden have been excluded from the area available for development.
Heritage assets site contains or adjoins a Listed Building
Comments Entrance to the railway tunnel which a listed structure within 65m
Landscape value low landscape impact
Comments Within Industrial Age and Settled Valleys Area
Land contamination potential contamination issues or known issues but capable of remediation
Comments Potential land contamination to the west of the site.
Mineral sterilisation if entirely within or partly within a Mineral Safeguarding Area or surface coal area
Comments May require further site investigation
Land instability if no known issues and situated in a low risk development area
Comments
Proximity to dangerous structures not within any HSE consultation zones

16 August 2018 Page 832 of 1050

Comments	
Bad neighbour site in mixed-use area (employment and residential area)	
Comments Employment to the north, residential to the west and south, grassland to the east	
Constraints due to utilities no known utilities infrastructure on site	
Comments	

ACHIEVABILITY

Extra costs of development if some extra costs required

Comments Access improvements, land contamination assessment, surface water flood risk mitigation, high quality design and materials to preserve the character of the local area and the setting of a listed structure.

Market are medium value market area (£170/sqm)

Comments

CONCLUSION

Availability summary Available in medium to long term

Justification The landowners are willing to release the site for development. They would like to provide affordable housing for the local community. The site is considered available in the medium term.

Suitability summary Suitable in medium to long term

The access requires some improvements. The site has good access to local services. Parts of the site are at risk of medium surface water flood risk therefore appropriate flood risk mitigation will be required. There is potential land contamination to the west of the site, therefore a land contamination survey is needed. The public footpaths need to be retained. The allotments garden need to be retained together with the wooded area to the north, and they have therefore been excluded from the area available for development. There is an active employment site to the north, however the business activities are not considered to have a negative impact on the amenity of future residents. The site is considered suitable in the medium term for housing development provided that the constraints are adequately addressed.

Viability and achievability summary Achievable in medium to long term

There are extra costs associated with the development, but the site is within a medium value market area. The development is considered viable. Dues to the scale of the development and the constraints identified, it is considered that the site is achievable in the medium term.

Conclusion Developable in the medium to long term (within 6 to 10 years, or after 10 years)

The landowners have expressed an interest to develop the land, therefore the site is available in the medium term. The site can also become suitable for housing development provided that the constraints identified are adequately addressed. The development is likely to be delivered in the medium to long term. Overall, the site is developable in the medium term.

16 August 2018 Page 833 of 1050

Delivery (next 5 years) 0 Delivery (6 to 10 years) 61 Delivery (11 to 15 years) 0

16 August 2018 Page 834 of 1050

GENERAL INFORMATION

Site Ref SHLAA16115 Most Recent Source SHLAA 2015	Site Gross Area (ha)	1.24
Site Name Hugh Business Park, Stacksteads		
Greenfield versus Brownfield Brownfield Designations None		
Site Location - Urban Area, Countryside or Green Belt		
Current Land Use Employment use		
Characteristics of the site reducing the development area Active employment use to the east with no I to residential	landowner interest to chang	ge the use
Area available for development 0.41 Net Development Area (ha) 0.36 Density 30 dwellings p	oer hectare	Crown Copyright. Licence no.: 100023294
Yield calculated 11 Yield proposed by applicant Current planning permission		
AVAILABILITY		
Land ownership multiple ownership		
Comments Multiple private ownership		
Intentions of landowner intentions unknown or not willing to release the site		
Comments The site is in active employment use. The landowners have not expressed an interest to depermission for demolition, however it had not taken place.	velop the site for housing. T	The western part of the site had planning
Legal constraints / ownership issues no legal or ownership constraints known		
Comments		
SUITABILITY		
Topography flat site or very gentle slope		
Comments		
Vehicular access good access or adjacent to road		
Comments Access off Cowpe road		
Distance to strategic road network between 1.5km (approximately 1 mile) and 5.5km (approximately 3	3.5 miles)	
Comments 4.6 km to A56/A682 junction		
Access by public transport high frequency bus service (half hourly or more frequent) within 400m (0.24	miles)	
Comments 250m to Waterfoot bus stop with several bus route		

16 August 2018 Page 835 of 1050

Access to primary school access within 1.5km (approximately 1 mile)	
Comments 820m Waterfoot primary school by car and 625m by foot	
Access to secondary school access within 1.5km (approximately 1 mile)	
Comments 420m to BRGS	
Access to GP surgery access within 1km (0.6 miles)	
Comments 40m to Waterfoot Health Centre	
Access to a local centre or convenience shop access within 500m (0.31 n	iiles)
Comments 325m to the Co-operative shop	
Access to a park or play area access within 1.5km (approximately 1 mile	
Comments 500m to playing field near Hugh Mill	
Flood risk less than 50% in flood zone 2 or affected by medium surface w	ater flood risk
Comments Parts of the site are affected by medium surface water flood ri	sk
Ecological value adjacent to a SSSI, LNR, Biological Heritage Site, Local Geo	diversity Site or Core Area or Stepping Stone areas
Comments Site adjoins Stacksteads Gorge Local Geodiversity Site	
Recreational value no recreational value	
Recreational value comme	
Heritage assets site contains or adjoins a Listed Building	
Railway tunnel entrance to the other side of the road, however the heritage asset	the eastern part of the site (considered here for housing development) is not directly adjoining
Landscape value low landscape impact	
Comments Within Industrial Age landscape character type	
Land contamination potential contamination issues or known issues but of	apable of remediation
Comments Potential land contamination issue therefore a contamination	survey will be required prior to development
Mineral sterilisation not within a Mineral Safeguarding Area or surface co	al area
Comments	
Land instability if no known issues and situated in a low risk development	area
Comments	

16 August 2018 Page 836 of 1050

Proximity to	dangerous structures not within any HSE consultation zones
Comments	
Bad neighbo	our site in mixed-use area (employment and residential area)
Comments	Health centre and coal yard to the north, woodland and residential properties to the east and south, Cowpe Road to the west and woodland and grassland beyond
Constraints	due to utilities no known utilities infrastructure on site
Comments	
	ACHIEVABILITY
Extra costs o	f development if some extra costs required
Comments	Flood risk mitigation, land contamination survey.
Market are	medium value market area (£170/sqm)
Comments	
	CONCLUSION
Availability s	ummary Not available
Justification	The site is in active employment use and the landowners have not expressed an interest to change the use of the site, therefore the site is not considered available for development.
Suitability su	ımmary Suitable now
Justification	There is a small area at medium risk of surface water flooding within the eastern part of the site, so flood risk mitigation will be required. The eastern part of the site is not directly adjoining the Railway Tunnel Entrance heritage asset. There is potential land contamination therefore a land contamination survey will be required prior to development. The western part of the site is in active employment use, if the eastern part of the site is developed for housing the future residents will adjoin the business units. However, the business activities are not considered to have a negative impact on the amenity of future residents. The eastern part of the site is considered suitable for housing development.
Viability and	achievability summary Achievable in medium to long term
Justification	There are some extra costs associated with the development of the site (e.g. flood risk mitigation, land contamination survey), however the site is within a medium market value area, therefore the development is considered viable. There are no developer interest in developing housing in the site, therefore the development is achievable in the medium to long term.
Conclusion	Not developable or not to be included in the SHLAA
Justification	The site is not considered available for a housing development as it is in active employment use and the landowners have not proposed to change the use of the land. The site is suitable for housing development and can be achieved in the medium to long term if a developer comes forward. Overall, the site is not

16 August 2018 Page 837 of 1050

developable as it is not currently available for development.

Delivery (next 5 years) 0 Delivery (6 to 10 years) 0 Delivery (11 to 15 years) 0

16 August 2018 Page 838 of 1050

GENERAL INFORMATION

Site Ref SHLAA16116 Most Recent Source Proposed New Sites Site Gross Area (ha) 0.13
Site Name Bolton Mill, Cowpe
Greenfield versus Brownfield Brownfield Designations None
Site Location - Urban Area, Countryside or Green Belt Urban Boundary
Current Land Use Vacant building and storage yard
Characteristics of the site reducing the development area None
Area available for development 0.13 Net Development Area (ha) 0.13 Density 50 dwellings per hectare Crown Copyright. Licence no.: 100023294
Yield calculated 6 Yield proposed by applicant 10 Current planning permission
AVAILABILITY
Land ownership single ownership
Comments Private family ownership
Intentions of landowner developer/landowner willing to deliver residential units in the short term (next 5 years)
Comments
Legal constraints / ownership issues no legal or ownership constraints known
Comments
SUITABILITY
Topography gradient present but can be mitigated
Comments
Vehicular access good access or adjacent to road
Comments Access off Carr Lane
Distance to strategic road network between 1.5km (approximately 1 mile) and 5.5km (approximately 3.5 miles)
Comments 4.6km to A56/A682 junction
Access by public transport high frequency bus service (half hourly or more frequent) within 400m (0.24 miles)
Comments 270m to Waterfoot bus terminal/bus stop with several bus routes (10, 10A, 464,465,482 and 483)
Access to primary school access within 1.5km (approximately 1 mile)

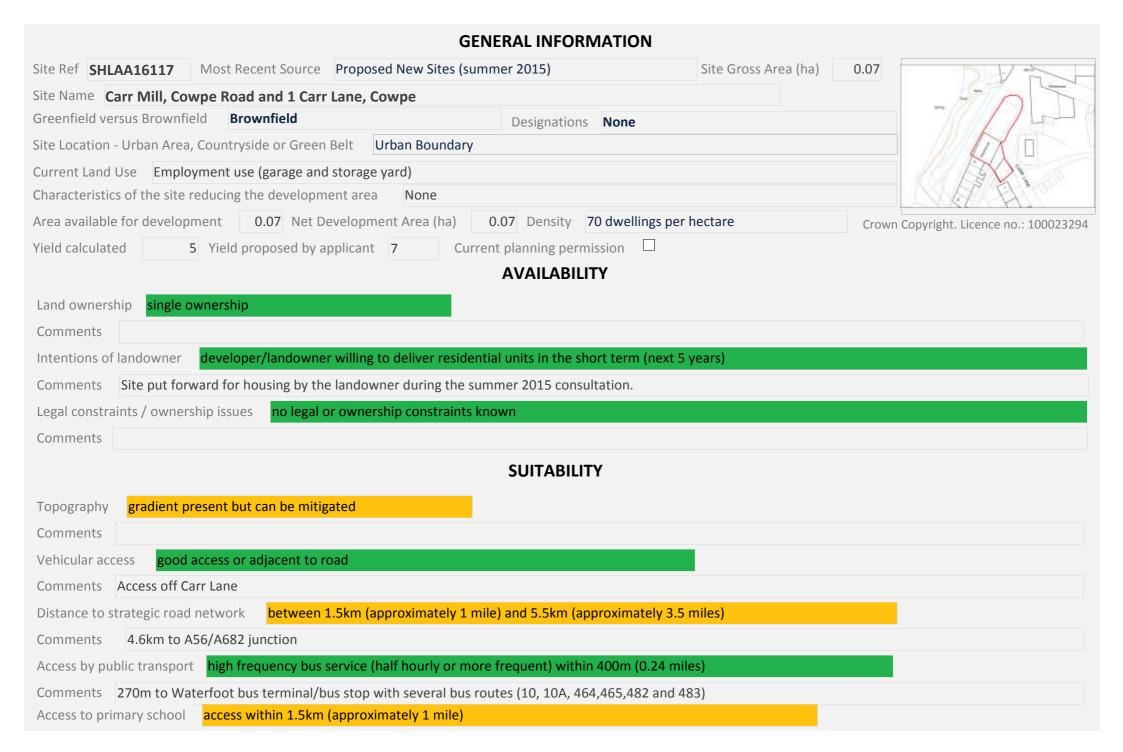
16 August 2018 Page 839 of 1050

Comments 840m to Waterfoot Primary School by car and 650m by foot
Access to secondary school access within 1.5km (approximately 1 mile)
Comments 440m to BRGS
Access to GP surgery access within 1km (0.6 miles)
Comments 60m to the Waterfoot Health Centre
Access to a local centre or convenience shop access within 500m (0.31 miles)
Comments 350m to Co-operative shop
Access to a park or play area access within 1.5km (approximately 1 mile)
Comments 500m to playing field near Hugh Mill
Flood risk flood zone 1 or low surface water flood risk
Comments The lane from Cowpe to access the garage colony is at low risk of surface water flooding.
Ecological value not located in or adjacent to a Biological Heritage Site, Local Geodiversity Site or Core Area or Stepping Stone areas
Comments N/A
Recreational value no recreational value
Recreational value comme
Heritage assets site does not contain or adjoin a Listed Building and site is not within or adjoins a Conservation Area
Comments No heritage assets close by
Landscape value low landscape impact
Comments Within Industrial Age landscape character type
Land contamination potential contamination issues or known issues but capable of remediation
Comments Potential land contamination on the whole site, thus a land contamination report will be required prior to development.
Mineral sterilisation not within a Mineral Safeguarding Area or surface coal area
Comments
Land instability if no known issues and situated in a low risk development area
Comments
Proximity to dangerous structures not within any HSE consultation zones
Comments

16 August 2018 Page 840 of 1050

Bad neighbo	ur site in an industrial or employment area
Comments	Commercial properties to the north and west, including a demolition company that can affect the amenity of future resident
Constraints	due to utilities no known utilities infrastructure on site
Comments	
	ACHIEVABILITY
Extra costs o	f development if some extra costs required
Comments	Land contamination assessment
Market are	medium value market area (£170/sqm)
Comments	
	CONCLUSION
Availability s	ummary Available now
Justification	The site is in private ownership and the landowners have expressed an interest to develop the mill for residential use during the regulation 18 consultation in summer 2015.
Suitability su	mmary Suitable now
Justification	There is a slope gradient on the site, however it does not impede residential development. The site has access to a high quality bus route (service 464) and is situated in proximity to local services. There is potential land contamination on the site, therefore a land contamination survey will be required prior to a residential development. The site to the north is in active employment, used by a demolition firm and accountant. The amenity of the future residents can be affected therefore adequate mitigation potentially on the form of landscaping is required. The site is suitable for housing development in the short term provided that the constraints identified are adequately addressed.
Viability and	achievability summary Achievable now
Justification	Some extra costs are associated with the development (e.g. land contamination survey) and the site is within a medium value market area, therefore the development is considered viable. The development is achievable in the short term for a mill conversion.
Conclusion	Deliverable in the next 5 years
Justification	The site is available now as the landowners have expressed an interest to develop the site for residential use. The site is suitable for housing development and the mill conversion is considered viable and achievable in the short term
Delivery (nex	t 5 years) 6 Delivery (6 to 10 years) 0 Delivery (11 to 15 years) 0

16 August 2018 Page 841 of 1050



16 August 2018 Page 842 of 1050

Comments 840m to Waterfoot Primary School by car and 650m by foot
Access to secondary school access within 1.5km (approximately 1 mile)
Comments 440m to BRGS
Access to GP surgery access within 1km (0.6 miles)
Comments 60m to the Waterfoot Health Centre
Access to a local centre or convenience shop access within 500m (0.31 miles)
Comments 350m to Co-operative shop
Access to a park or play area access within 1.5km (approximately 1 mile)
Comments 500m to playing field near Hugh Mill
Flood risk flood zone 1 or low surface water flood risk
Comments
Ecological value not located in or adjacent to a Biological Heritage Site, Local Geodiversity Site or Core Area or Stepping Stone areas
Comments
Recreational value no recreational value
Recreational value comme
Heritage assets site does not contain or adjoin a Listed Building and site is not within or adjoins a Conservation Area
Comments No heritage assets close by
Landscape value low landscape impact
Comments Within Industrial Age landscape character type
Land contamination potential contamination issues or known issues but capable of remediation
Comments
Mineral sterilisation not within a Mineral Safeguarding Area or surface coal area
Comments
Land instability if no known issues and situated in a low risk development area
Comments
Proximity to dangerous structures not within any HSE consultation zones
Comments

16 August 2018 Page 843 of 1050

Bad neighbour site in mixed-use area (employment and residential area)
Comments Inactive employment site to the east proposed for residential use, offices and storage yard to the north east in active use.
Constraints due to utilities presence of utilities infrastructure on site that can affect development
Comments Waste water infrastructure present on site under an access lane
ACHIEVABILITY
Extra costs of development if some extra costs required
Comments Conversion of the building to residential use. Land contamination survey and potential remediation.
Market are medium value market area (£170/sqm)
Comments
CONCLUSION
Availability summary Available now
Justification The landowner put the site forward during the summer 2015 consultation for potential residential development. The site is available in the short term.
Suitability summary Suitable now
There are potential land contamination issues and therefore a land contamination survey is required and if contamination is found, the land should be adequately remediated. The site adjoins an employment area, however the nearest building with former employment use is now put forward for a housing development and the site still in active employment situated to the north east consist in offices and storage yard which can be compatible with an housing site. The site is considered suitable now for a housing development provided that the constraints identified are adequately addressed.
Viability and achievability summary Achievable now
Justification Extra costs have been identified for the conversion of the building into residential units (e.g. land contamination report). The site is within a medium value market area and therefore the development is considered viable. No developer has expressed an interest, however due to the small scale of the development (5 to 7 dwellings), the development is likely to be achieved in the short term.
Conclusion Deliverable in the next 5 years
Justification The site is available now and is considered suitable provided that the constraints identified (e.g. potential land contamination) are adequately addressed. The development is considered viable and can be achieved in the short term.
Delivery (next 5 years) 7 Delivery (6 to 10 years) 0 Delivery (11 to 15 years) 0

16 August 2018 Page 844 of 1050

GENERAL INFORMATION

Site Ref SHLAA16122 Most Recent Source SHLAA 2015 Site Gross Area (ha) 0.36	i Sark
Site Name Site 5B Kearns Mill, Cowpe	
Greenfield versus Brownfield Greenfield Designations None	
Site Location - Urban Area, Countryside or Green Belt Countryside NOT adjoining the urban area	
Current Land Use Grassland, wooded area and Cowpe Brook	10
Characteristics of the site reducing the development area Flood zone 3 and wooded area	STATE OF THE PARTY
Area available for development 0.06 Net Development Area (ha) 0.06 Density 30 dwellings per hectare Crown Copyright. Licence no.: 10002	3294
Yield calculated 2 Yield proposed by applicant Current planning permission	
AVAILABILITY	
Land ownership unknown ownership	
Comments	
Intentions of landowner intentions unknown or not willing to release the site	
Comments	
Legal constraints / ownership issues no legal or ownership constraints known	
Comments	
SUITABILITY	
Topography gradient present but can be mitigated	
Comments	
Vehicular access access requires improvements	
Comments Potential access from Boarsgreave Lane which is a narrow lane.	
Distance to strategic road network greater than 5.5km (approximately 3.5 miles)	
Comments	
Access by public transport no bus services within 400m (0.24 miles)	
Comments	
Access to primary school no access within 1.5km (approximately 1 mile)	

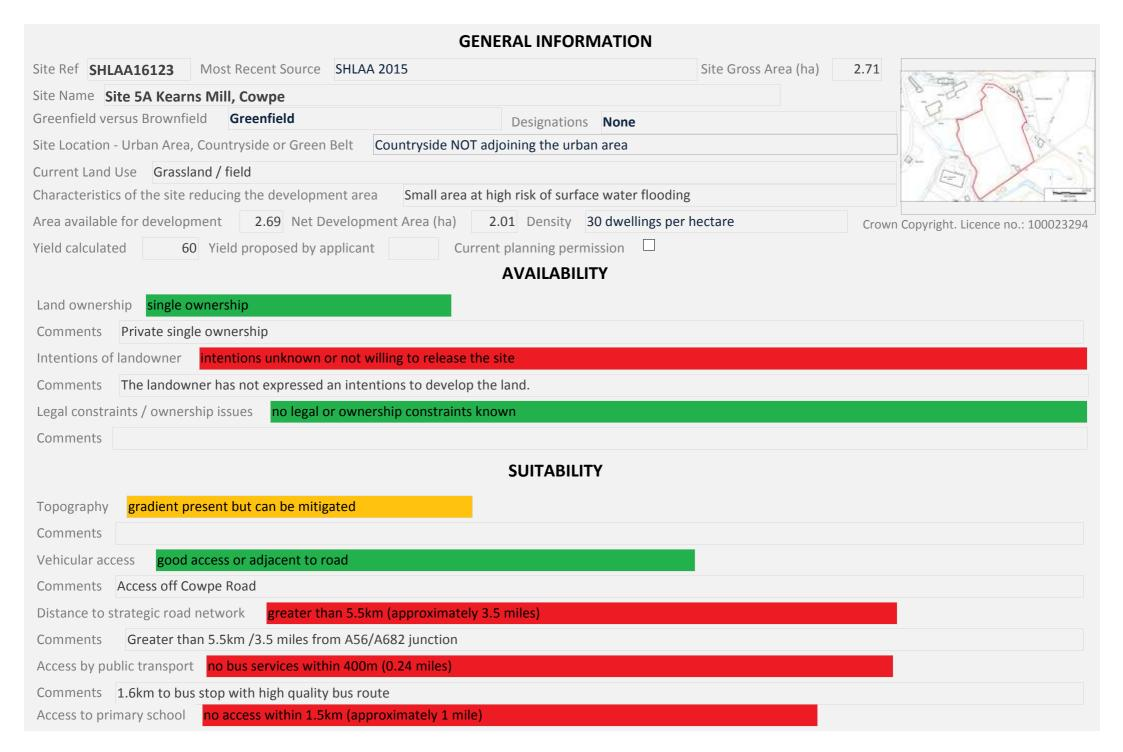
16 August 2018 Page 845 of 1050

Comments 1.7km to Waterfoot Primary School
Access to secondary school access within 5km (approximately 3 miles)
Comments 1.6km to Bacup and Rawtenstall Grammar School
Access to GP surgery access within 3km (1.8 miles)
Comments 1.2km to Waterfoot Health Centre
Access to a local centre or convenience shop access within 1.5km (approximately 1 mile)
Comments 1.4km to shops on Newchurch Road
Access to a park or play area access within 300m (0.18 miles)
Comments 110m to play area on the other side of Cowpe Road
Flood risk more than 50% in flood zone 2 or affected by medium surface water flood risk, or more than 10% in flood zone 3 or affected by high surface water flood risk
Comments Small part of the site are affected by flood zone 3 and are at high and medium ridk of surface water flooding
Ecological value not located in or adjacent to a Biological Heritage Site, Local Geodiversity Site or Core Area or Stepping Stone areas
Comments Largely covered by woodland.
Recreational value no recreational value
Recreational value comme Footpath along the northern boundary but does not go through the site
Heritage assets site contains or adjoins a Listed Building
Comments No. 6, 7 and 9 Carr Bank, Cowpe situated on the other side of Boarsgreave Lane
Landscape value low landscape impact
Comments Within Settled Valleys landscape character type
Land contamination no known issues
Comments
Mineral sterilisation not within a Mineral Safeguarding Area or surface coal area
Comments
Land instability if no known issues and situated in a low risk development area
Comments
Proximity to dangerous structures not within any HSE consultation zones
Comments

16 August 2018 Page 846 of 1050

Bad neighbour site in residential or retail area
Comments Residential properties to the north and west. New residential development to the south. Grassland to the east.
Constraints due to utilities no known utilities infrastructure on site
Comments
ACHIEVABILITY
Extra costs of development if some extra costs required
Comments Vehicular access improvements. Flood risk mitigation. Ecological Impact Assessment. High quality design and construction materials.
Market are medium value market area (£170/sqm)
Comments
CONCLUSION
Availability summary Available in medium to long term
Justification The site is in unknown ownership and the intentions of the landowner are unknown. The site can ebcome available in the long term.
Suitability summary Not suitable
The site is relatively isolated from services and the vehicular access would require improvements as Boargreaves Lane is a very narrow lane. Cowpe Brook goes through the site and part of the site is also very steep. The site is largely covered by trees and the area should be protected as far as possible. Excluding the flood zone 3 and the woodland are, the net area available for development is reduced to 0.06ha and can enable the development of 2 dwellings (at a density of 30 dwellings per hectare). The yield is below the threshold of 5 dwellings and therefore the site should not be included in the SHLAA.
Viability and achievability summary Achievable in medium to long term
Justification The development is marginally viable and can be deliverable in the medium to long term.
Conclusion Not developable or not to be included in the SHLAA
The site is partly within a flood zone 3 and is partly wooded. The net development area is too small to deliver 5 or more dwellings, therefore the site should be excluded from the SHLAA.
Delivery (next 5 years) 0 Delivery (6 to 10 years) 0 Delivery (11 to 15 years) 0

16 August 2018 Page 847 of 1050



16 August 2018 Page 848 of 1050

Comments 2km to Waterfoot Primary School
Access to secondary school access within 5km (approximately 3 miles)
Comments 1.9km to BRGS
Access to GP surgery access within 3km (1.8 miles)
Comments 1.4km to Waterfoot Health Centre
Access to a local centre or convenience shop no access within 1.5km (approximately 1 mile)
Comments 1.7km to the Co-operative shop
Access to a park or play area access within 1.5km (approximately 1 mile)
Comments 400m to Cowpe play area off Cowpe Road
Flood risk less than 50% in flood zone 2 or affected by medium surface water flood risk
Comments Small parts of the site affected by high, medium and low risk of surface water flooding
Ecological value adjacent to a SSSI, LNR, Biological Heritage Site, Local Geodiversity Site or Core Area or Stepping Stone areas
Comments Grassland, wetland and heath corridor. Woodland Stepping Stone Habitat on the other side of the lane. Site adjoins Higher Boarsgreave Lodge BHS.
Recreational value presence of Public Rights Of Way or informal use
Recreational value comme Public rights of way along the southern boundary
Heritage assets site does not contain or adjoin a Listed Building and site is not within or adjoins a Conservation Area
Comments no. 6, 7 and 9 Carr Bank, Cowpe are listed buildings grade II situated within 200m
Landscape value medium landscape impact
Comments One third within Settled Valleys and two thirds within Moorland Fringe.
Land contamination potential contamination issues or known issues but capable of remediation
Comments Small part of the site adjoining the former mill might have potential land contamination
Mineral sterilisation not within a Mineral Safeguarding Area or surface coal area
Comments
Land instability if no known issues and situated in a low risk development area
Comments
Proximity to dangerous structures not within any HSE consultation zones
Comments Cowpe Reservoir to the south of the site

16 August 2018 Page 849 of 1050

Bad neighbour site in residential or retail area
New residential development under construction to the north-east, reservoir and water treatment works to the west, cowpe reservoir to the south, residential properties and fields to the east
Constraints due to utilities no known utilities infrastructure on site
Comments
ACHIEVABILITY
Extra costs of development if some extra costs required
Comments Land engineering to flatten the site. Flood risk assessment and mitigation. Land contamination assessment.
Market are medium value market area (£170/sqm)
Comments
CONCLUSION
Availability summary Available in medium to long term
Justification The site is in private single ownership. The landowner has not expressed an interest in developing the site. The site can become available in the long term.
Suitability summary Not suitable
There is a significant gradient on site therefore land engineering is likely to be required to flatten the site for housing development. The site is situated further than 5.5km / 3.5 miles away from a strategic road and 1.6km to a high quality bus route. It is likely that future residents will be dependent on private car use to commute and reach local services. The site is not within a sustainable location. Small parts of the site are at risk of high, medium and low risk of surface water flooding therefore a flood risk assessment would be required. The public footpath along the southern boundary needs to be maintained. The development should not have any negative impacts on the Woodland Stepping Stone Habitat. Two thirds of the site are within the Moorland Fringe, therefore there is a potential impact on the landscape. The site is not considered suitable for housing development as it is not in a sustainable location.
Viability and achievability summary Achievable now
Justification There are extra costs associated with the development (e.g. land engineering due to the strong slope gradient, flood risk and land contamination assessment) and the site is situated in a medium value market area. It is considered that the site is viable and it can be achieved in the short term.
Conclusion Not developable or not to be included in the SHLAA
Justification The development is not currently available but can become available in the long term. The development is considered viable and achievable in the short term, however the site is not in a sustainable location and therefore is not suitable for housing development. The site is not considered developable.
Delivery (next 5 years) 0 Delivery (6 to 10 years) 0 Delivery (11 to 15 years) 0

16 August 2018 Page 850 of 1050

GENERAL INFORMATION

Site Ref SHLAA16127 Most Recent Source Call for Sites 2016 (CFDS20) Site Gross Area (ha)	0.06
Site Name Knott Mill Works, Pilling Street and Orchard Works, Miller Barn Lane, Waterfoot	
Greenfield versus Brownfield Brownfield Designations None	
Site Location - Urban Area, Countryside or Green Belt	
Current Land Use Garage and workshops	
Characteristics of the site reducing the development area none	
Area available for development 0.06 Net Development Area (ha) 0.06 Density 80 dwellings per hectare	Crown Copyright. Licence no.: 100023294
Yield calculated 5 Yield proposed by applicant Current planning permission	
AVAILABILITY	
Land ownership single ownership	
Comments Single private ownership	
Intentions of landowner developer/landowner willing to deliver residential units in the short term (next 5 years)	
Comments The landowner has expressed an interest to develop the site during the call for sites.	
Legal constraints / ownership issues no legal or ownership constraints known	
Comments	
SUITABILITY	
Topography flat site or very gentle slope	
Comments	
Vehicular access good access or adjacent to road	
Comments Access from Millar Barn Lane.	
Distance to strategic road network between 1.5km (approximately 1 mile) and 5.5km (approximately 3.5 miles)	
Comments 4.7km to A56/A682 junction	
Access by public transport high frequency bus service (half hourly or more frequent) within 400m (0.24 miles)	
Comments 120m to bus stop with 3 bus routes	
Access to primary school access within 500m (0.31 miles)	

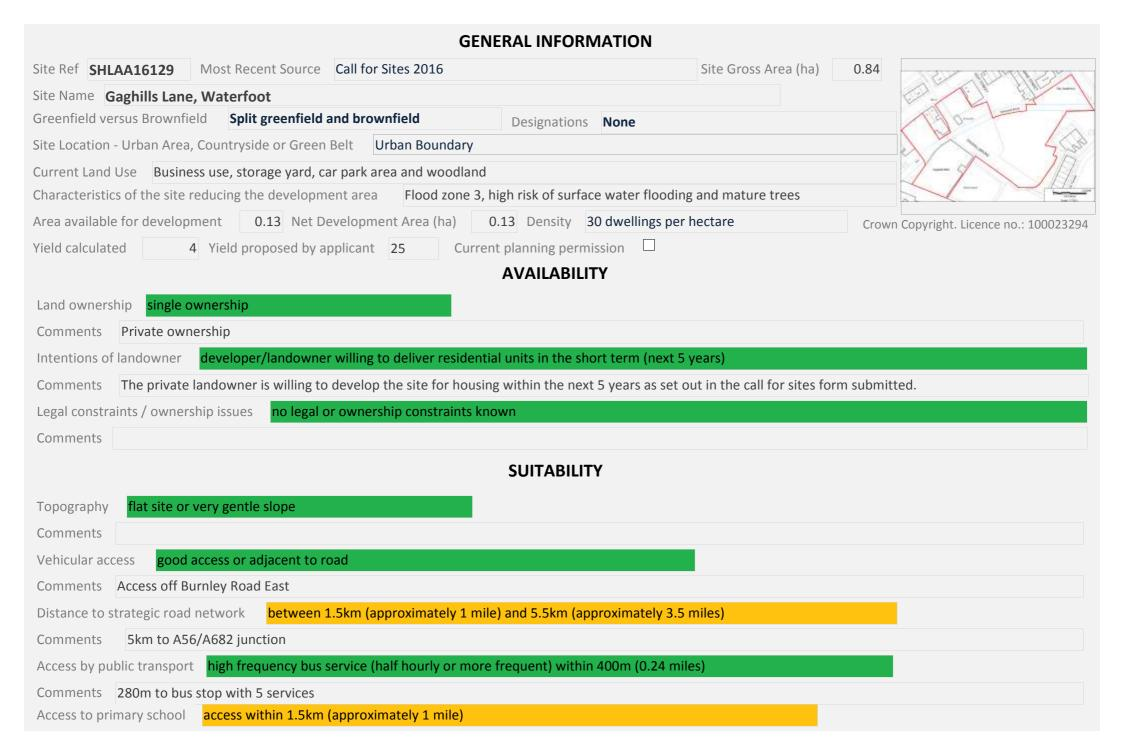
16 August 2018 Page 851 of 1050

Comments 400m to Waterfoot Primary School
Access to secondary school access within 1.5km (approximately 1 mile)
Comments 200m to Bacup and Rawtenstall Grammar School
Access to GP surgery access within 1km (0.6 miles)
Comments Within 200m to Waterfoot Health Centre
Access to a local centre or convenience shop access within 500m (0.31 miles)
Comments Within 300m to the Co-operative supermarket on Bacup Road
Access to a park or play area access within 300m (0.18 miles)
Comments 100m to Playground off Wood Lea Road
Flood risk flood zone 1 or low surface water flood risk
Comments Millar Barn lane to the south of the site is at medium risk of surface water flooding
Ecological value not located in or adjacent to a Biological Heritage Site, Local Geodiversity Site or Core Area or Stepping Stone areas
Comments N/A
Recreational value no recreational value
Recreational value comme No recreational value on the site. However, the Pennine Bridleway runs via Millar Barn lane.
Heritage assets site does not contain or adjoin a Listed Building and site is not within or adjoins a Conservation Area
Comments Not in a conservation area and no listed buildings in the vicinity
Landscape value low landscape impact
Comments Site within Industrial age landscape character type
Land contamination potential contamination issues or known issues but capable of remediation
Comments Potential land contamination
Mineral sterilisation not within a Mineral Safeguarding Area or surface coal area
Comments
Land instability if no known issues and situated in a low risk development area
Comments
Proximity to dangerous structures not within any HSE consultation zones
Comments

16 August 2018 Page 852 of 1050

Bad neighbo	ur site in mixed-use area (employment and residential area)
Comments	Mixed-area of residential properties and workshops
Constraints	due to utilities no known utilities infrastructure on site
Comments	
	ACHIEVABILITY
Extra costs of	development if some extra costs required
Comments	and contamination assessment
Market are	medium value market area (£170/sqm)
Comments	
	CONCLUSION
Availability su	ummary Available now
Justification	The site is in single private ownership and the landowner has expressed an interest to develop the site for housing development in the short term during the call for sites (2016).
Suitability su	mmary Suitable now
Justification	The site is flat and has good access to public transport and local services. There is no flood risk on site but Millar Barn Lane is at medium risk of surface water flood risk. A higher density has been applied for the conversion of the old mill into apartments. There is potential land contamination therefore a land contamination assessment will be required prior to a residential redevelopment. The building to the east is not in active employment use. The site is suitable for housing use provided that the constraints identified (e.g. land contamination) are adequately addressed.
Viability and achievability summary Achievable now	
Justification	There are some extra costs associated with the development (e.g. land contamination report) and the site is within a medium value market area. The development is considered viable for housing development. There is not current developer interest, however due to the small scale of development, it is considered that house builders can re- develop the site in the short term.
Conclusion	Deliverable in the next 5 years
Justification	The site is available now (promoted by landowners during the call for sites), suitable for housing development in the short term provided that the land contamination constraint is adequately addressed. The development is also considered viable and achievable in the short term. The site is therefore deliverable in the short term.
Delivery (nex	t 5 years) 5 Delivery (6 to 10 years) 0 Delivery (11 to 15 years) 0

16 August 2018 Page 853 of 1050



16 August 2018 Page 854 of 1050

Comments 690m to Waterfoot Primary School
Access to secondary school access within 1.5km (approximately 1 mile)
Comments 700m to BRGS
Access to GP surgery access within 1km (0.6 miles)
Comments 700m to Waterfoot Health Centre
Access to a local centre or convenience shop access within 1.5km (approximately 1 mile)
Comments 540m to Waterfoot Co-operative shop
Access to a park or play area access within 1.5km (approximately 1 mile)
Comments 470m to Edgeside Park
Flood risk more than 50% in flood zone 2 or affected by medium surface water flood risk, or more than 10% in flood zone 3 or affected by high surface water flood risk
Comments A third of the site is within flood zone 3a and two thirds of the site are at high risk of surface water flooding. The SFRA recommends withdrawal of the site due to the combination of river and surface water flood risk.
Ecological value not located in or adjacent to a Biological Heritage Site, Local Geodiversity Site or Core Area or Stepping Stone areas
Comments N/A
Recreational value no recreational value
Recreational value comme Bowling green adjoining the site to be retained
Heritage assets site does not contain or adjoin a Listed Building and site is not within or adjoins a Conservation Area
Comments
Landscape value low landscape impact
Comments Within Industrial Age landscape character type
Land contamination potential contamination issues or known issues but capable of remediation
Comments Potential land contamination on a large part of the site
Mineral sterilisation not within a Mineral Safeguarding Area or surface coal area
Comments
Land instability if no known issues and situated in a low risk development area
Comments
Proximity to dangerous structures not within any HSE consultation zones

16 August 2018 Page 855 of 1050

Comments	
Bad neighbour site in mixed-use area (employment and residential area)	
Comments Surrounded by residential properties, a bowling green and a bakery	
Constraints due to utilities presence of utilities infrastructure on site that can affect development	
Comments Sewers present on site, but situated below Gaghills Road so not constraining the development.	
ACHIEVABILITY	
Extra costs of development if some extra costs required	
Comments Flood risk assessment and flood risk mitigation, land contamination assessment	
Market are medium value market area (£170/sqm)	
Comments	
CONCLUSION	
Availability summary Available now	
A planning application for 6 dwellings was submitted at the land adj to 75 Burnley Road East and then withdrawn. The car park was approved for the storage of vans in 2001. The landowner has expressed an interest to develop the site for housing within the next five years as part of the call for sites. The site is therefore available for housing development.	
available for flousing development.	
Suitability summary Not suitable Not suitable	
Suitability summary Not suitable Justification The site is not suitable on flood risk grounds. Indeed, part of the site is within flood zone 3a and two thirds of the site are at high risk of surface water flooding,	
Suitability summary Not suitable Justification The site is not suitable on flood risk grounds. Indeed, part of the site is within flood zone 3a and two thirds of the site are at high risk of surface water flooding, therefore the combination of river and surface water flooding increases the risk of flooding.	
Suitability summary Not suitable Justification The site is not suitable on flood risk grounds. Indeed, part of the site is within flood zone 3a and two thirds of the site are at high risk of surface water flooding, therefore the combination of river and surface water flooding increases the risk of flooding. Viability and achievability summary Achievable now Justification There are extra costs associated with the development (e.g. flood risk mitigation and land contamination assessment) and the site is in a medium market value	
Suitability summary Not suitable The site is not suitable on flood risk grounds. Indeed, part of the site is within flood zone 3a and two thirds of the site are at high risk of surface water flooding, therefore the combination of river and surface water flooding increases the risk of flooding. Viability and achievability summary Achievable now Justification There are extra costs associated with the development (e.g. flood risk mitigation and land contamination assessment) and the site is in a medium market value area, it is considered that the development is viable and achievable in the short term.	

16 August 2018 Page 856 of 1050

GENERAL INFORMATION

Site Ref SHLAA16130 Most Recent Source Call For Sites 2016 Site Gross Area (ha)	1.28
Site Name Mill End Mill, Waterfoot	
Greenfield versus Brownfield Brownfield Designations None	- A - A - A - A - A - A - A - A - A - A
Site Location - Urban Area, Countryside or Green Belt	
Current Land Use Partly vacant land, partly used as business unit and storage yard	South and the second
Characteristics of the site reducing the development area Flood zone 3	
Area available for development 1 Net Development Area (ha) 0.9 Density 30 dwellings per hectare	Crown Copyright. Licence no.: 1000232
Yield calculated 27 Yield proposed by applicant 58 Current planning permission	
AVAILABILITY	
Land ownership single ownership	
Comments Single private ownership	
Intentions of landowner developer/landowner willing to deliver residential units in the short term (next 5 years)	
Comments The landowner / developer is willing to develop the site for housing in the short term (Call for sites).	
Legal constraints / ownership issues no legal or ownership constraints known	
Comments	
SUITABILITY	
Topography flat site or very gentle slope	
Comments	
Vehicular access good access or adjacent to road	
Comments Access off Booth Road or Todd Carr Road	
Distance to strategic road network between 1.5km (approximately 1 mile) and 5.5km (approximately 3.5 miles)	
Comments 5.1km to A 56 / A682 junction	
Access by public transport medium frequency bus service (hourly) or low frequency (less then hourly) bus service within 400m (0.24	4 miles)
Comments Adjacent to bus stop with hourly services (401 and 10), and within 50m to bus stop with another hourly service (483)	
Access to primary school access within 500m (0.31 miles)	

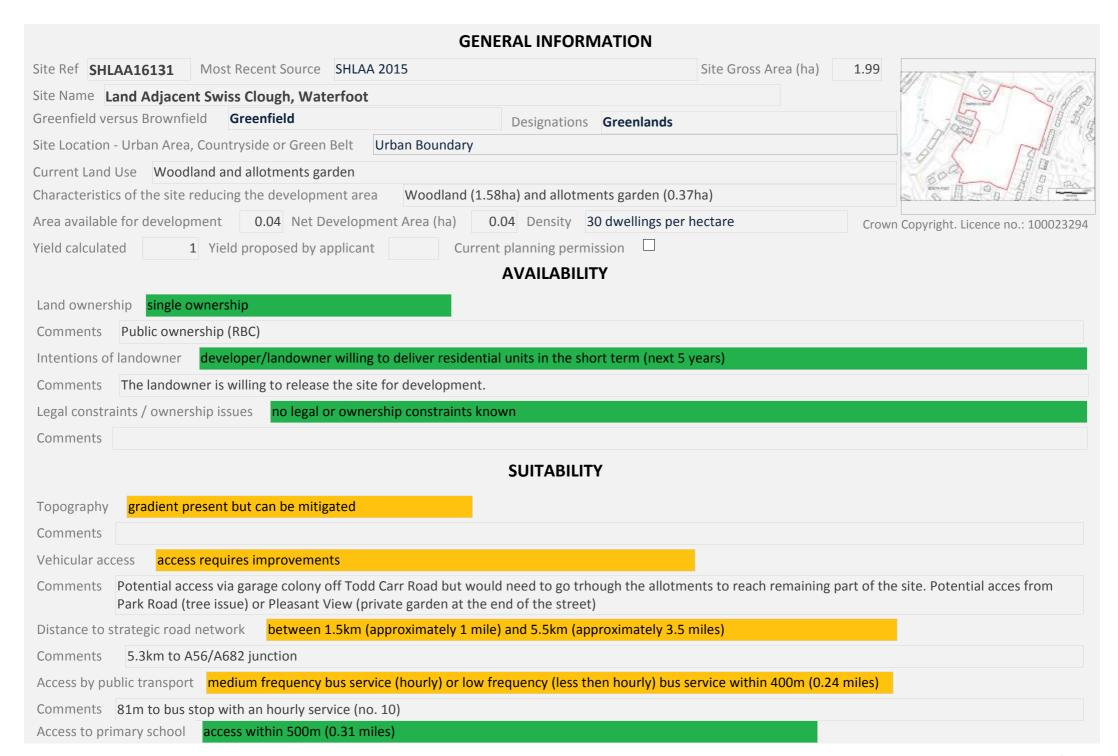
16 August 2018 Page 857 of 1050

Comments 420m to Waterfoot Primary School	
Access to secondary school access within 1.5km (approximately 1 mile)	
Comments 2 secondary schools within 500m and 600m	
Access to GP surgery access within 1km (0.6 miles)	
Comments 800m to Waterfoot Health centre	
Access to a local centre or convenience shop access within 500m (0.31 miles)	
Comments 50m to convenience store on Burnley Road East	
Access to a park or play area access within 300m (0.18 miles)	
Comments 50m to Tricketts memorial ground	
Flood risk more than 50% in flood zone 2 or affected by medium surface water flood risk, or more than 10% in flood zone 3 or affected by high surface water flood risk	
Part of the site is within flood zone 3 and the area has been excluded from development. A small part of the site is also in flood zone 2. The site is also at high, medium and low risk of surface water flood risk. The draft SFRA recommends withdrawal.	
Ecological value not located in or adjacent to a Biological Heritage Site, Local Geodiversity Site or Core Area or Stepping Stone areas	
Comments	
Recreational value no recreational value	
Recreational value comme	
Heritage assets site does not contain or adjoin a Listed Building and site is not within or adjoins a Conservation Area	
Comments	
Landscape value low landscape impact	
Comments Within Industrial Age landscape character type	
Land contamination potential contamination issues or known issues but capable of remediation	
Comments The western part of the site is contaminated and the eastern part has potential contamination issues.	
Mineral sterilisation not within a Mineral Safeguarding Area or surface coal area	
Comments	
Land instability if no known issues and situated in a low risk development area	
Comments	
Proximity to dangerous structures not within any HSE consultation zones	

16 August 2018 Page 858 of 1050

Comments
Bad neighbour site in mixed-use area (employment and residential area)
Comments Surrounded by residential properties to the west, north and east. Storage yard and residential properties to the south.
Constraints due to utilities presence of utilities infrastructure on site that can affect development
Comments Sewers on site
ACHIEVABILITY
Extra costs of development if some extra costs required
Comments Flood risk assessment
Market are medium value market area (£170/sqm)
Comments
CONCLUSION
Availability summary Available now
Instification The site is in single private ownership and the landowner / developer is willing to develop the site in the short term.
Suitability summary Not suitable
The site is within flood zone 2 and is also at high, medium and low risk of surface water flood risk. The SFRA recommends the withdrawal of the site based on fluvial and surface water flooding and limited access and egress options. The site is not suitable for housing development.
Viability and achievability summary Achievable now
There are extra costs associated with the development of the site (e.g. flood risk assessment) and the site is in a medium market value area, therefore the site is considered viable for housing development. The development is achievable in the short term.
Conclusion Not developable or not to be included in the SHLAA
The site is available now as the landowner /developer has expressed an interest to develop the site for housing. The development is also viable and can be achieved in the short term. However it is not suitable for residential use due to the high risk of surface water flooding and fluvial flooding. The site is not developable.
Delivery (next 5 years) 0 Delivery (6 to 10 years) 0 Delivery (11 to 15 years) 0

16 August 2018 Page 859 of 1050



16 August 2018 Page 860 of 1050

Comments 270m to Waterfoot primary school
Access to secondary school access within 1.5km (approximately 1 mile)
Comments 280m to Bacup and Rawtenstall Grammar School
Access to GP surgery access within 1km (0.6 miles)
Comments 670m to Waterfoot Health Centre
Access to a local centre or convenience shop access within 500m (0.31 miles)
Comments adjoins convenience store on Park Road
Access to a park or play area access within 300m (0.18 miles)
Comments adjoins Edgeside Park
Flood risk more than 50% in flood zone 2 or affected by medium surface water flood risk, or more than 10% in flood zone 3 or affected by high surface water flood risk
Comments Small part of the site at high and medium risk of surface water flooding along the line of the Clough
Ecological value adjacent to a SSSI, LNR, Biological Heritage Site, Local Geodiversity Site or Core Area or Stepping Stone areas
Comments Site adjoins Stacksteads Gorge Local Geodiversity Site. Site largely covered by woodland and recommended for retention in the Ecological Corridor Study.
Recreational value presence of Public Rights Of Way or informal use
Recreational value comme Allotment gardens present on site (0.37ha)
Heritage assets site does not contain or adjoin a Listed Building and site is not within or adjoins a Conservation Area
Comments
Landscape value low landscape impact
Comments Largely within Suburban landscape character type
Land contamination potential contamination issues or known issues but capable of remediation
Comments
Mineral sterilisation not within a Mineral Safeguarding Area or surface coal area
Comments
Land instability if known issues and land engineering works required or adjoining a high risk development ar
Comments Filled in lodges on site
Proximity to dangerous structures not within any HSE consultation zones

16 August 2018 Page 861 of 1050

Comments	
Bad neighbour site in residential or retail area	
Comments Surrounded by residential properties and edgeside park to the north	
Constraints due to utilities presence of utilities infrastructure on site that can affect development	
Comments Sewers present on site that can affect the layout of potential development	
ACHIEVABILITY	
Extra costs of development if some extra costs required	
Comments Land engineering works to flatten the site. Vehicular access improvements. Flood risk mitigation. Land contamination and stability survey.	
Market are medium value market area (£170/sqm)	
Comments	
CONCLUSION	
Availability summary Available now	
Justification The site is in public ownership (RBC) and is available for development.	
Justification The site is in public ownership (RBC) and is available for development. Suitability summary Not suitable	
Suitability summary Not suitable Justification The site has steep slopes and is largely covered by trees. Also, about a quarter of the site consists of allotments. Excluding the wooded area and the allotments, the area available for development is reduced to 0.04ha (essentially the garage colony off Todd Carr Road). This area could deliver 1 dwelling. The larger part of	
Suitability summary Not suitable Justification The site has steep slopes and is largely covered by trees. Also, about a quarter of the site consists of allotments. Excluding the wooded area and the allotments, the area available for development is reduced to 0.04ha (essentially the garage colony off Todd Carr Road). This area could deliver 1 dwelling. The larger part of the site is not considered suitable for a housing development and should be retained as greenlands corridor.	
Suitability summary Not suitable Justification The site has steep slopes and is largely covered by trees. Also, about a quarter of the site consists of allotments. Excluding the wooded area and the allotments, the area available for development is reduced to 0.04ha (essentially the garage colony off Todd Carr Road). This area could deliver 1 dwelling. The larger part of the site is not considered suitable for a housing development and should be retained as greenlands corridor. Viability and achievability summary Achievable in medium to long term	
Suitability summary Not suitable The site has steep slopes and is largely covered by trees. Also, about a quarter of the site consists of allotments. Excluding the wooded area and the allotments, the area available for development is reduced to 0.04ha (essentially the garage colony off Todd Carr Road). This area could deliver 1 dwelling. The larger part of the site is not considered suitable for a housing development and should be retained as greenlands corridor. Viability and achievability summary Achievable in medium to long term Justification A housing development could be marginally viable and achievable in the medium to long term.	

16 August 2018 Page 862 of 1050

GENERAL INFORMATION

Site Ref SHLAA16132 Most Recent Source SHLAA 2015 Site Gross Area (ha) 0.41
Site Name Park Road Garage Site, Waterfoot
Greenfield versus Brownfield Split greenfield and brownfield Designations None
Site Location - Urban Area, Countryside or Green Belt Urban Boundary
Current Land Use Garage colony (inj use) and grassland area
Characteristics of the site reducing the development area Mature trees in the north western corner of the site. Culvert
Area available for development 0.3 Net Development Area (ha) 0.3 Density 30 dwellings per hectare Crown Copyright. Licence no.: 10002329
Yield calculated 9 Yield proposed by applicant Current planning permission
AVAILABILITY
Land ownership multiple ownership
Comments Public ownership (Rossendale Borough Council) and private ownership (Housing Association)
Intentions of landowner landowner willing to sell the site or to deliver residential units in the medium to long term
The private landowners has no objections to the development but raises concerns due to the culvert and steepness of the site. The site is not vacant as several garage sheds are in use.
Legal constraints / ownership issues no legal or ownership constraints known
Comments
SUITABILITY
Topography gradient present but can be mitigated
Comments
Vehicular access access requires improvements
Comments Access from Park Road which is constrained by double side parking onnthe street.
Distance to strategic road network between 1.5km (approximately 1 mile) and 5.5km (approximately 3.5 miles)
Comments 5.5km to A56/A682 junction
Access by public transport medium frequency bus service (hourly) or low frequency (less then hourly) bus service within 400m (0.24 miles)
Comments 130m to bus stop on Booth Road (hourly service no. 465)
Access to primary school access within 500m (0.31 miles)

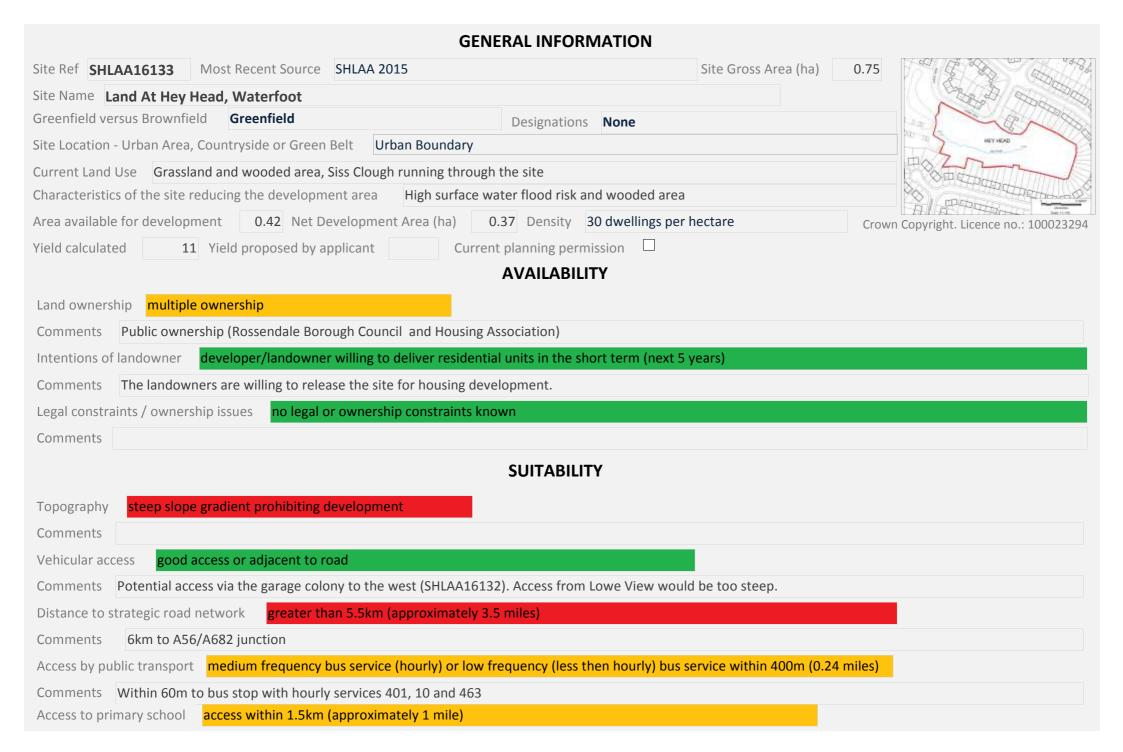
16 August 2018 Page 863 of 1050



16 August 2018 Page 864 of 1050

Comments	
Bad neighbo	our site in residential or retail area
Comments	Residential properties
Constraints	due to utilities presence of utilities infrastructure on site that can affect development
Comments	Sewers on site that can constrain the layout of the development. Also, there are utilities constraints in the vicinity of the site.
	ACHIEVABILITY
Extra costs o	f development if some extra costs required
Comments	Land engineering work to flatten the site in some parts.
Market are	medium value market area (£170/sqm)
Comments	
	CONCLUSION
Availability s	ummary Available in medium to long term
Justification	The site is in mix ownership and is available for housing development in the medium term. There are garage sheds currently in use within the site.
Suitability su	Immary Suitable in medium to long term
Justification	There is a significant slope gradient on the nortehrn part of the site. A culvert is present within the southern part of the site which will affect the layout of the development. Also, some concerns have been raised regarding drainage issues on Park Road. The vehicular access can be via Park Road, however there is double parking on the road increasing the congestion during rush hours. The site is situated near local services and approximately 5.5km / 3.5 miles away from a strategic road. It is also situated close to a bus stop with an hourly service. The site is situated within Stacksteads Gorge Local Geodiversity Site however this does not preclude development on the site. The site is considered suitable for housing development, subject to carefoul layout of the development to avoid the culvert, improve the drainage and access issues.
Viability and	achievability summary Achievable in medium to long term
Justification	The site is within a medium value market area and there are some potential extra costs associated with the development such as land engineering to flatten the site. The development is considered viable and achievable in the medium to long term.
Conclusion	Developable in the medium to long term (within 6 to 10 years, or after 10 years)
Justification	The site can become available in the medium to long term. The site is considered suitable for a housing development provided that the layout take into consideration the culvert, and mitigation meaasures are in place to solve the drainage and access issues. The development is considered viable and achievable in the medium to long term.
Delivery (nex	xt 5 years) 0 Delivery (6 to 10 years) 0 Delivery (11 to 15 years) 9

16 August 2018 Page 865 of 1050



16 August 2018 Page 866 of 1050

Comments 700m to Waterfoot Primary School
Access to secondary school access within 1.5km (approximately 1 mile)
Comments 700m to BRGS
Access to GP surgery access within 3km (1.8 miles)
Comments 1.1km to Waterfoot Health Centre
Access to a local centre or convenience shop access within 1.5km (approximately 1 mile)
Comments within 1km to convenience shop on Burnley Road East
Access to a park or play area access within 300m (0.18 miles)
Comments 200m to Edgeside Park
Flood risk more than 50% in flood zone 2 or affected by medium surface water flood risk, or more than 10% in flood zone 3 or affected by high surface water flood risk
Part of the site (along the stream) is at high, medium and low risk of surface water flooding. The high risk area has been excluded from the area available for development. The culvert under Park Road is prone to blockage.
Ecological value located in a Biological Heritage Site, Local Geodiversity Site or Core Area or Stepping Stone areas
Comments Site within Stacksteads Gorge Local Geodiversity Site
Recreational value presence of Public Rights Of Way or informal use
Recreational value comme Informal recreational value
Heritage assets site does not contain or adjoin a Listed Building and site is not within or adjoins a Conservation Area
Comments
Landscape value low landscape impact
Comments within Settled Valleys landscape character type
Land contamination no known issues
Comments
Mineral sterilisation not within a Mineral Safeguarding Area or surface coal area
Comments
Land instability if no known issues and situated in a low risk development area
Comments
Proximity to dangerous structures not within any HSE consultation zones

16 August 2018 Page 867 of 1050

Comments
Bad neighbour site in residential or retail area
Comments Surrounded by residential properties and a garage colony
Constraints due to utilities presence of utilities infrastructure on site that can affect development
Comments Sewers present on site.
ACHIEVABILITY
Extra costs of development if some extra costs required
Comments Flood risk mitigation for surface water flood risk, land engineering to flatten the site.
Market are medium value market area (£170/sqm)
Comments
CONCLUSION
Availability summary Available now
Justification The site is in public ownership and is available for development in the short term.
Suitability summary Not suitable
Justification The site is steep in its northern parts and contains a wooded area to the south with a high risk of surface water flooding. The site is not considered suitable for a housing development.
Viability and achievability summary Achievable now
Justification There are extra costs associated with the development (e.g. flood risk assessment and mitigation and land engineering) however the site is within a medium value market area, therefore the site is considered viable for a housing development. The site is achievable in the short term.
Conclusion Not developable or not to be included in the SHLAA
·
Justification The site is available in the short term as it is in public ownership, and the development is considered viable and achievable in the short term. However, the site is not suitable for a housing development due to its significant gradient, particularly in the northern part of the site, and the remaining part of the site being covered by trees and at high risk of surface water flooding.

16 August 2018 Page 868 of 1050

GENERAL INFORMATION

Site Ref SHLAA16137 Most Recent Source SHLAA 2015 Site	e Gross Area (ha)	0.6
Site Name Land off Wales Road, Waterfoot		
Greenfield versus Brownfield Greenfield Designations Greenlands		477
Site Location - Urban Area, Countryside or Green Belt		
Current Land Use Woodland, small area used as storage		
Characteristics of the site reducing the development area Woodland and steep slopes		
Area available for development 0.01 Net Development Area (ha) 0.01 Density 30 dwellings per hecta	are	Crown Copyright. Licence no.: 100023294
Yield calculated 0 Yield proposed by applicant Current planning permission		
AVAILABILITY		
Land ownership single ownership		
Comments Public ownership (RBC)		
Intentions of landowner developer/landowner willing to deliver residential units in the short term (next 5 years	5)	
Comments The site is available for development		
Legal constraints / ownership issues no legal or ownership constraints known		
Comments		
SUITABILITY		
Topography steep slope gradient prohibiting development		
Comments		
Vehicular access access is a major constraint and significant new infrastructure is required		
	haveas	
Comments Potential access off Gresham Street however the street is used to access the garden of the terraced		
Distance to strategic road network between 1.5km (approximately 1 mile) and 5.5km (approximately 3.5 miles	5)	
Approximately 5.2km to A56/A682 junction		
Access by public transport medium frequency bus service (hourly) or low frequency (less then hourly) bus service	e within 400m (0.24	l miles)
Comments About 280m to bus stop with access to an hourly bus service		
Access to primary school access within 1.5km (approximately 1 mile)		

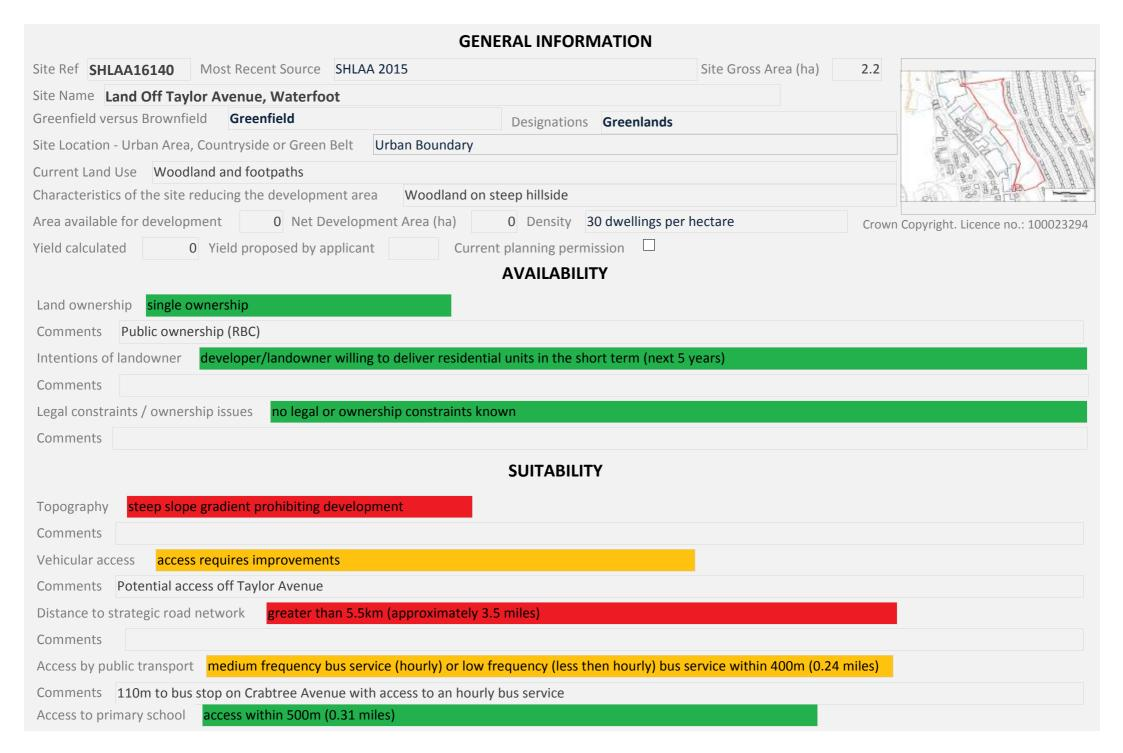
16 August 2018 Page 869 of 1050

Comments Approximately 620m to Waterfoot primary school and 1km to St Anne's, St Peter's and St Nicholas primary schools
Access to secondary school access within 1.5km (approximately 1 mile)
Comments Approximately 500m to Bacup and Rawtenstall Grammar School
Access to GP surgery access within 1km (0.6 miles)
Comments 1km to Waterfoot Health Centre
Access to a local centre or convenience shop access within 500m (0.31 miles)
Comments 190m to Waterfoot Food and Booze convenience store
Access to a park or play area access within 300m (0.18 miles)
Comments 200m to Edgeside Park
Flood risk less than 50% in flood zone 2 or affected by medium surface water flood risk
Comments A small ara of the site is at medium risk of surface water flooding. The site adjoins a flood zone 3 (Whitewell Brook)
Ecological value not located in or adjacent to a Biological Heritage Site, Local Geodiversity Site or Core Area or Stepping Stone areas
Comments Mature trees on the whole site. The Ecological Network Study suggest to retain the site as woodland.
Recreational value presence of Public Rights Of Way or informal use
Recreational value comme 2 Public Rights of Way go through the site
Heritage assets site does not contain or adjoin a Listed Building and site is not within or adjoins a Conservation Area
Comments
Landscape value low landscape impact
Comments Within Industrial Age landscape character type
Land contamination potential contamination issues or known issues but capable of remediation
Comments
Mineral sterilisation not within a Mineral Safeguarding Area or surface coal area
Comments
Land instability if no known issues and situated in a low risk development area
Comments
Proximity to dangerous structures not within any HSE consultation zones
Comments

16 August 2018 Page 870 of 1050

Bad neighbour site in mixed-use area (employment and residential area)
Comments Business depot to the west of the site, residnetial properties to the west, south and east, open space to the north
Constraints due to utilities no known utilities infrastructure on site
Comments
ACHIEVABILITY
Extra costs of development if significant extra costs required
Comments Vehicular access is a significant constraint. Land engineering works to enable development on steep slopes. Flood risk mitigation. Land contamination survey.
Market are medium value market area (£170/sqm)
Comments
CONCLUSION
Availability summary Available now
Justification The site is in public owenrship (RBC) and is available for development.
Suitability summary Not suitable
The site is very steep, especially along Wales Road and vehicular access is a significnat constraint. The site is largely covered by trees, altghough they are not protected by TPO, the trees should be retained on site. The available area for development (excluding the steep slopes and treed area) is too small to be developed. The site is not considered suitable for a housing development.
Viability and achievability summary Not achievable
Justification Significant constraints are associated with the development of the site. The development is not considered viable abe achievable.
Conclusion Not developable or not to be included in the SHLAA
The site is partly covered by woodland and is recommended in the Ecological Network Study for retention. The net developable area is too small to be able to deliver 5 or more dwellings. The site should not be included in the SHLAA.
Delivery (next 5 years) 0 Delivery (6 to 10 years) 0 Delivery (11 to 15 years) 0

16 August 2018 Page 871 of 1050



16 August 2018 Page 872 of 1050

Comments 465m to St Anne's Primary School
Access to secondary school access within 1.5km (approximately 1 mile)
Comments 900m to Fearns College
Access to GP surgery access within 3km (1.8 miles)
Comments 1.9km to Waterfoot Health centre
Access to a local centre or convenience shop access within 500m (0.31 miles)
Comments Within 200m to convenience shop on Crabtree Avenue
Access to a park or play area access within 300m (0.18 miles)
Comments Edge side Park situated at the end of Taylor Avenue
Flood risk flood zone 1 or low surface water flood risk
Comments Small parts of the site at risk of surface water flooding
Ecological value not located in or adjacent to a Biological Heritage Site, Local Geodiversity Site or Core Area or Stepping Stone areas
Comments Wooded area well established but not protected by TPO and not designated within the Lancashire Ecological Network Maps
Recreational value presence of Public Rights Of Way or informal use
Recreational value comme Public Rights of Way crisscrossing the site. Community woodland
Heritage assets site does not contain or adjoin a Listed Building and site is not within or adjoins a Conservation Area
Comments
Landscape value low landscape impact
Comments Within Industrial Age landscape character type
Land contamination no known issues
Comments
Mineral sterilisation not within a Mineral Safeguarding Area or surface coal area
Comments
Land instability if no known issues and situated in a low risk development area
Comments Due to the steepness of the site some land stability survey would be recommended prior to development
Proximity to dangerous structures not within any HSE consultation zones
Comments

16 August 2018 Page 873 of 1050

Bad neighbour site in mixed-use area (employment and residential area)
Comments Residential properties to the east and south, employment use to the west, grassland to the north
Constraints due to utilities presence of utilities infrastructure on site that can affect development
Comments Presence of waste water infrastructure that can affect the layout of the site
ACHIEVABILITY
Extra costs of development if some extra costs required
Comments Land instability survey and land engineering works as the site is steep. Vehicular access improvements. Ecological Impact Assessment (felling of trees and compensation measures)
Market are medium value market area (£170/sqm)
Comments
CONCLUSION
Availability summary Available now
Justification The site is in public ownership and is available for development.
Suitability summary Not suitable
Justification The site is covered by a well established woodland and is very steep. The site is not considered suitable for a housing development and should be retained as green space.
Viability and achievability summary Achievable in medium to long term
Justification Extra costs have been identified in association with the development of the site (e.g improvement of the access, removal of trees). The development is considered marginally viable and could be achieved in the medium to long term.
Conclusion Not developable or not to be included in the SHLAA
Justification The site is steep and covered by a well established woodland area reducing the area available for development to nil. The site should not be included in the SHLAA.
Delivery (next 5 years) 0 Delivery (6 to 10 years) 0 Delivery (11 to 15 years) 0

16 August 2018 Page 874 of 1050

GENERAL INFORMATION

Site Ref SHLAA16141 Most Recent Source SHLAA 2015 Site Gross Area (ha)	0.84
Site Name Land Adjacent To St. Anne's School, Piercy, Waterfoot	
Greenfield versus Brownfield Greenfield Designations None	四日 使一笔的
Site Location - Urban Area, Countryside or Green Belt	English Dig
Current Land Use Grassland and area used as car park	
Characteristics of the site reducing the development area Trees along the western boundary and steep slopes	
Area available for development 0.62 Net Development Area (ha) 0.55 Density 30 dwellings per hectare	Crown Copyright. Licence no.: 100023294
Yield calculated 16 Yield proposed by applicant Current planning permission	
AVAILABILITY	
Land ownership multiple ownership	
Comments Partly owned by St Anne's Church and partly owned by the Diocese	
Intentions of landowner intentions unknown or not willing to release the site	
Comments Landowners intentions are to build a youth centre (community use).	
Legal constraints / ownership issues no legal or ownership constraints known	
Comments	
SUITABILITY	
Topography gradient present but can be mitigated	
Comments Parts of the site are quite steep	
Vehicular access good access or adjacent to road	
Comments Potential access off Ashworth Road. Potential issues with school traffic.	
Distance to strategic road network greater than 5.5km (approximately 3.5 miles)	
Comments	
Access by public transport medium frequency bus service (hourly) or low frequency (less then hourly) bus service within 400m (0.	24 miles)
Comments 180m to bus stop on Burnley Road East with an hourly bus service	
Access to primary school access within 500m (0.31 miles)	

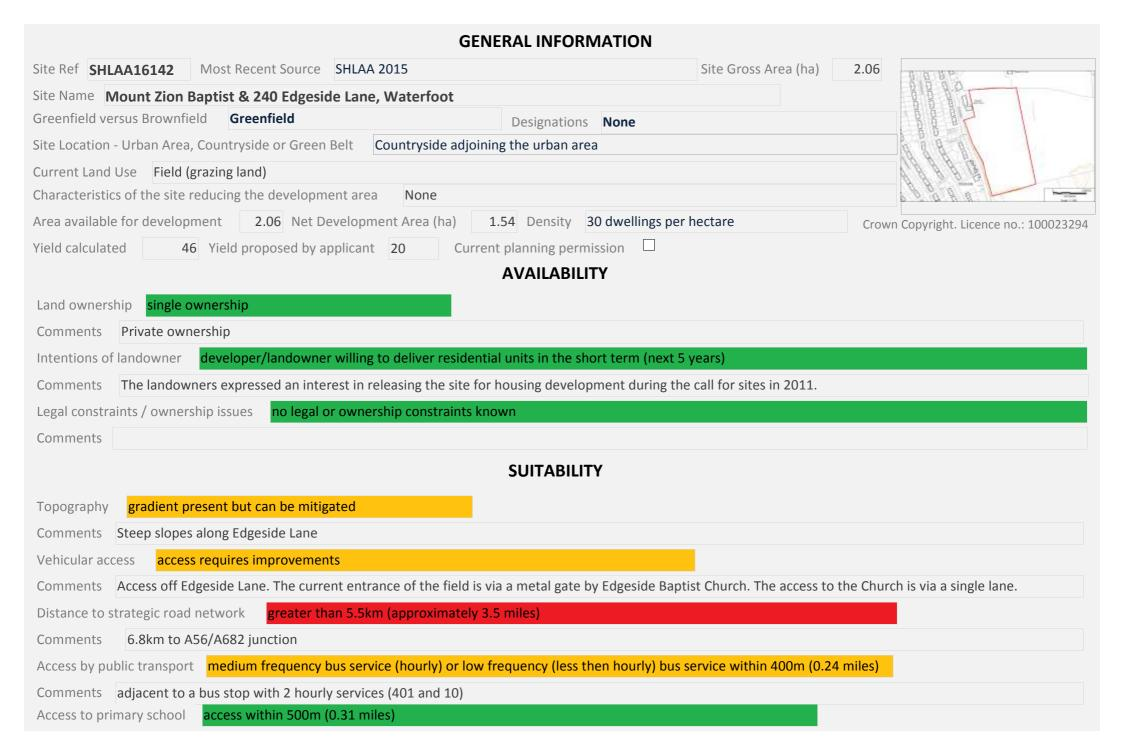
16 August 2018 Page 875 of 1050

Comments Adjacent to St Anne's Primary School
Access to secondary school access within 1.5km (approximately 1 mile)
Comments 1.2km to Fearns College
Access to GP surgery access within 3km (1.8 miles)
Comments 1.6km to Waterfoot Health Centre
Access to a local centre or convenience shop access within 1.5km (approximately 1 mile)
Comments 615m to convenience shop on Crabtree Avenue
Access to a park or play area access within 1.5km (approximately 1 mile)
Comments 820m to Edgeside Park
Flood risk flood zone 1 or low surface water flood risk
Comments Very small part at low risk of surface water flooding to the south west corner of the site
Ecological value not located in or adjacent to a Biological Heritage Site, Local Geodiversity Site or Core Area or Stepping Stone areas
Comments Trees within the western section but not protected by TPO
Recreational value presence of Public Rights Of Way or informal use
Recreational value comme Site is informaly used by the local community
Heritage assets site does not contain or adjoin a Listed Building and site is not within or adjoins a Conservation Area
Comments
Landscape value low landscape impact
Comments site within Industrial Age landscape character type
Land contamination no known issues
Comments
Mineral sterilisation not within a Mineral Safeguarding Area or surface coal area
Comments
Land instability if no known issues and situated in a low risk development area
Comments
Proximity to dangerous structures not within any HSE consultation zones
Comments

16 August 2018 Page 876 of 1050

Bad neighbour site in residential or retail area
Comments School, church and residential properties to the north, residential properties to the west and east and woodland to the south
Constraints due to utilities no known utilities infrastructure on site
Comments
ACHIEVABILITY
Extra costs of development no extra costs to what is normally required (e.g. planning conditions, affordable housing, planning obligations)
Comments
Market are medium value market area (£170/sqm)
Comments
CONCLUSION
Availability summary Not available
Justification The landowners intend to develop the site for community use (youth centre) and not for a housing development.
Suitability summary Suitable now
The site is steep in parts and has trees within its western section. Vehicular access can be created off Ashworth Road, but there might be some issues with school traffic at rish hour. The site is considered suitable for development provided that the trees within the western section are retained andthat the vehicular access is approved by LCC Highways.
Viability and achievability summary Achievable in medium to long term
Justification Development is considered viable and can be delivered in the medium term term (access to be created from Ashworth Road).
Conclusion Not developable or not to be included in the SHLAA
Justification The site is not available for housing development as the landowners expressed an interest to develop the site for a youth centre. The site is not considered developable for housing development.
Delivery (next 5 years) 0 Delivery (6 to 10 years) 0 Delivery (11 to 15 years) 0

16 August 2018 Page 877 of 1050



16 August 2018 Page 878 of 1050

Comments within 500m to St Anne's Edgeside primary school
Access to secondary school access within 1.5km (approximately 1 mile)
Comments within 800m to Fearns College
Access to GP surgery access within 3km (1.8 miles)
Comments 2km to Waterfoot Health Centre
Access to a local centre or convenience shop access within 500m (0.31 miles)
Comments 215m to convenience store on Crabtree Avenue (Edgeside Stores)
Access to a park or play area access within 300m (0.18 miles)
Comments 300m to Edgeside Park
Flood risk flood zone 1 or low surface water flood risk
Comments N/A
Ecological value not located in or adjacent to a Biological Heritage Site, Local Geodiversity Site or Core Area or Stepping Stone areas
Comments N/A
Recreational value no recreational value
Recreational value comme
Heritage assets site does not contain or adjoin a Listed Building and site is not within or adjoins a Conservation Area
Comments
Landscape value low landscape impact
Comments Within settled Valleys Landscape Character Type
Land contamination no known issues
Comments
Mineral sterilisation if entirely within or partly within a Mineral Safeguarding Area or surface coal area
Comments May require further site investigation
Land instability if no known issues and situated in a low risk development area
Comments
Proximity to dangerous structures not within any HSE consultation zones
Comments

16 August 2018 Page 879 of 1050

Bad neighbour site in residential or retail area
Comments Residential properties to the west, farm and fields to the north, east and south
Constraints due to utilities no known utilities infrastructure on site
Comments
ACHIEVABILITY
Extra costs of development if some extra costs required
Comments Land engineering work to flatten the site, improvement of the access
Market are medium value market area (£170/sqm)
Comments
CONCLUSION
Availability summary Available now
Justification The site is in private ownership and the landowners have expressed an interest to develop the site for residential use in the short term.
Suitability summary Suitable in medium to long term
There is a strong slope along Edgeside Lane, but the slope is more gentle in the remaining part of the site. The access to the field is currently via a metal gate along the access road to Edgeside Church (which is a single lane access). The access needs improvements and should not affect the access to the Church. The site is situated further than 5.5 km /3.5 miles from a strategic road but has good access to 2 hourly bus services. Most local services are within walking distances except the GP surgery. No other constraints were identified. The site is considered suitable for a housing development in the medium term provided that the vehicular access can be improved and that the land can be flattened for development.
Viability and achievability summary Achievable now
There are extra costs associated with the development of the site (i.e. access improvements and land engineering works to flatten the site), but the site is in a medium market area therefore the development is considered viable and achievable in the short term.
Conclusion Developable in the medium to long term (within 6 to 10 years, or after 10 years)
The site is available now and the development is viable in the short term. The site can become suitable in the medium term provided that the access can be improved. The site is achievable in the medium to long term as there is no current developer interest. Overall, the site is developable in the medium term.
Delivery (next 5 years) 0 Delivery (6 to 10 years) 46 Delivery (11 to 15 years) 0

16 August 2018 Page 880 of 1050

GENERAL INFORMATION

Site Ref SHLAA16143 Most Recent Source Proposed New Sites	Site Gross Area (ha)	0.37	1-2/1/1-1/
Site Name Field at Scout Road, Whitewell Bottom		778	
Greenfield versus Brownfield Split greenfield and brownfield Designations None		\ \ \ \	13 6 C
Site Location - Urban Area, Countryside or Green Belt Countryside adjoining the urban area		ROOUT	19635
Current Land Use Dwelling, car park area, outbuildings and grassland		\\	
Characteristics of the site reducing the development area Steep slopes, trees and one dwelling house		V () E	
Area available for development 0.17 Net Development Area (ha) 0.17 Density 30 dwellings per h	nectare	Crown Copyright. Licence	no.: 100023294
Yield calculated 5 Yield proposed by applicant 3 Current planning permission			
AVAILABILITY			
Land ownership single ownership			
Comments Private ownership			
Intentions of landowner developer/landowner willing to deliver residential units in the short term (next 5 y	rears)		
Comments The landowners expressed the intention to build 3 dwellings on the land during the draft Site A	llocations and Policies of	consultation in summer 201	5
Legal constraints / ownership issues no legal or ownership constraints known			
Comments			
SUITABILITY			
Topography gradient present but can be mitigated			
Comments			
Vehicular access access requires improvements			
Comments Access is via a narrow and steep track. The land is owned by the onwer and access can be widen			
Distance to strategic road network greater than 5.5km (approximately 3.5 miles)			
Comments 6.1km to A56 junction			
Access by public transport medium frequency bus service (hourly) or low frequency (less then hourly) bus se	ervice within 400m (0.2	4 miles)	
Comments 55m to bus stop with 2 services			
Access to primary school access within 500m (0.31 miles)			

16 August 2018 Page 881 of 1050

Comments 350m to St Anne's Primary School
Access to secondary school access within 1.5km (approximately 1 mile)
Comments 1.5km to Bacup and Rawtenstall Grammar School
Access to GP surgery access within 3km (1.8 miles)
Comments 1.7km to Waterfoot Health Centre
Access to a local centre or convenience shop access within 1.5km (approximately 1 mile)
Comments 930m to Waterfoot and Booze convenience store
Access to a park or play area access within 1.5km (approximately 1 mile)
Comments 475m to playing pitch near Whitewell Bottom community centre
Flood risk less than 50% in flood zone 2 or affected by medium surface water flood risk
Comments A small part of the site, to the south of the dwelling house, is within flood zone 2.
Ecological value not located in or adjacent to a Biological Heritage Site, Local Geodiversity Site or Core Area or Stepping Stone areas
Comments
Recreational value presence of Public Rights Of Way or informal use
Recreational value comme Public footpath going through the site
Heritage assets site does not contain or adjoin a Listed Building and site is not within or adjoins a Conservation Area
Comments
Landscape value low landscape impact
Comments within Settled Valleys character type
Land contamination potential contamination issues or known issues but capable of remediation
Comments Potential land contamination within the southern part of the site
Mineral sterilisation not within a Mineral Safeguarding Area or surface coal area
Comments
Land instability if no known issues and situated in a low risk development area
Comments
Proximity to dangerous structures not within any HSE consultation zones
Comments

16 August 2018 Page 882 of 1050

Bad neighbour site in mixed-use area (employment and residential area)

Comments Mainly surrounded by residential properties with some active employment use on the other side of Burnley Road East.

Constraints due to utilities presence of utilities infrastructure on site that can affect development

Comments Utilities constraints in the vicinity of the site.

ACHIEVABILITY

Extra costs of development if some extra costs required

Comments Potential land engineering works to flatten the site. Land contamination assessment for development in the southern part of he site. Vehicular access

improvements.

Market are medium value market area (£170/sqm)

Comments

CONCLUSION

Availability summary Available now

Justification The site is in private ownership and the landowners have expressed an interest in developing the site for residential use (3 dwellings) during the draft Site Allocations and Policies consultation in summer 2015.

Suitability summary Suitable now

Justification There is a strong slope gradient on the site, therefore land engineering might be required to flatten the site for development. Vehicular access requires improvements. The site is situated further than 5.5km /3.5 miles from a strategic road, but it has good access to two hourly bus services. Some local services are accessible by walk such as the primary school, convenience store and playing field while others can be accessed by public transport, such as the secondary school and the GP surgery. A very small part of the site is within flood zone 2 and since it is within the curtilage of the dwelling house it has been excluded from the developable area. The public footpath should be retained on site. There is potential land contamination to the south of the site therefore development in this area will require a land contamination report. The employment site in the vicinity of the site is unlikely to affect the amenity of future residents. The site is considered suitable in the short term for a housing development.

Viability and achievability summary Achievable now

Justification | Some extra costs are associated with the development of the site (e.g. land engineering work and land contamination report for a development within the southern part of the site). The site is in a medium value market area therefore the development is considered viable for a housing development. Due to the small scale of development, the dwellings can be built by local house builders in the short term. The site is therefore considered achievable in the short term.

Deliverable in the next 5 years Conclusion

Justification The site is available now and suitable now for housing development. The development is viable and achievable in the short term. The site is therefore deliverable in the short term.

16 August 2018 Page 883 of 1050 Delivery (next 5 years) 5 Delivery (6 to 10 years) 0 Delivery (11 to 15 years) 0

16 August 2018 Page 884 of 1050

GENERAL INFORMATION

Site Ref SHLAA16144 Most Recent Source SHLAA 2015 Site Gross Area (ha) 0.72
Site Name Land/Garden at Delph House, Scout Bottom, Waterfoot
Greenfield versus Brownfield Greenfield Designations None
Site Location - Urban Area, Countryside or Green Belt Countryside NOT adjoining the urban area
Current Land Use Grassland with some tree cover. Former quarry in the east of the site.
Characteristics of the site reducing the development area Coal Authority high risk development area. Steep Slopes
Area available for development 0.72 Net Development Area (ha) 0.64 Density 30 dwellinsg per hectare Crown Copyright. Licence no.: 10002329
Yield calculated 19 Yield proposed by applicant Current planning permission
AVAILABILITY
Land ownership single ownership
Comments Private ownership
Intentions of landowner landowner willing to sell the site or to deliver residential units in the medium to long term
Comments The landowner has no objection for the site to considered for development the SHLAA (email received 05.12.2016).
Legal constraints / ownership issues no legal or ownership constraints known
Comments
SUITABILITY
Topography steep slope gradient prohibiting development
Comments
Vehicular access access is a major constraint and significant new infrastructure is required
Comments Potential access via site to the east (SHLAA16143) but would require new infrastructure and can be difficult due to steep slopes
<u> </u>
Distance to strategic road network greater than 5.5km (approximately 3.5 miles) 6.4km to ASC innotices
Comments 6.1km to A56 junction
Access by public transport medium frequency bus service (hourly) or low frequency (less then hourly) bus service within 400m (0.24 miles)
Comments 100m to bus stop with 2 services
Access to primary school access within 500m (0.31 miles)

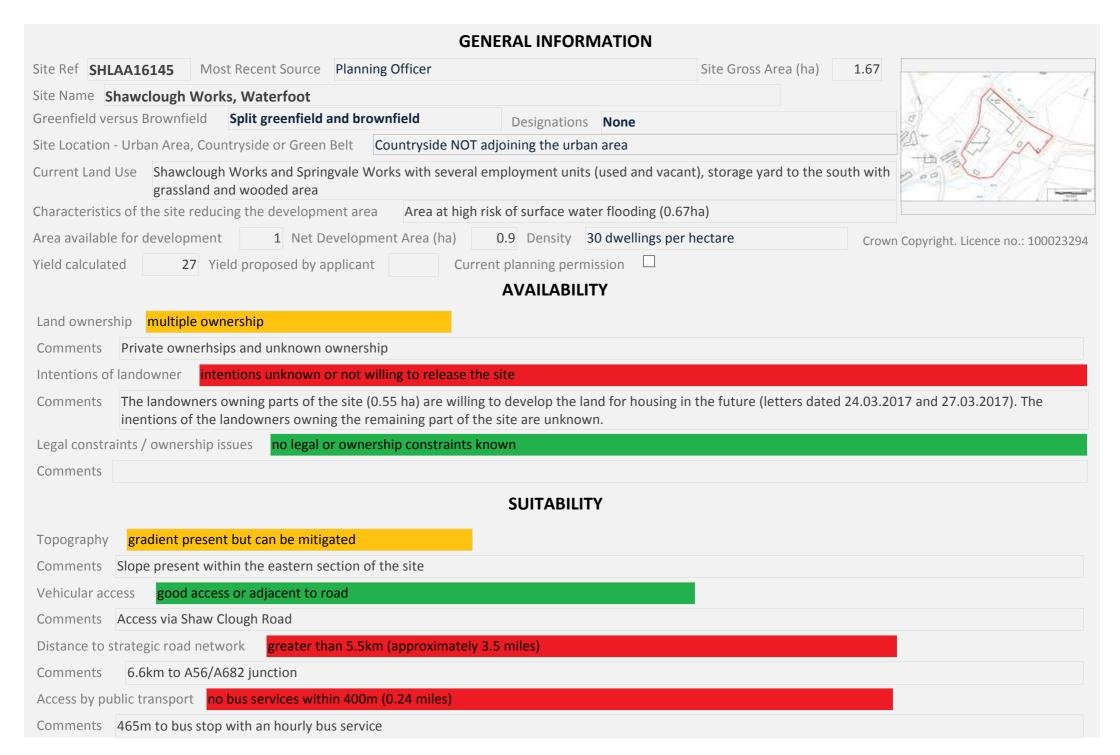
16 August 2018 Page 885 of 1050

Comments Approximately 400m to St Anne's Primary School
Access to secondary school access within 1.5km (approximately 1 mile)
Comments Approximately 1.5km to Bacup and Rawtenstall Grammar School
Access to GP surgery access within 3km (1.8 miles)
Comments 1.7km to Waterfoot Health Centre
Access to a local centre or convenience shop access within 1.5km (approximately 1 mile)
Comments Within 1km to Waterfoot and Booze convenience store
Access to a park or play area access within 1.5km (approximately 1 mile)
Comments Approximately 500m to playing pitch near Whitewell Bottom community centre
Flood risk flood zone 1 or low surface water flood risk
Comments High surface water runoff is likely to occur
Ecological value not located in or adjacent to a Biological Heritage Site, Local Geodiversity Site or Core Area or Stepping Stone areas
Comments
Recreational value presence of Public Rights Of Way or informal use
Recreational value comme A Public Right of Way goes through the site
Heritage assets site does not contain or adjoin a Listed Building and site is not within or adjoins a Conservation Area
Comments
Landscape value low landscape impact
Comments The site is within the Settled Valleys character type, however it is in a prominent location
Land contamination potential contamination issues or known issues but capable of remediation
Comments The south east corner of the site has potential land contamination issues (former quarry)
Mineral sterilisation if entirely within or partly within a Mineral Safeguarding Area or surface coal area
Comments May require further site investigation
Land instability if severe instability issues or entirely or partly within a high risk development area
Comments May require further site investigation or a coal mining risk assessment
Proximity to dangerous structures not within any HSE consultation zones
Comments

16 August 2018 Page 886 of 1050

Bad neighbour site in residential or retail area
Comments Residential properties to the east, open fields to the north, west and south
Constraints due to utilities no known utilities infrastructure on site
Comments
ACHIEVABILITY
Extra costs of development if some extra costs required
Comments New vehicular access. Land engineering works. Land contamination survey and Coal Mining Risk Assessment.
Market are medium value market area (£170/sqm)
Comments
CONCLUSION
Availability summary Available in medium to long term
Justification The landowner has no objection regarding the development of the site. However, it is likely to be available in the medium to long term.
Suitability summary Not suitable
Justification The site is very steep and is not considered suitable for a housing development.
Viability and achievability summary Achievable in medium to long term
Justification The development is marginally viable and can be delivered in the medium to long term.
Conclusion Not developable or not to be included in the SHLAA
The landowners have expressed an interest to develop another parcel of land within their ownership adjacent to the site. This forms a possible extension. The site is however very steep and difficult to access being half way up a hillside. It is likely to suffer from high surface water runoff.
Delivery (next 5 years) 0 Delivery (6 to 10 years) 0 Delivery (11 to 15 years) 0

16 August 2018 Page 887 of 1050



16 August 2018 Page 888 of 1050

Access to primary school access within 1.5km (approximately 1 mile) Comments 515m to St Anne's primary school Access to secondary school access within 1.5km (approximately 1 mile) Comments 1.2km to Fearns Community College access within 3km (1.8 miles) Access to GP surgery Comments 2.3km to Waterfoot Health Centre access within 1.5km (approximately 1 mile) Access to a local centre or convenience shop Comments 730m to convenience store on Crabtree Acenue Access to a park or play area access within 1.5km (approximately 1 mile) Comments 785m to playing pitch off Burnley Road East more than 50% in flood zone 2 or affected by medium surface water flood risk, or more than 10% in flood zone 3 or affected by high surface water flood risk Flood risk Comments Approximately a third of the site is at high risk of surface water flooding (including Shawclough Works and Springvale Works) not located in or adjacent to a Biological Heritage Site, Local Geodiversity Site or Core Area or Stepping Stone areas Ecological value Comments Treed area within the south east corner of the site although not protected by TPO Recreational value no recreational value Recreational value comme Public rights of way along the site's boundaries but not within the site Heritage assets site contains or adjoins a Listed Building Comments Nos 16 and 18 Shaw Clough Road and no.1 Yate Cottages are listed building in close proximity. Higher Hollin and no. 85 Ashworth are other listed properties situated further away. Landscape value medium landscape impact Comments The site is within the Enclosed Uplands landscape character type. However, since the site is largely brownfield, the impact on the landscape is minimal. Land contamination potential contamination issues or known issues but capable of remediation Comments Whole site has potential land contamination if entirely within or partly within a Mineral Safeguarding Area or surface coal area Mineral sterilisation Comments May require further site investigation Land instability if no known issues and situated in a low risk development area Comments

16 August 2018 Page 889 of 1050

oximity to dangerous structures not within any HSE consultation zones	
omments	
nd neighbour site in residential or retail area	
Residential properties to the south east, reservoir to the north east	
onstraints due to utilities no known utilities infrastructure on site	
omments	
ACHIEVABILITY	
tra costs of development if some extra costs required	
mments Flood risk assessment and mitigation, high quality design and materials, land contamination survey	
arket are medium value market area (£170/sqm)	
mments	
CONCLUSION	
ailability summary Available in medium to long term	
The landowners owning 0.55 ha of the site (including the access from Shawclough Road) are willing to develop the land for hosuing in the future. The intentions of the remaining landowners are unknown. Part fo the site is available in the medium term (0.55 ha), while the remaining part can be available in the long term. A certificate of proposed lawful use / development granted for a garage with MOT testing station within Unit 1 of Shawclough Works.	
The landowners owning 0.55 ha of the site (including the access from Shawclough Road) are willing to develop the land for hosuing in the future. The intentions of the remaining landowners are unknown. Part fo the site is available in the medium term (0.55 ha), while the remaining part can be available in the long term.	
The landowners owning 0.55 ha of the site (including the access from Shawclough Road) are willing to develop the land for hosuing in the future. The intentions of the remaining landowners are unknown. Part fo the site is available in the medium term (0.55 ha), while the remaining part can be available in the long term. A certificate of proposed lawful use / development granted for a garage with MOT testing station within Unit 1 of Shawclough Works.	
The landowners owning 0.55 ha of the site (including the access from Shawclough Road) are willing to develop the land for hosuing in the future. The intentions of the remaining landowners are unknown. Part fo the site is available in the medium term (0.55 ha), while the remaining part can be available in the long term. A certificate of proposed lawful use / development granted for a garage with MOT testing station within Unit 1 of Shawclough Works. Not suitable A third of the site is at high risk of surface water flooding therefore this area is not considered suitable for a housing development and has been excluded from the area available for development. The remaining part of the site is quite steep and is partly covered by trees. The site is not considered suitable for a housing	
The landowners owning 0.55 ha of the site (including the access from Shawclough Road) are willing to develop the land for hosuing in the future. The intentions of the remaining landowners are unknown. Part fo the site is available in the medium term (0.55 ha), while the remaining part can be available in the long term. A certificate of proposed lawful use / development granted for a garage with MOT testing station within Unit 1 of Shawclough Works. Not suitable A third of the site is at high risk of surface water flooding therefore this area is not considered suitable for a housing development and has been excluded from the area available for development. The remaining part of the site is quite steep and is partly covered by trees. The site is not considered suitable for a housing development.	
The landowners owning 0.55 ha of the site (including the access from Shawclough Road) are willing to develop the land for hosuing in the future. The intentions of the remaining landowners are unknown. Part fo the site is available in the medium term (0.55 ha), while the remaining part can be available in the long term. A certificate of proposed lawful use / development granted for a garage with MOT testing station within Unit 1 of Shawclough Works. Not suitable A third of the site is at high risk of surface water flooding therefore this area is not considered suitable for a housing development and has been excluded from the area available for development. The remaining part of the site is quite steep and is partly covered by trees. The site is not considered suitable for a housing development. Achievable in medium to long term Extra costs have been identified, especially regarding the flood risk , land contamination survey and the high quality design and materials due to the proximity of	
The landowners owning 0.55 ha of the site (including the access from Shawclough Road) are willing to develop the land for hosuing in the future. The intentions of the remaining landowners are unknown. Part fo the site is available in the medium term (0.55 ha), while the remaining part can be available in the long term. A certificate of proposed lawful use / development granted for a garage with MOT testing station within Unit 1 of Shawclough Works. Not suitable A third of the site is at high risk of surface water flooding therefore this area is not considered suitable for a housing development and has been excluded from the area available for development. The remaining part of the site is quite steep and is partly covered by trees. The site is not considered suitable for a housing development. Achievable in medium to long term Extra costs have been identified, especially regarding the flood risk , land contamination survey and the high quality design and materials due to the proximity of listed buildings. The site is in a medium value market area, so the development is considered marginally viable. It can be achievable in the medium to long term.	

16 August 2018 Page 890 of 1050

GENERAL INFORMATION

Site Ref SHLAA16146 Most Recent Source SHLAA 2010 Site Gross Area (ha) 0.18	
Site Name Hollin Farm, Waterfoot	
Greenfield versus Brownfield Greenfield Designations None	
Site Location - Urban Area, Countryside or Green Belt Countryside adjoining the urban area	
Current Land Use Grassland	
Characteristics of the site reducing the development area None	
Area available for development 0.18 Net Development Area (ha) 0.18 Density 30 dwellings per hectare Crown Copyright. Licence no.: 100023294	
Yield calculated 5 Yield proposed by applicant Current planning permission	
AVAILABILITY	
Land ownership single ownership	
Comments Private ownership	
Intentions of landowner developer/landowner willing to deliver residential units in the short term (next 5 years)	
Comments The landowner expressed an interest to develop social housing on this land during a call for sites (2008).	
Legal constraints / ownership issues no legal or ownership constraints known	
Comments	
SUITABILITY	
Topography gradient present but can be mitigated	
Comments	
Vehicular access good access or adjacent to road	
Comments	
Distance to strategic road network greater than 5.5km (approximately 3.5 miles)	
Comments 6.4km to A56/A682 junction	
Access by public transport medium frequency bus service (hourly) or low frequency (less then hourly) bus service within 400m (0.24 miles)	
Comments Adjacent o a bus stop with an hourly service (483)	
Access to primary school access within 1.5km (approximately 1 mile)	

16 August 2018 Page 891 of 1050

Comments 650m to St Anne's Edgeside primary school
Access to secondary school access within 5km (approximately 3 miles)
Comments 1.7km to BRGS
Access to GP surgery access within 3km (1.8 miles)
Comments 2km to Waterfoot Health Centre
Access to a local centre or convenience shop access within 1.5km (approximately 1 mile)
Comments 1.2km to convenience shop on Burnley Road East
Access to a park or play area access within 300m (0.18 miles)
Comments 170m to playing pitch of Burnley Road East
Flood risk flood zone 1 or low surface water flood risk
Comments Burnley Road East is at high risk of surface water flooding
Ecological value not located in or adjacent to a Biological Heritage Site, Local Geodiversity Site or Core Area or Stepping Stone areas
Comments
Recreational value no recreational value
Recreational value comme Footpath along the lane leading to Hollin Farm, but no footpaths going through the site
Heritage assets site does not contain or adjoin a Listed Building and site is not within or adjoins a Conservation Area
Comments Yate Cottages and Higher Hollin are Listed Buildings within the vicinity but there are not adjoining the site. Heritage assessment needed.
Landscape value low landscape impact
Comments Within Industrial Age landscape character type
Land contamination no known issues
Comments
Mineral sterilisation not within a Mineral Safeguarding Area or surface coal area
Comments
Land instability if no known issues and situated in a low risk development area
Comments
Proximity to dangerous structures not within any HSE consultation zones
Comments

16 August 2018 Page 892 of 1050

Bad neighbour site in residential or retail area	
Comments Residential properties and grassland	
Constraints due to utilities no known utilities infrastructure on site	
Comments	
ACHIEVABILITY	
Extra costs of development if some extra costs required	
Comments land engineering works to flatten the site for development.	
Market are medium value market area (£170/sqm)	
Comments	
CONCLUSION	
Availability summary Available now	
Justification The landowner expressed an interest to develop the site for social housing in 2008 (call for sites).	
Suitability summary Suitable now	
The topography of the site is mixed with some steep parts and areas with a gentle slope. Some land engineering works might be required on parts of the saccess can be created off Burnley Road East or off the lane leading to Hollin Farm. The site is situated more than 5.5km / 3.5 miles from a strategic road. It residents will be situated in proximity of a bus stop with an hourly bus service. The local services are within the medium range in tersm of accessibility. No significant constraints have been identified. The site is considered suitable for housing development.	uture
Viability and achievability summary Achievable now	
Justification There are some extra costs associated with the development of this site (i.e. land engineering works) but the site is situated in a medium market area, the it is considered viable. The development can be achieved in the short to medium term.	refore
Conclusion Deliverable in the next 5 years	
Justification The site is available now as the landowners expressed an interest to develop the site during the call for sites 2008. The site is suitable provided that the site be flattened to accommodate 5 dwellings. The development is considered viable and achievable in the shor to medium term.	e can
Delivery (next 5 years) 5 Delivery (6 to 10 years) 0 Delivery (11 to 15 years) 0	

16 August 2018 Page 893 of 1050

GENERAL INFORMATION	
Site Ref SHLAA16147 Most Recent Source SHLAA 2015 Site Gross Area (ha) 0.44	
Site Name Foxhill Drive, Whitewell Bottom	
Greenfield versus Brownfield Greenfield Designations None	
Site Location - Urban Area, Countryside or Green Belt Urban Boundary	
Current Land Use Grassland / open space	
Characteristics of the site reducing the development area Wooded area to the north east corner of the site and steep slopes to the west	
Area available for development 0.22 Net Development Area (ha) 0.22 Density 30 dwellings per hectare Crown Copyright. Licence no.: 100023294	
Yield calculated 7 Yield proposed by applicant Current planning permission	
AVAILABILITY	
Land ownership single ownership	
Comments Public ownership (Rossendale Borough Council)	
Intentions of landowner developer/landowner willing to deliver residential units in the short term (next 5 years)	
Comments Landowners and developers willing to develop the site for affordable housing.	
Legal constraints / ownership issues no legal or ownership constraints known	
Comments Rights associated to the deed but not constraining the development	
SUITABILITY	
Topography gradient present but can be mitigated	
Comments Very steep in parts , flat on others.	
Vehicular access good access or adjacent to road	
Comments Access off Foxhill Drive	
Distance to strategic road network greater than 5.5km (approximately 3.5 miles)	
Comments 6.5km to A56 junction	
Access by public transport high frequency bus service (half hourly or more frequent) within 400m (0.24 miles)	
Comments 190m to bus stop to service no 483 (half hourly)	
Access to primary school access within 1.5km (approximately 1 mile)	

16 August 2018 Page 894 of 1050

Comments 840m to St Anne's Church of England Primary School
Access to secondary school access within 5km (approximately 3 miles)
Comments 1930m to Fearns Community Sports College
Access to GP surgery access within 3km (1.8 miles)
Comments 2230m to nearest GP
Access to a local centre or convenience shop access within 500m (0.31 miles)
Comments 450m to convenience shop on Burnley Road
Access to a park or play area access within 300m (0.18 miles)
Comments 24m adjacent
Flood risk less than 50% in flood zone 2 or affected by medium surface water flood risk
Comments Small part of the site (less than 10%) affected by flood zone 2. The strategic flood risk assessment recommends a flood risk assessment.
Ecological value not located in or adjacent to a Biological Heritage Site, Local Geodiversity Site or Core Area or Stepping Stone areas
Comments
Recreational value presence of Public Rights Of Way or informal use
Recreational value comme public right of way going through the site
Heritage assets site does not contain or adjoin a Listed Building and site is not within or adjoins a Conservation Area
Comments
Landscape value low landscape impact
Comments
Land contamination potential contamination issues or known issues but capable of remediation
Comments Most of the site covered with SPC
Mineral sterilisation not within a Mineral Safeguarding Area or surface coal area
Comments
Land instability if no known issues and situated in a low risk development area
Comments
Proximity to dangerous structures not within any HSE consultation zones
Comments

16 August 2018 Page 895 of 1050

Bad neighbour site in residential or retail area		
Comments Residential area		
Constraints due to utilities no known utilities infrastructure on site		
Comments		
ACHIEVABILITY		
Extra costs of development if some extra costs required		
The steep slopes have been excluded form the net development area, therefore land engineering works is nor required to deliver 7 houses on site. Land contamination survey required. Flood risk assessment.		
Market are medium value market area (£170/sqm)		
Comments		
CONCLUSION		
Availability summary Available now		
Justification The land is in public ownership and is available for housing development.		
Suitability summary Suitable now		
The site is steep in some areas, however these areas have been excluded form the net developable area. There is good vehicular access from Foxhill Drive but the site is situated further than 5.5 km /3.5 miles away from a strategic road. Nonetheless, future residents have good access to public transport and most services are within walking distances except the secondary school and the GP surgery. These local services can be accessed via public transport. A small part of the site is within flood zone 2, however this area is at the bottom of the slope and excluded from the area available for development which is located on the plateau. There is a public right of wat that will need to be maintained on site. Also, there is potential land contamination, therefore a land contamination survey will be required. The site is considered suitable for housing development provided that the potential land contamination constraint is adequately addressed. The site is considered suitable in the short term.		
Viability and achievability summary Achievable now		
Justification The development is viable as although some extra costs are associated with the development (e.g. flood risk assessment and land contamination survey), the site is within a medium value market area and can be achieved in the short term.		
Conclusion Deliverable in the next 5 years		
Justification The site is available now as it is in public ownership. The site is suitable for housing development provided that the potential land contamination is addressed and the public footpath maintained. The development is viable and achievable within the short term.		
Delivery (next 5 years) 7 Delivery (6 to 10 years) 0 Delivery (11 to 15 years) 0		

16 August 2018 Page 896 of 1050

GENERAL INFORMATION

Site Ref SHLAA16148 Most Recent Source SHLAA 2015	Site Gross Area (ha)	0.4
Site Name Land Off Rock Bridge Fold, Whitewell Bottom		Light The state of
Greenfield versus Brownfield Greenfield Designations None	e	
Site Location - Urban Area, Countryside or Green Belt		100 Page 100
Current Land Use Grassland with shrub and trees		Land Street
Characteristics of the site reducing the development area Whitewell Brook and area at high risk ownership excluded	of surface water flooding. Private	
Area available for development 0.16 Net Development Area (ha) 0.16 Density 30 dwel	llings per hectare	Crown Copyright. Licence no.: 100023294
Yield calculated 5 Yield proposed by applicant Current planning permission		
AVAILABILITY		
Land ownership multiple ownership		
Comments Public ownership to the east of the brook, private ownership to the west of the brook	k	
Intentions of landowner developer/landowner willing to deliver residential units in the short terr	m (next 5 years)	
Comments The land in public ownership is available for development. The intentions of the priva	ate landowner are unknown.	
Legal constraints / ownership issues no legal or ownership constraints known		
Comments		
SUITABILITY		
Topography flat site or very gentle slope		
Comments Flat site except for the brook's embankments		
Vehicular access good access or adjacent to road		
Comments Access off Burnley Road east		
Distance to strategic road network greater than 5.5km (approximately 3.5 miles)		
Comments 7.2km to A56/A682 junction		
Access by public transport medium frequency bus service (hourly) or low frequency (less then hour	urly) bus service within 400m (0.24 i	miles)
Comments 90m to bus stop with 1 service (hourly)		
Access to primary school access within 1.5km (approximately 1 mile)		

16 August 2018 Page 897 of 1050

Comments 1500m to St Anne's Edgeside Church of England Primary School
Access to secondary school access within 5km (approximately 3 miles)
Comments 2570m to Fearns Community Sports College
Access to GP surgery access within 3km (1.8 miles)
Comments 2860m to nearest GP
Access to a local centre or convenience shop access within 500m (0.31 miles)
Comments 290m to the corner shop on Burnley road east
Access to a park or play area access within 1.5km (approximately 1 mile)
Comments 650m to nearest play area
Flood risk more than 50% in flood zone 2 or affected by medium surface water flood risk, or more than 10% in flood zone 3 or affected by high surface water flood risk
Part of the site is within a flood zone 3, however this area has been excluded from the area available for development. Parts of the site are within high, medium and low risk of surface water flooding (Whitwell Brook and to the west of the brook).
Ecological value not located in or adjacent to a Biological Heritage Site, Local Geodiversity Site or Core Area or Stepping Stone areas
Comments
Recreational value presence of Public Rights Of Way or informal use
Recreational value comme Potential informal recreation use such as dog walking
Heritage assets site does not contain or adjoin a Listed Building and site is not within or adjoins a Conservation Area
Comments
Landscape value low landscape impact
Comments
Land contamination potential contamination issues or known issues but capable of remediation
Comments Potential land contamination on the whole area
Mineral sterilisation not within a Mineral Safeguarding Area or surface coal area
Comments
Land instability if no known issues and situated in a low risk development area
Comments
Proximity to dangerous structures not within any HSE consultation zones

16 August 2018 Page 898 of 1050

Comments site in residential or retail area Bad neighbour Comments Residential area Constraints due to utilities presence of utilities infrastructure on site that can affect development Comments Presence of waste water infrastructure to the south east of the site

ACHIEVABILITY

Extra costs of development if some extra costs required Comments Flood risk assessment and potential mitigation. Land contamination survey. medium value market area (£170/sqm) Market are Comments

CONCLUSION

Availability summary Available now

Justification The area within public ownership (Rossendale Borough Council) is available now for development.

Suitability summary Suitable now

Justification The site is flat and has a good vehicular access from Burnley Road East. The site is situated far away from a strategic road (more than 5.5 km or 3.5 miles) but there is good access to an hourly bus service. Most local services are within walking distance except the primary school, secondary school and GP surgery. Those services can be accessed by public transport. The site lies within a flood zone 3 mainly covering Whitwell Brook and its embankments. The area available for development excludes the flood zone 3. The north eastern part of the site is at high and medium risk of surface water flooding, thus development should also be avoided in that area. A flood risk assessment is required, primarily along the river corridor. The site is likely to be used informally for recreational purposes. If the development is contained within the area to the south of the brook, then the area to the north of the brook can be retained for recreational purposes (e.g. dog walking). There is potential land contamination on the whole of the land therefore a land contamination survey is required. The site is considered suitable for a residential scheme subject to the flood risk assessment and land contamination survey.

The site is considered suitable for housing in the medium term provided that the constraints such as the flood risk and potential land contamination are adequately addressed.

Viability and achievability summary Achievable now

Justification There are extra costs associated with the development, such as the need for a flood risk assessment and land contamination survey. The site is within a medium market value area, therefore the development is considered viable. The development is achievable in the short term.

Deliverable in the next 5 years Conclusion

Justification The area to the south of the brook is available now for development. The site is suitable provided that the land contamination and flood risk constraints are

16 August 2018 Page 899 of 1050 adequately addressed. The development is considered viable and achievable in the short term.

Delivery (next 5 years) 5 Delivery (6 to 10 years) 0 Delivery (11 to 15 years) 0

16 August 2018 Page 900 of 1050

GENERAL INFORMATION

Site Ref SHLAA16149 Most Recent Source Call for Sites 2011 Site Gross Area (ha) 0.46
Site Name Land East of 6 Hargreaves Fold Lane, Chapel Bridge, Lumb
Greenfield versus Brownfield Greenfield Designations None
Site Location - Urban Area, Countryside or Green Belt Countryside NOT adjoining the urban area
Current Land Use Grassland
Characteristics of the site reducing the development area Well, electricity sub station
Area available for development
Yield calculated 11 Yield proposed by applicant Current planning permission
AVAILABILITY
Land ownership single ownership
Comments Private ownership
Intentions of landowner developer/landowner willing to deliver residential units in the short term (next 5 years)
Comments The landowner is willing to release the site for development (letter dated 23rd June 2011)
Legal constraints / ownership issues no legal or ownership constraints known
Comments
SUITABILITY
Topography flat site or very gentle slope
Comments
Vehicular access access requires improvements
Comments Access via Hargreaves Fold Lane which is a narrow single lane leading to a single track
Distance to strategic road network greater than 5.5km (approximately 3.5 miles)
Comments 8.1km to A56 junction
Access by public transport medium frequency bus service (hourly) or low frequency (less then hourly) bus service within 400m (0.24 miles)
Comments 135m to bus stop (service 483 hourly or half hourly depending on time)
Access to primary school access within 1.5km (approximately 1 mile)

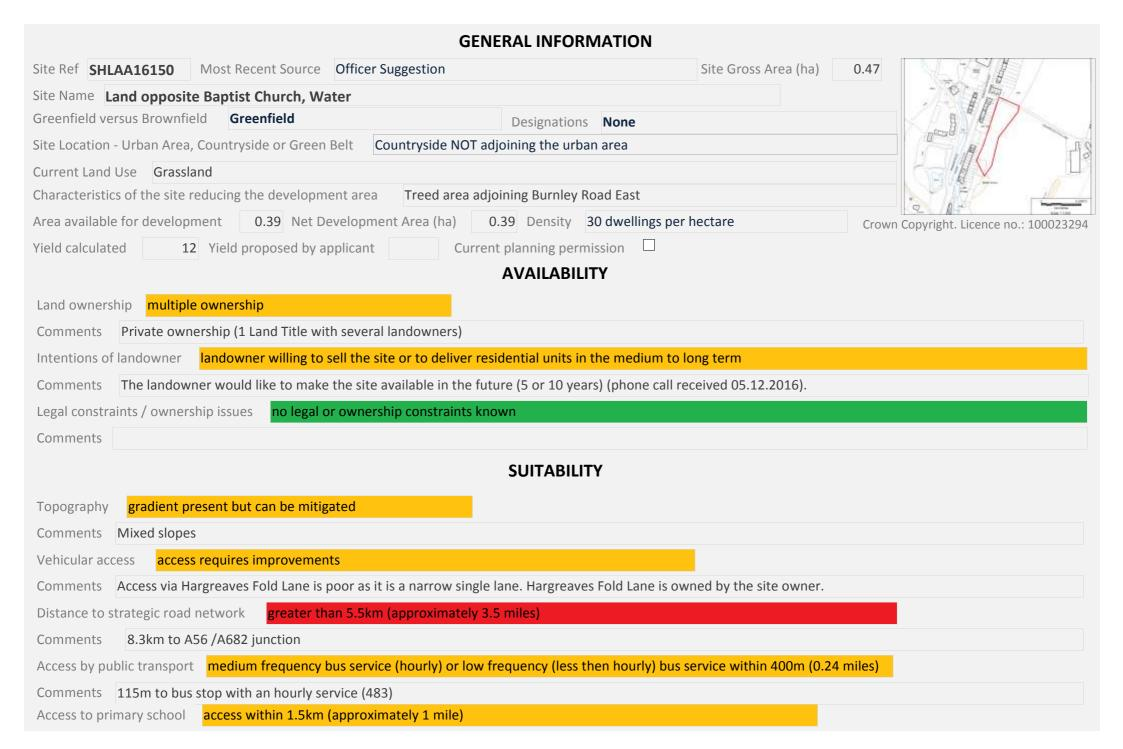
16 August 2018 Page 901 of 1050

Comments 630m to Water Primary School
Access to secondary school access within 5km (approximately 3 miles)
Comments 3.6km to Fearns College
Access to GP surgery no access within 3km (1.8 miles)
Comments 3.8km to Waterfoot Health Centre
Access to a local centre or convenience shop access within 1.5km (approximately 1 mile)
Comments 730m to convenience store on corner of Burnley Road East and Dean Lane
Access to a park or play area access within 1.5km (approximately 1 mile)
Comments 490m to Lumb, Whitewell play area
Flood risk flood zone 1 or low surface water flood risk
Comments Hargreaves Fold Lane leading to the site is at medium risk of surface water flooding
Ecological value not located in or adjacent to a Biological Heritage Site, Local Geodiversity Site or Core Area or Stepping Stone areas
Comments
Recreational value no recreational value
Recreational value comme Footpath along Hargreaves Fold Lane.
Heritage assets site does not contain or adjoin a Listed Building and site is not within or adjoins a Conservation Area
Comments Hargreaves Fold Cottages and Farmhouse LB within 150m
Landscape value low landscape impact
Comments Settled valley landscape character type
Land contamination no known issues
Comments
Mineral sterilisation if entirely within or partly within a Mineral Safeguarding Area or surface coal area
Comments May require further site investigation
Land instability if no known issues and situated in a low risk development area
Comments
Proximity to dangerous structures not within any HSE consultation zones
Comments

16 August 2018 Page 902 of 1050

Bad neighbour	site in residential or retail area
Comments R	esidential properties and fields
Constraints du	no known utilities infrastructure on site
Comments El	lectricity substation present on site, but it is excluded from the net development area
	ACHIEVABILITY
Extra costs of d	levelopment if some extra costs required
Comments Ac	ccess requires improvement.
Market are m	edium value market area (£170/sqm)
Comments	
	CONCLUSION
Availability sun	nmary Available now
Justification T	he site is considered available in the short term as the landowner is willing to release the site for development (call for sites in 2011).
Suitability sum	mary Suitable in medium to long term
а	The vehicular access to the site requires improvements. The site is situated more than 5.5km away from a strategic road network, however there is fair access to in hourly bus service. The local services are not within the minimum distances, therefore the site is relatively isolated from services. The site is not considered uitable now for a residential development due to its isolation from services.
Viability and ac	chievability summary Achievable now
	here are extra costs associated with the development of the site for residential use (e.g. improvement of the access), however since the site is situated in nedium value market area, the site is considered viable.
Conclusion D	evelopable in the medium to long term (within 6 to 10 years, or after 10 years)
	he site is available now and the development is considered viable. However, due to its isolated location in respect to local services, the site is not considered uitable for a residential development.
Delivery (next !	5 years) 0 Delivery (6 to 10 years) 11 Delivery (11 to 15 years) 0

16 August 2018 Page 903 of 1050



16 August 2018 Page 904 of 1050

Comments 600m to Waterfoot Primary School
Access to secondary school access within 5km (approximately 3 miles)
Comments 3740 to Fearns Community Sports College
Access to GP surgery no access within 3km (1.8 miles)
Comments 3950m to nearest GP
Access to a local centre or convenience shop access within 1.5km (approximately 1 mile)
Comments 1420m to convenience shop on Burnley Road East
Access to a park or play area access within 1.5km (approximately 1 mile)
Comments 471m to nearest play area
Flood risk flood zone 1 or low surface water flood risk
Comments Hargreaves Fold Lane is at medium and low risk of surface water flooding
Ecological value not located in or adjacent to a Biological Heritage Site, Local Geodiversity Site or Core Area or Stepping Stone areas
Comments
Recreational value no recreational value
Recreational value comme Public right of way on Hargreaves Fold Lane but not within the site
Heritage assets site does not contain or adjoin a Listed Building and site is not within or adjoins a Conservation Area
Comments Hargreaves Fold Farm and Hargreaves Fold Cottages are Listed Building Grade II situated at the end of Hargreaves Fold Lane. St Michael's church is situated on the other side of Burnley Road East further south
Landscape value low landscape impact
Comments
Land contamination no known issues
Comments
Mineral sterilisation if entirely within or partly within a Mineral Safeguarding Area or surface coal area
Comments May require further site investigation
Land instability if no known issues and situated in a low risk development area
Comments
Proximity to dangerous structures not within any HSE consultation zones

16 August 2018 Page 905 of 1050

Comments	
Bad neighbo	site in residential or retail area
Comments	Residential properties and fields
Constraints	due to utilities no known utilities infrastructure on site
Comments	
	ACHIEVABILITY
Extra costs o	f development if some extra costs required
	The access requires improvements as it is currently a narrow single lane. Land engineering works required to flatten the site. Heritage assessment to understand impact on the settings of Listed Buildings.
Market are	medium value market area (£170/sqm)
Comments	
	CONCLUSION
Availability s	ummary Available in medium to long term
Justification	The landowner expressed an interest to develop the site in the future. The site is not currently available but can be available in 5 to 10 years time.
Suitability su	mmary Suitable in medium to long term
Justification	The site is on a hill side and is undulating. Land engineering work is likely to be required prior to development. The site is situated more than 5.5km /3.5 miles away from a strategic road. It has good access to an hourly bus service. The primary school and play area are within walking distances, however other services such as the secondary school, the GP surgery and the convenience are situated further away and can be accessed by public transport. Future residents are likely to rely on the use of the private car to commute and access local services. The site does not adjoin any Listed Buildings, however there are Listed Buildings present in the vicinity at the end of Hargreaves Fold Lane and on the other side of Burnley Road East. The site is considered suitable for housing development in the medium term, once the constraints such as the topography and access are adequately addressed.
Viability and	achievability summary Achievable in medium to long term
Justification	There are extra costs associated with the development of the site (e.g. land engineering works, access improvements, heritage assessment), but since the site is within a medium value market area, it is considered viable. No developer has expressed an interest in developing the land, therefore the development is considered achievable in the medium to long term.
Conclusion	Developable in the medium to long term (within 6 to 10 years, or after 10 years)
Justification	The site is not available now, but can become available in the medium term. The site is considered suitable in the medium term once some of the constraints identified such as access and topography are adequately addressed. The development is viable and achievable in the short term, as it is situated within the medium market area. Overall, the site is developable in the medium to long term.

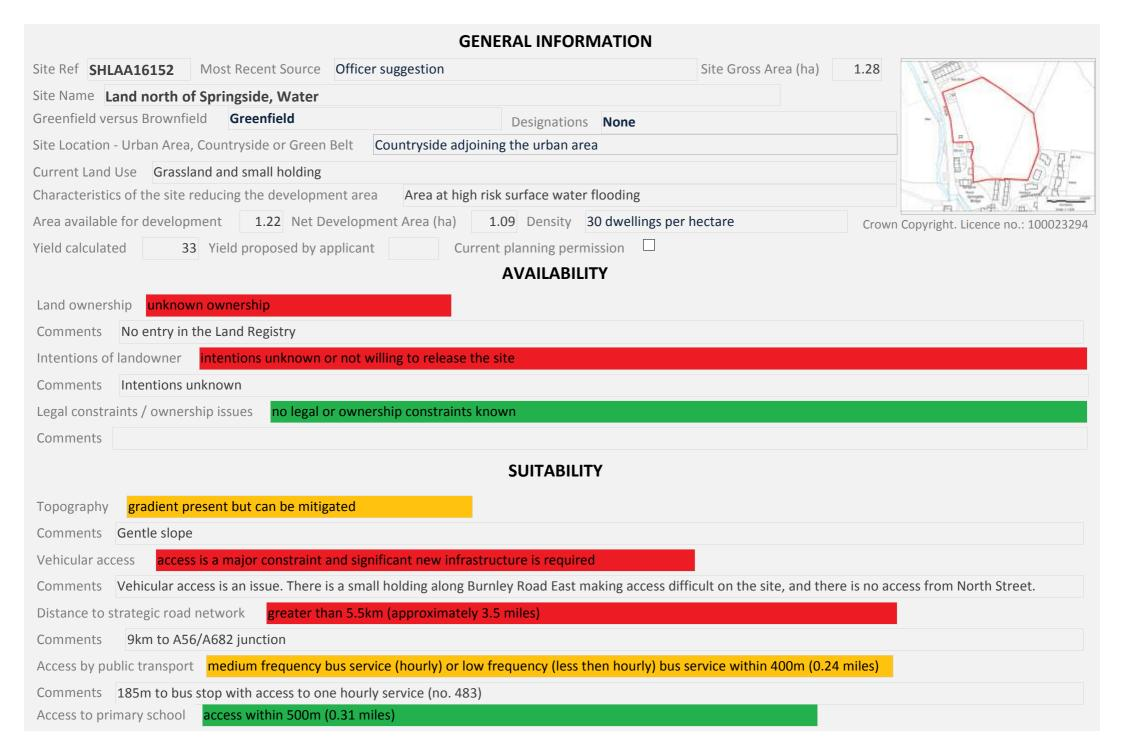
16 August 2018 Page 906 of 1050

Delivery (next 5 years) 0 Delivery (6 to 10 years) 12

12 Delivery (11 to 15 years)

0

16 August 2018 Page 907 of 1050



16 August 2018 Page 908 of 1050

Comments 300m to Waterfoot Primary School
Access to secondary school access within 5km (approximately 3 miles)
Comments 4600m to Fearns Community Sports College
Access to GP surgery no access within 3km (1.8 miles)
Comments 4830m to nearest GP
Access to a local centre or convenience shop access within 500m (0.31 miles)
Comments 200m to Water village local store
Access to a park or play area access within 300m (0.18 miles)
Comments 150m to nearest play area
Flood risk less than 50% in flood zone 2 or affected by medium surface water flood risk
Comments Part of the site is at high, medium and low risk of surface water flooding, however the high risk area has been excluded from the net development area.
Ecological value not located in or adjacent to a Biological Heritage Site, Local Geodiversity Site or Core Area or Stepping Stone areas
Comments
Recreational value presence of Public Rights Of Way or informal use
Recreational value comme Informal footpath but no public rights of way within the site.
Heritage assets site contains or adjoins a Listed Building
Comments No 1135 to 1141 Burnley Road East are listed buildings grade II
Landscape value low landscape impact
Comments
Land contamination no known issues
Comments
Mineral sterilisation if entirely within or partly within a Mineral Safeguarding Area or surface coal area
Comments May require further site investigation
Land instability if no known issues and situated in a low risk development area
Comments
Proximity to dangerous structures not within any HSE consultation zones
Comments

16 August 2018 Page 909 of 1050

Bad neighbour site in residential or retail area
Comments Residential properties and grassland
Constraints due to utilities no known utilities infrastructure on site
Comments
ACHIEVABILITY
Extra costs of development if some extra costs required
Comments Vehicular access. Heritage impact assessment.
Market are medium value market area (£170/sqm)
Comments
CONCLUSION
Availability summary Not available
Justification The landownership was not identified as there is no entry within the Land Registry. It is therefore not possible to assess the availability of the site for development. As default, the site is considered unavailable.
Suitability summary Suitable in medium to long term
The site has a gentle slope. It adjoins Burnley Road East, however a small holding on the site makes the access difficult from Burnley Road East. No vehicular access possible from Dean Fold or Shepherds Green. The site is situated 9km / 5.5miles away from a strategic road. Residents will have access to an hourly bus service within 400m. Most local services are within walking distances except the secondary school and GP surgery that can be accessed by public transport. However, future residents are likely to rely on private transport due to low frequency of the bus service. A small part of the site (less than 10%) is at high risk of surface water flooding, but the area has been excluded from the net developable area. The site is informally used for walking however the footpath which is not a public right of way can be diverted to the north of the site. The site adjoins Listed Buildings and therefore an heritage impact assessment is needed so that the development does not affect the setting of those properties. The site is considered to be suitable for housing development provided that some of the constraints identified are adequately addressed (e.g. vehicular access and heritage assessment). The site can become suitable in the long term.
Viability and achievability summary Achievable in medium to long term
Justification There are extra costs associated with the development of the site but the site is situated in a medium market value area, therefore the development is considered viable. There is no developer interest in the land therefore, the site is not achievable now but can be achieved in the medium to long term.
Conclusion Not developable or not to be included in the SHLAA
Justification The site is not registered with the Land Registry, therefore the landownership is unknown. The site is considered unavailable for development.
Delivery (next 5 years) 0 Delivery (6 to 10 years) 0 Delivery (11 to 15 years) 0

16 August 2018 Page 910 of 1050

GENERAL INFORMATION

Site Ref SHLAA16153 Most Recent Source Call for Sites 2016 (CFDS25) Site G	ross Area (ha) 0.14	Therefore subseque
Site Name Land at East Bank, off Burnley Road East, Waterfoot		D prince (I)
Greenfield versus Brownfield Greenfield Designations None	***	^** A
Site Location - Urban Area, Countryside or Green Belt Countryside NOT adjoining the urban area		
Current Land Use Grassland	1	Thurs o
Characteristics of the site reducing the development area none		Las Cartes
Area available for development 0.14 Net Development Area (ha) 0.14 Density 30 dwellings per hectare	Crown Co	pyright. Licence no.: 100023294
Yield calculated 4 Yield proposed by applicant 10 Current planning permission		
AVAILABILITY		
Land ownership single ownership		
Comments private ownership		
Intentions of landowner developer/landowner willing to deliver residential units in the short term (next 5 years)		
Comments The landowner (via an agent) expressed an interest to develop the site for housing and stated that the	site is available now (CFDS25)	
Legal constraints / ownership issues no legal or ownership constraints known		
Comments		
SUITABILITY		
Topography flat site or very gentle slope		
Comments There is a gentle slope on site		
Vehicular access good access or adjacent to road		
Comments Good access off Burnley Road East		
Distance to strategic road network greater than 5.5km (approximately 3.5 miles)		
Comments 9.1km to junction A56/A682		
Access by public transport medium frequency bus service (hourly) or low frequency (less then hourly) bus service v	rithin 400m (0.24 miles)	
Comments 215m to bus stop on Burnley Road east with an hourly bus service (483)		
Access to primary school access within 500m (0.31 miles)		

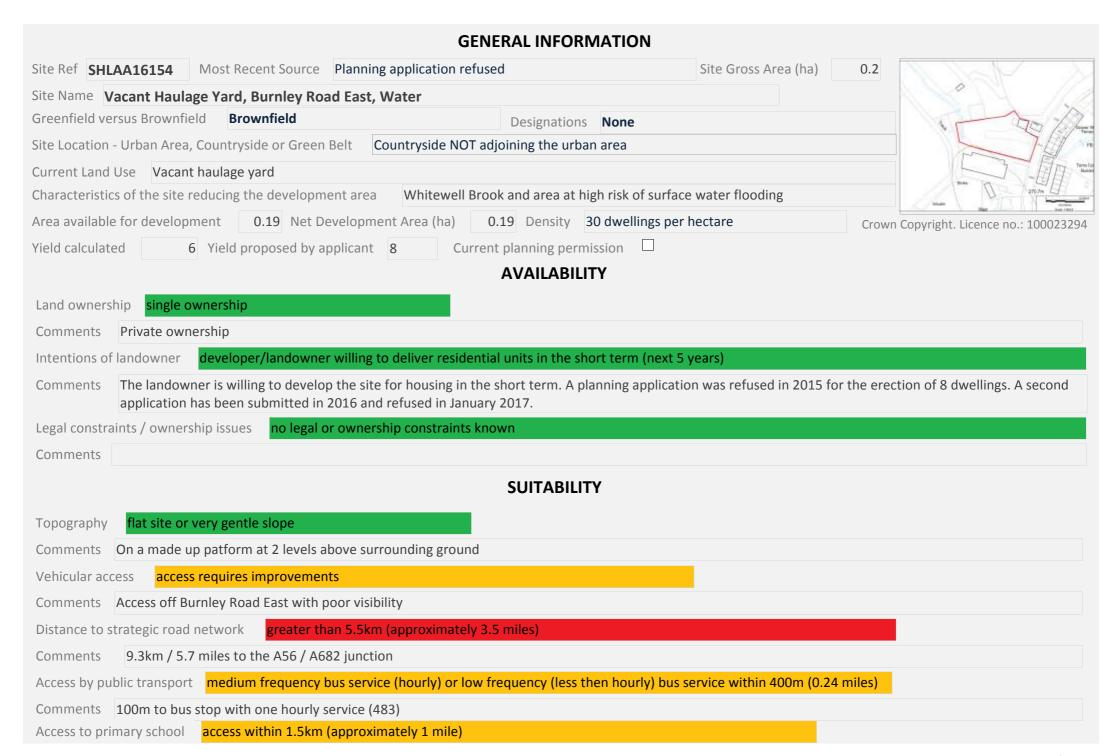
16 August 2018 Page 911 of 1050

Comments 420m to Waterfoot Primary School
Access to secondary school access within 5km (approximately 3 miles)
Comments 4750m to Fearns Community Sports College
Access to GP surgery no access within 3km (1.8 miles)
Comments 4880m to nearest GP
Access to a local centre or convenience shop access within 500m (0.31 miles)
Comments 300m to local convenience shop on Burnley Road East
Access to a park or play area access within 300m (0.18 miles)
Comments 267m to nearest play area
Flood risk flood zone 1 or low surface water flood risk
Comments The site is not at risk of river or surface water flooding.
Ecological value not located in or adjacent to a Biological Heritage Site, Local Geodiversity Site or Core Area or Stepping Stone areas
Comments
Recreational value no recreational value
Recreational value comme
Heritage assets site does not contain or adjoin a Listed Building and site is not within or adjoins a Conservation Area
Comments Listed buildings no 1135 to 1141 are situated on Burnley road East but 125m further south. They do not adjoin the site.
Landscape value low landscape impact
Comments
Land contamination no known issues
Comments
Mineral sterilisation if entirely within or partly within a Mineral Safeguarding Area or surface coal area
Comments May require further site investigation
Land instability if no known issues and situated in a low risk development area
Comments
Proximity to dangerous structures not within any HSE consultation zones
Comments

16 August 2018 Page 912 of 1050

Bad neighbo	ur site in residential or retail area
Comments	Residential properties and grassland
Constraints	due to utilities no known utilities infrastructure on site
Comments	
	ACHIEVABILITY
Extra costs of	development no extra costs to what is normally required (e.g. planning conditions, affordable housing, planning obligations)
Comments	No extra costs foreseen for the development of the site
Market are	medium value market area (£170/sqm)
Comments	
	CONCLUSION
Availability su	ummary Available now
Justification	The landowner (via an agent) has expressed an interest to develop the site for housing and stated that the site is immediately available.
Suitability su	mmary Suitable now
Justification	The site is relatively flat and has good access from Burnley Road East. It is located further than 5.5km / 3.5 miles from strategic road. Future residents will have access to an hourly bus service and therefore are likely to use private transport to commute to work. Most local services are available within walking distances apart from the primary school and the GP surgery. Those services are accessible by public transport. Some listed buildings are located in the vicinity of the site (125m further down Burnley Road East), however the development of the site is unlikely to affect the setting of the listed buildings as there are separated by a row of terraced houses on East bank. No further constraints have been identified on the site, therefore the site is considered suitable for housing development.
Viability and	achievability summary Achievable now
Justification	No extra costs are foreseen for the development of the site and the site is situated in a medium market value area. The development is considered viable. The agent stated in the call for sites form that the land is owned by the developer. The site likely to be achievable in the short term.
Conclusion	Deliverable in the next 5 years
Justification	The landowner / developer stated that the site is immediately available for development. No significant physical constraints have been identified therefore the site is considered suitable for housing development. The development is viable as no extra costs are foreseen and the site is situated in medium market value area. The site is owned by the developer (as stated on the call for sites form) therefore the site is likely to be achievable in the short term.
Delivery (nex	t 5 years) 10 Delivery (6 to 10 years) 0 Delivery (11 to 15 years) 0

16 August 2018 Page 913 of 1050



16 August 2018 Page 914 of 1050

Comments 620m to Waterfoot Primary School
Access to secondary school access within 5km (approximately 3 miles)
Comments 4920m to Fearns Community Sports College
Access to GP surgery no access within 3km (1.8 miles)
Comments 5080m to nearest GP
Access to a local centre or convenience shop access within 1.5km (approximately 1 mile)
Comments 630m to local shop on Burnley Road East
Access to a park or play area access within 1.5km (approximately 1 mile)
Comments 467m to nearest play area
Flood risk more than 50% in flood zone 2 or affected by medium surface water flood risk, or more than 10% in flood zone 3 or affected by high surface water flood risk
Comments Whitewell Brook cross the sites in its western part. About 5% of the site is within a high, medium and low risk area of surface water flooding.
Ecological value not located in or adjacent to a Biological Heritage Site, Local Geodiversity Site or Core Area or Stepping Stone areas
Comments
Recreational value no recreational value
Recreational value comme
Heritage assets site does not contain or adjoin a Listed Building and site is not within or adjoins a Conservation Area
Comments Listed buildings no. 1135 to 1141 on Burnley Road East situated 250m away from the site and thus not adjoining the site.
Landscape value low landscape impact
Comments
Land contamination potential contamination issues or known issues but capable of remediation
Comments Potential contamination issues on most of the site
Mineral sterilisation if entirely within or partly within a Mineral Safeguarding Area or surface coal area
Comments May require further site investigation
Land instability if no known issues and situated in a low risk development area
Comments
Proximity to dangerous structures not within any HSE consultation zones

16 August 2018 Page 915 of 1050

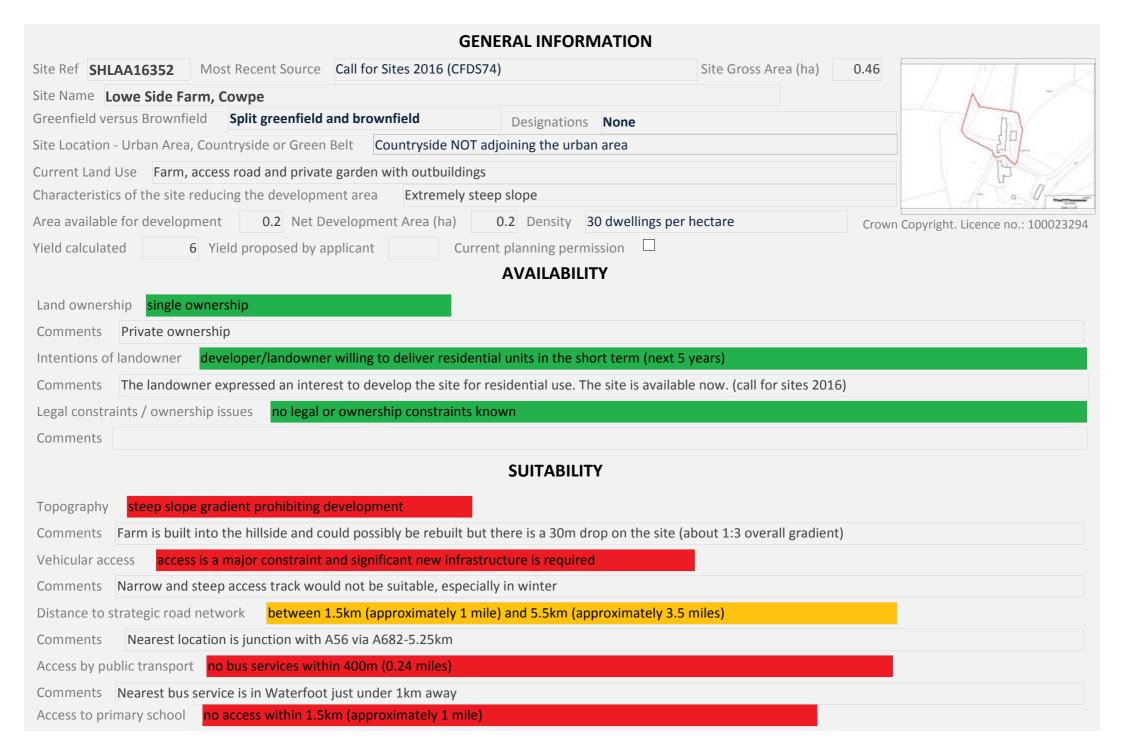
Comments	
Bad neighbo	ur site in mixed-use area (employment and residential area)
Comments	Storage building to the south, residential properties to the east and grassland to the north and south
Constraints	due to utilities no known utilities infrastructure on site
Comments	
	ACHIEVABILITY
Extra costs of	development if some extra costs required
Comments	Flood risk assessment and land contamination report recommended.
Market are	medium value market area (£170/sqm)
Comments	
	CONCLUSION
Availability su	ummary Available now
Justification	Planning application refused for 8 dwellings (2016/0314) in January 2017. Previous planning application for 8 semi-detached dwellings refused in 2015 (2015/0363). The landowner and applicant is willing to develop the site for housing as shown by the planning history.
Suitability sur	mmary Suitable in medium to long term
Justification	The site is relatively flat and has a good vehicular access from Burnley Road East. It is situated far away from a strategic road network (5.7 miles) and has limited access to a bus service (hourly service). The primary school, local store and local play area are available within walking distances, however other services such as the secondary school and GP surgery are situated further away and can only be accessed by bus or private transport. The GP surgery in particular is situated more than 3 miles away. The site has relatively poor access to local services. About 5% of the site is affected by high risk of surface water flooding, however this part of the site has been excluded from the net developable area. A flood risk assessment is recommended prior to development. Some Listed buildings are situated within the vicinity of the site (250m down Burnley Road East) and it is unlikely that development on the site will affect their settings. There is potential land contamination on a large part of the site, therefore a land contamination report is required prior to development with mitigation if contamination is found. There is a storage building to the south of the site, it is considered that the amenity of future residents is unlikely to be affected by this use. The site is considered suitable in the long term provided that access to local services is improved, the flood risk assessment and land contamination report are carried out and any potential issues are adequately mitigated. The preliminary risk assessment regarding land contamination submitted by the applicant suggest that land contamination is present and further investigations should be carried out.
Viability and	achievability summary Achievable now
Justification	There are extra costs associated with the development and the site is situated in a medium market value area. The development is considered viable. The landowner is keen on developing the site, due to the size of the site it is likely that the delivery will be carried out by small housebuilders in the short term.
Conclusion	Developable in the medium to long term (within 6 to 10 years, or after 10 years)

16 August 2018 Page 916 of 1050

Justification	The site is available now and the landowner is actively seeking planning permission for 8 dwellings. There are land contamination and flood risk issues on the site
	and these need to be addressed prior to development. The site is also quite isolated from services. The site is thus not considered suitable now. The
	development is considered viable as it is within a medium market value area and is expected to be achieved in the short term. However, overall, the site is
	considered developable in the long term.

Delivery (next 5 years) 0 Delivery (6 to 10 years) 0 Delivery (11 to 15 years) 8

16 August 2018 Page 917 of 1050



16 August 2018 Page 918 of 1050

Comments 1.7km to Waterfoot Primary
Access to secondary school access within 1.5km (approximately 1 mile)
Comments 1.3km to BRGS (selective) and 2.3km to Fearns (non-selective)
Access to GP surgery access within 1km (0.6 miles)
Comments 800m to Waterfoot Health Centre
Access to a local centre or convenience shop access within 1.5km (approximately 1 mile)
Comments Independent shops in Waterfoot less than 1km
Access to a park or play area access within 1.5km (approximately 1 mile)
Comments Play area within Waterfoot
Flood risk flood zone 1 or low surface water flood risk
Comments Very small area of surface water risk
Ecological value not located in or adjacent to a Biological Heritage Site, Local Geodiversity Site or Core Area or Stepping Stone areas
Comments
Recreational value presence of Public Rights Of Way or informal use
Recreational value comme Public footpaths pass through the site
Heritage assets site does not contain or adjoin a Listed Building and site is not within or adjoins a Conservation Area
Comments
Landscape value high landscape impact
Comments Moorland Fringe in an isolated rural area
Land contamination no known issues
Comments
Mineral sterilisation if entirely within or partly within a Mineral Safeguarding Area or surface coal area
Comments May require further site investigation
Land instability if no known issues and situated in a low risk development area
Comments
Proximity to dangerous structures not within any HSE consultation zones
Comments

16 August 2018 Page 919 of 1050

Bad neighbour site in residential or retail area
Comments Site in middle of open countryside
Constraints due to utilities no known utilities infrastructure on site
Comments
ACHIEVABILITY
Extra costs of development no extra costs to what is normally required (e.g. planning conditions, affordable housing, planning obligations)
Comments
Market are medium value market area (£170/sqm)
Comments Not within specifically but very close to
CONCLUSION
Availability summary Available now
Justification New dwelling refused (2011/0518) but rear extension approved in 2012 (2012/0228) Landowner indicates immediate availability within submission to Call for Sites
Suitability summary Not suitable
Justification The site is located in the open countryside on a steep hillside above Waterfoot accessed by a narrow track. Access to services is limited.
Viability and achievability summary Achievable in medium to long term
Justification The site is likely to have good viability because of the views and location. The costs of developing the site are however likely to be relatively high because of the remoteness and the nature of the site
Conclusion Not developable or not to be included in the SHLAA
Justification The site is not considered suitable for inclusion in the SHLAA because of it's remoteness; poor access by non car modes and it's location in sensitive landscape
Delivery (next 5 years) 0 Delivery (6 to 10 years) 0 Delivery (11 to 15 years) 0

16 August 2018 Page 920 of 1050

GENERAL INFORMATION

Site Ref SHLAA16377 Most Recent Source Officer Suggestion	Site Gross Area (ha)	2.11
Site Name Land south of Isle of Man Mill, Water		
Greenfield versus Brownfield Greenfield Designations None		1000
Site Location - Urban Area, Countryside or Green Belt Countryside adjoining the urban area		13- 10 mg/s
Current Land Use Grassland		7 18 60
Characteristics of the site reducing the development area none		
Area available for development 2.11 Net Development Area (ha) 1.58 Density 30 dwellings p	oer hectare	Crown Copyright. Licence no.: 100023294
Yield calculated 47 Yield proposed by applicant Current planning permission		
AVAILABILITY		
Land ownership single ownership		
Comments Private ownership		
Intentions of landowner intentions unknown or not willing to release the site		
Comments		
Legal constraints / ownership issues no legal or ownership constraints known		
Comments		
SUITABILITY		
Topography gradient present but can be mitigated		
Comments Relatively steep but developable		
Vehicular access access requires improvements		
Comments Current access is paved but is single track and not designed for this volume of traffic		
Distance to strategic road network greater than 5.5km (approximately 3.5 miles)		
Comments 8.2km to A56 junction at Rawtenstall		
Access by public transport medium frequency bus service (hourly) or low frequency (less then hourly) but	us service within 400m (0.2	4 miles)
Comments Approx. 250m to nearest bus route-hourly service to Burnley		
Access to primary school access within 500m (0.31 miles)		

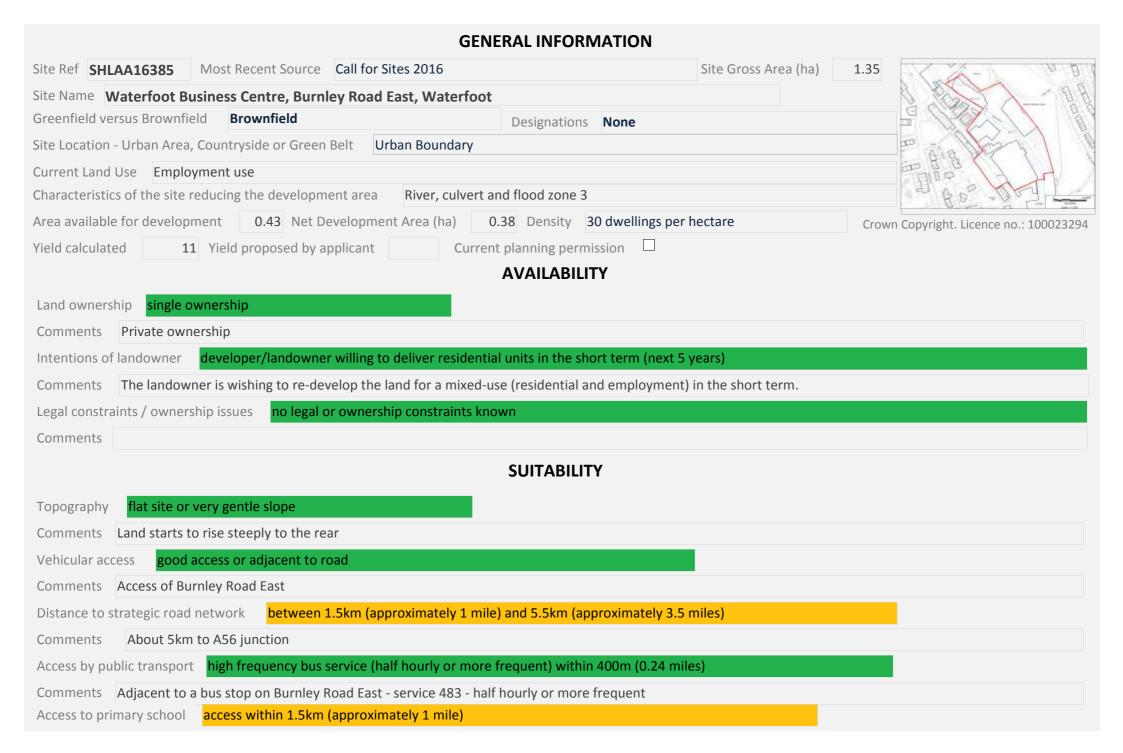
16 August 2018 Page 921 of 1050

Comments 416m to Water Primary School
Access to secondary school access within 5km (approximately 3 miles)
Comments 3545m to Fearns
Access to GP surgery no access within 3km (1.8 miles)
Comments 3325m to nearest GP
Access to a local centre or convenience shop access within 1.5km (approximately 1 mile)
Comments 750m approx. walking; 950m by Car to Water Village Shop
Access to a park or play area access within 300m (0.18 miles)
Comments Adjacent Adjacent
Flood risk flood zone 1 or low surface water flood risk
Comments Surface Water Flood Risk down the lane but none within the site
Ecological value not located in or adjacent to a Biological Heritage Site, Local Geodiversity Site or Core Area or Stepping Stone areas
Comments None affect the site
Recreational value presence of Public Rights Of Way or informal use
Recreational value comme Peers Clough Road is also a Public Right of Way that borders the site
Heritage assets site does not contain or adjoin a Listed Building and site is not within or adjoins a Conservation Area
Comments
Landscape value low landscape impact
Comments Settled Valleys
Land contamination potential contamination issues or known issues but capable of remediation
Comments SPC Border North East
Mineral sterilisation if entirely within or partly within a Mineral Safeguarding Area or surface coal area
Comments May require further site investigation
Land instability if no known issues and situated in a low risk development area
Comments
Proximity to dangerous structures not within any HSE consultation zones
Comments

16 August 2018 Page 922 of 1050

Bad neighbour site in mixed-use area (employment and residential area)		
Comments Mix of industrial; residential		
Constraints due to utilities no known utilities infrastructure on site		
Comments		
ACHIEVABILITY		
Extra costs of development if some extra costs required		
Comments Relatively simple greenfield site though gradient, access and landscaping will all require consideration		
Market are medium value market area (£170/sqm)		
Comments Quite a high value rural area		
CONCLUSION		
Availability summary Available in medium to long term		
Justification Availability of the site is unknown		
Suitability summary Suitable in medium to long term		
The site is considered as suitable but there would be a number of mitigation issues to address. Landscaping would be essential as the scheme would alter the primarily linear character of the area. The existing single track access is unlikely to be acceptable in it's current form and is relatively steep.		
Viability and achievability summary Achievable in medium to long term		
Justification It may be possible to deliver the site in a faster timetable than this but this takes into account any necessary work required		
Conclusion Developable in the medium to long term (within 6 to 10 years, or after 10 years)		
Justification The site is physically capable of development but some additional work may be required and the intentions of the landowner are unclear. Delivery of this number of units may not be feasible with the existing road access.		
Delivery (next 5 years) 0 Delivery (6 to 10 years) 20 Delivery (11 to 15 years) 27		

16 August 2018 Page 923 of 1050



16 August 2018 Page 924 of 1050

Comments 900m to Waterfoot Primary School	
Access to secondary school access within 1.5km (approximately 1 mile)	
Comments 650m to BRGS	
Access to GP surgery access within 1km (0.6 miles)	
Comments 1km to Waterfoot Health Centre	
Access to a local centre or convenience shop access within 500m (0.31 miles)	
Comments 200m to convenience store on Burnley Road East	
Access to a park or play area access within 1.5km (approximately 1 mile)	
Comments 320m to Edgeside Park	
Flood risk more than 50% in flood zone 2 or affected by medium surface water flood risk, or more than 10% in flood zone 3 or affected by high surface water flood	d risk
More than 50% of the site is within flood zone 3 and flood zone 2. Most of the site is at risk of surface water flooding (1 in a 1000 years event). Only the north of the site (along Tom lane) is not within flood zone 3 and 2.	e mill to
Ecological value not located in or adjacent to a Biological Heritage Site, Local Geodiversity Site or Core Area or Stepping Stone areas	
Comments No formal designation but established woodland planting	
Recreational value no recreational value	
Recreational value comme	
Heritage assets site does not contain or adjoin a Listed Building and site is not within or adjoins a Conservation Area	
Comments Old mill contributing to the character of the surrounding area. Conservation Officer suggested conservation of the buildings.	
Landscape value low landscape impact	
Comments Settled Valley	
Land contamination potential contamination issues or known issues but capable of remediation	
Comments	
Mineral sterilisation not within a Mineral Safeguarding Area or surface coal area	
Comments	
Land instability if no known issues and situated in a low risk development area	
Comments	
Proximity to dangerous structures not within any HSE consultation zones	

16 August 2018 Page 925 of 1050

Comments
Bad neighbour site in mixed-use area (employment and residential area)
Comments Residential to the north and west, active employment use to the north and underused Globe Mill to the south, woodland to the east
Constraints due to utilities presence of utilities infrastructure on site that can affect development
Comments Culvert on site and presence of sewers
ACHIEVABILITY
Extra costs of development if some extra costs required
Comments Flood risk mitigation. Potential land contamination
Market are medium value market area (£170/sqm)
Comments
CONCLUSION
Availability summary Available now
Justification The site is available now for housing and employment re-development. The employment element would need to be taken into account within any potential allocation, reducing the area available.
Suitability summary Not suitable
Justification The area of site proposed for residential use is partly within flood zone 3 and entirely within flood zone 2 and at risk of surface water flooding. The area is not considered suitable for a residential development due to the high risk of flooding.
Viability and achievability summary Achievable in medium to long term
Justification The site is considered to be viable and achievable in the medium to the long term.
Conclusion Not developable or not to be included in the SHLAA
Justification The site is not considered developable for residential use due to the high risk of flooding.
Delivery (next 5 years) 0 Delivery (6 to 10 years) 0 Delivery (11 to 15 years) 0

16 August 2018 Page 926 of 1050

GENERAL INFORMATION

Site Ref SHLAA16386 Most Recent Source Call for Sites 2016 Site	e Gross Area (ha)	0.31
Site Name Globe Mill, Burnley Road East, Waterfoot		F In F
Greenfield versus Brownfield Brownfield Designations None		
Site Location - Urban Area, Countryside or Green Belt Urban Boundary		0188
Current Land Use Employment use, part of the mill has been demolished		
Characteristics of the site reducing the development area		
Area available for development		Crown Copyright. Licence no.: 100023294
Yield calculated Yield proposed by applicant Current planning permission		
AVAILABILITY		
Land ownership single ownership		
Comments Private ownership		
Intentions of landowner intentions unknown or not willing to release the site		
Comments The landowner expressed an interest to retain the site for employment during the call for sites 2016	6 (CFDS46)	
Legal constraints / ownership issues no legal or ownership constraints known		
Comments		
SUITABILITY		
Topography flat site or very gentle slope		
Comments		
Vehicular access good access or adjacent to road		
Comments Access off Burnley Road East		
Distance to strategic road network between 1.5km (approximately 1 mile) and 5.5km (approximately 3.5 miles	:)	
Comments About 5km to A56 junction		
Access by public transport high frequency bus service (half hourly or more frequent) within 400m (0.24 miles)		
Comments Adjacent to a bus stop on Burnley Road East - service 483 - half hourly or more frequent		
Access to primary school access within 1.5km (approximately 1 mile)		

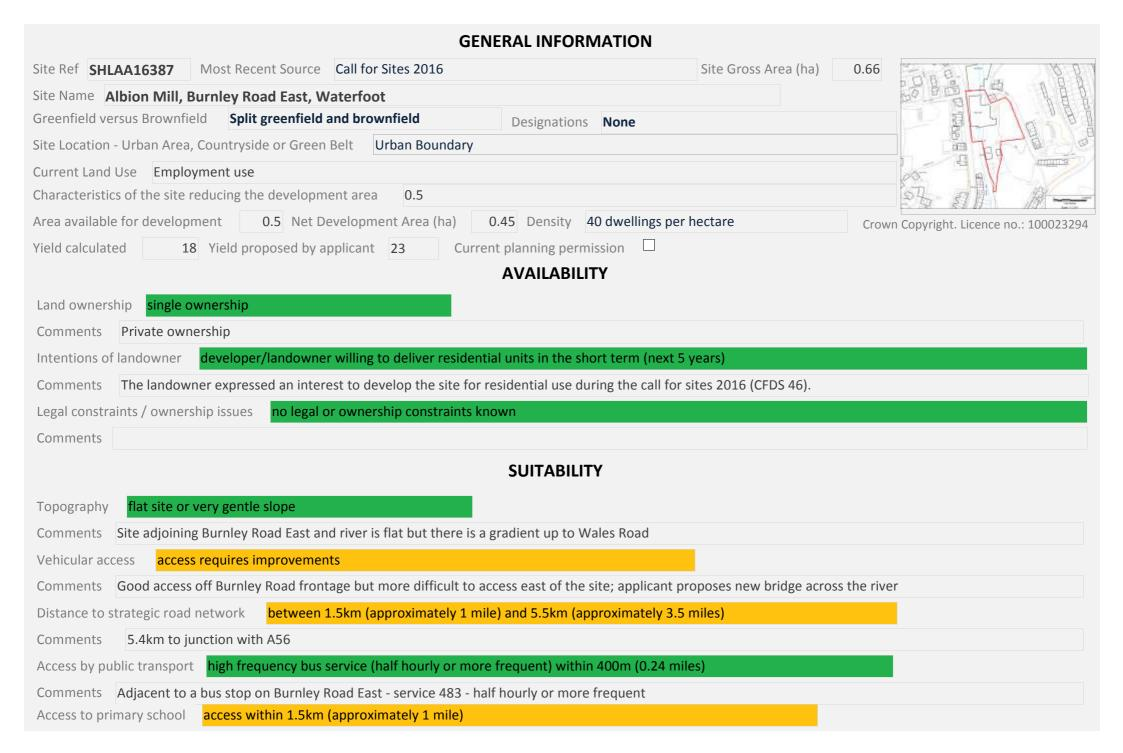
16 August 2018 Page 927 of 1050

Comments Approximately 850m to Waterfoot Primary School
Access to secondary school access within 1.5km (approximately 1 mile)
Comments Approximately 600m to Bacup and Rawtenstall Grammar School
Access to GP surgery access within 1km (0.6 miles)
Comments 1km to Waterfoot Health Centre
Access to a local centre or convenience shop access within 500m (0.31 miles)
Comments 200m to convenience store on Burnley Road East
Access to a park or play area access within 300m (0.18 miles)
Comments 300m to Edgeside Park
Flood risk more than 50% in flood zone 2 or affected by medium surface water flood risk, or more than 10% in flood zone 3 or affected by high surface water flood risk
Comments Approximately a third of the site is located in flood zone 3 and the entirety of the site is within flood zone 2. The mill is built over a culvert.
Ecological value not located in or adjacent to a Biological Heritage Site, Local Geodiversity Site or Core Area or Stepping Stone areas
Comments
Recreational value no recreational value
Recreational value comme
Heritage assets site does not contain or adjoin a Listed Building and site is not within or adjoins a Conservation Area
Comments
Landscape value low landscape impact
Comments Within Industrial Age landscape character type
Land contamination potential contamination issues or known issues but capable of remediation
Comments
Mineral sterilisation not within a Mineral Safeguarding Area or surface coal area
Comments
Land instability if no known issues and situated in a low risk development area
Comments
Proximity to dangerous structures not within any HSE consultation zones
Comments

16 August 2018 Page 928 of 1050

Bad neighbour site in mixed-use area (employment and residential area)
Comments Residential properties to west, employment use to the north and south, woodland to the east
Constraints due to utilities no known utilities infrastructure on site
Comments
ACHIEVABILITY
Extra costs of development if significant extra costs required
Comments Flood risk mitigation
Market are medium value market area (£170/sqm)
Comments
CONCLUSION
Availability summary Not available
Justification The site is not available for residential use as the landowner has expressed an interest to retain the site for employment use during the call for sites 2016.
Suitability summary Not suitable
About a third of the site is within flood zone 3 and the entirety of the site is in flood zone 2, therefore the site is not suitable for a housing development due to the high risk of flooding.
Viability and achievability summary Not achievable
A residential development would be marginally viable as the risk of flooding is high and would require expensive flood risk mitigation. The landowner wishes to keep the site within employment use, therefore the site will not deliver new houses.
Conclusion Not developable or not to be included in the SHLAA
Justification The site is not available for residential use as the landowner has expressed an interest to retain the site for employment use during the call for sites 2016.
Delivery (next 5 years) 0 Delivery (6 to 10 years) 0 Delivery (11 to 15 years) 0

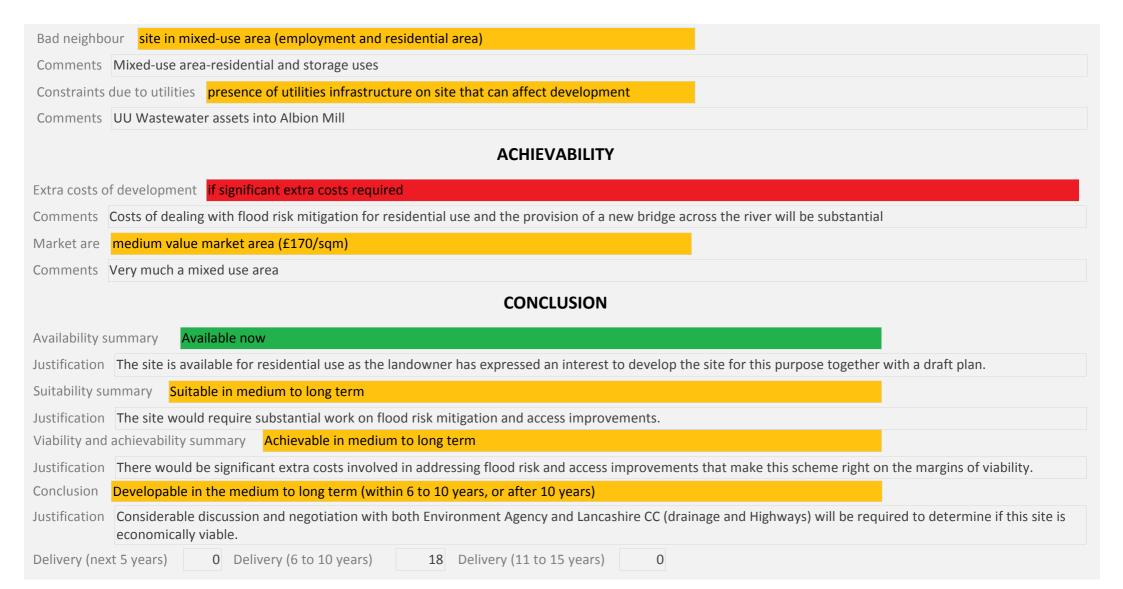
16 August 2018 Page 929 of 1050



16 August 2018 Page 930 of 1050

Comments St Anne's 660m; Waterfoot Primary 830m; St Peter's 1.1 km
Access to secondary school access within 1.5km (approximately 1 mile)
Comments BRGS 750m (selective); Fearns 1km
Access to GP surgery access within 1km (0.6 miles)
Comments Waterfoot Health Centre 1km
Access to a local centre or convenience shop access within 1.5km (approximately 1 mile)
Comments All main shops within 800m at Waterfoot; off-licence within 500m
Access to a park or play area access within 300m (0.18 miles)
Comments Edgeside Park 250m
Flood risk more than 50% in flood zone 2 or affected by medium surface water flood risk, or more than 10% in flood zone 3 or affected by high surface water flood risk
Comments All of lower area of the site is within Flood Zone 2 or 3; only the more elevated part of the site along Wales Road is not in the Flood Zone
Ecological value not located in or adjacent to a Biological Heritage Site, Local Geodiversity Site or Core Area or Stepping Stone areas
Comments
Recreational value presence of Public Rights Of Way or informal use
Recreational value comme PROW 217 traverses a small part of the south of the site
Heritage assets site does not contain or adjoin a Listed Building and site is not within or adjoins a Conservation Area
Comments
Landscape value low landscape impact
Comments Industrial Age landscape
Land contamination potential contamination issues or known issues but capable of remediation
Comments Mill buildings on site-formerly textiles and cardboard box production
Mineral sterilisation not within a Mineral Safeguarding Area or surface coal area
Comments
Land instability if no known issues and situated in a low risk development area
Comments
Proximity to dangerous structures not within any HSE consultation zones
Comments

16 August 2018 Page 931 of 1050



16 August 2018 Page 932 of 1050

GENERAL INFORMATION

Site Ref SHLAA16397 Most Recent Source Call for Sites 2016 (CFS42)	Site Gross Area (ha)	1.06
Site Name Isle of Man Mill and Garage, Water		A Comment
Greenfield versus Brownfield Split greenfield and brownfield Designations Previously house	ing	To Be Page 1900
Site Location - Urban Area, Countryside or Green Belt		
Current Land Use Employment in mill and agricultural behind		4/60
Characteristics of the site reducing the development area	tion	. 49
Area available for development 0.83 Net Development Area (ha) 0.74 Density 30 dwellings per he	ectare	Crown Copyright. Licence no.: 100023294
Yield calculated 22 Yield proposed by applicant Current planning permission		
AVAILABILITY		
Land ownership multiple ownership		
Comments Private ownerships		
Intentions of landowner developer/landowner willing to deliver residential units in the short term (next 5 years)	ears)	
Comments Landowner wants to retain mill for employment use and provide housing scheme on the land at	the back (regulation 18	8 consultation).
Legal constraints / ownership issues no legal or ownership constraints known		
Comments		
SUITABILITY		
Topography gradient present but can be mitigated		
Comments Hill behind the Mill but would not prevent development		
Vehicular access good access or adjacent to road		
Comments Adjacent to Burnley Road East. No access via Isle of Man Mill-would need to be via Lower House	Green	
Distance to strategic road network greater than 5.5km (approximately 3.5 miles)		
Comments 8.2km to A56 at Rawtenstall		
Access by public transport medium frequency bus service (hourly) or low frequency (less then hourly) bus se	rvice within 400m (0.24	4 miles)
Comments 483 hourly service Mon-Sat from Burnley to Bury		
Access to primary school access within 500m (0.31 miles)		

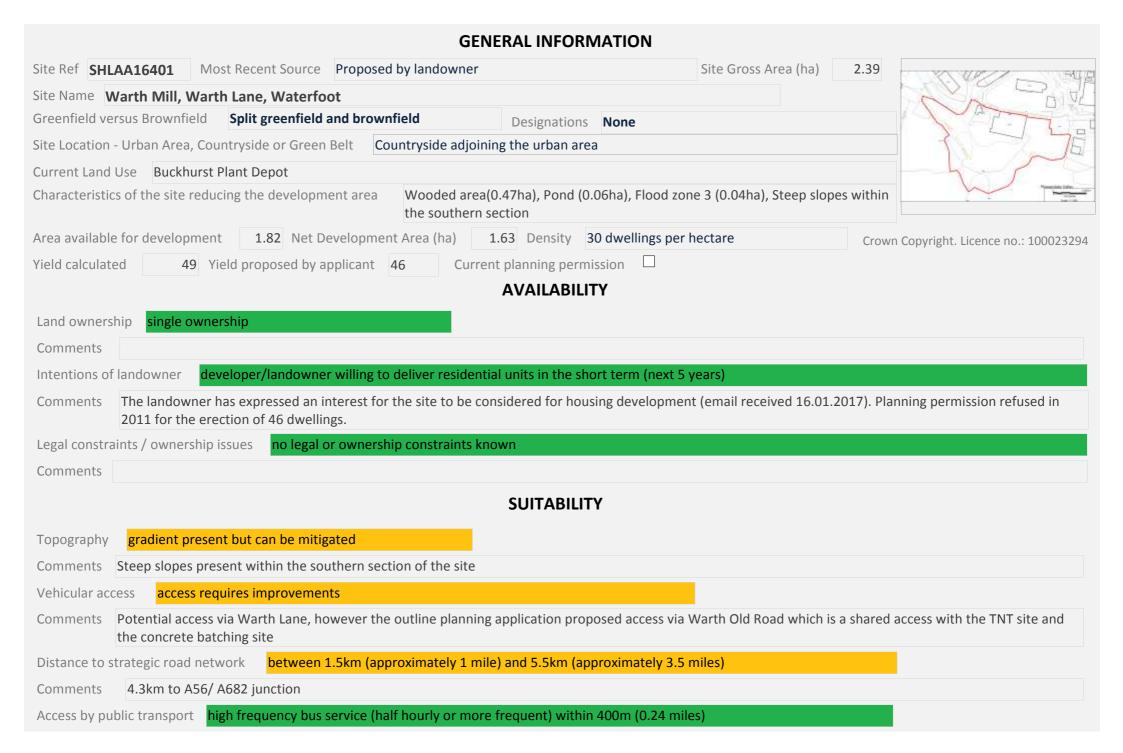
16 August 2018 Page 933 of 1050

Comments 230m to Water Primary School	
Access to secondary school access within 5km (approximately 3 miles)	
Comments 4000m to Fearns Community Sports College	
Access to GP surgery no access within 3km (1.8 miles)	
Comments 4280m to nearest GP	
Access to a local centre or convenience shop access within 500m (0.31 miles)	
Comments 450m to Water Village Store	
Access to a park or play area access within 300m (0.18 miles)	
Comments 220m to nearest play area	
Flood risk less than 50% in flood zone 2 or affected by medium surface water flood risk	
Comments Small area of Flood Zone 2/3 flooding immediately behind Isle of Man Mill	
Ecological value not located in or adjacent to a Biological Heritage Site, Local Geodiversity Site or Core Area or Store	epping Stone areas
Comments Adjacent to Mill Lodge but no specific value	
Recreational value no recreational value	
Recreational value comme	
Heritage assets site does not contain or adjoin a Listed Building and site is not within or adjoins a Conservation A	rea
Comments None close to site	
Landscape value low landscape impact	
Comments Settled Valleys	
Land contamination potential contamination issues or known issues but capable of remediation	
Comments 2x SPC	
Mineral sterilisation if entirely within or partly within a Mineral Safeguarding Area or surface coal area	
Comments May require further site investigation	
Land instability if no known issues and situated in a low risk development area	
Comments	
Proximity to dangerous structures not within any HSE consultation zones	
Comments	

16 August 2018 Page 934 of 1050

Bad neighbour	site in mixed-use area (employment and residential area)
Comments Is	sle of Man Mill is currently in Employment use and there is also a garage on site
Constraints du	ue to utilities no known utilities infrastructure on site
Comments N	Ione specifically identified on site
	ACHIEVABILITY
Extra costs of o	development no extra costs to what is normally required (e.g. planning conditions, affordable housing, planning obligations)
Comments No	o abnormal costs expected
Market are <mark>m</mark>	nedium value market area (£170/sqm)
Comments Po	opular area but distant from main settlements
	CONCLUSION
Availability sun	nmary Available now
	andowner wants to retain mill for employment use and provide housing scheme on the land at the back. An application of Prior Notification for demolition 2017/006) of the multi-storey section of the Mill has been received.
Suitability sum	mary Suitable in medium to long term
	There are no physical constraints on development of the greenfield element of the site though the slope would need to be taken into account. The site is relatively sustainable in respect of access to school, shop and bus service. The Mill area could be retained in employment use and the rest of the land developed.
Viability and a	chievability summary Achievable now
	The land is in a medium viability area and would be relatively attractive to developers. It should not be physically problematic to develop the site though the capacity of the access will require consideration.
Conclusion D	evelopable in the medium to long term (within 6 to 10 years, or after 10 years)
	f the greenfield element of the site could be separated from the Mill building it would be possible to bring forward development of the land within the short to medium term. The housing number has been reduced to take the mill building out from the calculation.
Delivery (next	5 years) 0 Delivery (6 to 10 years) 22 Delivery (11 to 15 years) 0

16 August 2018 Page 935 of 1050



16 August 2018 Page 936 of 1050

Comments Within 150m to bus stop on Bacup Road with access to a high quality bus route
Access to primary school access within 1.5km (approximately 1 mile)
Comments 675m to Newchurch St Nicholas school
Access to secondary school access within 1.5km (approximately 1 mile)
Comments 900m to Bacup and Rawtenstall Grammar School
Access to GP surgery access within 1km (0.6 miles)
Comments 675m to Waterfoot Health Centre
Access to a local centre or convenience shop access within 500m (0.31 miles)
Comments 235m to Waterfoot Local Centre
Access to a park or play area access within 1.5km (approximately 1 mile)
Comments 1km to Playing field near Hugh Mill
Flood risk less than 50% in flood zone 2 or affected by medium surface water flood risk
Comments About 1% of the site is in flood zone 3 and 6% in in flood zone 2.
Ecological value not located in or adjacent to a Biological Heritage Site, Local Geodiversity Site or Core Area or Stepping Stone areas
Comments Kenroy's Pond is situated 90m to the west of the site
Recreational value no recreational value
Recreational value comme
Heritage assets site does not contain or adjoin a Listed Building and site is not within or adjoins a Conservation Area
Comments Lower Lench Farm is situated 100m to the south but not adjoining the site
Landscape value low landscape impact
Comments Settled valleys
Land contamination potential contamination issues or known issues but capable of remediation
Comments Potential land contamination
Mineral sterilisation if entirely within or partly within a Mineral Safeguarding Area or surface coal area
Comments May require further site investigation
Land instability if no known issues and situated in a low risk development area
Comments

16 August 2018 Page 937 of 1050

Proximity to dangerous structures not within any HSE consultation zones
Comments
ad neighbour site in an industrial or employment area
Comments Concrete batching plant to the east of the site
Constraints due to utilities no known utilities infrastructure on site
Comments
ACHIEVABILITY
ktra costs of development if some extra costs required
omments Flood risk assessment. Heritage impact assessment recommended. Land contamination survey. Building demolition.
larket are medium value market area (£170/sqm)
omments
CONCLUSION
vailability summary Available now
The landowner put the site forward to be considered within the SHLAA for a residential development. The site is considered available for development in the short term.
uitability summary Not suitable
There are steep slopes within the southern section of the site however since the area is also wooded, it has been excluded from the developable area. The vehicular access via Warth Old Road is shared with the TNT site and the concrete batching plant while the access via Warth Lane is susceptible to flooding. A small portion of the site is within flood zone 3 and 2, therefore a flood risk assessment is required. There are also potential land contamination issues within the site, so a land contamination survey is recommended. The site is situated 100m from a listed building, so a heritage impact assessment is recommended. The site is part of a wider employment area and adjoins a concrete batching plant that generates noise. In combination, these factors mean this is not a suitable location for a residential scheme.
iability and achievability summary Achievable in medium to long term
Extra costs have been identified (e.g. land contamination survey and potential remediation), however the site is within a medium market value area, therefore a residential development is considered viable. No developer has expressed an interest in developing the site, therefore the achievability is likely to be within the medium to long term.
onclusion Not developable or not to be included in the SHLAA
The site is available in the short term as the landowner put the site forward to be assessed as part of the SHLAA. An outline planning application for a change of use from commercial purposes to the erection of 46 dwellings was submitted and subsequently refused in 2011. The site is located within an employment /

16 August 2018 Page 938 of 1050

industrial area and it adjoins a concrete batching plant. The site is not considered suitable for a residential scheme.

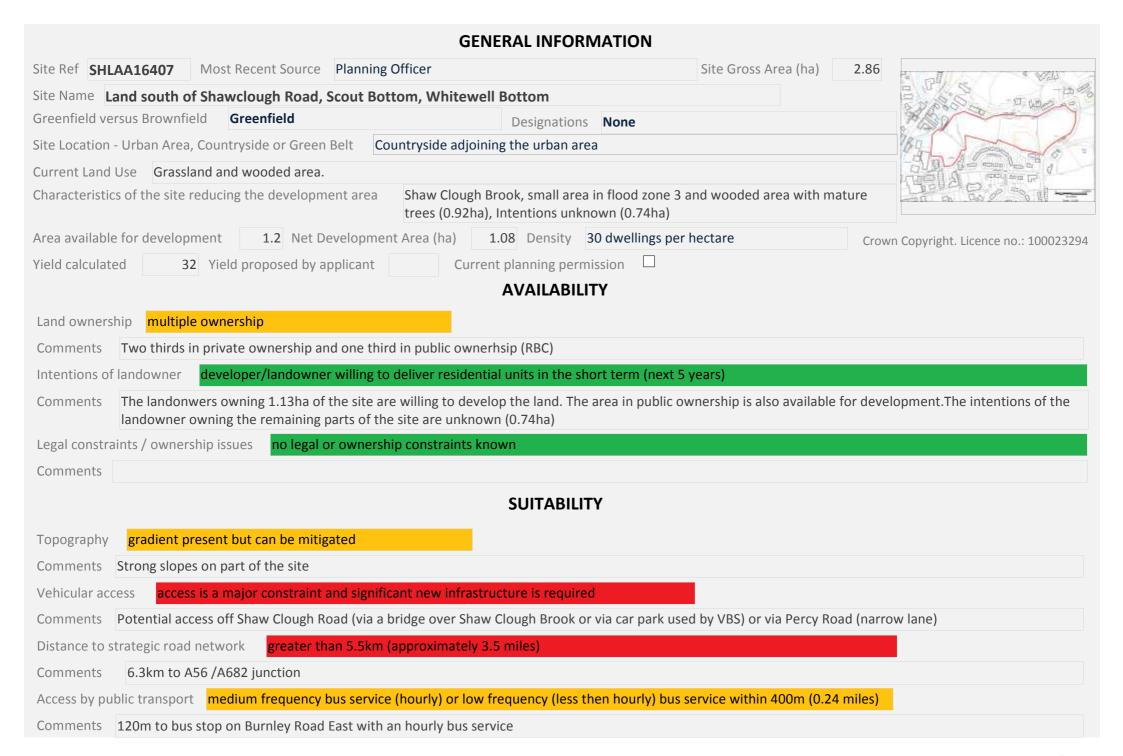
Delivery (next 5 years)

O Delivery (6 to 10 years)

O Delivery (11 to 15 years)

0

16 August 2018 Page 939 of 1050



16 August 2018 Page 940 of 1050

Access to primary school access within 500m (0.31 miles)	
Comments 80m to St Anne's primary school	
Access to secondary school access within 1.5km (approximately 1 mile)	
Comments 1.5km to Fearns Community Sport College	
Access to GP surgery access within 3km (1.8 miles)	
Comments 1.9km to Waterfoot Health Centre	
Access to a local centre or convenience shop access within 1.5km (approximately 1 mile)	
Comments 570m to convenience store on Crabtre Ave	
Access to a park or play area access within 1.5km (approximately 1 mile)	
Comments 430m to playing pitch off Burnley Road East	
Flood risk less than 50% in flood zone 2 or affected by medium surface water flood risk	
Comments Less than 5% of the site is within flood zone 3 and less than 10% within flood zone 2. Shaw Clough Brook situated wthin the site, along its northern less than 5% of the site is within flood zone 3 and less than 10% within flood zone 2. Shaw Clough Brook situated wthin the site, along its northern less than 5% of the site is within flood zone 3 and less than 10% within flood zone 2. Shaw Clough Brook situated wthin the site, along its northern less than 5% of the site is within flood zone 3 and less than 10% within flood zone 2. Shaw Clough Brook situated wthin the site, along its northern less than 5% of the site is within flood zone 3 and less than 10% within flood zone 3. Shaw Clough Brook situated within the site, along its northern less than 10% within flood zone 3. Shaw Clough Brook situated within the site, along its northern less than 10% within flood zone 3. Shaw Clough Brook situated within the site, along the site of the	boundary.
Ecological value not located in or adjacent to a Biological Heritage Site, Local Geodiversity Site or Core Area or Stepping Stone areas	
Comments Wooded area situated in the eastern section of the site that has been excluded from the area available for development	
Recreational value presence of Public Rights Of Way or informal use	
Recreational value comme A Public Right of Way goes through the site	
Heritage assets site contains or adjoins a Listed Building	
Comments 2 listed properties adjoin the site (85 Ashworth Lane and nos 16 and 18 Shaw Clough Road) and other are situated in the vicinity	
Landscape value low landscape impact	
Comments The site is at the junction of the Industrial Age, Suburban and Settled Valley landscape character types	
Land contamination potential contamination issues or known issues but capable of remediation	
Comments Potential land contamination on part of the site	
Mineral sterilisation not within a Mineral Safeguarding Area or surface coal area	
Comments	
Land instability if no known issues and situated in a low risk development area	
Comments	
Proximity to dangerous structures not within any HSE consultation zones	

16 August 2018 Page 941 of 1050

Comments Bad neighbour site in mixed-use area (employment and residential area) Comments Residential properties to the south, businessses in active use to the west and north Constraints due to utilities presence of utilities infrastructure on site that can affect development Comments Utilities constraints in he vicinity of the site. **ACHIEVABILITY** Extra costs of development if significant extra costs required Comments | Improvement of vehicular access or creation of new access, land engineering works to flatten the site, flood risk assessment and mitigation, high quality design and materials, land contamination survey Market are medium value market area (£170/sqm) Comments Attractive area **CONCLUSION** Availability summary Available now Justification The landowners owning 1.13ha of land within the western section are willing to develop the site. The site within public ownership (RBC) is also available for development, although it is largely covered by trees (0.99ha). The intentions of the landowner ownming the central parcel of land are unknown. Part of the site is available now (2.12), the remaing part of the site can become available in the long term (0.74ha). Suitability summary Suitable in medium to long term Justification Vehicular access is a significant issue as Shaw Clough Street and Piercy Road are narrow lanes. There is a potential to access the site via Shaw Clough Road near the junction with Shaw Clough Street. The site is sitauted in proximiti to a primary school and high school, however other local services such as a convenience store, GP surgery are situated further away. A small part of the site is within flood zone 3 and 2, and Shaw Clough Brook is also situated in the site. A flood riska ssessment and appropriate mitigation will be required prior to development. A public right of way goes through the site and should be maintained. Some listed properties adjoin the curtilage of the site, therefore high quality design and materials are expected to enhance the local settings of the listed buildings. There is pontential land contamination on site, therefore a land contamination survey is needed. There are active businesses to the north of the site and to the west, so appropriate screening will be required (e.g. tree planting). The site can ebcome suitable for development in the medium term, if the constraints can be

Viability and achievability summary Achievable in medium to long term

adequatly adddressed.

Justification Significant extra costs have been identified and the site is situated in a medium value market. The development is considered marginaly viable. It can be achievable in the medium to long term.

Conclusion Developable in the medium to long term (within 6 to 10 years, or after 10 years)

16 August 2018 Page 942 of 1050

Part of the site is currently available (2.12 ha) and the other part can become available in the long term (0.74 ha). Since 1.2ha of the site can become suitable in the medium term, if the constraints area adequately addressed, and can be achievable in the medium term, it is considered that part of the site is developable in the long term.

Delivery (next 5 years)

Delivery (6 to 10 years)

Delivery (11 to 15 years)

32

16 August 2018 Page 943 of 1050

GENERAL INFORMATION
Site Ref SHLAA16408 Most Recent Source Planning Officer Site Gross Area (ha) 1.04
Site Name Land to the east of Whitewell Brook, Whitewell Bottom
Greenfield versus Brownfield Greenfield Designations None
Site Location - Urban Area, Countryside or Green Belt Countryside NOT adjoining the urban area
Current Land Use Grassland
Characteristics of the site reducing the development area Flood zone 3 and area at high risk of surface water flooding (0.21ha)
Area available for development 0.83 Net Development Area (ha) 0.74 Density 30 dwellings per hectare Crown Copyright. Licence no.: 100023294
Yield calculated 22 Yield proposed by applicant Current planning permission
AVAILABILITY
Land ownership multiple ownership
Comments Private ownerships
Intentions of landowner intentions unknown or not willing to release the site
Comments One of the landonwer is wishing to plant trees on part of the site, thereforer this area is not available for development (0.15ha).
Legal constraints / ownership issues no legal or ownership constraints known
Comments
SUITABILITY
Topography steep slope gradient prohibiting development
Comments Flat area near the brook but steep slopes along Pinch Clough Road
Vehicular access access is a major constraint and significant new infrastructure is required
Comments Access from Burnley Road East would require a bridge over Whitewell Brook. Possible access via Pinch Clough Road which is a narrow single lane.
Distance to strategic road network greater than 5.5km (approximately 3.5 miles)
Comments Approximately 8.2km to A56/A682 junction
Access by public transport medium frequency bus service (hourly) or low frequency (less then hourly) bus service within 400m (0.24 miles)
Comments 350m to bus stop on Burnley Road east (via Pinch Clough Road)
Access to primary school access within 1.5km (approximately 1 mile)

16 August 2018 Page 944 of 1050

Comments 1.3km to Waterfoot primary school
Access to secondary school access within 5km (approximately 3 miles)
Comments 3.3km to Fearns Community College
Access to GP surgery no access within 3km (1.8 miles)
Comments 3.6km to Waterfoot Health Centre
Access to a local centre or convenience shop access within 1.5km (approximately 1 mile)
Comments 1.4km to Water village store
Access to a park or play area access within 1.5km (approximately 1 mile)
Comments 335m to play area off Burnley Road
Flood risk more than 50% in flood zone 2 or affected by medium surface water flood risk, or more than 10% in flood zone 3 or affected by high surface water flood risk
Comments More than 10% of the site is in flood zone 3 and at high risk of surface water flooding. This area has beene xcluded form the area available for development.
Ecological value not located in or adjacent to a Biological Heritage Site, Local Geodiversity Site or Core Area or Stepping Stone areas
Comments Presence of tress in the southern part of the site but not designated on the Lancashire Ecological Network maps. There is a TPO area to the north of the site.
Recreational value no recreational value
Recreational value comme Pennine Bridleway along the eastern boundary of the site
Heritage assets site does not contain or adjoin a Listed Building and site is not within or adjoins a Conservation Area
Comments
Landscape value low landscape impact
Comments The site is within the Settled Valley landscape character type
Land contamination no known issues
Comments
Mineral sterilisation if entirely within or partly within a Mineral Safeguarding Area or surface coal area
Comments May require further site investigation
Land instability if no known issues and situated in a low risk development area
Comments Steep slopes present on sites.
Proximity to dangerous structures not within any HSE consultation zones
Comments

16 August 2018 Page 945 of 1050

Bad neighbour site in residential or retail area	
Comments Residential properties on the other side of Whitewell Brook, fields to the east	
Constraints due to utilities no known utilities infrastructure on site	
Comments	
ACHIEVABILITY	
Extra costs of development if significant extra costs required	
Comments Vehicular access improvements via Pinch Clough Road or new access required via Burnley Road East, flood riska ssessment, land engineering works due to the steepness of the site	
Market are medium value market area (£170/sqm)	
Comments Attractive countryside area	
CONCLUSION	
Availability summary Available in medium to long term	
Justification The intentions of the landowners are unknown. The site is not currnelty available but can become available in the long term.	
Suitability summary Not suitable	
The flat area along Whitewell Brook it within flood zone 3 and at high and medium risk of surface water flooding, while the remining part of the site is very steep and would not be suitable for a housing development. Access is also a significnat constraint as an access via Burnely Road East would require a new bridge while access via Pinch Clough Road is very narrow and would not be adequate for a large development.	
Viability and achievability summary Achievable in medium to long term	
Justification Significant extra costs have been identified in relation to the vehicular access to the site, flood risk and steepness. Since the site is within a medium value market area, the development can be viable and achievable in the medium to long term.	
Conclusion Not developable or not to be included in the SHLAA	
Justification The site is not currently available but can become available in the long term. The site is not considered suitable for a housing scheme due to the high flood risk in the flat area near the brook and due to the very steep slopes along Pinch Clough Road. The land is not considered developable.	
Delivery (next 5 years) 0 Delivery (6 to 10 years) 0 Delivery (11 to 15 years) 0	

16 August 2018 Page 946 of 1050

GENERAL INFORMATION

Site Ref SHLAA18120 Most Recent Source SHLAA 2015	Site Gross Area (ha)	0.09
Site Name Waterhouse, Cowpe		
Greenfield versus Brownfield Brownfield Designations None		
Site Location - Urban Area, Countryside or Green Belt Countryside NOT adjoining the urban area		
Current Land Use Car park		
Characteristics of the site reducing the development area	lopment reference 2012/0395	= 1/2 =
Area available for development 0.09 Net Development Area (ha) 0.09 Density 50 dwelling	ngs per hectare	Crown Copyright. Licence no.: 100023294
Yield calculated 5 Yield proposed by applicant 5 Current planning permission		
AVAILABILITY		
Land ownership single ownership		
Comments Private ownership		
Intentions of landowner developer/landowner willing to deliver residential units in the short term ((next 5 years)	
Comments There is an interest to develop the site for housing (terraced houses).		
Legal constraints / ownership issues no legal or ownership constraints known		
Comments		
SUITABILITY		
Topography gradient present but can be mitigated		
Comments		
Vehicular access good access or adjacent to road		
Comments Access off Cowpe Road.		
Distance to strategic road network between 1.5km (approximately 1 mile) and 5.5km (approximately 1 mile)	tely 3.5 miles)	
Comments 5.4km to A56/A682 junction		
Access by public transport no bus services within 400m (0.24 miles)		
Comments 690m to bus stop with 4 services		
Access to primary school access within 1.5km (approximately 1 mile)		

16 August 2018 Page 947 of 1050

Comments 1.3km to Waterfoot Primary School
Access to secondary school access within 1.5km (approximately 1 mile)
Comments 1km to Bacup and Rawtenstall Grammar School
Access to GP surgery access within 1km (0.6 miles)
Comments 550m to Waterfoot Health Centre
Access to a local centre or convenience shop access within 1.5km (approximately 1 mile)
Comments 830m to the Co-operative shop on bacup Road
Access to a park or play area access within 1.5km (approximately 1 mile)
Comments 965m to playing field near Hugh Mill
Flood risk more than 50% in flood zone 2 or affected by medium surface water flood risk, or more than 10% in flood zone 3 or affected by high surface water flood risk
Comments The site is within flood zone 2 and at medium and low risk from surface water flooding. A mitigation for flood risk is to build garages on the ground floor and living spaces in the upper floors.
Ecological value not located in or adjacent to a Biological Heritage Site, Local Geodiversity Site or Core Area or Stepping Stone areas
Comments Small part within Grassland, Wetland and Heath Ecological Network Corridor
Recreational value presence of Public Rights Of Way or informal use
Recreational value comme Public footpath along the eastern boundary
Heritage assets site does not contain or adjoin a Listed Building and site is not within or adjoins a Conservation Area
Comments
Landscape value low landscape impact
Comments Within Settled Valleys landscape character type, but would be divorced from existing settlement pattern.
Land contamination no known issues
Comments
Mineral sterilisation if entirely within or partly within a Mineral Safeguarding Area or surface coal area
Comments May require further site investigation
Land instability if no known issues and situated in a low risk development area
Comments
Proximity to dangerous structures not within any HSE consultation zones

16 August 2018 Page 948 of 1050

Comments	
Bad neighbo	ur site in residential or retail area
Comments	Residential properties to the west and south, private gardens and grazing land to the north, fields to the east
Constraints	due to utilities no known utilities infrastructure on site
Comments	
	ACHIEVABILITY
Extra costs of	f development if some extra costs required
Comments	Flood risk mitigation costs (design and layout).
Market are	medium value market area (£170/sqm)
Comments	
	CONCLUSION
Availability su	ummary Available now
Justification	There is an interest to develop the site for residential use.
Suitability su	mmary Suitable in medium to long term
Justification	The site is situated within flood zone 2 and part of the site consists in parking spaces for the two dwellings located where the former Buck Inn was (2012/0395). There is no bus service in the vicinity of the site, therefore future residents will rely on the use of private cars to commute and access local services. The site is considered suitable for residential use subject to flood risk mitigation approved by the Environment Agency and Lancashire County Council Flood Risk Team.
Viability and	achievability summary Achievable in medium to long term
Justification	Flood risk mitigation will be required and the site is within a medium value market area. The site is considered viable for housing development.
Conclusion	Developable in the medium to long term (within 6 to 10 years, or after 10 years)
Justification	The site is currently available for development but flood risk mitigation are required for the site be suitable for residential use. A way to mitigate flood risk would be to locate the houses along the road away from the brook and to design the dwellings so that the living spaces are on the upper floors. Considering a medium density of 50-60 dwellings per hectare, for terraced houses, the site could deliver 5 dwellings. The site is considered developable within the medium term.
Delivery (nex	t 5 years) 0 Delivery (6 to 10 years) 5 Delivery (11 to 15 years) 0

16 August 2018 Page 949 of 1050

GENERAL INFORMATION
Site Ref SHLAA18424 Most Recent Source Draft Local Plan Reg 18 Comment Site Gross Area (ha) 0.61
Site Name Forest Mill, Water
Greenfield versus Brownfield Brownfield Designations None
Site Location - Urban Area, Countryside or Green Belt Urban Boundary
Current Land Use Employment and retail use
Characteristics of the site reducing the development area
Area available for development 0.61 Net Development Area (ha) 0.55 Density 30 dwellings per hectare Crown Copyright. Licence no.: 10002329
Yield calculated 16 Yield proposed by applicant Current planning permission
AVAILABILITY
Land ownership single ownership
Comments Private ownership
Intentions of landowner developer/landowner willing to deliver residential units in the short term (next 5 years)
Comments Landowners expressed an interest to change the use of the site from employment to residential.
Legal constraints / ownership issues no legal or ownership constraints known
Comments
SUITABILITY
Topography flat site or very gentle slope
Comments
Vehicular access good access or adjacent to road
Comments Access off Burnely Road East
Distance to strategic road network greater than 5.5km (approximately 3.5 miles)
Comments
Access by public transport medium frequency bus service (hourly) or low frequency (less then hourly) bus service within 400m (0.24 miles)
Comments Within 100m to bus stops with service 483 to Burnley and Rawtenstall
Access to primary school access within 500m (0.31 miles)

16 August 2018 Page 950 of 1050

Comments Rawtenstall Water Primary School across Burnely Road East
Access to secondary school access within 5km (approximately 3 miles)
Comments 4km to Bacup Rawtenstall Grammar School and Fearns College
Access to GP surgery no access within 3km (1.8 miles)
Comments 4.5km to Waterfoot Health Centre
Access to a local centre or convenience shop access within 500m (0.31 miles)
Comments Within 200m to local shop within Water
Access to a park or play area access within 300m (0.18 miles)
Comments Within 300m to playground off Dean lane
Flood risk more than 50% in flood zone 2 or affected by medium surface water flood risk, or more than 10% in flood zone 3 or affected by high surface water flood risk
Comments 10% of the site at high risk of surface water flooding
Ecological value not located in or adjacent to a Biological Heritage Site, Local Geodiversity Site or Core Area or Stepping Stone areas
Comments Spring adjoining the site
Recreational value no recreational value
Recreational value comme
Heritage assets site does not contain or adjoin a Listed Building and site is not within or adjoins a Conservation Area
Comments
Landscape value low landscape impact
Comments Within Settled Valleys landscape character type. Peviously dveloped land.
Land contamination potential contamination issues or known issues but capable of remediation
Comments Potential contamination from previous use
Mineral sterilisation if entirely within or partly within a Mineral Safeguarding Area or surface coal area
Comments May require further site investigation
Land instability if no known issues and situated in a low risk development area
Comments
Proximity to dangerous structures not within any HSE consultation zones
Comments

16 August 2018 Page 951 of 1050

Bad neighbour site in mixed-use area (employment and residential area)
Comments Surrounded by residnetial preoprties except scrap yard across the road.
Constraints due to utilities no known utilities infrastructure on site
Comments
ACHIEVABILITY
Extra costs of development if some extra costs required
Comments Demolition or conversion costs. Surface water flooding mitigation.
Market are medium value market area (£170/sqm)
Comments
CONCLUSION
Availability summary Available now
Justification The landowner have express an interest to change the use of the site from employment and reatil to residential. The site is considered available in the short term.
Suitability summary Suitable in medium to long term
The site is a brownfield site currenlty in employemnt and retail use within the urban area. It has good access from Burnley Road East but is situated far away for a strategic road network. The site is situated in proximity to a primary school and a local shop. However, the closest medical centre is situated 4.5km away. There is a high risk of surface water flooding on site and potential land contamination from previosu use. Provided that flood risk can be mitigated and land contamination assessed and adequately mitigated if required, the site is consudered suitable for residential use.
Viability and achievability summary Achievable in medium to long term
Justification Extra costs are likely due to demolition and flood risk mitigation. The site is within a medium value amrket area and is likely to be viable. Development is considered achievable in the medium to long term.
Conclusion Developable in the medium to long term (within 6 to 10 years, or after 10 years)
Justification The site is available for development and is cosnidered suitable subject to surface water flood risk mitigation and a land contamination report. The development t can be delivered within the medium term.
Delivery (next 5 years) 0 Delivery (6 to 10 years) 16 Delivery (11 to 15 years) 0

16 August 2018 Page 952 of 1050



16 August 2018 Page 953 of 1050

WARD Facit & Shawforth

16 August 2018 Page 954 of 1050

GENERAL INFORMATION

Site Ref SHLAA16017 Most Recent Source SHLAA 2010	Site Gross Area (ha) 2.84
Site Name Land to the east of Long Acres Drive, Whitworth	
Greenfield versus Brownfield Greenfield Designations None	
Site Location - Urban Area, Countryside or Green Belt	
Current Land Use Grassland	
Characteristics of the site reducing the development area None	
Area available for development	lings per hectare Crown Copyright. Licence no.: 100023294
Yield calculated 64 Yield proposed by applicant Current planning permission	
AVAILABILITY	
Land ownership multiple ownership	
Comments Private ownerships (ref 44 and 45)	
Intentions of landowner intentions unknown or not willing to release the site	
Comments The intentions of the landowners are unknown	
Legal constraints / ownership issues ownership constraints or ransom strip issues that can be reso	olved in the medium to long term
Comments Charges are attached to the land title, including rights of way.	
SUITABILITY	
Topography gradient present but can be mitigated	
Comments	
Vehicular access a major constraint and significant new infrastructure is required	
Comments Lane off Longacres Drive leading to Long Acres Farm and then track starting from Long fields	Acres Farm going along the eastern boundary of the site and leading to
Distance to strategic road network greater than 5.5km (approximately 3.5 miles)	
Comments 6.1km to A58 /A671 junction	
Access by public transport high frequency bus service (half hourly or more frequent) within 400m	(0.24 miles)
Comments 370m to bus route with 2 services 464 (every 15 mins) and 446 (hourly)	
Access to primary school access within 1.5km (approximately 1 mile)	

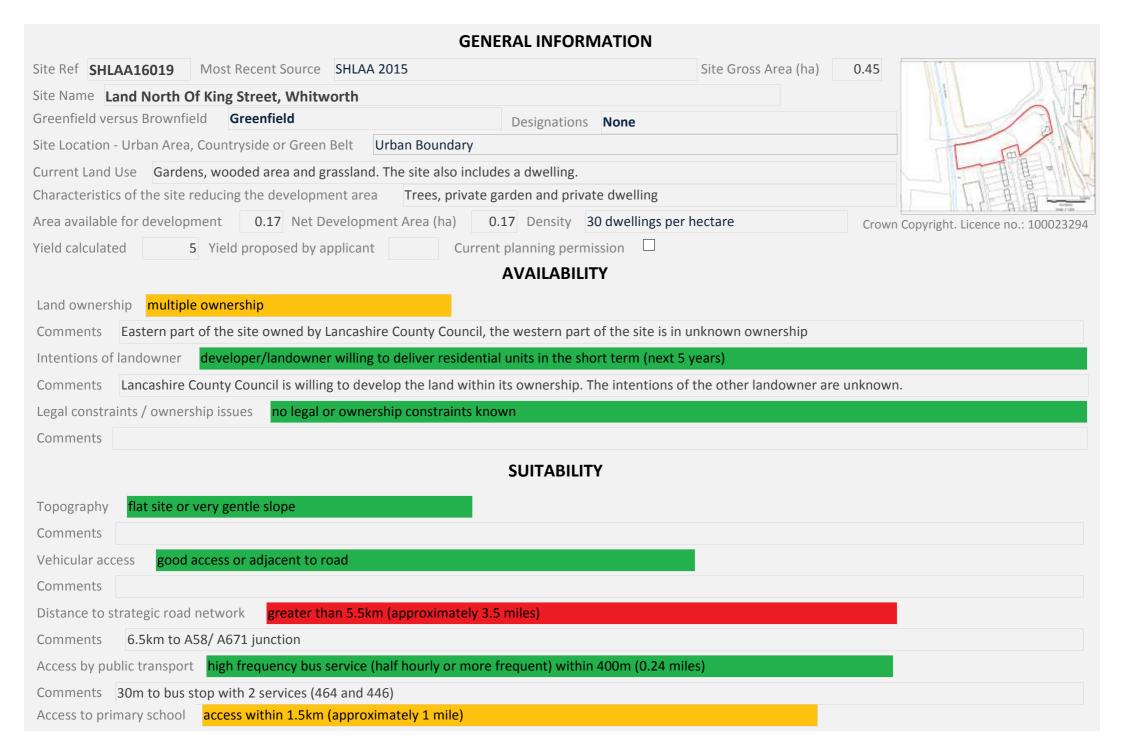
16 August 2018 Page 955 of 1050

Comments 620m to Our Lady and St Anselm's Roman Catholic Primary School
Access to secondary school access within 5km (approximately 3 miles)
Comments 2km to Whitworth Community High School
Access to GP surgery access within 1km (0.6 miles)
Comments Within 850m to Whitworth medical Centre
Access to a local centre or convenience shop access within 1.5km (approximately 1 mile)
Comments Within 830m to the Co-operative shop on Market Street
Access to a park or play area access within 1.5km (approximately 1 mile)
Comments 640m to football ground off John Street
Flood risk flood zone 1 or low surface water flood risk
Comments A small part of the site is affected by low surface water flood risk.
Ecological value not located in or adjacent to a Biological Heritage Site, Local Geodiversity Site or Core Area or Stepping Stone areas
Comments
Recreational value presence of Public Rights Of Way or informal use
Recreational value comme Footpath along the eastern boundary of the site
Heritage assets site does not contain or adjoin a Listed Building and site is not within or adjoins a Conservation Area
Comments Whitworth Cemetery Historic Park and Garden situated within 150m
Landscape value medium landscape impact
Comments The western part of the site situated within the settled valleys is considered suitable for development (landscape study, 2015), while the eastern part of the site situated in the moorland Fringe is not considered suitable for development
Land contamination no known issues
Comments
Mineral sterilisation if entirely within or partly within a Mineral Safeguarding Area or surface coal area
Comments May require further site investigation
Land instability if no known issues and situated in a low risk development area
Comments
Proximity to dangerous structures not within any HSE consultation zones

16 August 2018 Page 956 of 1050

Comments	
Bad neighbo	ur site in residential or retail area
Comments	Residential properties to the north and west, grassland to the south and east
Constraints of	due to utilities no known utilities infrastructure on site
Comments	
	ACHIEVABILITY
Extra costs of	development if significant extra costs required
Comments	Access is a significant access a new access is required.
Market are	medium value market area (£170/sqm)
Comments	
	CONCLUSION
Availability su	ummary Available in medium to long term
Justification	The site is in multiple ownership and the intentions of the landowners are unknown. The site is not considered available now but it can become available in the long term.
Suitability sui	mmary Suitable in medium to long term
Justification	Access is a major constraint. The site is also situated more than 5.5km to a strategic road, however the site offers good access to a high quality bus service, providing good access to local services. The footpaths along the boundary of the site will need to be maintained. The western part of the site situated in the Settled Valleys landscape character type is considered suitable for development, while the eastern part of the site situated within the Moorland Fringe is not considered suitable for development (landscape study, 2015). The site can become suitable in the long term provided that a new access is created and that the landscape impact are mitigated or that the development area is reduced.
Viability and	achievability summary Achievable now
Justification	Significant extra costs are associated with the provision of a new access. However, the site is situated in a medium market area, therefore it is considered viable. The site is considered to be achievable in the short term.
Conclusion	Developable in the medium to long term (within 6 to 10 years, or after 10 years)
Justification	The site can become available in the long term and is considered suitable subject to vehicular access creation and findings from a landscape study. Therefore the site is considered developable in the long term (11 to 15 years).
Delivery (nex	t 5 years) 0 Delivery (6 to 10 years) 0 Delivery (11 to 15 years) 60

16 August 2018 Page 957 of 1050



16 August 2018 Page 958 of 1050

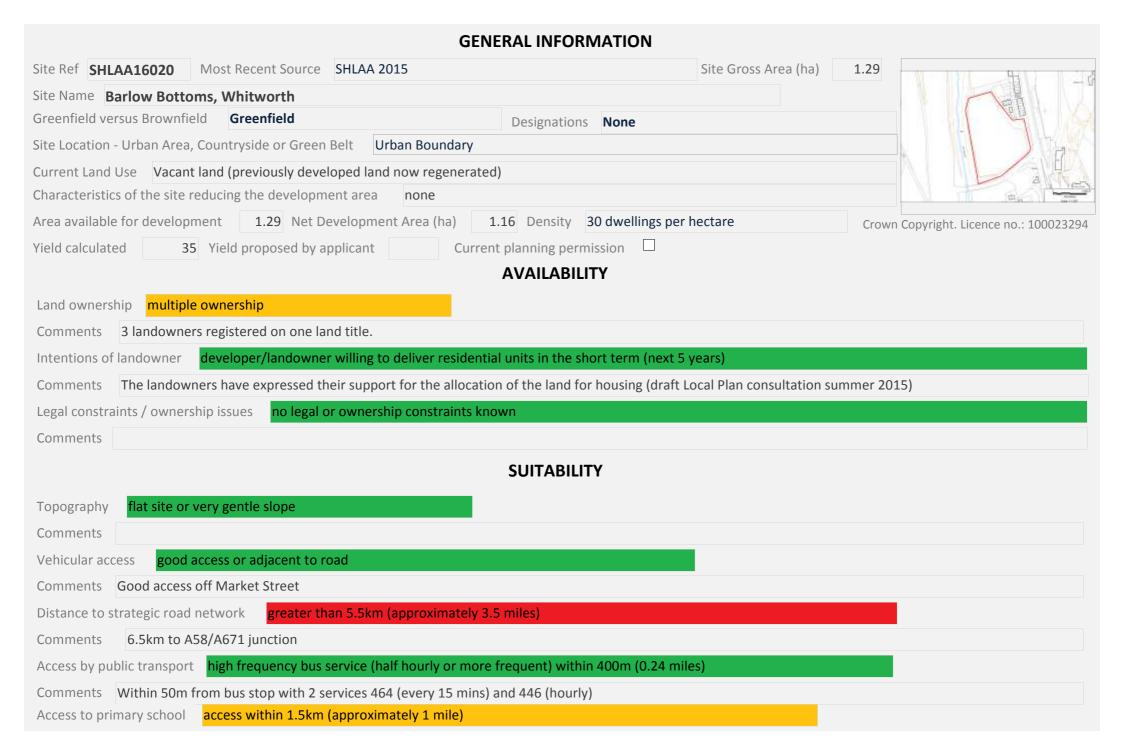
Comments 730m to Our Lady and St Ansalm's Roman Catholic School
Access to secondary school access within 5km (approximately 3 miles)
Comments 2.3km to Whitworth Community High School
Access to GP surgery access within 1km (0.6 miles)
Comments 1km to Whithworth Medical Centre
Access to a local centre or convenience shop access within 1.5km (approximately 1 mile)
Comments 1km to the Co-Operative supermarket
Access to a park or play area access within 1.5km (approximately 1 mile)
Comments 635m to playing field off Oak Street
Flood risk flood zone 1 or low surface water flood risk
Comments A small part of the site is affected by high, medium and low risk of surface water flooding, however this area is not located within the area available for development.
Ecological value not located in or adjacent to a Biological Heritage Site, Local Geodiversity Site or Core Area or Stepping Stone areas
Comments Grassland, wetland and heath ecological network corridor
Recreational value no recreational value
Recreational value comme
Heritage assets site contains or adjoins a Listed Building
Comments Church of St John's the Evangelist on the other side of Market Street
Landscape value low landscape impact
Comments Within Settled Valleys landscape character type
Land contamination potential contamination issues or known issues but capable of remediation
Comments There is potential land contamination to the north of the site
Mineral sterilisation if entirely within or partly within a Mineral Safeguarding Area or surface coal area
Comments May require further site investigation
Land instability if no known issues and situated in a low risk development area
Comments
Proximity to dangerous structures not within any HSE consultation zones

16 August 2018 Page 959 of 1050

Comments
Bad neighbour site in mixed-use area (employment and residential area)
Comments Grassland to the north and west, business and residential properties to the south, church to the east
Constraints due to utilities no known utilities infrastructure on site
Comments Sewer present on site but within the wooded area and not within the developable area.
ACHIEVABILITY
Extra costs of development if some extra costs required
Comments Land contamination survey, Heritage Asset assessment
Market are medium value market area (£170/sqm)
Comments
CONCLUSION
Availability summary Available now
Justification The eastern part of the site, within Lancashire County Council ownership is available for development.
Suitability summary Suitable now
The site is flat and has a good vehicular access. The site is situated further than 5.5km / 3.5 miles from strategic road but it has good access to a high quality bus route. Most local services are within walking distances except the secondary school which can be accessed by public transport. St John's the Evangelist Church, a Listed Building Grade II, is situated on a prominent location on the other side of Market Street, therefore a assessment of the potential impacts of development on the Listed Building will be required. There is potential land contamination to the north of the site, so a land contamination survey will be needed. There is a business in active use to the south west of the site, however the trees offer a screening and the amenity of future residents is unlikely to be affected. The site is suitable in the short term, provided that an heritage assessment and land contamination are carried out and appropriate mitigation proposed.
Viability and achievability summary Achievable now
Justification There are extra costs associated with the development of the site, such as a heritage asset assessment and land contamination survey. The site is located in a medium value market area and therefore the development is considered viable. The development can be achieved in the short term.
Conclusion Deliverable in the next 5 years
The parcel in public ownership is available now and achievable now. The site is suitable for housing development provided that a land contamination survey is carried out and if contamination is found that the land be appropriately decontaminated. The development should also preserve the setting of St John's the Evangelist Church which situated on the other side of Market Street. The site is considered suitable in the short term, and overall the site is developable in the short term.
Delivery (next 5 years) 5 Delivery (6 to 10 years) 0 Delivery (11 to 15 years) 0

16 August 2018 Page 960 of 1050

16 August 2018 Page 961 of 1050



16 August 2018 Page 962 of 1050

Comments 720m to our Lady & St Ansalm's Roman Catholic Primary school
Access to secondary school access within 5km (approximately 3 miles)
Comments 2.3km to Whitworth Community High School
Access to GP surgery access within 1km (0.6 miles)
Comments 1km to Whitworth Medical Centre
Access to a local centre or convenience shop access within 1.5km (approximately 1 mile)
Comments 1km to the Co-operative shop
Access to a park or play area access within 1.5km (approximately 1 mile)
Comments 650m to paying field on Oak Street
Flood risk flood zone 1 or low surface water flood risk
Comments N/A
Ecological value adjacent to a SSSI, LNR, Biological Heritage Site, Local Geodiversity Site or Core Area or Stepping Stone areas
Comments Grassland, woodland, wetland and heath corridor. Adjacent to a woodland stepping stone habitat
Recreational value no recreational value
Recreational value comme
Heritage assets site does not contain or adjoin a Listed Building and site is not within or adjoins a Conservation Area
Comments 90m to Church of St John evangelist
Landscape value low landscape impact
Comments Settled Valleys landscape character type
Land contamination potential contamination issues or known issues but capable of remediation
Comments
Mineral sterilisation not within a Mineral Safeguarding Area or surface coal area
Comments
Land instability if no known issues and situated in a low risk development area
Comments
Proximity to dangerous structures not within any HSE consultation zones
Comments

16 August 2018 Page 963 of 1050

Bad neighbour site in mixed-use area (employment and residential area)
Comments Residential properties and business to the south, residential properties to the north east, land with planning permission for a care home to the north and river Spodden to the west.
Constraints due to utilities no known utilities infrastructure on site
Comments Sewer present along the boundary of the site
ACHIEVABILITY
Extra costs of development if some extra costs required
Comments Land contamination survey required. Biodiversity conservation and enhancement especially as a Woodland Stepping Stone Habitat is adjacent to the site.
Market are medium value market area (£170/sqm)
Comments
CONCLUSION
Availability summary Available now
Justification The landowners have expressed their support for the allocation of the site for housing development (draft Local Plan consultation summer 2015). The land is considered available now for housing development.
Suitability summary Suitable now
The site is situated more than 5.5km from a strategic road network, however there is good access to public transport. The local services are within good access (within 15 mins walk on average or accessible by bus). There is potential land contamination so this will need to be addressed. There are active businesses some distance away to the south (manufacturing and offices) however it is considered that their activity will not affect the amenity of future residents.
Viability and achievability summary Achievable now
Justification Extra costs are associated with the development regarding the land contamination survey and conservation of the adjacent Woodland Stepping Stone Habitat. The site is situated in a medium market value area and therefore is considered viable. The site is considered achievable in the short term.
Conclusion Deliverable in the next 5 years
Justification The site is considered to be available, suitable and achievable now for residential use.
Delivery (next 5 years) 35 Delivery (6 to 10 years) 0 Delivery (11 to 15 years) 0

16 August 2018 Page 964 of 1050

GENERAL INFORMATION

Site Ref SHLAA16022 Most Recent Source Site Allocations 2015 Site Gross Area (ha) 1.62
Site Name Barlow Bottoms (west of the river), Whitworth
Greenfield versus Brownfield Greenfield Designations None
Site Location - Urban Area, Countryside or Green Belt
Current Land Use Vacant land (former stoneyard that has regenerated)
Characteristics of the site reducing the development area Woodland Stepping Stone Habitat (0.43ha)
Area available for development 1.19 Net Development Area (ha) 1.07 Density 30 dwellings per hectare Crown Copyright. Licence no.: 1000232
Yield calculated 32 Yield proposed by applicant Current planning permission
AVAILABILITY
Land ownership single ownership
Comments Public ownership (LCC)
Intentions of landowner developer/landowner willing to deliver residential units in the short term (next 5 years)
Comments The landowner supports the development of the site for housing.
Legal constraints / ownership issues no legal or ownership constraints known
Comments
SUITABILITY
Topography flat site or very gentle slope
Comments
Vehicular access good access or adjacent to road
Comments Good access off Market Street
Distance to strategic road network greater than 5.5km (approximately 3.5 miles)
Comments 6.5km to A58/A671 junction
Access by public transport high frequency bus service (half hourly or more frequent) within 400m (0.24 miles)
Comments Within 200m from bus stop with 2 services 464 (every 15 mins) and 446 (hourly)
Access to primary school access within 1.5km (approximately 1 mile)

16 August 2018 Page 965 of 1050

Comments 860m to our Lady & St Ansalm's Roman Catholic Primary school
Access to secondary school access within 5km (approximately 3 miles)
Comments 2.3km to Whitworth Community High School
Access to GP surgery access within 3km (1.8 miles)
Comments 1.2km to Whitworth Medical centre
Access to a local centre or convenience shop access within 1.5km (approximately 1 mile)
Comments 1.2km to supermarkets on Market Street
Access to a park or play area access within 1.5km (approximately 1 mile)
Comments 880m to football ground off John Street
Flood risk flood zone 1 or low surface water flood risk
Comments N/A
Ecological value located in a Biological Heritage Site, Local Geodiversity Site or Core Area or Stepping Stone areas
Comments Woodland stepping stone habitat (0.43ha). This area has been excluded from the area available for development. Woodland, grassland, wetland and heath corridor at north end of the site.
Recreational value presence of Public Rights Of Way or informal use
Recreational value comme East Lancashire Cycle Network goes through the site
Heritage assets site does not contain or adjoin a Listed Building and site is not within or adjoins a Conservation Area
Comments 210m to Church of St John the Evangelist - Listed Building Grade II
Landscape value low landscape impact
Comments Site is within the Settled Valleys character type
Land contamination potential contamination issues or known issues but capable of remediation
Comments
Mineral sterilisation if entirely within or partly within a Mineral Safeguarding Area or surface coal area
Comments May require further site investigation
Land instability if no known issues and situated in a low risk development area
Comments
Proximity to dangerous structures not within any HSE consultation zones

16 August 2018 Page 966 of 1050

Comments	
Bad neighbour si	ite in mixed-use area (employment and residential area)
Comments Reside	ential properties to the north, business to the south, wooded area to the west and river Spodden and vacant land to the east
Constraints due to	utilities no known utilities infrastructure on site
Comments	
	A CLUEVA DULITY

ACHIEVABILITY

Extra costs of development if some extra costs required

Comments Mitigation of ecological impact. Further assessment of land contamination required. Landscape screening to reduce noise/view form the employment site situated to the south.

Market are medium value market area (£170/sqm)

Comments

CONCLUSION

Availability summary Available now

Justification The landowner has expressed an interest to develop the site for housing. The site is considered available now.

Suitability summary Suitable now

The site is relatively flat and there is good vehicular access to the site. It is situated more than 5.5km to a strategic road but it has good access to public transport and local services. The site has some ecological value as it contains a Stepping Stone Woodland Habitat, as a consequence this part of the site has been excluded from the area available for development. Future development would need to retain the trees situated along the site's boundaries. The East Lancashire Cycleway goes through the site and should be maintained. There are potential land contamination that need to be further assessed. The site is situated in a mixed-use area, with an employment site to the north, proper screening is required to reduce view/noise from the employment site. The site can be developable in the short term provided that the constraints identified are adequately addressed.

Viability and achievability summary Achievable now

Justification There are extra costs associated with the development (mitigation of ecological impact, land contamination survey and potential remediation costs, screening from the employment site situated to the south of the site).

However, the site is situated in a medium value market area and it is considered to be viable.

The development is achievable in the short term.

Conclusion Deliverable in the next 5 years

Justification The site is available now and can become suitable for a residential development in the short term provided that the constraints identified (e.g. important ecological and recreational values due to the presence of a woodland and the East Lancashire Cycle Route) are adequately addressed. The development is considered viable and achievable in the short term. The number of dwellings has been reduced to allow protection of the woodland habitat.

16 August 2018 Page 967 of 1050

Delivery (next 5 years) 32 Delivery (6 to 10 years) 0 Delivery (11 to 15 years) 0

16 August 2018 Page 968 of 1050

GENERAL INFORMATION

Site Ref SHLAA16023 Most Recent Source Officer suggestion Site Gross Area (ha)	0.48
Site Name Site off Valley View, Shawforth	amino 8
Greenfield versus Brownfield Greenfield Designations None	
Site Location - Urban Area, Countryside or Green Belt Countryside adjoining the urban area	
Current Land Use Wooded area	
Characteristics of the site reducing the development area Wooded area	
Area available for development 0.11 Net Development Area (ha) 0.11 Density 30 dwellings per hectare	Crown Copyright. Licence no.: 100023294
Yield calculated 3 Yield proposed by applicant Current planning permission	
AVAILABILITY	
Land ownership multiple ownership	
Comments Partly in Public Ownersghip (LCC)	
Intentions of landowner intentions unknown or not willing to release the site	
Comments	
Legal constraints / ownership issues no legal or ownership constraints known	
Comments	
SUITABILITY	
Topography gradient present but can be mitigated	
Comments Quite steeply sloping	
Vehicular access good access or adjacent to road	
Comments Access off Valley View (steep road)	
Distance to strategic road network greater than 5.5km (approximately 3.5 miles)	
Comments Approximately 7.3km to A56/A58 junction	
Access by public transport high frequency bus service (half hourly or more frequent) within 400m (0.24 miles)	
Comments	
Access to primary school access within 1.5km (approximately 1 mile)	

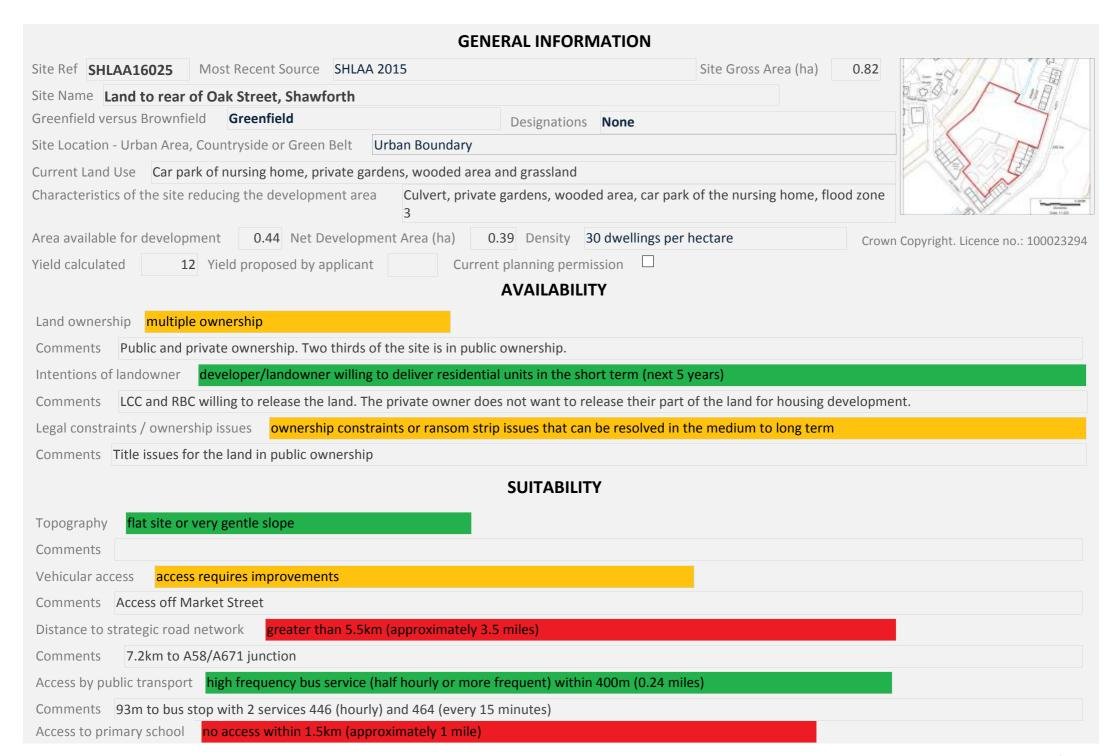
16 August 2018 Page 969 of 1050

Comments 860m to St John's primary school
Access to secondary school access within 5km (approximately 3 miles)
Comments 3.1km to Whitworth Community High School
Access to GP surgery access within 3km (1.8 miles)
Comments Approximately 2km to Whitworth Health Centre
Access to a local centre or convenience shop no access within 1.5km (approximately 1 mile)
Comments Approximately 2km to supermarket om Market Street
Access to a park or play area access within 300m (0.18 miles)
Comments 115m to Leavengreaves Playing Field
Flood risk flood zone 1 or low surface water flood risk
Comments N/A
Ecological value not located in or adjacent to a Biological Heritage Site, Local Geodiversity Site or Core Area or Stepping Stone areas
Comments
Recreational value presence of Public Rights Of Way or informal use
Recreational value comme Public right of way going through the site
Heritage assets site does not contain or adjoin a Listed Building and site is not within or adjoins a Conservation Area
Comments
Landscape value medium landscape impact
Comments A third of the site within the Settled Valleys and two thirds of the site within the Moorland Fringe character type
Land contamination no known issues
Comments
Mineral sterilisation not within a Mineral Safeguarding Area or surface coal area
Comments
Land instability if no known issues and situated in a low risk development area
Comments
Proximity to dangerous structures not within any HSE consultation zones
Comments

16 August 2018 Page 970 of 1050

Bad neighbour site in residential or retail area
Comments Residential properties to the north and east, woodland to the west and south
Constraints due to utilities no known utilities infrastructure on site
Comments
ACHIEVABILITY
Extra costs of development if some extra costs required
Comments Land engineering works to flatten the site. Vehicular access improvements
Market are medium value market area (£170/sqm)
Comments
CONCLUSION
Availability summary Available in medium to long term
Justification Land ownership unknown and intentions unknown. The site si not considered available now, but can become available in the long term.
Suitability summary Not suitable
Justification The site is largely covered by woodland, therefore the yield of the area available for development is below 5 dwellings. The site has also quite a steep gradient. It should not be included in the SHLAA.
Viability and achievability summary Achievable in medium to long term
Justification
Conclusion Not developable or not to be included in the SHLAA
The site is largely covered by woodland, therefore the yield of the area available for development is below 5 dwellings. The site should not be included in the SHLAA.
Delivery (next 5 years) 0 Delivery (6 to 10 years) 0 Delivery (11 to 15 years) 0

16 August 2018 Page 971 of 1050



16 August 2018 Page 972 of 1050

Comments Britannia Community primary School - 1.9km
Access to secondary school access within 5km (approximately 3 miles)
Comments Whitworth Community High School - 2.2km
Access to GP surgery access within 3km (1.8 miles)
Comments 1.6km
Access to a local centre or convenience shop no access within 1.5km (approximately 1 mile)
Comments 1.7km to the Co-operative shop
Access to a park or play area access within 300m (0.18 miles)
Comments 50m to Leavengreaves playing pitch on the other side of Oak Street
Flood risk more than 50% in flood zone 2 or affected by medium surface water flood risk, or more than 10% in flood zone 3 or affected by high surface water flood risk
Comments More than 50% of the site is within flood zone risk 2 and affected by high risk of surface water flooding.
Ecological value not located in or adjacent to a Biological Heritage Site, Local Geodiversity Site or Core Area or Stepping Stone areas
Comments
Recreational value presence of Public Rights Of Way or informal use
Recreational value comme Informal use, especially for football
Heritage assets site does not contain or adjoin a Listed Building and site is not within or adjoins a Conservation Area
Comments
Landscape value low landscape impact
Comments Site within Settled Valleys
Land contamination potential contamination issues or known issues but capable of remediation
Comments Potential contamination issues to the east of the site
Mineral sterilisation not within a Mineral Safeguarding Area or surface coal area
Comments
Land instability if no known issues and situated in a low risk development area
Comments
Proximity to dangerous structures not within any HSE consultation zones

16 August 2018 Page 973 of 1050

Comments
Bad neighbour site in residential or retail area
Comments Surrounded by residential properties
Constraints due to utilities presence of utilities infrastructure on site that can affect development
Comments Presence of sewers on site. There is also a culvert, but it has been excluded from the development area.
ACHIEVABILITY
Extra costs of development if some extra costs required
Comments Flood risk mitigation. Land contamination assessment.
Market are medium value market area (£170/sqm)
Comments
CONCLUSION
Availability summary Available now
Justification The part of the site owned by public bodies can become available for development in the short to medium term. The part of the site in private ownership is not available.
Suitability summary Not suitable
The site is situated far away from a strategic road network, however, it has good access to public transport. No local services are accessible by walking except the playground area, so future residents will depend on the bus or private car to access services. More than 50% of the site is in flood zone 2 and the whole site is affected by high risk of surface water flooding (1 in a 30 years event). The draft SFRA recommends the withdrawal of the site due to surface water flooding. There are potential contamination issues that would need to be further assessed. The site appears to be informally used for recreation, however Leavengreave playing pitch is situated close to the site on the other side of Oak Street. The site is not suitable for housing development or for use as a Gypsies and Travelelrs transit pitch due to the high level of surface water flooding.
Viability and achievability summary Achievable now
Justification There are extra costs associated with the development of the site, however since the site is in a medium market area it is considered to be viable. The site is considered to be achievable in the short term.
Conclusion Not developable or not to be included in the SHLAA
Justification The site is not developable due to the high risk of surface water flooding.
Delivery (next 5 years) 0 Delivery (6 to 10 years) 0 Delivery (11 to 15 years) 0

16 August 2018 Page 974 of 1050

GENERAL INFORMATION

Site Ref SHLAA16026 Most Recent Source Officer suggestion Site Gross	Area (ha)	1.16
Site Name Land south of Quarry Street, Shawforth		_ P-4-3
Greenfield versus Brownfield Split greenfield and brownfield Designations None		
Site Location - Urban Area, Countryside or Green Belt Green Belt adjoining the urban area		1 2 8 8
Current Land Use Garage colony, grassland and wooded area		0 2 2 6 0
Characteristics of the site reducing the development area Wooded areas		in the second
Area available for development 0.53 Net Development Area (ha) 0.53 Density 30 dwellings per hectare		Crown Copyright. Licence no.: 100023294
Yield calculated 16 Yield proposed by applicant Current planning permission		
AVAILABILITY		
Land ownership multiple ownership		
Comments Partly in public ownership (LCC) (approximately 25%)		
Intentions of landowner intentions unknown or not willing to release the site		
Comments		
Legal constraints / ownership issues no legal or ownership constraints known		
Comments		
SUITABILITY		
Topography gradient present but can be mitigated		
Comments		
Vehicular access good access or adjacent to road		
Comments Access off Old Lane. The lane is within a medium risk area of surface water flooding.		
Distance to strategic road network greater than 5.5km (approximately 3.5 miles)		
Comments 7.7km to A58 /A671 junction		
Access by public transport high frequency bus service (half hourly or more frequent) within 400m (0.24 miles)		
Comments 360m to bus stop with 2 services 446 (hourly) and 464 (every 15 minutes)		
Access to primary school access within 1.5km (approximately 1 mile)		

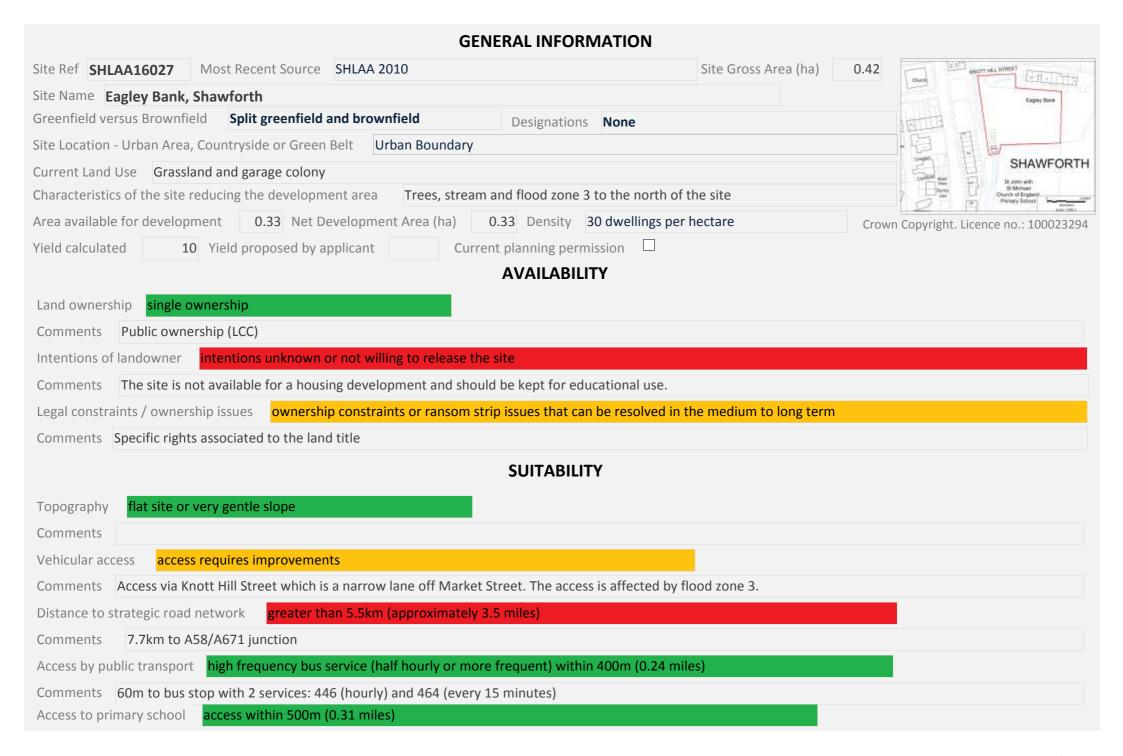
16 August 2018 Page 975 of 1050

Comments 530m to St John's with St Michael Church of England Primary School
Access to secondary school access within 5km (approximately 3 miles)
Comments 3.4km to Whitworth Community High School
Access to GP surgery access within 3km (1.8 miles)
Comments 2.3km to Whitworth Medical centre
Access to a local centre or convenience shop no access within 1.5km (approximately 1 mile)
Comments 2.3km to The Co-operative shop on Market Street
Access to a park or play area access within 1.5km (approximately 1 mile)
Comments 355m to Knowsley Crescent play area
Flood risk flood zone 1 or low surface water flood risk
Comments Surface water flood risk on the roads and lanes surrounding the site
Ecological value not located in or adjacent to a Biological Heritage Site, Local Geodiversity Site or Core Area or Stepping Stone areas
Comments
Recreational value presence of Public Rights Of Way or informal use
Recreational value comme Cycleway to run along the western boundary of the site
Heritage assets site does not contain or adjoin a Listed Building and site is not within or adjoins a Conservation Area
Comments
Landscape value low landscape impact
Comments Site within Settled valleys
Land contamination potential contamination issues or known issues but capable of remediation
Comments Potential land contamination
Mineral sterilisation if entirely within or partly within a Mineral Safeguarding Area or surface coal area
Comments May require further site investigation
Land instability if no known issues and situated in a low risk development area
Comments
Proximity to dangerous structures not within any HSE consultation zones
Comments

16 August 2018 Page 976 of 1050

Bad neighbour site in residential or retail area
Comments Residential properties to the east, north and south, wooded area to the west
Constraints due to utilities presence of utilities infrastructure on site that can affect development
Comments Utilities constraints in the vicinity of the site.
ACHIEVABILITY
Extra costs of development if some extra costs required
Comments Land contamination survey required.
Market are medium value market area (£170/sqm)
Comments
CONCLUSION
Availability summary Available in medium to long term
Justification The landownership is unknown and the intentions of the landowners are unknown. The site is not available now, but can become available in the long term.
Suitability summary Suitable now
The site is situated far away from a strategic road network but has good access to public transport. Local services like primary school and play area are accessible by foot, however other services like secondary school, GP surgery and local centres are further away and can be accessed by public transport. There is potential land contamination and further assessment is required. The site is considered to be suitable provided that land contamination is appropriately mitigated.
Viability and achievability summary Achievable now
Justification Extra costs for land contamination assessment and potential remediation. The site is in a medium market value area and is considered to be viable. The site is achievable in the short term.
Conclusion Developable in the medium to long term (within 6 to 10 years, or after 10 years)
Justification The site is achievable and suitable in the short term, but is not available now. The site can become available in the long term.
Delivery (next 5 years) 0 Delivery (6 to 10 years) 0 Delivery (11 to 15 years) 19

16 August 2018 Page 977 of 1050



16 August 2018 Page 978 of 1050

Comments 300m to St John's with St Michael Church of England Primary School
Access to secondary school access within 5km (approximately 3 miles)
Comments 3.5km to Whitworth Community High School
Access to GP surgery access within 3km (1.8 miles)
Comments 2.4km to Whitworth medical centre
Access to a local centre or convenience shop no access within 1.5km (approximately 1 mile)
Comments 2.4km to the Co-operative shop on Market Street
Access to a park or play area access within 1.5km (approximately 1 mile)
Comments 550m to play area off Knowsley Crescent
Flood risk more than 50% in flood zone 2 or affected by medium surface water flood risk, or more than 10% in flood zone 3 or affected by high surface water flood risk
Comments Small part of the site in flood zone 3 but has been excluded from the net development area. A third of the site is in flood zone 2 and more than 10% of the site at high risk of surface water flooding.
Ecological value not located in or adjacent to a Biological Heritage Site, Local Geodiversity Site or Core Area or Stepping Stone areas
Comments N/A
Recreational value no recreational value
Recreational value comme
Heritage assets site does not contain or adjoin a Listed Building and site is not within or adjoins a Conservation Area
Comments
Landscape value low landscape impact
Comments settled valley landscape character type
Land contamination potential contamination issues or known issues but capable of remediation
Comments
Mineral sterilisation if entirely within or partly within a Mineral Safeguarding Area or surface coal area
Comments May require further site investigation
Land instability if no known issues and situated in a low risk development area
Comments
Proximity to dangerous structures not within any HSE consultation zones

16 August 2018 Page 979 of 1050

Comments
Bad neighbour site in residential or retail area
Comments Residential properties to the north and west, school to the south and grassland to the east
Constraints due to utilities presence of utilities infrastructure on site that can affect development
Comments Utilities constraints in the vicinity of the site.
ACHIEVABILITY
Extra costs of development if significant extra costs required
Comments Flood mitigation. Site needs to pass the Exception Test. Access improvements. Land contamination survey required.
Market are medium value market area (£170/sqm)
Comments
CONCLUSION
Availability summary Not available
Justification The landowner does not want to release the site for housing development.
Suitability summary Suitable in medium to long term
Part of the site is within flood zone 3 (including the access) and part is within flood zone 2. The part within flood zone 3 has been excluded from the area available for development. The site is further than 5.5km / 3.5 miles from a strategic road but it has good access to public transport. Local services are within walking distance or can be access by public transport. Land contamination survey needed. Adequate mitigation need to be in place for the site to become suitable for housing development. The site is considered suitable in the medium term.
Viability and achievability summary Achievable now
Justification There are significant extra costs associated with the development of the site, however the site is in a medium market value area and is considered to be viable. The development is considered to be achievable in the short term.
Conclusion Not developable or not to be included in the SHLAA
Justification The site is not available for a housing development, as the landowner wants to retain the use of the site for educational purposes in relation with the school. The site is not developable.
Delivery (next 5 years) 0 Delivery (6 to 10 years) 0 Delivery (11 to 15 years) 0

16 August 2018 Page 980 of 1050

GENERAL INFORMATION

Site Ref SHLAA16028 Most Recent Source Officer suggestion	Site Gross Area (ha)	2.6
Site Name Land north of Knott Hill (west of Winterbutt Lee), Shawforth		
Greenfield versus Brownfield Greenfield Designations None		000 00
Site Location - Urban Area, Countryside or Green Belt Green Belt adjoining the urban area		
Current Land Use Grassland and grazing land		
Characteristics of the site reducing the development area Flood zone 3 and trees to the west of the	e site	
Area available for development 2.27 Net Development Area (ha) 1.7 Density 30 dwellin	ngs per hectare	Crown Copyright. Licence no.: 100023294
Yield calculated 51 Yield proposed by applicant Current planning permission		
AVAILABILITY		
Land ownership multiple ownership		
Comments Private ownership		
Intentions of landowner intentions unknown or not willing to release the site		
Comments Intentions unknown		
Legal constraints / ownership issues ownership constraints or ransom strip issues that can be resolved.	ved in the medium to long term	
Comments Rights associated with the land title		
SUITABILITY		
Topography gradient present but can be mitigated		
Comments		
Vehicular access access requires improvements		
Comments Potential access off Knott Hill Street which is a narrow lane and at risk of flooding (flood lane leading to a track.	zone 3). Potential access off Free	eholds Road, which is also a narrow
Distance to strategic road network greater than 5.5km (approximately 3.5 miles)		
Comments 8.2km to A58 / A671 junction		
Access by public transport high frequency bus service (half hourly or more frequent) within 400m (0.	.24 miles)	
Comments 270m to bus stop with two services: 446 (hourly) and 464 (every 15 minutes)		
Access to primary school access within 1.5km (approximately 1 mile)		

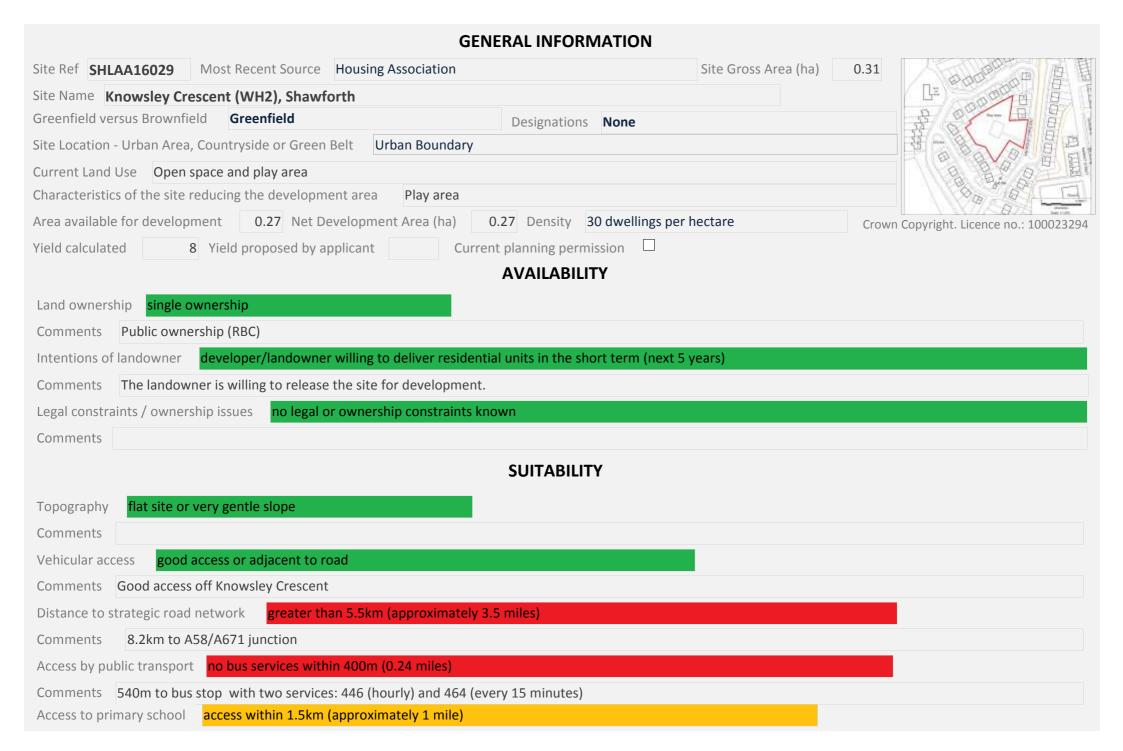
16 August 2018 Page 981 of 1050

Comments 825m to St John's with St Michael Church of England Primary School
Access to secondary school access within 5km (approximately 3 miles)
Comments 4km to Whitworth Community High School
Access to GP surgery access within 3km (1.8 miles)
Comments 2.9km to Whitworth Medical centre
Access to a local centre or convenience shop no access within 1.5km (approximately 1 mile)
Comments 2.9km to shops on Market Street
Access to a park or play area access within 1.5km (approximately 1 mile)
Comments 1km to Knowsley Crescent play area
Flood risk less than 50% in flood zone 2 or affected by medium surface water flood risk
Parts of the site are within flood zone 3 and 2 have been excluded from the net development area. A small part of the site is affected by medium surface water flooding.
Ecological value not located in or adjacent to a Biological Heritage Site, Local Geodiversity Site or Core Area or Stepping Stone areas
Comments N/A
Recreational value presence of Public Rights Of Way or informal use
Recreational value comme Footpath outside the site boundary to the north
Heritage assets site within or adjoins a Conservation Area
Comments
Landscape value low landscape impact
Comments Site within Settled Valleys landscape character type
Land contamination potential contamination issues or known issues but capable of remediation
Comments Potential contamination in a small area to the north of the site
Mineral sterilisation if entirely within or partly within a Mineral Safeguarding Area or surface coal area
Comments May require further site investigation
Land instability if no known issues and situated in a low risk development area
Comments
Proximity to dangerous structures not within any HSE consultation zones

16 August 2018 Page 982 of 1050

Comments	
Bad neighbo	ur site in residential or retail area
Comments	Residential properties to the west and south, farm and farmland to the east, grassland to the north
Constraints of	due to utilities no known utilities infrastructure on site
Comments	
	ACHIEVABILITY
Extra costs of	development if some extra costs required
Comments I	mprovement of the access. Surface water flood risk mitigation. Land contamination assessment.
Market are	medium value market area (£170/sqm)
Comments	
	CONCLUSION
Availability su	ummary Available in medium to long term
Justification	The site is in multiple ownership and the intentions of the landowners are unknown. The site is considered available in the long term.
Suitability sur	mmary Suitable in medium to long term
Justification	The site requires improvements for vehicle access. There is potential land contamination so further assessment is required. The site is more than 5.5km / 3.5 miles away from a strategic road network, but it has good access to public transport. Local services are accessible by public transport. A small pocket of land is at medium risk of surface water flooding, thus adequate mitigation will be needed. The site is considered suitable in the medium term.
Viability and	achievability summary Achievable now
Justification	The site is considered viable. There are some extra costs associated with the development of the site, however the site is within a medium market value area. The development can be achievable in the short term.
Conclusion	Developable in the medium to long term (within 6 to 10 years, or after 10 years)
Justification	The site is considered to be achievable in the short term, however the site is considered suitable in the medium term based on the constraints identified and available in the long term. Overall, the site is developable in the long term.
Delivery (nex	t 5 years) 0 Delivery (6 to 10 years) 0 Delivery (11 to 15 years) 51

16 August 2018 Page 983 of 1050



16 August 2018 Page 984 of 1050

Comments 750m to St John's with St Michael Church of England Primary School
Access to secondary school access within 5km (approximately 3 miles)
Comments 3.7km to Whitworth Community High School
Access to GP surgery access within 3km (1.8 miles)
Comments 2.6km to Whitworth Medical Centre
Access to a local centre or convenience shop no access within 1.5km (approximately 1 mile)
Comments 2.6km to shops on Market Street
Access to a park or play area access within 300m (0.18 miles)
Comments Adjacent to play area
Flood risk flood zone 1 or low surface water flood risk
Comments N/A
Ecological value not located in or adjacent to a Biological Heritage Site, Local Geodiversity Site or Core Area or Stepping Stone areas
Comments N/A
Recreational value site within or contains park, play area or playing pitch currently in use
Recreational value comme Site contains a play area that should be maintained. The surrounding area forms part of the play area according to the open space map.
Heritage assets site does not contain or adjoin a Listed Building and site is not within or adjoins a Conservation Area
Comments
Landscape value low landscape impact
Comments Site within Settled Valleys landscape character type
Land contamination potential contamination issues or known issues but capable of remediation
Comments
Mineral sterilisation if entirely within or partly within a Mineral Safeguarding Area or surface coal area
Comments May require further site investigation
Land instability if no known issues and situated in a low risk development area
Comments
Proximity to dangerous structures not within any HSE consultation zones
Comments

16 August 2018 Page 985 of 1050

Bad neighbour site in residential or retail area
Comments Residential area
Constraints due to utilities presence of utilities infrastructure on site that can affect development
Comments Sewers present on site.
ACHIEVABILITY
Extra costs of development if some extra costs required
Comments Further assessment needed regarding land contamination.
Market are medium value market area (£170/sqm)
Comments
CONCLUSION
Availability summary Available now
Justification The landowner has expressed an interest in developing the site for housing.
Suitability summary Suitable in medium to long term
The site contains a children play area that should be maintained as part of the development. The surrounding area will be lost as a recreational space for existing residents. The site is situated more than 5.5km/3.5 miles away from a strategic network and has no access within 400m to public transport. The closest bus stop is situated within 540m. Local services are not all within walking distances but are accessible via public transport. There is potential land contamination that should be further assessed. The site is considered suitable in the long term.
Viability and achievability summary Achievable now
Justification Further assessment is required regarding land contamination. The site is considered to be viable. The development is considered achievable in the short term.
Conclusion Developable in the medium to long term (within 6 to 10 years, or after 10 years)
Justification The site is available now and the development is achievable now, however the site is not considered suitable now. If it can be shown that the recreational value of the site for the local community is surplus to requirement, then the site can become suitable. The site is considered developable in the long term.
Delivery (next 5 years) 0 Delivery (6 to 10 years) 0 Delivery (11 to 15 years) 8

16 August 2018 Page 986 of 1050

GENERAL INFORMATION

Site Ref SHLAA16030 Most Recent Source Officer suggestion	Site Gross Area (ha) 1.37
Site Name Playing field north of Knowsley Crescent, Shawforth	Site Gross Area (IIa)
Greenfield versus Brownfield Greenfield Designations None	
Site Location - Urban Area, Countryside or Green Belt Green Belt adjoining the urban area	
Current Land Use Grazing land and playing field	R. C. Colonia
Characteristics of the site reducing the development area None	80030000 GB
Area available for development 1.37 Net Development Area (ha) 1.23 Density 30 dwelling	ngs per hectare Crown Copyright. Licence no.: 100023294
Yield calculated 37 Yield proposed by applicant Current planning permission	
AVAILABILITY	
Land ownership multiple ownership	
Comments Former playing field and former railway line in public ownership. Field to the north in u	inknown ownership
Intentions of landowner developer/landowner willing to deliver residential units in the short term	·
Comments The former playing field is available for development. The former railway line will form	
Legal constraints / ownership issues no legal or ownership constraints known	part of the valley of Stone cycleway.
Comments Comments	
SUITABILITY	
Topography gradient present but can be mitigated	
Comments	
Vehicular access a major constraint and significant new infrastructure is required	
Comments Access off Old Lane is poor as it is a single narrow lane. Potential access can be created	off Knowsley Crescent along the cycle lane.
Distance to strategic road network greater than 5.5km (approximately 3.5 miles)	
Comments 8.2km to A58 / A671 junction	
Access by public transport no bus services within 400m (0.24 miles)	
Comments 520m to bus stop with two services: 446 (hourly) and 464 (every 15 minutes)	
Access to primary school access within 1.5km (approximately 1 mile)	

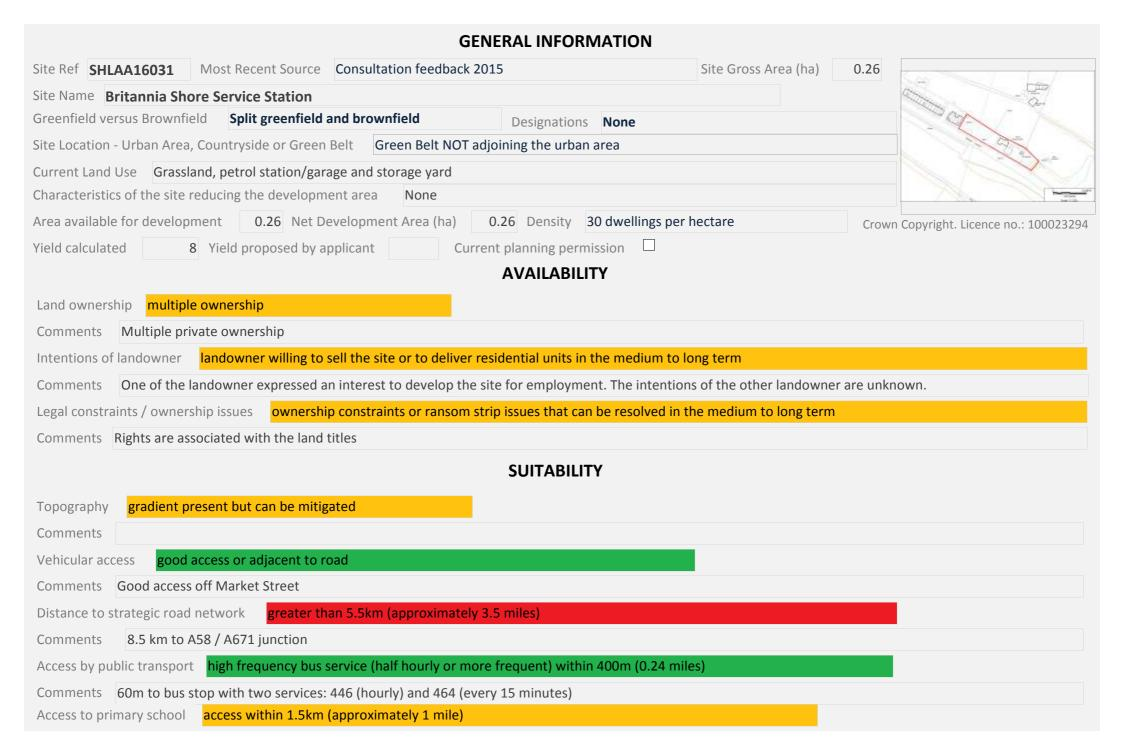
16 August 2018 Page 987 of 1050

Comments 770m to St John's with St Michael Church of England Primary School
Access to secondary school access within 5km (approximately 3 miles)
Comments 3.7km to Whitworth Community High School
Access to GP surgery access within 3km (1.8 miles)
Comments 2.7km to Whitworth Medical centre
Access to a local centre or convenience shop no access within 1.5km (approximately 1 mile)
Comments 2.7km to shops on Market Street
Access to a park or play area access within 300m (0.18 miles)
Comments play area within 150m
Flood risk flood zone 1 or low surface water flood risk
Comments N/A
Ecological value not located in or adjacent to a Biological Heritage Site, Local Geodiversity Site or Core Area or Stepping Stone areas
Comments Taddy Lodge Biological Heritage Centre within 100m
Recreational value presence of Public Rights Of Way or informal use
Recreational value comme Playing field not designated but likely to be used informally
Heritage assets site does not contain or adjoin a Listed Building and site is not within or adjoins a Conservation Area
Comments
Landscape value low landscape impact
Comments Site within Settled Valleys landscape character type
Land contamination potential contamination issues or known issues but capable of remediation
Comments
Mineral sterilisation if entirely within or partly within a Mineral Safeguarding Area or surface coal area
Comments May require further site investigation
Land instability if no known issues and situated in a low risk development area
Comments
Proximity to dangerous structures not within any HSE consultation zones
Comments

16 August 2018 Page 988 of 1050

Bad neighbour site in residential or retail area
Comments Residential properties and farm to the south, woodland to the north, grassland to the west, dismantled railway and market street to the east
Constraints due to utilities no known utilities infrastructure on site
Comments
ACHIEVABILITY
Extra costs of development if some extra costs required
Comments New access required off Knowsley Crescent or improvement of access via Old Lane.
Market are medium value market area (£170/sqm)
Comments
CONCLUSION
Availability summary Available now
Justification Part of the site is in single public ownership and is available for development.
Suitability summary Suitable in medium to long term
Access is a constraint and needs to be improved. The site is situated more than 5.5km / 3.5 miles from strategic road and there is no bus service within 400m / 0.2 miles. However, the closest bus stop situated within 520m can be access by walk. Local services can be accessed via public transport. The site contains a playing field that is not designated but informally used. There are potential land contamination issues so further assessment is required. The site is considered to be suitable for a residential scheme if the constraints such as the access and land contamination are addressed.
Viability and achievability summary Achievable now
Justification Extra costs are associated with the development such as improvement of the access and land contamination assessment. The site is situated in a medium market value area, therefore the development is considered viable. The development is thought to be achievable in the short term.
Conclusion Developable in the medium to long term (within 6 to 10 years, or after 10 years)
Justification Part of the site is available and achievable in the short term. However furtehr works is requirede in terms of access improvement and land contamination survey to make the site suitable for a residential development.
Delivery (next 5 years) 0 Delivery (6 to 10 years) 37 Delivery (11 to 15 years) 0

16 August 2018 Page 989 of 1050



16 August 2018 Page 990 of 1050

Comments within 800m to Bacup Britannia Community Primary School
Access to secondary school access within 5km (approximately 3 miles)
Comments within 4.4 km (approx. 3 miles) to Whitworth Community High School
Access to GP surgery access within 3km (1.8 miles)
Comments 2.5km to Irwell Medical Practice
Access to a local centre or convenience shop no access within 1.5km (approximately 1 mile)
Comments 2.4km to Bacup town centre
Access to a park or play area access within 1.5km (approximately 1 mile)
Comments within 800m to play area of Bacup Britannia Community Primary School
Flood risk flood zone 1 or low surface water flood risk
Comments N/A
Ecological value not located in or adjacent to a Biological Heritage Site, Local Geodiversity Site or Core Area or Stepping Stone areas
Comments N/A
Recreational value no recreational value
Recreational value comme
Heritage assets site does not contain or adjoin a Listed Building and site is not within or adjoins a Conservation Area
Comments Old House Farmhouse Listed Building Grade II within 100m
Landscape value low landscape impact
Comments Site within Settled Valleys landscape character type
Land contamination potential contamination issues or known issues but capable of remediation
Comments Potential contamination associated with garage use (petrol tank) and mine
Mineral sterilisation if entirely within or partly within a Mineral Safeguarding Area or surface coal area
Comments May require further site investigation
Land instability if severe instability issues or entirely or partly within a high risk development area
Comments May require further site investigation or a coal mining risk assessment
Proximity to dangerous structures not within any HSE consultation zones
Comments

16 August 2018 Page 991 of 1050

Bad neighbour site in residential or retail area
Comments Grassland to the north and east, woodland to the south opposite the road, and residential properties to the west
Constraints due to utilities no known utilities infrastructure on site
Comments
ACHIEVABILITY
Extra costs of development if some extra costs required
Comments Further assessment required regarding land contamination, land instability (proximity to a disused mine). A coal risk assessment is needed.
Market are medium value market area (£170/sqm)
Comments
CONCLUSION
Availability summary Not available
Justification Part of the site is available, but the landowner has expressed an interest to develop the site for employment. The intentions of the other landowners are unknown. The site is not considered to be available for housing development.
Suitability summary Suitable in medium to long term
The slope would require land engineering prior to development. The site is more than 5.5km / 3.5 miles away from a strategic road network, however there is good access to a quality bus service. A primary school and a open space are accessible by walk while the other services are accessible using public transport. There are potential issues regarding land contamination and land stability that will need to be further assessed. A coal risk assessment is also required. The construction of a new 225m2 industrial unit for MOT bay and workshop was refused (2008/0780) due to the location of the site within the Countryside and the Green Belt. The site is considered suitable for housing development in the medium term providing that the constraints identified have been adequately addressed.
Viability and achievability summary Achievable now
Extra costs are associated with the development of the site (e.g. land contamination and land stability surveys), however the site is situated in a medium market value area so the development is considered viable. The development is achievable in the short term.
Conclusion Not developable or not to be included in the SHLAA
Justification The site is not available for housing development as one of the landowners expressed an interest to develop the site for employment. The site is not considered developable for housing development.
Delivery (next 5 years) 0 Delivery (6 to 10 years) 0 Delivery (11 to 15 years) 0

16 August 2018 Page 992 of 1050

GENERAL INFORMATION

Site Ref SHLAA16032 Most Recent Source Officer suggestion Site Gross Area (ha) 0.53
Site Name Land at Tough Gate, Britannia
Greenfield versus Brownfield Greenfield Designations None
Site Location - Urban Area, Countryside or Green Belt Green Belt adjoining the urban area Green Belt adjoining the urban area
Current Land Use Small holding/ farmland, woodland and access road to several farms
Characteristics of the site reducing the development area Wooded area
Area available for development 0.44 Net Development Area (ha) 0.39 Density 30 dwellings per hectare Crown Copyright. Licence no.: 100023294
Yield calculated 12 Yield proposed by applicant Current planning permission
AVAILABILITY
Land ownership single ownership
Comments Private ownership
Intentions of landowner intentions unknown or not willing to release the site
Comments Intentions unknown
Legal constraints / ownership issues ownership constraints or ransom strip issues that can be resolved in the medium to long term
Comments Rights associated to the land title
SUITABILITY
Topography flat site or very gentle slope
Comments
Vehicular access a major constraint and significant new infrastructure is required
Comments Access via Tong Lane is poor as it is a single narrow cobbled lane
Distance to strategic road network greater than 5.5km (approximately 3.5 miles)
Comments 9.9km to A56 / A682 junction
Access by public transport high frequency bus service (half hourly or more frequent) within 400m (0.24 miles)
Comments Within 20m to bus stop with two services: 446 (hourly) and 464 (every 15 minutes)
Access to primary school access within 500m (0.31 miles)

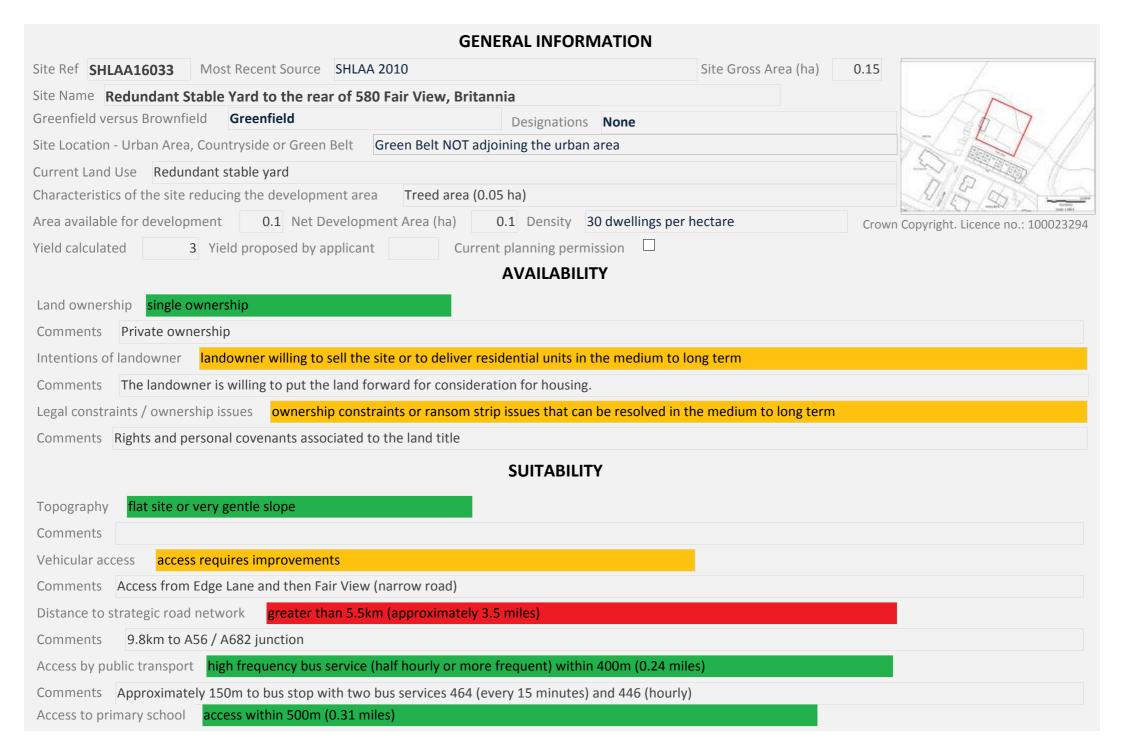
16 August 2018 Page 993 of 1050

Comments within 500m to Bacup Britannia Community Primary School
Access to secondary school access within 5km (approximately 3 miles)
Comments 4.4km to Fearns High School and 4.7km to Whitworth High School
Access to GP surgery access within 3km (1.8 miles)
Comments 2.2km to Irwell Medical Centre
Access to a local centre or convenience shop no access within 1.5km (approximately 1 mile)
Comments 2.1km to Bacup Town Centre
Access to a park or play area access within 1.5km (approximately 1 mile)
Comments within 500m to play area at Bacup Britannia Community Primary School
Flood risk flood zone 1 or low surface water flood risk
Comments N/A
Ecological value not located in or adjacent to a Biological Heritage Site, Local Geodiversity Site or Core Area or Stepping Stone areas
Comments N/a
Recreational value no recreational value
Recreational value comme
Heritage assets site does not contain or adjoin a Listed Building and site is not within or adjoins a Conservation Area
Comments
Landscape value low landscape impact
Comments Site within Settled Valleys landscape character type
Land contamination potential contamination issues or known issues but capable of remediation
Comments
Mineral sterilisation if entirely within or partly within a Mineral Safeguarding Area or surface coal area
Comments May require further site investigation
Land instability if no known issues and situated in a low risk development area
Comments
Proximity to dangerous structures not within any HSE consultation zones
Comments

16 August 2018 Page 994 of 1050

Bad neighbour site in residential or retail area
Comments Residential properties to the south and west, grassland to the north and east
Constraints due to utilities presence of utilities infrastructure on site that can affect development
Comments Sewers present on site
ACHIEVABILITY
xtra costs of development if some extra costs required
comments Access improvement (widening of Tong lane), further assessment regarding potential land contamination.
Narket are medium value market area (£170/sqm)
Comments
CONCLUSION
vailability summary Available in medium to long term
The site is not currently available as the intentions of the landowner are unknown. The site considered to be available in the long term.
uitability summary Suitable in medium to long term
The access is not currently suitable for a housing development and would require improvements. The site is situated more than 5.5km / 3.5 miles from a strategic road but has good access to public transport. The primary school and play area are located within walking distance, and the other local services can be accessed via public transport. There is potential land contamination that need to be further assessed. The site is considered suitable in the medium term if the constraints can be appropriately addressed.
fiability and achievability summary Achievable now
Extra costs are associated with the development of the site (e.g. access improvement, further assessment required regarding land contamination). The site is situated in a medium market value area, therefore the site is considered to be viable. The development is though to be achievable in the short term.
Conclusion Developable in the medium to long term (within 6 to 10 years, or after 10 years)
The site can become available in the long term, and suitable in the medium term once the constraints identified have been adequately addressed. The development is considered to be viable and achievable in the short term. Overall, the site can become development in the long term.
Delivery (next 5 years) 0 Delivery (6 to 10 years) 0 Delivery (11 to 15 years) 12

16 August 2018 Page 995 of 1050



16 August 2018 Page 996 of 1050

Comments within 380m to Bacup Britannia Primary School
Access to secondary school access within 5km (approximately 3 miles)
Comments 4.3km to Fearns Community Sports College
Access to GP surgery access within 3km (1.8 miles)
Comments 2.1km to Irwell Medical Practice
Access to a local centre or convenience shop access within 1.5km (approximately 1 mile)
Comments 565m to Britannia Post Office / convenience store
Access to a park or play area access within 1.5km (approximately 1 mile)
Comments within 380m to play area at Bacup Britannia Primary School
Flood risk flood zone 1 or low surface water flood risk
Comments Part of the site within low risk of surface water flooding
Ecological value not located in or adjacent to a Biological Heritage Site, Local Geodiversity Site or Core Area or Stepping Stone areas
Comments None
Recreational value no recreational value
Recreational value comme
Heritage assets site does not contain or adjoin a Listed Building and site is not within or adjoins a Conservation Area
Comments
Landscape value low landscape impact
Comments Site within Settled Valleys landscape character type
Land contamination no known issues
Comments
Mineral sterilisation if entirely within or partly within a Mineral Safeguarding Area or surface coal area
Comments May require further site investigation
Land instability if no known issues and situated in a low risk development area
Comments
Proximity to dangerous structures not within any HSE consultation zones
Comments

16 August 2018 Page 997 of 1050

Bad neighbour site in residential or retail area			
Comments Residential area to the south, surrounded by grassland and wooded area			
Constraints due to utilities no known utilities infrastructure on site			
Comments			
ACHIEVABILITY			
Extra costs of development if some extra costs required			
Comments Vehicular access improvements.			
Market are medium value market area (£170/sqm)			
Comments			
CONCLUSION			
Availability summary Available now			
Justification The landowner wishes the land to be put forward fro consideration for a housing development. The site is considered available for housing.			
Suitability summary Not suitable			
The access would need to received approval from LCC highways. The site is situated far away from strategic road network (9.8 km / 6 miles). The site has however good access to a quality bus route (service 464). A primary school and play area are available within walking distances, while other services are situated further away (e.g. secondary school, GP surgery and local shop) but can be accessed by public transport. Considering a density of 30 dwellings per hectare, 3 dwellings can be built on the site which is below the 5 dwellings thereshold for sites to be considerd in the SHLAA. The site should therefore not be included in the SHLAA.			
Viability and achievability summary Achievable in medium to long term			
Justification There are extra costs involved regarding the improvement of vehicular access, however the site is within a medium value market area therefore the development is considered viable. No developer has expressed an interest in the site therefore the delivery is likely to be within the medium to long term.			
Conclusion Not developable or not to be included in the SHLAA			
Justification The site is too small and would deliver less than 5 dwellings. Therefore the site should not be included in the SHLAA.			
Delivery (next 5 years) 0 Delivery (6 to 10 years) 0 Delivery (11 to 15 years) 0			

16 August 2018 Page 998 of 1050

GENERAL INFORMATION

Site Ref SHLAA16034 Most Recent Source Officer suggestion	Site Gross Area (ha) 1.16	9A /
Site Name Land to the back of Britannia School and to the north of Warren Drive	23	
Greenfield versus Brownfield Greenfield Designations None	9/	
Site Location - Urban Area, Countryside or Green Belt Green Belt adjoining the urban area		
Current Land Use Grassland		-9 6 300
Characteristics of the site reducing the development area	CONTROL OF THE PROPERTY OF THE	Trocker B
Area available for development 1.06 Net Development Area (ha) 0.95 Density 30 dwelli	ngs per hectare Crown Copyi	right. Licence no.: 10002329
Yield calculated 28 Yield proposed by applicant Current planning permission		
AVAILABILITY		
Land ownership multiple ownership		
Comments Private ownership and ownership unknown		
Intentions of landowner intentions unknown or not willing to release the site		
Comments The landowner owning the northern part of the site is potentially interested in releasing remaining landowners are unknown.	g the site for housing (call received 29.11.2016).	. The intentions of the
Legal constraints / ownership issues no legal or ownership constraints known		
Comments		
SUITABILITY		
Tonography flat site or your gentle slane		
Topography flat site or very gentle slope		
Comments		
Vehicular access access requires improvements		
Access off Tong Lane is poor as it is a narrow lane		
Distance to strategic road network greater than 5.5km (approximately 3.5 miles)		
Comments 9.7km to A56 / A682 junction		
Access by public transport high frequency bus service (half hourly or more frequent) within 400m (0).24 miles)	
Comments within 130m to bus stop with two bus services 464 (every 15 minutes) and 446 (hourly)		
Access to primary school access within 500m (0.31 miles)		

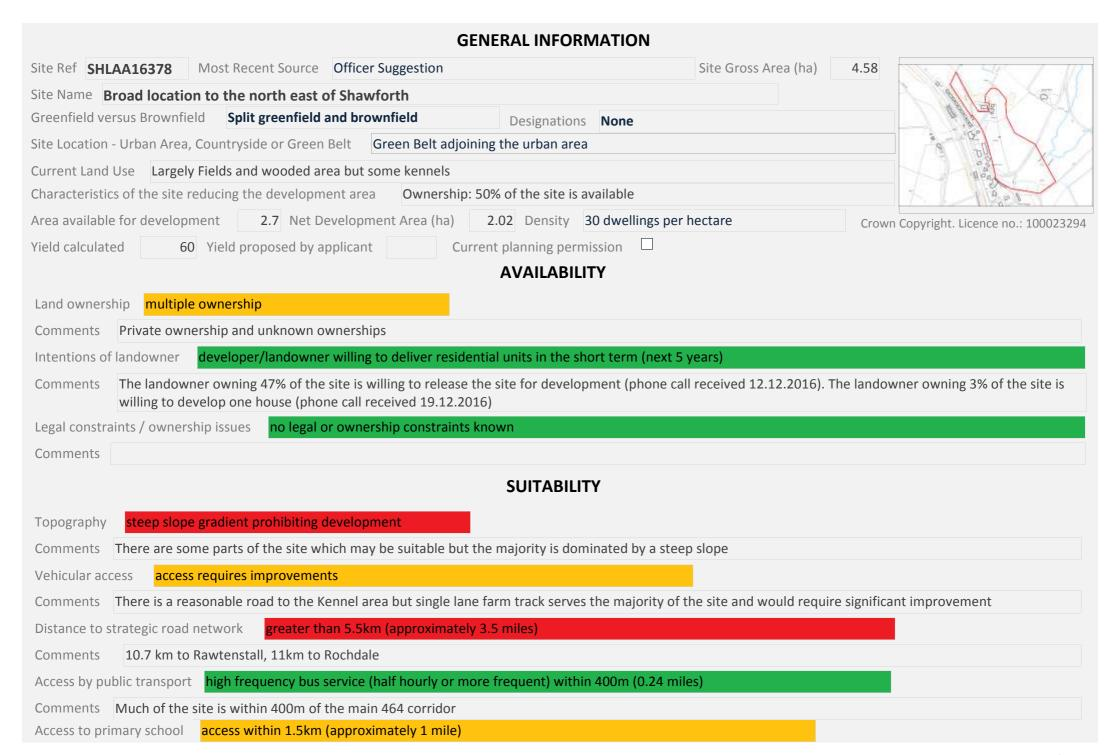
16 August 2018 Page 999 of 1050



16 August 2018 Page 1000 of 1050

Comments			
Bad neighbo	ur site in residential or retail area		
Comments	Primary school to the west, residential properties to the south and north, grassland to the east		
Constraints	due to utilities presence of utilities infrastructure on site that can affect development		
Comments	Presence of utilities structure on site		
	ACHIEVABILITY		
Extra costs o	f development if some extra costs required		
Comments	Access improvements.		
Market are	medium value market area (£170/sqm)		
Comments			
CONCLUSION			
Availability s	ummary Available in medium to long term		
Justification	The site is in multiple ownerships and the intentions of the landowners are unknown. The site is not available now but can become available in the long term.		
Suitability su	mmary Suitable in medium to long term		
Justification	The access is a constraint and needs to be improved. The site is situated more than 3.5 miles (5.5km) away from a strategic road network, however it has good access to a public transport quality bus route. The primary school, play area and town centre are within walking distances while the secondary school and GP surgery can be accessed via public transport or school bus. The site can be suitable for housing development if the constraints such as the access can be adequately addressed.		
Viability and	achievability summary Achievable now		
Justification	Access is a constraint and requires improvements. The site is situated in a medium value market area, thus the site is considered viable. The development is achievable in the short term.		
Conclusion	Developable in the medium to long term (within 6 to 10 years, or after 10 years)		
Justification	The site can become available in the long term and suitable in the medium if the access can be improved. The site is achievable in the short term. Overall, the site can be developable in the long term.		
Delivery (nex	tt 5 years) 0 Delivery (6 to 10 years) 0 Delivery (11 to 15 years) 28		

16 August 2018 Page 1001 of 1050



16 August 2018 Page 1002 of 1050

Comments 745m to St John with St Michael Church of England Primary School
Access to secondary school access within 5km (approximately 3 miles)
Comments 4185m to Whitworth High School
Access to GP surgery no access within 3km (1.8 miles)
Comments 3036m to nearest GP
Access to a local centre or convenience shop access within 1.5km (approximately 1 mile)
Comments Approx. 1.5km to Britannia Post Office
Access to a park or play area access within 1.5km (approximately 1 mile)
Comments 730m to nearest play area
Flood risk less than 50% in flood zone 2 or affected by medium surface water flood risk
Comments Areas of surface water flood risk exist, especially around Rock View and the access to it
Ecological value not located in or adjacent to a Biological Heritage Site, Local Geodiversity Site or Core Area or Stepping Stone areas
Comments
Recreational value presence of Public Rights Of Way or informal use
Recreational value comme Public Rights of Way around the boundaries of the site
Heritage assets site does not contain or adjoin a Listed Building and site is not within or adjoins a Conservation Area
Comments
Landscape value low landscape impact
Comments Settled Valleys
Land contamination potential contamination issues or known issues but capable of remediation
Comments 5x SPC - Former Chemical Store and lane for drains base -20 years
Mineral sterilisation if entirely within or partly within a Mineral Safeguarding Area or surface coal area
Comments May require further site investigation
Land instability issues or entirely or partly within a high risk development area
Comments May require further site investigation or a coal mining risk assessment
Proximity to dangerous structures not within any HSE consultation zones

16 August 2018 Page 1003 of 1050

Comments		
Bad neighbour site in mixed-use area (employment and residential area)		
Comments Variety of mixed industrial and residential uses on periphery of the site but mostly farmland		
Constraints due to utilities no known utilities infrastructure on site		
Comments Other than UU waste water along the main roads		
ACHIEVABILITY		
Extra costs of development if significant extra costs required		
Comments Significant extra costs would be involved because of the need to improve the main farm access; the gradient on large parts of the site and the need to install services		
Market are medium value market area (£170/sqm)		
Comments medium value area		
CONCLUSION		
Availability summary Available in medium to long term		
Justification There is a mix of availability on this site, with only about half the land available for development		
Suitability summary Suitable in medium to long term		
Justification There would need to be significant amounts of investment in infrastructure for this site to be brought forward		
Viability and achievability summary Achievable in medium to long term		
Justification Would be expensive to develop large parts of the site which could affect the overall viability		
Conclusion Not developable or not to be included in the SHLAA		
Justification While some small areas of the site could suitable for development (e.g. for an individual dwelling) overall it is considered that the infrastructure challenges would be too extensive for large scale development.		
Delivery (next 5 years) 0 Delivery (6 to 10 years) 0 Delivery (11 to 15 years) 0		

16 August 2018 Page 1004 of 1050

GENERAL INFORMATION

Site Ref SHLAA16379 Most Recent Source Officer Suggestion	Site Gross Area (ha)	6.66
Site Name Land south of Britannia Mill, Britannia		Sept of the sept o
Greenfield versus Brownfield Greenfield Designations None		1
Site Location - Urban Area, Countryside or Green Belt Green Belt adjoining the urban area		457
Current Land Use Fields with agricultural buildings		
Characteristics of the site reducing the development area	the site	
Area available for development 0.74 Net Development Area (ha) 0.66 Density 30 dwellings pe	r hectare	Crown Copyright. Licence no.: 100023294
Yield calculated 20 Yield proposed by applicant Current planning permission		
AVAILABILITY		
Land ownership multiple ownership		
Comments Private ownerships and unknown ownership.		
Intentions of landowner developer/landowner willing to deliver residential units in the short term (next !	5 years)	
Comments The landowner owning approximately 10% of the site expressed an interest to develop the sit other landowners are unknown.	te for housing (letter received	d 05.12.2016). The intentions of the
Legal constraints / ownership issues no legal or ownership constraints known		
Comments		
SUITABILITY		
Topography steep slope gradient prohibiting development		
Comments		
Vehicular access a major constraint and significant new infrastructure is required		
Comments Very poor access-single track road which goes through the middle of Lancashire Sock site	_	
Distance to strategic road network greater than 5.5km (approximately 3.5 miles)		
Comments 9.4km to A56		
Access by public transport medium frequency bus service (hourly) or low frequency (less then hourly) bus	service within 400m (0.24 m	niles)
Comments Part of the site within 400m to main 464 route but steep gradients and the majority of the site	e is over 400m away.	
Access to primary school no access within 1.5km (approximately 1 mile)		

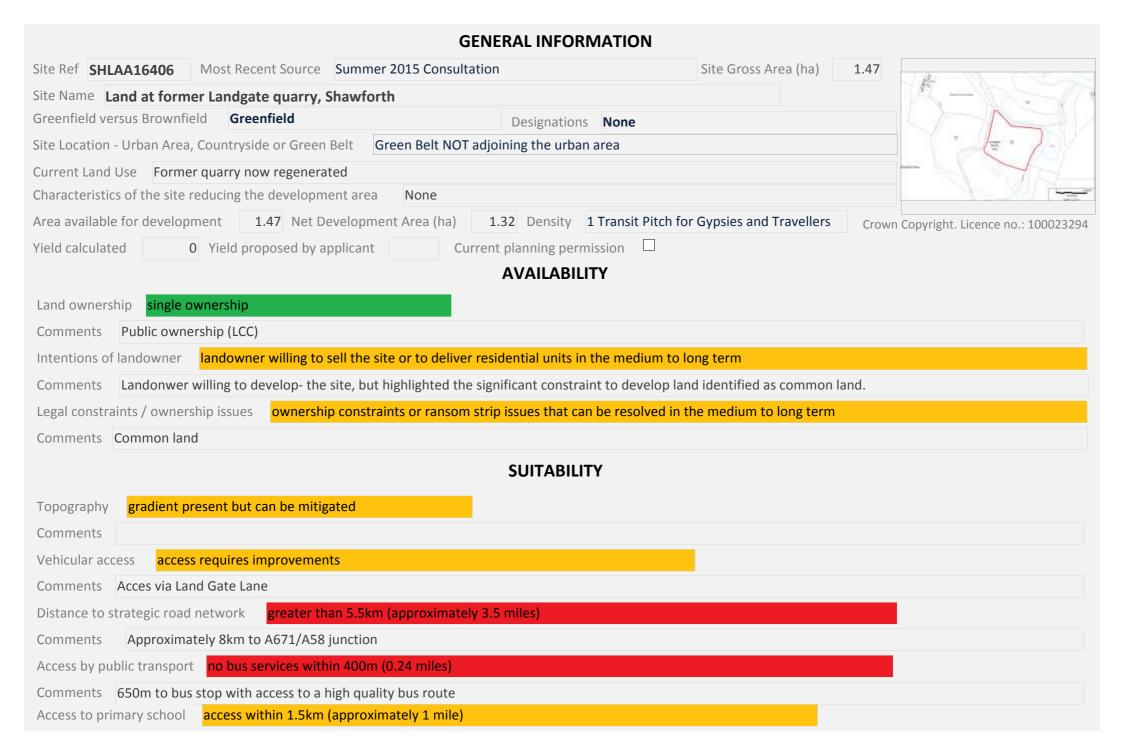
16 August 2018 Page 1005 of 1050

Comments 1520m to Bacup St Saviours Community Primary School
Access to secondary school no access within 5km (approximately 3 miles)
Comments 5100m to Whitworth Community High School
Access to GP surgery access within 3km (1.8 miles)
Comments 1840m to nearest GP
Access to a local centre or convenience shop access within 500m (0.31 miles)
Comments 400m to Britannia Post Office but significant gradients
Access to a park or play area access within 300m (0.18 miles)
Comments 250m to nearest play area
Flood risk less than 50% in flood zone 2 or affected by medium surface water flood risk
Comments Only a very small amount of the site is subject to flood risk
Ecological value not located in or adjacent to a Biological Heritage Site, Local Geodiversity Site or Core Area or Stepping Stone areas
Comments
Recreational value presence of Public Rights Of Way or informal use
Recreational value comme Public Footpath 99 runs through the middle of the site
Heritage assets site contains or adjoins a Listed Building
Comments Is across the former railway line from Britannia Mill (Lancashire Sock) and would affect the setting
Landscape value high landscape impact
Comments Moorland Fringe and Settled Valleys
Land contamination potential contamination issues or known issues but capable of remediation
Comments 5x SPCs. Former coal pits and a mineral railway ran through the site
Mineral sterilisation if entirely within or partly within a Mineral Safeguarding Area or surface coal area
Comments May require further site investigation
Land instability if severe instability issues or entirely or partly within a high risk development area
Comments May require further site investigation or a coal mining risk assessment
Proximity to dangerous structures not within any HSE consultation zones

16 August 2018 Page 1006 of 1050

Comments
Bad neighbour site in mixed-use area (employment and residential area)
Comments The site is rough grazing
Constraints due to utilities no known utilities infrastructure on site
Comments
ACHIEVABILITY
Extra costs of development if significant extra costs required
Comments Significant costs due to poor access and addressing issues with former coal mining activity on the site
Market are medium value market area (£170/sqm)
Comments Site has good views
CONCLUSION
Availability summary Available in medium to long term
Ustification Erection of 1 storey residential annex (2015/0211) Owner of 10% of the site has indicated availability but there is no clarity on the other 90%
Suitability summary Suitable in medium to long term
Any large scale development would be unsuitable because of the poor access; the coal mining legacy, landscape impacts and the impact on Britannia Mill. Smaller scale development would need consideration.
Viability and achievability summary Not achievable
There will be a number of issues with achieving development of the site both in terms of the additional costs related to access/coal mining and the importance of a very high quality design because of landscape/heritage issues.
Conclusion Not developable or not to be included in the SHLAA
ustification The costs involved in bringing the site forward and bringing an access through a working factory are likely to make the development of the site untenable.
Delivery (next 5 years) 0 Delivery (6 to 10 years) 0 Delivery (11 to 15 years) 0

16 August 2018 Page 1007 of 1050



16 August 2018 Page 1008 of 1050

Comments Within 850m to St John with St Michael primary school
Access to secondary school access within 5km (approximately 3 miles)
Comments Within 4km to Whitworth Community High School
Access to GP surgery access within 3km (1.8 miles)
Comments 2.7km to Whitworth Health Centre
Access to a local centre or convenience shop no access within 1.5km (approximately 1 mile)
Comments 2.7km to a supermarket on Market Street
Access to a park or play area access within 1.5km (approximately 1 mile)
Comments 1.1km to Leavengreaves Playing Field
Flood risk flood zone 1 or low surface water flood risk
Comments Lane at high risk of surface water flooding
Ecological value not located in or adjacent to a Biological Heritage Site, Local Geodiversity Site or Core Area or Stepping Stone areas
Comments Woodland and grassland corridor
Recreational value no recreational value
Recreational value comme Public right of way along Tong Lane bit does not go through the site
Heritage assets site does not contain or adjoin a Listed Building and site is not within or adjoins a Conservation Area
Comments
Landscape value high landscape impact
Comments Site within Moorland Fringe landscape character type
Land contamination potential contamination issues or known issues but capable of remediation
Comments The site was used as a former quarry and there is potential land contamination
Mineral sterilisation if entirely within or partly within a Mineral Safeguarding Area or surface coal area
Comments May require further site investigation
Land instability if severe instability issues or entirely or partly within a high risk development area
Comments May require further site investigation or a coal mining risk assessment
Proximity to dangerous structures not within any HSE consultation zones
Comments

16 August 2018 Page 1009 of 1050

Bad neighbour site in residential or retail area			
Comments Site is relatively isolated and surrounded by fields and farms			
Constraints due to utilities no known utilities infrastructure on site			
Comments			
ACHIEVABILITY			
Extra costs of development if some extra costs required			
Comments Vehicular access improvements. Landscape impact assessment. Coal Mining Risk Assessment			
Market are medium value market area (£170/sqm)			
Comments			
CONCLUSION			
Availability summary Available in medium to long term			
Justification The site is in public ownership (LCC) but the intentions of the landowner are unknown.			
Suitability summary Not suitable			
The site would require vehicular improvements. The site is quite isolated and situated half way up the hill. A landscape impact assessment would be required prior to development /use as a transit Gypsies and Travellers site. The site is also situated within the Coal Authority highrisk development area, therefore a Coal Mining Risk Assessment is needed prior to the use of the site for caravan pitches. The site is not suitable for a residnetial scheme but can become suitable for a use as a transit site for the Gypsies and Travellers community, if the constraints identified are adequately addressed (e.g vehicular access improvements, landscape assessment and coal mining risk assessment).			
Viability and achievability summary Achievable in medium to long term			
Justification Extra costs have been identified in relation to the deevlopment of the site (e.g. vehicular access improvements, landscape assessment and coal mining risk assessment). The development is considered marginally viable and can be achievable in the medium term.			
Conclusion Not developable or not to be included in the SHLAA			
Justification The site is not suitable for a residential deevlopment, however the site can be suitable as a transit site for Gypsies and Travellers.			
Delivery (next 5 years) 0 Delivery (6 to 10 years) 0 Delivery (11 to 15 years) 0			

16 August 2018 Page 1010 of 1050

GENERAL INFORMATION

Site Ref SHLAA16410 Most Recent Source Planning Officer	Site Gross Area (ha)	3.27
Site Name Land at entrance to Landgate, Shawforth		
Greenfield versus Brownfield Greenfield Designations None		
Site Location - Urban Area, Countryside or Green Belt Green Belt adjoining the urban area		
Current Land Use Moorland and farmland		
Characteristics of the site reducing the development area Area at high risk of surface water flooding common land except for the access route.	,	ed as
Area available for development 0 Net Development Area (ha) 0 Density 30 dwelling	nsg per hectare	Crown Copyright. Licence no.: 100023294
Yield calculated 0 Yield proposed by applicant Current planning permission		
AVAILABILITY		
Land ownership single ownership		
Comments Private ownership		
Intentions of landowner landowner willing to sell the site or to deliver residential units in the medi	ium to long term	
Comments The landowner is interested in developing the land.		
Legal constraints / ownership issues covenant on the use of the site or other isues constraining the	e availability of the site for devel	opment
Comments Part of the site is designated as 'common land'.		
SUITABILITY		
Topography gradient present but can be mitigated		
Comments Strong slopes present		
Vehicular access access requires improvements		
Comments Access via Land Gate Lane		
Distance to strategic road network greater than 5.5km (approximately 3.5 miles)		
Comments 7.6km to A58/A671 junction		
Access by public transport high frequency bus service (half hourly or more frequent) within 400m (C	0.24 miles)	
Comments Within 200m to bus stop with access to a high quality bus route		
Access to primary school access within 500m (0.31 miles)		

16 August 2018 Page 1011 of 1050

Comments Within 400m to St John with St Michael CoE primary school
Access to secondary school access within 5km (approximately 3 miles)
Comments 3.4km to Withworth Community high school
Access to GP surgery access within 3km (1.8 miles)
Comments 2.3km to Withworth Health Centre
Access to a local centre or convenience shop no access within 1.5km (approximately 1 mile)
Comments 2.2km to supermarket on Market Street
Access to a park or play area access within 1.5km (approximately 1 mile)
Comments Within 600m to Knowsley Crescent play area
Flood risk less than 50% in flood zone 2 or affected by medium surface water flood risk
Comments Small portion of the site at high and medium risk of surface water flooding (along the Land Gate lane). Springs flowing down the hill.
Ecological value not located in or adjacent to a Biological Heritage Site, Local Geodiversity Site or Core Area or Stepping Stone areas
Comments Grassland, woodland and wetland and heath corridor
Recreational value presence of Public Rights Of Way or informal use
Recreational value comme Public right of way along Land Gate and going through the site
Heritage assets site does not contain or adjoin a Listed Building and site is not within or adjoins a Conservation Area
Comments
Landscape value medium landscape impact
Comments Site is within the settled valley and Moorland Fringe landscape character types
Land contamination potential contamination issues or known issues but capable of remediation
Comments potential land contamination in the south west section of the site
Mineral sterilisation if entirely within or partly within a Mineral Safeguarding Area or surface coal area
Comments May require further site investigation
Land instability if no known issues and situated in a low risk development area
Comments
Proximity to dangerous structures not within any HSE consultation zones

16 August 2018 Page 1012 of 1050

Comments
Bad neighbour site in residential or retail area
Comments Residential properties, caravan sites and fields
Constraints due to utilities no known utilities infrastructure on site
Comments
ACHIEVABILITY
Extra costs of development if some extra costs required
Comments Vehicular access improvements. Flood risk assessment. Landscape impact assessment. Land contamination survey
Market are medium value market area (£170/sqm)
Comments
CONCLUSION
Availability summary Not available
The landowner has expressed an interest to develop the land, however the majority of the site is designated as 'common land'. Therefore the site is not considered available for development.
Suitability summary Suitable in medium to long term
The site has significant slopes and there is a risk of run-off water from the hill side. Part of the site is at high and medium risk of surface water and several springs are flowing down the hill. A flodo riska ssessment is recommended. The vehicular access requires improvements. The site has agoof access to a high quality bus and is situated in proxi9mity to a primary school. Other local services are situated further away. A landscape impact assessment would be required as the site is partly within the Moorland Fringe landscape character type and s also in a prominent location. There is potential land contamination in the south wets of the site, so a land contmaination survey would be required. The site is in a Coal Authority low risk development area, however there is coal present at the surface within the area to the north of Land Gate. The site can become suitable for development in the medium to long term subject to the constraints identified being adequately addressed.
Viability and achievability summary Achievable in medium to long term
Justification Extra costs have been identified (e.g. vehicular access improvements, flood risk assessment, landscape impact assessment and land contamination survey). The site is within a medium value market area. It is considered that the development is marginally viable. It can be achieved in the long term.
Conclusion Not developable or not to be included in the SHLAA
The landonwer has expressed an interest ind evelping the site, however the land is designated as 'common land', therefore the site is not considered available for develpment.
Delivery (next 5 years) 0 Delivery (6 to 10 years) 0 Delivery (11 to 15 years) 0

16 August 2018 Page 1013 of 1050

16 August 2018 Page 1014 of 1050

WARD Healey & Whitworth

16 August 2018 Page 1015 of 1050

GENERAL INFORMATION

Site Ref SHLAA16001 Most Recent Source Officer suggestion Site Gross Area (ha) 2.42
Site Name Site of Horsefield Avenue, Tonacliffe
Greenfield versus Brownfield Greenfield Designations None
Site Location - Urban Area, Countryside or Green Belt Green Belt adjoining the urban area
Current Land Use Vacant land (grassland)
Characteristics of the site reducing the development area
Area available for development 2.34 Net Development Area (ha) 1.75 Density 30 dwellings per hectare Crown Copyright. Licence no.: 10002329
Yield calculated 52 Yield proposed by applicant Current planning permission
AVAILABILITY
Land ownership single ownership
Comments Private ownership
Intentions of landowner developer/landowner willing to deliver residential units in the short term (next 5 years)
Comments The landowner expressed an intention to release the site for development (letter received 07.12.2016)
Legal constraints / ownership issues no legal or ownership constraints known
Comments
SUITABILITY
Topography flat site or very gentle slope
Comments
Vehicular access access requires improvements
LCC Highway comment: The sustainability of the sites is considered to be low and improvements to the pedestrian and cycle links would be required. There are ongoing concerns on Tonacliffe Road raised by the residents in relation to vehicle speeds and therefore mitigation measures to reduce vehicle speeds in accordance with the speed limit may be required. The sites could be deemed acceptable subject to a design which is in accordance with Manual for Streets which provides maximum permeability and loop roads for multiple vehicle access points off the adopted highway network, rather than extensions of cul-desacs.
Distance to strategic road network between 1.5km (approximately 1 mile) and 5.5km (approximately 3.5 miles)
Comments 4km to A58/A671 junction

16 August 2018 Page 1016 of 1050

Access by public tran	nsport no bus services within 400m (0.24 miles)
Comments 425m t	to bus stop with service 464 (every 15 mins), 446 (hourly) and 447 (less than hourly)
Access to primary so	chool access within 500m (0.31 miles)
Comments 175m t	to Whitworth Tonacliffe Primary School
Access to secondary	school access within 5km (approximately 3 miles)
Comments 1.6km	to Whitworth High School
Access to GP surgery	access within 3km (1.8 miles)
Comments 1.7km	to Whitworth Medical Centre
Access to a local cen	ntre or convenience shop no access within 1.5km (approximately 1 mile)
Comments 1.7km	to Tesco on Market Street
Access to a park or p	play area access within 1.5km (approximately 1 mile)
Comments 560m t	to playground off Station Road (from High Peak Road)
Flood risk flood zo	one 1 or low surface water flood risk
Comments N/A	
Ecological value no	ot located in or adjacent to a Biological Heritage Site, Local Geodiversity Site or Core Area or Stepping Stone areas
Comments Grassla	and Corridor
Recreational value	presence of Public Rights Of Way or informal use
Recreational value c	omme Footpath going through the site
Heritage assets sit	te does not contain or adjoin a Listed Building and site is not within or adjoins a Conservation Area
Comments	
Landscape value	ow landscape impact
Comments Settled	d Valley landscape character type.
Land contamination	potential contamination issues or known issues but capable of remediation
Comments Potent	ial land contamination
Mineral sterilisation	if entirely within or partly within a Mineral Safeguarding Area or surface coal area
Comments May red	quire further site investigation
Land instability if s	evere instability issues or entirely or partly within a high risk development area

16 August 2018 Page 1017 of 1050

Comments May require further site investigation or a coal mining risk assessment
Proximity to dangerous structures not within any HSE consultation zones
Comments
Bad neighbour site in residential or retail area
Comments Residential properties and grassland
Constraints due to utilities presence of utilities infrastructure on site that can affect development
Comments National Grid Electricity Network present on site (tower and line)
ACHIEVABILITY
Extra costs of development if some extra costs required
Comments Land contamination assessment. Coal risk assessment required.
Market are medium value market area (£170/sqm)
Comments
CONCLUSION
Availability summary Available now
Justification The site is available now as the landowner expressed an interest in releasing the site.
Suitability summary Suitable in medium to long term
The closest bus service is within 425m, thus future residents have a fair access to a bus service. The closest shop, secondary school and GP surgery are not accessible by walk and future residents will rely on the bus or the car to access these services. There is an electricity tower and overhead line going through the southern part of the site and this area has been excluded from the net development area. The public footpaths currently going through the site should be

maintained. There are potential contamination issues, therefore a land contamination survey will be required. Also, 50% of the land is within the Coal Authority high risk development area, thus a coal risk assessment will be needed. The site is considered suitable for housing development in the medium to long term provided that the issues identified are adequately addressed.

Viability and achievability summary Achievable now

Justification | Some extra costs are associated with the development of the site (e.g. land decontamination survey and coal risk assessment). The site is within a medium value market area and is considered viable. The development can be achievable in the medium to long term provided that a developer comes forward.

Developable in the medium to long term (within 6 to 10 years, or after 10 years) Conclusion

Justification | The site is considered available in the short term, however the site can become suitable in the medium to long term due to potential land contamination and risk of coal sterilisation. The development is considered viable and can be achieved in the medium to long term. Overall, the site is developable in the medium

16 August 2018 Page 1018 of 1050 to long term.

Delivery (next 5 years) 0 Delivery (6 to 10 years) 52 Delivery (11 to 15 years) 0

16 August 2018 Page 1019 of 1050

GENERAL INFORMATION

Site Ref SHLAA16002 Most Recent Source Officer suggestion	Site Gross Area (ha) 3.37
Site Name Land to the east of Tonacliffe School	
Greenfield versus Brownfield Greenfield Designations None	
Site Location - Urban Area, Countryside or Green Belt Green Belt adjoining the urban area	
Current Land Use Vacant land (grassland)	65
Characteristics of the site reducing the development area Ponds and trees. 65% of the site with a w	willing landowner
Area available for development 3.03 Net Development Area (ha) 2.27 Density 30 dwelling	ngs per hectare Crown Copyright. Licence no.: 100023294
Yield calculated 68 Yield proposed by applicant Current planning permission	
AVAILABILITY	
Land ownership multiple ownership	
Comments Small part in public ownership (Lancashire County Council, 35%) and large part in private	e ownership (65%)
Intentions of landowner developer/landowner willing to deliver residential units in the short term (• • •
Comments The private landowner expressed an intention to release the site for development (lette	
Legal constraints / ownership issues no legal or ownership constraints known	the site is available
Comments Rights associated with the land title	
Nights associated with the land title	
SUITABILITY	
Topography flat site or very gentle slope	
Comments	
Vehicular access access requires improvements	
Comments LCC Highway comment: The sustainability of the sites is considered to be low and improve ongoing concerns on Tonacliffe Road raised by the residents in relation to vehicle speeds accordance with the speed limit may be required. The sites could be deemed acceptable which provides maximum permeability and loop roads for multiple vehicle access points sacs.	s and therefore mitigation measures to reduce vehicle speeds in subject to a design which is in accordance with Manual for Streets
Distance to strategic road network between 1.5km (approximately 1 mile) and 5.5km (approximately	ely 3.5 miles)
Comments 4km to A58 /A671 junction	

16 August 2018 Page 1020 of 1050

Access by public transport no bus services within 400m (0.24 miles)
Comments Access from Belle Isle Avenue situated 425m to bus stop with 3 services (one service running every 15 mins)
Access to primary school access within 500m (0.31 miles)
Comments 160m to Whitworth Tonaclife Primary School
Access to secondary school access within 5km (approximately 3 miles)
Comments 1.6km to Whitworth Community High School
Access to GP surgery access within 3km (1.8 miles)
Comments 1.7km to Whitworth Medical Centre
Access to a local centre or convenience shop no access within 1.5km (approximately 1 mile)
Comments 1.7km to Tesco store on Market Street
Access to a park or play area access within 1.5km (approximately 1 mile)
Comments within 800m to playground to the south of Albert Mill
Flood risk more than 50% in flood zone 2 or affected by medium surface water flood risk, or more than 10% in flood zone 3 or affected by high surface water flood risk
Comments Some parts of the site are within high, medium and low risk of surface water flooding.
Ecological value not located in or adjacent to a Biological Heritage Site, Local Geodiversity Site or Core Area or Stepping Stone areas
Comments Grassland Corridor
Recreational value presence of Public Rights Of Way or informal use
Recreational value comme Footpath within the site following the western boundary and northern boundary
Heritage assets site does not contain or adjoin a Listed Building and site is not within or adjoins a Conservation Area
Comments
Landscape value low landscape impact
Comments Mainly within Settled Valleys character type, a small area is within the Moorland Fringe
Land contamination no known issues
Comments
Mineral sterilisation if entirely within or partly within a Mineral Safeguarding Area or surface coal area
Comments May require further site investigation
Land instability if severe instability issues or entirely or partly within a high risk development area

16 August 2018 Page 1021 of 1050

Comments	May require further site investigation or a coal mining risk assessment
Proximity to	to dangerous structures not within any HSE consultation zones
Comments	
Bad neighb	pour site in residential or retail area
Comments	School to the west and residential properties to the west and south, grassland to the north and east
Constraints	s due to utilities presence of utilities infrastructure on site that can affect development
Comments	Sewers present on site
	ACHIEVABILITY
Extra costs o	of development if some extra costs required
Comments	Surface water flood risk mitigation. Coal risk assessment.
∕larket are	medium value market area (£170/sqm)
Comments	Attractive area

iviai ket are	medium value market area (£170/sqm)	
Comments	Attractive area	
	CONCLUSION	
Availability s	summary Available now	
Justification	65% of the site is available now, as the landowner expressed an interest in releasing the site. The 35% kept for a potential school expansion.	s of the site in public ownership to the south west should be
Suitability su	summary Suitable in medium to long term	
Justification	Parts of the site are at high and medium risk of surface water flooding, thus adequate mitigation is no area on the Coal Referral Areas therefore a coal risk assessment is required. Public rights of way show within 400m but a high quality bus service is accessible within 425m. A Tesco shop is available within the car to access this service. The site is considered to be suitable in the medium term, if the constraints.	ld be maintained on site. No bus services are accessible 1.7km, thus future residents will be relying on the bus or

the car to access this service. The site is considered to be suitable in the medium term, if the constraints identified can be addressed.

Viability and achievability summary Achievable now

Justification | Extra costs are associated with the development of the site such as mitigation against surface water flood risk (e.g. drainage) and coal risk assessment. The site is located in a medium market value and is therefore considered viable. A developer expressed an interest to develop the site, therefore a residential scheme can be delievered in the short to medium term.

Developable in the medium to long term (within 6 to 10 years, or after 10 years) Conclusion

Justification 65% of the site is available in the short term and can become suitable provided that the surface water flood risk issues and potential coal sterilisation are adequately addressed and mitigated. The development is considered viable and achievable in the short to medium term. Overall the site is cosnidered developable in the medium term.

16 August 2018 Page 1022 of 1050 Delivery (next 5 years) 0 Delivery (6 to 10 years) 68 Delivery (11 to 15 years) 0

16 August 2018 Page 1023 of 1050

GENERAL INFORMATION

Site Ref SHLAA16003 Most Recent Source Officer suggestion	Site Gross Area (ha)	3.29
Site Name Land south of Bar Terrace, Whitworth		0.00
Greenfield versus Brownfield Greenfield Designations None		
Site Location - Urban Area, Countryside or Green Belt Green Belt adjoining the urban area		
Current Land Use Vacant land (grassland)		No=2
Characteristics of the site reducing the development area Steep slopes near Market Street		
Area available for development 3.22 Net Development Area (ha) 2.41 Density 30 dwelli	ings per hectare	Crown Copyright. Licence no.: 100023294
Yield calculated 72 Yield proposed by applicant Current planning permission		
AVAILABILITY		
Land ownership multiple ownership		
Comments Small part is unknown ownership, remaining part owned by private owner.		
Intentions of landowner developer/landowner willing to deliver residential units in the short term	(next 5 years)	
Comments The private landowner expressed an intention to release the site for development (lett	ter received 07.12.2016)	
Legal constraints / ownership issues no legal or ownership constraints known		
Comments		
SUITABILITY		
Topography gradient present but can be mitigated		
Comments The very steep part on the frontage of Market Street is excluded from the area available	e for development.	
Vehicular access access requires improvements		
Comments Track leading to the site off Tonacliffe Road constitutes a poor access. Potential access off Bar Terrace		
Distance to strategic road network between 1.5km (approximately 1 mile) and 5.5km (approximately 1 mile)	tely 3.5 miles)	
Comments 4.4km to A58 / A671 junction from end of Bar Terrace		
Access by public transport high frequency bus service (half hourly or more frequent) within 400m (0.24 miles)	
Comments Within 200m from bus stop with 3 services (one service running every 15 mins)		
Access to primary school access within 500m (0.31 miles)		

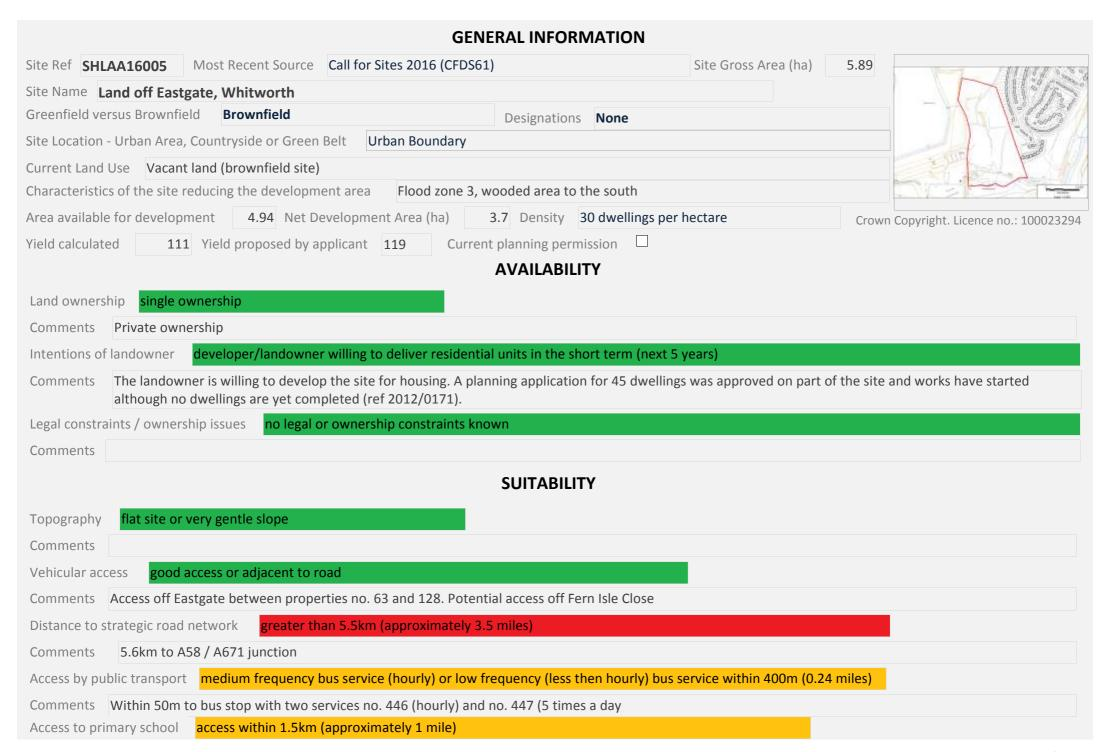
16 August 2018 Page 1024 of 1050

Comments 480m to Whitworth Tonacliffe Primary School
Access to secondary school access within 1.5km (approximately 1 mile)
Comments 1km to Whitworth Community High School
Access to GP surgery access within 1km (0.6 miles)
Comments 1km to Whitworth Medical Centre
Access to a local centre or convenience shop access within 1.5km (approximately 1 mile)
Comments 1km to supermarkets on Market Street
Access to a park or play area access within 300m (0.18 miles)
Comments 215m to playground behind Albert Mill (accessible via a footpath)
Flood risk less than 50% in flood zone 2 or affected by medium surface water flood risk
Comments Small parts of the site at risk of high, medium and low surface water flooding along the northern boundary.
Ecological value not located in or adjacent to a Biological Heritage Site, Local Geodiversity Site or Core Area or Stepping Stone areas
Comments Grassland and Woodland Corridor
Recreational value presence of Public Rights Of Way or informal use
Recreational value comme Footpaths going through the site
Heritage assets site does not contain or adjoin a Listed Building and site is not within or adjoins a Conservation Area
Comments
Landscape value low landscape impact
Comments Within the Settled Valley landscape character type
Land contamination potential contamination issues or known issues but capable of remediation
Comments potential land contamination around the electricity substation
Mineral sterilisation if entirely within or partly within a Mineral Safeguarding Area or surface coal area
Comments May require further site investigation
Land instability if severe instability issues or entirely or partly within a high risk development area
Comments May require further site investigation or a coal mining risk assessment
Proximity to dangerous structures not within any HSE consultation zones

16 August 2018 Page 1025 of 1050

Comments	
Bad neighbo	ur site in residential or retail area
Comments	Residential properties to the north, west and south, grassland to the east
Constraints	due to utilities presence of utilities infrastructure on site that can affect development
Comments	Electricity substation on site, but excluded from the area available for development
	ACHIEVABILITY
Extra costs of	development if some extra costs required
Comments	The access to the site requires improvements. Coal risk assessment. Mitigation against surface water flooding will be required.
Market are	medium value market area (£170/sqm)
Comments	
	CONCLUSION
Availability su	ımmary Available now
Justification	The site is available now as the landowner expressed an interest in releasing the site.
Suitability su	mmary Suitable in medium to long term
Justification	The site is partly situated in a high risk development area. Coal risk assessment required. The site presents severe slopes but those area were excluded from the net development area. The access will require improvements. The site has good access to local services and is situated within 5.5km / 3.5 miles to a strategic road network. Public rights of way are present on the site and will need to be maintained. Some parts of the site are at risk of surface water flooding, thus mitigation against flood risk will be needed. An application was granted to build a ditch to the north western corner of the site to protect the properties on Marlborough Close from surface water flooding (2010/0213). There is potential land contamination around the electricity substation and to the south of the site, however those areas have been excluded from the net development area as they consist of steep slopes. The site is considered to be suitable for housing development in the long term, provided thoses constraints can be addressed.
Viability and	achievability summary Achievable now
Justification	There are significant costs associated with the development of the site, such as the improvement to the access, and mitigations against surface water flood risk. The site is considered to be viable and achievable in the short term.
Conclusion	Developable in the medium to long term (within 6 to 10 years, or after 10 years)
Justification	The site is available now and can become suitable in the long term provided that the vehicular access is improved and the surface water flooding and potential coal sterilisation issues are adequately addressed. Overall, the site is considered to be developable in the long term.
Delivery (nex	t 5 years) 0 Delivery (6 to 10 years) 0 Delivery (11 to 15 years) 72

16 August 2018 Page 1026 of 1050



16 August 2018 Page 1027 of 1050

Comments 700m to St Bartholomew's Church of England Primary School
Access to secondary school access within 1.5km (approximately 1 mile)
Comments 850m to Whitworth Community High School
Access to GP surgery access within 3km (1.8 miles)
Comments 1.5km to Whitworth Medical centre
Access to a local centre or convenience shop access within 1.5km (approximately 1 mile)
Comments 1.5km to supermarkets on Market Street
Access to a park or play area access within 1.5km (approximately 1 mile)
Comments 615m to playground to the south of Albert Mill
Flood risk less than 50% in flood zone 2 or affected by medium surface water flood risk
There are small pockets of high, medium and low surface water flood risk on site. The part of the site affected by flood zone 3 and 2 is excluded from the developable area.
Ecological value adjacent to a SSSI, LNR, Biological Heritage Site, Local Geodiversity Site or Core Area or Stepping Stone areas
Comments Adjoins the Biological Heritage Site "Healey Dell LNR"
Recreational value presence of Public Rights Of Way or informal use
Recreational value comme Footpath and bridleway going through the site
Heritage assets site does not contain or adjoin a Listed Building and site is not within or adjoins a Conservation Area
Comments
Landscape value medium landscape impact
Comments Partly within the Settled Valley and partly within the Moorland Fringe character types
Land contamination potential contamination issues or known issues but capable of remediation
Comments Known land contamination issues that would require remediation especially to the south of the site with planning permission.
Mineral sterilisation if entirely within or partly within a Mineral Safeguarding Area or surface coal area
Comments May require further site investigation
Land instability if no known issues and situated in a low risk development area
Comments
Proximity to dangerous structures not within any HSE consultation zones

16 August 2018 Page 1028 of 1050

Comments
Bad neighbour site in residential or retail area
Comments Residential to the east, vacant land to the north, west and south.
Constraints due to utilities presence of utilities infrastructure on site that can affect development
Comments Sewers to the south of the site
ACHIEVABILITY
Extra costs of development if significant extra costs required
Comments Land decontamination / remediation. Ecological mitigations.
Market are medium value market area (£170/sqm)
Comments
CONCLUSION
Availability summary Available now
Justification Previous extant planning perimission (2012/0171) for 45 dwellings. However, new application has been submitted, yet to be decided, for 119 dwellings.
Suitability summary Suitable now
The site is situated more than 5.5km / 3.5 miles away from a strategic road network, however future residents can access an hourly bus service within 400m / 0.2 miles from the site. The site adjoins a Biological Heritage Site (BHS). The development should provide screening from the BHS and enhance access to the BHS. The footpath and bridleway present on site should be retained. The development should mitigate potential impacts on the landscape. There is evidence of land contamination, so land remediation is required prior to development. Subject to adequate mitigation, the site is suitable for a housing development in the short term.
Viability and achievability summary Achievable now
Justification Extra costs area associated with the development of the site, however the site is in a medium value market area and development is considered viable. The site is deliverable in the short term.
Conclusion Deliverable in the next 5 years
Justification The site is available now and is deliverable in the short term. Extant permission for part of the site and a new application recently submitted for entire site. Overall, the site is considered to be developable in the short term.
Delivery (next 5 years) 60 Delivery (6 to 10 years) 51 Delivery (11 to 15 years) 0

16 August 2018 Page 1029 of 1050

GENERAL INFORMATION

Site Ref SHLAA16008 Most Recent Source Officer suggestion	Site Gross Area (ha)	0.17
Site Name Wallbank Drive, Whitworth		
Greenfield versus Brownfield Greenfield Designations None		
Site Location - Urban Area, Countryside or Green Belt Urban Boundary		
Current Land Use Wooded plot of land		
Characteristics of the site reducing the development area Woodland area also identified as Woodland Ste to the south and east of the site. Area available 50% to protect part of the habitat.		
Area available for development 0 Net Development Area (ha) 0 Density 30 dwellings per	hectare	Crown Copyright. Licence no.: 100023294
Yield calculated 0 Yield proposed by applicant Current planning permission		
AVAILABILITY		
Land ownership single ownership		
Comments Public ownership		
Intentions of landowner landowner willing to sell the site or to deliver residential units in the medium to l	long term	
Comments		
Legal constraints / ownership issues no legal or ownership constraints known		
Comments		
SUITABILITY		
Topography flat site or very gentle slope		
Comments		
Vehicular access good access or adjacent to road		
Comments	-	
Distance to strategic road network between 1.5km (approximately 1 mile) and 5.5km (approximately 3.5	miles)	
Comments 5.1km to A58 / A671 junction		
Access by public transport medium frequency bus service (hourly) or low frequency (less then hourly) bus	service within 400m (0.24	miles)
Comments		

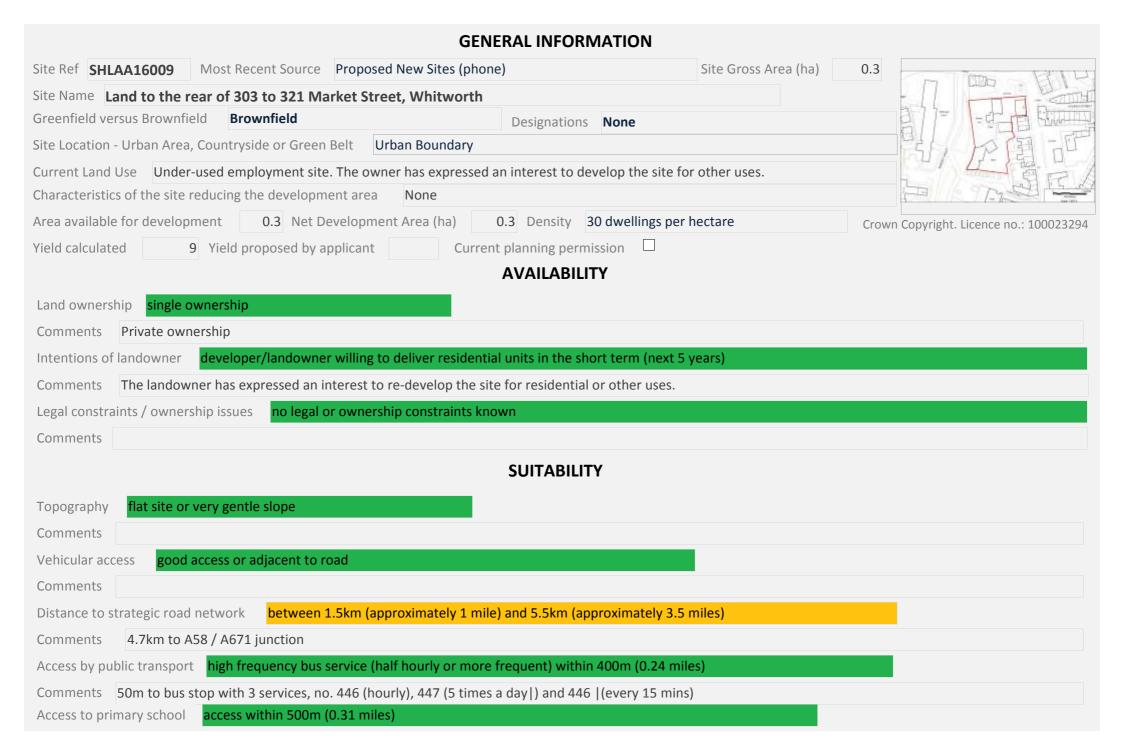
16 August 2018 Page 1030 of 1050

Access to primary school access within 500m (0.31 miles)
Comments 220m to St Bartholomew's Primary School
Access to secondary school access within 1.5km (approximately 1 mile)
Comments 380m to Whitworth Community High School
Access to GP surgery access within 3km (1.8 miles)
Comments 1.1km to Whitworth Health Centre
Access to a local centre or convenience shop access within 1.5km (approximately 1 mile)
Comments 1km to supermarket on Market Street
Access to a park or play area access within 300m (0.18 miles)
Comments 250m to play area near former Sunnyside Mill via footpaths
Flood risk flood zone 1 or low surface water flood risk
Comments N/A
Ecological value located in a Biological Heritage Site, Local Geodiversity Site or Core Area or Stepping Stone areas
Comments Whole site covered by trees and area identified as a Woodland Stepping Stone Habitat
Recreational value presence of Public Rights Of Way or informal use
Recreational value comme Public right of way goes through the site and along the northern bounary
Heritage assets site does not contain or adjoin a Listed Building and site is not within or adjoins a Conservation Area
Comments No. 19 Hallfold within 160m and Methodist Chruch within 240m but unlikely to be affected by the development
Landscape value low landscape impact
Comments Within Settled Valleys landscape character type
Land contamination no known issues
Comments
Mineral sterilisation not within a Mineral Safeguarding Area or surface coal area
Comments
Land instability if no known issues and situated in a low risk development area
Comments
Proximity to dangerous structures not within any HSE consultation zones

16 August 2018 Page 1031 of 1050

Comments
Bad neighbour site in residential or retail area
Comments Residential to the south, west and east. Reservoir to the north.
Constraints due to utilities no known utilities infrastructure on site
Comments N/A
ACHIEVABILITY
Extra costs of development if some extra costs required
Comments Ecological impact assessment and appropriate mitigation or compensation
Market are high value market area (£190 to £210/sqm)
Comments
CONCLUSION
Availability summary Available in medium to long term
Justification N/A
Suitability summary Not suitable
Justification The site is a wooded area identified as a Woodland Stepping Stone Habitat, moreover parts of the site are protected by TPO. The site is not considered suitable for housing development.
Viability and achievability summary Achievable in medium to long term
Justification The felling of trees and loss of woodland would require some form of compensation.
Conclusion Not developable or not to be included in the SHLAA
Justification The site is a wooded area of which parts are protected by TPO. The site is not suitable for a housing development.
Delivery (next 5 years) 0 Delivery (6 to 10 years) 0 Delivery (11 to 15 years) 0

16 August 2018 Page 1032 of 1050



16 August 2018 Page 1033 of 1050

Comments 400m to St Bartholomew's Church of England Primary School (via footpath)
Access to secondary school access within 1.5km (approximately 1 mile)
Comments 440m to Whitworth High School (via footpath)
Access to GP surgery access within 1km (0.6 miles)
Comments 715m to Whitworth Medical centre
Access to a local centre or convenience shop access within 1.5km (approximately 1 mile)
Comments 715m to supermarkets on Market Street
Access to a park or play area access within 1.5km (approximately 1 mile)
Comments 430m to playground to the south of the former Albert Mill
Flood risk less than 50% in flood zone 2 or affected by medium surface water flood risk
Comments Less than 10% of site within high surface water flood risk area and less than 50% of site within medium surface water flood risk.
Ecological value not located in or adjacent to a Biological Heritage Site, Local Geodiversity Site or Core Area or Stepping Stone areas
Comments
Recreational value no recreational value
Recreational value comme
Heritage assets site within or adjoins a Conservation Area
Comments Site adjoins Whitworth Square Conservation Area (other side of the road). The Methodist Church to the south of the site is also a Listed Building.
Landscape value low landscape impact
Comments Settled Valley landscape character type
Land contamination potential contamination issues or known issues but capable of remediation
Comments Potential contamination issues
Mineral sterilisation not within a Mineral Safeguarding Area or surface coal area
Comments
Land instability if no known issues and situated in a low risk development area
Comments
Proximity to dangerous structures not within any HSE consultation zones
Comments

16 August 2018 Page 1034 of 1050

Bad neighbour site in mixed-use area (employment and residential area)
Comments Mix of businesses and residential properties
Constraints due to utilities presence of utilities infrastructure on site that can affect development
Comments Sewers present
ACHIEVABILITY
Extra costs of development no extra costs to what is normally required (e.g. planning conditions, affordable housing, planning obligations)
Comments Good design and materials as the development site adjoins the Whitworth Square Conservation Area.
Market are medium value market area (£170/sqm)
Comments
CONCLUSION
Availability summary Available now
Justification In July 2015, planning permission was granted for the change of use from garage and haulage depot (sui generis) to the manufacture of timber fencing and supply of associated fencing products (B2) with associated car parking. In the mean time, the landowner expressed an interest to develop the site for housing or other uses.
Suitability summary Suitable in medium to long term
Further assessment of land contamination required. Scheme requires good design and quality materials as the site adjoins Whitworth Square Conservation Area. Mitigation against surface water flood risk needed. The site can become suitable for a housing scheme in the short to medium term, provided that the constraints identified are adequately addressed.
Viability and achievability summary Achievable in medium to long term
Justification The development is considered viable and achievable in the medium term.
Conclusion Developable in the medium to long term (within 6 to 10 years, or after 10 years)
The landowner applied recently for a change of use from garage and haulage depot to the manufacture of timber fencing and supply of associated fencing products, but an interest for housing was expressed as well. It is considered that the site is available for housing in the short term. The site can become suitable in the medium term if the constraints are adequately adressed. And the development is considered achievable in the medium term.
Delivery (next 5 years) 0 Delivery (6 to 10 years) 9 Delivery (11 to 15 years) 0

16 August 2018 Page 1035 of 1050

GENERAL INFORMATION

Site Ref SHLAA16011 Most Recent Source SHLAA 2015	Site Gross Area (ha)	5.24
Site Name Cockhall Lane, Whitworth		
Greenfield versus Brownfield Greenfield Designations None		Lop Can I
Site Location - Urban Area, Countryside or Green Belt Green Belt adjoining the urban area		
Current Land Use Grazing land		73000
Characteristics of the site reducing the development area Flood zone 3. Landowner willing to deve	lop the low lying part only.	10000
Area available for development 2.2 Net Development Area (ha) 1.65 Density 30 dwelling	ngs per hectare	Crown Copyright. Licence no.: 100023294
Yield calculated 49 Yield proposed by applicant Current planning permission		
AVAILABILITY		
Land ownership multiple ownership		
Comments Private family ownership (1 land title with various names)		
Intentions of landowner landowner willing to sell the site or to deliver residential units in the mediu	um to long term	
Comments The landowner is willing to develop the low lying part of the site (email 28.11.2016)		
Legal constraints / ownership issues ownership constraints or ransom strip issues that can be resolved.	ved in the medium to long term	
Comments Some covenants are associated with the deed, however it is considered that they do not	restrict development	
SUITABILITY		
Topography gradient present but can be mitigated		
Comments		
Vehicular access access requires improvements		
Comments Access from Cock Hall Lane which is a narrow lane leading to Cock Hall Farm		
Distance to strategic road network greater than 5.5km (approximately 3.5 miles)		
Comments 5.6km to A58/A671 junction		
Access by public transport no bus services within 400m (0.24 miles)		
Comments 610m to bus stop for services 446 (hourly) and 447 (five times a day)		
Access to primary school access within 500m (0.31 miles)		

16 August 2018 Page 1036 of 1050

Comments 500m to Bartholomew Church of England Primary School
Access to secondary school access within 1.5km (approximately 1 mile)
Comments 415m to Whitworth Community High School
Access to GP surgery access within 3km (1.8 miles)
Comments 1.6km to Whitworth Medical Centre
Access to a local centre or convenience shop no access within 1.5km (approximately 1 mile)
Comments 1.6km to the C-operative shop
Access to a park or play area access within 1.5km (approximately 1 mile)
Comments 1km to playground south of Albert Mill
Flood risk flood zone 1 or low surface water flood risk
Comments A small part of the site is situated within flood zone 3 and 2 but it has been excluded from the development area. A lso a very small part of the site is affected by surface water flood risk (1 in a 1000 years event)
Ecological value not located in or adjacent to a Biological Heritage Site, Local Geodiversity Site or Core Area or Stepping Stone areas
Comments Small part of the site within Wetland and Heath Corridor
Recreational value presence of Public Rights Of Way or informal use
Recreational value comme Public rights of way along the southern and western boundaries of the site
Heritage assets site contains or adjoins a Listed Building
Comments Old farmhouse and three Cottages are Listed Buildings
Landscape value medium landscape impact
Comments Site is mainly within Moorland Fringe, a small part is within the Settled valley character type
Land contamination no known issues
Comments
Mineral sterilisation if entirely within or partly within a Mineral Safeguarding Area or surface coal area
Comments May require further site investigation
Land instability if no known issues and situated in a low risk development area
Comments
Proximity to dangerous structures not within any HSE consultation zones

16 August 2018 Page 1037 of 1050

Comments	
Bad neighbour site in residential or retail area	
Comments Residential use to the east, farmland to the north, west and south	
Constraints due to utilities no known utilities infrastructure on site	
Comments	

ACHIEVABILITY

Extra costs of development if some extra costs required

Comments Access requires improvement. Flood risk assessment. Listed Buildings adjoining the site, so an heritage assessment is required. The site is within the Moorland Fringe and in a predominant location therefore a landscape assessment is needed.

Market are medium value market area (£170/sqm)

CONCLUSION

Availability summary Available now

The site is owned by various persons cited on the land title. There are covenants associated with the deed but they do not restrict the development of the site. The landowner is willing to develop the low lying part of the land. The low part of the site is considered to be available now.

Suitability summary Suitable in medium to long term

Comments

The access requires improvements. The site is located more than 5.5km away from a strategic road and 600m from a bus stop, therefore the future residents will heavily rely on private cars for transport. It is to be noted however that most local services can be accessed by foot except the GP surgery and the local shops. Planning obligations to improve access to public transport should be considered.

There are footpaths along the boundaries of the site that will need to be maintained. The site is in a prominent location and situated in the Moorland Fringe, the impact on the landscape should be appropriately mitigated. The site also adjoins a Listed Building therefore the setting of the building need to be maintained or enhanced. The site is considered to be in a suitable location for housing development provided adequate mitigations are put in place.

Viability and achievability summary Achievable in medium to long term

There are extra costs associated with the development of the site such as the improvement to the access, the conservation or enhancement of the setting of the Listed Building. The site is situated in a medium market area, therefore the site is considered to be viable. The site is considered to be achievable in the medium term.

Conclusion Developable in the medium to long term (within 6 to 10 years, or after 10 years)

The site is considered to be available now and the development is considered viable and achievable in the medium term. However, several constraints need to be adequately addressed (e.g. flood risk, vehicular access, heritage asset and landscape assessment) in order to consider the site suitable for a housing development.

16 August 2018 Page 1038 of 1050

Delivery (next 5 years) 0 Delivery (6 to 10 years) 49 Delivery (11 to 15 years) 0

16 August 2018 Page 1039 of 1050

GENERAL INFORMATION

Site Ref SHLAA16012 Most Recent Source Officer Suggestion Site Gross Area (ha) 2.37
Site Name Land to the north of Whitworth High School
Greenfield versus Brownfield Greenfield Designations None
Site Location - Urban Area, Countryside or Green Belt Green Belt adjoining the urban area
Current Land Use Grazing land
Characteristics of the site reducing the development area None
Area available for development
Yield calculated 53 Yield proposed by applicant Current planning permission
AVAILABILITY
Land ownership multiple ownership
Comments Private family ownership
Intentions of landowner developer/landowner willing to deliver residential units in the short term (next 5 years)
Comments The landowner is willing to develop the whole site.
Legal constraints / ownership issues ownership constraints or ransom strip issues that can be resolved in the medium to long term
Comments There are covenants associated with the deed but there are not considered to restrict the development of the site.
SUITABILITY
Topography gradient present but can be mitigated
Comments
Vehicular access access requires improvements
Comments Access from Cock Hall Lane which is a narrow lane leading to Cock Hall Farm
Distance to strategic road network between 1.5km (approximately 1 mile) and 5.5km (approximately 3.5 miles)
Comments 5.3km to A58/ A671 junction
Access by public transport medium frequency bus service (hourly) or low frequency (less then hourly) bus service within 400m (0.24 miles)
Comments 330m to bus stop with 2 services: 446 (hourly) and 447 (five times a day)
Access to primary school access within 500m (0.31 miles)

16 August 2018 Page 1040 of 1050

Comments 200m to Bartholomew Church of England Primary School
Access to secondary school access within 1.5km (approximately 1 mile)
Comments 120m to Whitworth Community High School
Access to GP surgery access within 3km (1.8 miles)
Comments 1.2km to Whitworth Medical Centre
Access to a local centre or convenience shop access within 1.5km (approximately 1 mile)
Comments 1.2km to supermarket on Market Street
Access to a park or play area access within 1.5km (approximately 1 mile)
Comments 800m to playground to the south of former Albert Mill
Flood risk flood zone 1 or low surface water flood risk
Comments N/A
Ecological value not located in or adjacent to a Biological Heritage Site, Local Geodiversity Site or Core Area or Stepping Stone areas
Comments
Recreational value presence of Public Rights Of Way or informal use
Recreational value comme footpaths along the north and eastern boundaries of the site
Heritage assets site does not contain or adjoin a Listed Building and site is not within or adjoins a Conservation Area
Comments Old Farm house and 3 cottages are Listed Buildings situated within 100m
Landscape value medium landscape impact
Comments Site within the Moorland Fringe and adjoining the Settled Valley character type
Land contamination no known issues
Comments
Mineral sterilisation not within a Mineral Safeguarding Area or surface coal area
Comments
Land instability if no known issues and situated in a low risk development area
Comments
Proximity to dangerous structures not within any HSE consultation zones
Comments

16 August 2018 Page 1041 of 1050

Bad neighbour site in residential or retail area		
Comments High school and playing fields to the south and east, farmland to the north and west		
Constraints due to utilities no known utilities infrastructure on site		
Comments		
ACHIEVABILITY		
Extra costs of development if some extra costs required		
Comments The access to the site requires improvement. Mitigation will be sought after to reduce the impact on the landscape.		
Market are medium value market area (£170/sqm)		
Comments		
CONCLUSION		
Availability summary Available now		
Justification The landowner is willing to develop the site. The site is considered to be available now for development.		
Suitability summary Suitable in medium to long term		
The access to the site is poor and require improvements. The site is situated within 5.5km to a strategic road and has a fair access to public transport. Most local services are within walking distances except for the GP surgery. The footpaths will need to be maintained along the boundaries of the site. There is potential impact on the landscape and this will require further assessment.		
Viability and achievability summary Achievable now		
There are extra costs associated with the development of the site such as improvement to the access and mitigation of potential landscape impacts. The site is situated in a medium market rea and is considered to be viable. The site is considered to be achievable in the next five years.		
Conclusion Developable in the medium to long term (within 6 to 10 years, or after 10 years)		
Justification The site is considered to be developable in the medium term (within 6 to 10 years).		
Delivery (next 5 years) 0 Delivery (6 to 10 years) 53 Delivery (11 to 15 years) 0		

16 August 2018 Page 1042 of 1050

GENERAL INFORMATION
Site Ref SHLAA16016 Most Recent Source Call for Sites 2016 (CFDS63) Site Gross Area (ha) 2.52
Site Name Cowm water treatment works, Whitworth
Greenfield versus Brownfield Split greenfield and brownfield Designations None
Site Location - Urban Area, Countryside or Green Belt Green Belt adjoining the urban area
Current Land Use Former water treatment works, canal and wooded areas
Characteristics of the site reducing the development area Canals, trees and flood zone 3
Area available for development 0.76 Net Development Area (ha) 0.68 Density 30 dwellings per hectare Crown Copyright. Licence no.: 100023294
Yield calculated 20 Yield proposed by applicant Current planning permission
AVAILABILITY
Land ownership single ownership
Comments Private ownership
Intentions of landowner developer/landowner willing to deliver residential units in the short term (next 5 years)
Comments The landowner has expressed an interest to develop the site for residential use as part of the call for development sites.
Legal constraints / ownership issues no legal or ownership constraints known
Comments
SUITABILITY
Town arrange with the arrange control of the site of t
Topography flat site or very gentle slope
Comments
Vehicular access access requires improvements
Comments LCC comment: "Tong Lane itself is constrained in width by buildings and has poor pedestrian provision. There is a higher than average percentage of HGV traffic on Tong lane due to the Quarry to the north. The site access off Tong End is too narrow currently and requires widening and what is potentially third party land. The provision of 20 houses appears high considering the site is crossed by the reservoir spillways however the provision of any additional housing would be a concern due to the constraints of Tong Lane and the site access."
Distance to strategic road network greater than 5.5km (approximately 3.5 miles)
Comments 5.9km to A58/A671 junction
Access by public transport no bus services within 400m (0.24 miles)

16 August 2018 Page 1043 of 1050

Comments within 500m from bus stop with 2 services (464: every 15 mins and 446: hourly)
Access to primary school access within 1.5km (approximately 1 mile)
Comments 770m to Our Lady & St Ansalm's Roman Catholic School
Access to secondary school access within 1.5km (approximately 1 mile)
Comments 1.4km to Whitworth Community High School
Access to GP surgery access within 1km (0.6 miles)
Comments 500m to Whitworth Medical Centre
Access to a local centre or convenience shop access within 500m (0.31 miles)
Comments 500m to the Co-operative shop
Access to a park or play area access within 300m (0.18 miles)
Comments 700m to play area near Riverside, 200m to Cowm reservoir
Flood risk more than 50% in flood zone 2 or affected by medium surface water flood risk, or more than 10% in flood zone 3 or affected by high surface water flood risk
The flood zone 3 has been excluded from the net development area. More than 50% of the site is within Flood Zone 2 and small parts of the site are affected by high and medium surface water flood risk.
Ecological value not located in or adjacent to a Biological Heritage Site, Local Geodiversity Site or Core Area or Stepping Stone areas
Comments Grassland, wetland and heath corridor
Recreational value no recreational value
Recreational value comme
Heritage assets site contains or adjoins a Listed Building
Comments Site adjoins 3 Listed Buildings (no. 28, 30 and 32 Tong End)
Landscape value medium landscape impact
Comments Moorland Fringe
Land contamination potential contamination issues or known issues but capable of remediation
Comments Potential contamination issues.
Mineral sterilisation not within a Mineral Safeguarding Area or surface coal area
Comments
Land instability if no known issues and situated in a low risk development area

16 August 2018 Page 1044 of 1050

Comments		
Proximity to dangerous structures not within any HSE consultation zones		
Comments		
Bad neighbour site in residential or retail area		
Comments Reservoir to the north, grazing land to the west. Residential estate to the south, grassland to the east		
Constraints due to utilities presence of utilities infrastructure on site that can affect development		
Comments Sewers present on site		
ACHIEVABILITY		
Extra costs of development if some extra costs required		
Comments Access improvement. Mitigation of flood risk from surface water and the canal, landscape impact. Land contamination survey.		
Market are medium value market area (£170/sqm)		
Comments		
CONCLUSION		
Availability summary Available now		
Justification The landowner is willing to develop the site within the next 5 years.		
Suitability summary Suitable in medium to long term		
More than 10% of the site is affected by flood zone 3, however the net development area excludes this zone. The site will need to pass the Exception Test. The site is situated more than 5.5km to a strategic road network and there are no bus services within 400m. The future residents will be dependent on the use of a car to access services. There is potential land contamination that will need to be addressed. The site is considered suitable in the medium to long term, provided that the constraints identified are addressed.		
Viability and achievability summary Achievable now		
Justification There are extra costs associated with the development of the site, however the site is within a medium value market area, therefore the site is considered		
viable. The site is considered achievable in the short term.		
viable. The site is considered achievable in the short term. Conclusion Developable in the medium to long term (within 6 to 10 years, or after 10 years)		

16 August 2018 Page 1045 of 1050

16 August 2018 Page 1046 of 1050



16 August 2018 Page 1047 of 1050

GENERAL INFORMATION

Site Ref SHLAA18425 Most Recent Source Draft Local Plan Reg 18 Comment Site Gross Area (ha)	0.36
Site Name Land to the south east of Tonacliffe Way	PDD / 2/
Greenfield versus Brownfield Greenfield Designations None	Dra. El)
Site Location - Urban Area, Countryside or Green Belt Green Belt adjoining the urban area	
Current Land Use Grassland	7
Characteristics of the site reducing the development area	
Area available for development 0.36 Net Development Area (ha) 0.36 Density 30 dwellings per hectare	Crown Copyright. Licence no.: 100023294
Yield calculated 10 Yield proposed by applicant 15 Current planning permission	
AVAILABILITY	
Land ownership single ownership	
Comments Private ownership	
Intentions of landowner developer/landowner willing to deliver residential units in the short term (next 5 years)	
Comments Landowner expressed an interest to develop the site for residnetial sue (consultation on the draft Local Plan Regulation 1	18, summer 2017).
Legal constraints / ownership issues no legal or ownership constraints known	
Comments	
SUITABILITY	
Topography gradient present but can be mitigated	
Comments	
Vehicular access good access or adjacent to road	
Comments Access from Tonacliffe Way	
Distance to strategic road network between 1.5km (approximately 1 mile) and 5.5km (approximately 3.5 miles)	
Comments 4km to A58 /A671 junction	
Access by public transport high frequency bus service (half hourly or more frequent) within 400m (0.24 miles)	
Comments Situated 400m to bus stop with 3 services (one service running every 15 mins)	
Access to primary school access within 500m (0.31 miles)	

16 August 2018 Page 1048 of 1050

Comments 160m to Whitworth Tonaclife Primary School
Access to secondary school access within 5km (approximately 3 miles)
Comments 1.6km to Whitworth Community High School
Access to GP surgery access within 3km (1.8 miles)
Comments 1.7km to Whitworth Medical Centre
Access to a local centre or convenience shop no access within 1.5km (approximately 1 mile)
Comments 1.7km to Tesco store on Market Street
Access to a park or play area access within 1.5km (approximately 1 mile)
Comments within 800m to playground to the south of Albert Mill
Flood risk flood zone 1 or low surface water flood risk
Comments
Ecological value not located in or adjacent to a Biological Heritage Site, Local Geodiversity Site or Core Area or Stepping Stone areas
Comments Rushy Hill Biological Heritage Site situated 800m to the south
Recreational value presence of Public Rights Of Way or informal use
Recreational value comme
Heritage assets site does not contain or adjoin a Listed Building and site is not within or adjoins a Conservation Area
Comments
Landscape value medium landscape impact
Comments Within Moorland Fringe. The site is prominent and development is likely to have affect the landscape.
Land contamination no known issues
Comments
Mineral sterilisation if entirely within or partly within a Mineral Safeguarding Area or surface coal area
Comments May require further site investigation
Land instability if no known issues and situated in a low risk development area
Comments
Proximity to dangerous structures not within any HSE consultation zones
Comments

16 August 2018 Page 1049 of 1050

Bad neighbour site in residential or retail area
Comments
Constraints due to utilities no known utilities infrastructure on site
Comments
ACHIEVABILITY
Extra costs of development no extra costs to what is normally required (e.g. planning conditions, affordable housing, planning obligations)
Comments
Market are medium value market area (£170/sqm)
Comments
CONCLUSION
Availability summary Available now
ustification The site is considered available now for development.
Suitability summary Suitable in medium to long term
Although the site is situated in the Green Belt and has a potential high landscape value, there are no other significant environmental and physical constraints of the site. Subject to the demonstration of exceptional circumstances, the site is cosnidered suitable for residential development.
Viability and achievability summary Achievable in medium to long term
No extra costs have been identified and the site is within a medium value marketa area. A potential housing development is considered viable and achievable the short to medium term.
Conclusion Developable in the medium to long term (within 6 to 10 years, or after 10 years)
ustification The site is available and subject to exceptional circumstances being demonstrated, the site is suitable for residential use. The devlopment is viable and can be achieved within 6 to 15 years.
Delivery (next 5 years) 0 Delivery (6 to 10 years) 10 Delivery (11 to 15 years) 0

16 August 2018 Page 1050 of 1050